Heritage at **Risk**



North West Register 2016

Contents

Ш Heritage at Risk **The Register** VII Content and criteria VII Criteria for inclusion on the Register IX XI Reducing the risks Key statistics XIV XV Publications and guidance Key to the entries XVII Entries on the Register by local planning XIX authority Blackburn with Darwen (UA) I Blackpool (UA) I Cheshire East (UA) 2 5 Cheshire West and Chester (UA) Cumbria 10 Allerdale 10 Barrow-in-Furness 13 13 Carlisle 17 Copeland Eden 18 Lake District (NP) 22 South Lakeland 29 Greater Manchester 33 Bolton 33 33 Bury Manchester 34 Oldham 37 39 Rochdale Salford 42 Stockport 44 Tameside 47 Trafford 49 Wigan 50 Halton (UA) 52 Lancashire 52 Burnley 52 Chorley 54 Fylde 55 Hyndburn 55 56 Lancaster Pendle 58 59 Preston **Ribble Valley** 60

Rossendale West Lancashire	61 62
Wyre	65
Merseyside	65
Knowsley	65
Liverpool	65
Sefton	69
St Helens	70
Wirral	72
Warrington (UA)	74

Heritage at **Risk**



North West Summary 2016



eritage at Risk is our campaign to save important historic sites and places from neglect and decay. There are 423 assets on the 2016 North West Register. They range from pre-industrial landscapes, historic stone circles and beautiful medieval churches, through to the vast Victorian textile mills that remind us of the pivotal role this region played in the industrial revolution. There's a huge amount of untapped economic potential in Heritage at Risk across the North West and we've had some real successes in tackling our regional priorities: City Regions, Helping the High Street, Heritage and Tourism and Industrial Heritage. This year has also seen some notable new challenges, with major threats posed by winter floods and fires. Nevertheless, we're delighted to announce that we're on course to meet our target of removing 15% of entries on our 2015 Register by 2018.

Catherine Dewar Planning Director, North West



We've had much to celebrate over the past year. 38 entries have been removed from our North West Register, and considerable progress has been made elsewhere.

Many endangered places require years of dedication

to turn their fortunes round. One example is Flaybrick Memorial Gardens in Birkenhead, a wonderful community asset and grade II* registered park and garden. Here, significant steps forward have been taken through a partnership between Historic England, Wirral Council and the Friends of Flaybrick. This is just one of several longstanding 'at risk' sites we're helping to regenerate within the **City Regions** of Liverpool and Manchester, supported by over £1 million of our grant aid.

Sometimes, however, disaster strikes overnight. Floods and fires pay no respect to heritage. Having a dedicated Heritage at Risk Team has enabled Historic England to respond quickly to these events. With historic settlements often centred around sources of water, it's no surprise that the unprecedented 2015/16 winter storms wreaked havoc across the region's heritage. Commercial activity and, especially in Cumbria, tourism were badly hit. Our case study explains how Historic England responded to the flooding to help rescue individual sites and plan strategically for similar future events, supporting our **Helping the High Street** and **Heritage and Tourism** priority themes.

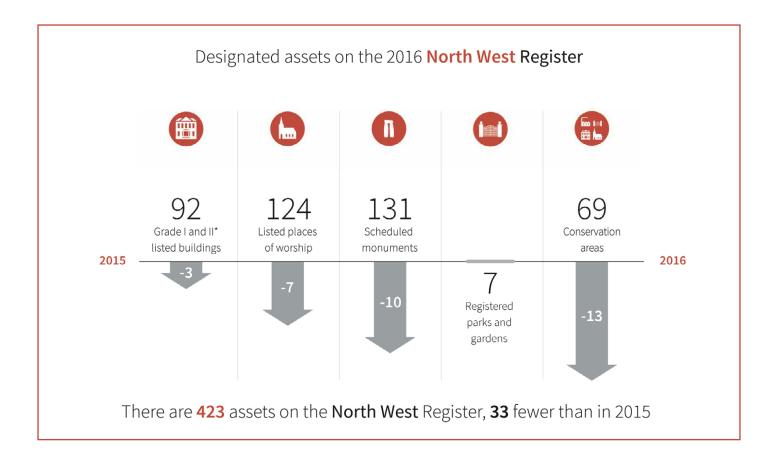
The past year has seen a spike in the number of fires at protected sites. Two grade II* listed buildings – Tudor Wythenshawe Hall, Manchester and Georgian Daresbury Hall, Cheshire – were ravaged by fire. Thanks to the quick and measured response of the emergency services both buildings have escaped total devastation. However, considerable effort is required to repair and bring them back into use.

We're now working closely with fire and rescue services to reduce the likelihood of occurrences elsewhere. The region's protected **industrial heritage** has proved particularly vulnerable, with several empty mills set ablaze. This comes as no surprise, as vacancy and lack of maintenance make buildings more susceptible to heritage crime.

Early intervention is crucial. Liverpool City Council has been using its statutory enforcement powers effectively for the past 25 years, tackling neglect early on. Historic England is keen to help other local authorities to do the same. We provide grants to underwrite urgent works, technical repair advice and support on legal processes, and would be pleased to hear from prospective partners. Working together is as important as ever in saving priceless parts of our heritage for the future.

Charles Smith Principal Adviser, Heritage at Risk

Cover image: Wythenshawe Hall is one of Manchester's last surviving timber framed buildings. Historic England placed the Hall on the Heritage at Risk Register following a major fire in March 2016, which tore through the grade II* listed structure, causing significant harm to its Tudor core. We have worked proactively to support the building's owner, Manchester City Council, in assessing damage, undertaking remedial works and planning for the future reuse of the Hall. The cause of the fire is subject to an on-going police investigation, demonstrating the susceptibility of some of our most valued historic sites to heritage crime.



Flaybrick Memorial Gardens Birkenhead, Wirrall



Between the Mersey and the Irish Sea lies Flaybrick Memorial Gardens, one of England's most important registered garden cemeteries.

As Birkenhead's Victorian population grew, an 1843 Order of Parliament allowed creation of a new cemetery. Up-and-coming Edward Kemp, protégé

of leading designer Joseph Paxton, was selected as designer, with Liverpudlians Lucy and Littler employed as architects for the chapels and lodges.

Flaybrick offers a green lung for locals. However, an undercurrent of anti-social behaviour spoils enjoyment.

In the 1970s, burials stopped, the Roman Catholic chapel was demolished and the Non-Conformist and Anglican chapels fell into disrepair. By the 1980s, their roofs and spires had been removed for safety and vandalism was rife. The cemetery was added to the Heritage at Risk Register. Set up in 1993, Friends of Flaybrick host guided walks and practical days, showing the cemetery the care and love it deserves.

Supporting their efforts, the owners, Wirral Council, are working closely with Historic England. We paid for a condition survey of the chapels, and urgent repairs costing £325,000 start this autumn, funded 50:50 by the two organisations. Having the chapels safe once again will greatly improve public perception.

The next step is a Conservation Management Plan, which we are also funding in partnership. This will help develop a sustainable long-term strategy. The project will involve the wider community, looking at the needs of the entire cemetery, from trees to landscape design to graves.

The challenges at Flaybrick are replicated elsewhere. Historic England therefore organised a successful training day on the understanding, management and celebration of historic cemeteries across Merseyside. Armed with ideas on best practice, we hope that other Friends Groups and Councils will be able to make informed decisions to protect these special landscapes.

Gaisgill Bridge Orton, Cumbria

The winter storms of 2015/16 brought serious flooding to the North West. Record-breaking rainfall caused major disruption to thousands of homes and roads across Cumbria, Greater Manchester and Lancashire.

Inevitably, the region's heritage took a big hit with 363 listed buildings, 43 conservation areas, 4 registered parks and gardens and 25 scheduled monuments located within flooded areas. Historic town centres, such as Rochdale, Whalley and Appleby-in-Westmorland, were particularly harmed. The overall cost of damage to designated heritage alone is an estimated £82 million.

As an emergency response, our local Historic Places Adviser spent four months dedicated to supporting floodaffected communities. In that time we have assisted other agencies in mapping affected sites, advised on technical repairs and started developing updated advice on flood resilience and remediation.

We also acted quickly to address flood damage to some of the region's most vulnerable heritage. In



addition to working with Council Highways teams on numerous bridges, we supported a private land occupier in saving Gaisgill packhorse bridge (pictured), a stunning 18th-century scheduled monument in an idyllic rural setting near Orton in Cumbria. We put together a Section 17 Management Agreement for urgent repairs and an on-going management programme, ensuring this beautiful landscape feature is preserved for future generations to enjoy.

50th Anniversary of Conservation Areas

In 2017, Historic England will celebrate the 50th anniversary of conservation areas. These precious historic areas, from urban and industrial to rural and remote, create a strong sense of place and are likely to be what you think of when you think of special local character.

We'll carry out research into people's attitudes towards conservation areas and the challenges they

face in protecting them. We also plan to analyse local authorities' conservation area survey data to better understand what puts conservation areas up and down the country at risk. Finally, at a time when local authority resources are under pressure, we'll ask how local civic groups and organisations can become more involved to help safeguard conservation areas.

For more information contact:

Charles Smith, Historic England North West 3rd floor, Canada House, 3 Chepstow Street, Manchester, M1 5FW Telephone: 0161 242 1416 Email: northwest@HistoricEngland.org.uk Twitter: @HE_NorthWest For a different format of this document contact our customer services department on:

Telephone: 0370 333 0608 Textphone: 0800 015 0516 Email: customers@HistoricEngland.org.uk Product code: 52038

Find out what's at risk by searching or downloading the online Heritage at Risk Register at: HistoricEngland.org.uk/har

THE REGISTER Content and criteria

DESIGNATION Definition

All the historic environment matters but there are some elements which warrant extra protection through the planning system. These are included in the <u>National</u> <u>Heritage List for England (NHLE)</u>, an online searchable database of designated assets. Since 1882, when the first Act protecting ancient monuments and archaeological remains was passed, government has been developing the designation system. Listing, which is applied to buildings, emerged from the post-Blitz 1940s Planning Acts. There are now nearly 400,000 designated assets on the NHLE including listed buildings, scheduled monuments, registered parks and gardens, registered battlefields and protected wreck sites.

Historic England, as the government's expert adviser, is responsible for making recommendations – but it is still the Secretary of State at the Department for Culture, Media and Sport who makes the decisions on whether an asset is designated. Understanding and appreciation develop constantly, which makes keeping the designation base up-to-date a never-ending challenge.

While still responding to threat-driven cases, our approach is now more strategic, based around thematic and area-based projects. Recent developments have seen a greater striving for openness and transparency in the process of designating a site, and better communication of what makes something special.

In June 2016 Historic England launched <u>Enriching the</u> <u>List</u>, a crowdsourcing initiative opening up the entries on the National Heritage List to contributions by users. Anyone can register as a volunteer and submit extra information about one of the assets on the List or submit photographs to illustrate it. This additional content will then be available for anyone to view with but separate from the official List Entry.

Alongside the nationally designated assets found on the National Heritage List for England are locally designated assets. Best known are conservation areas, but local authorities can also create lists of locally valued assets. Most archaeological sites of significance are not scheduled, but rely on local identification and management for their protection.

LISTED BUILDINGS

Listing is by far the most commonly encountered type of designation. A listed building (or structure) is one that has been designated as being of special architectural or historic interest. The older and rarer a building is, the more likely it is to be listed. Buildings less than 30 years old are listed only if they are of very high quality and under threat. Listing is mandatory: if special interest is believed to be present, then the Department for Culture Media and Sport has a duty to add the building to the List.

Listed buildings are graded I, II* and II. Grade I buildings are of outstanding interest, and II* are particularly important buildings of more than special interest; together they amount to 8% of all listed buildings. The remaining 92% are of special interest and are listed grade II.

There are over 376,000 listed entries on the NHLE of buildings of special architectural or historic interest. Entries on the statutory list sometimes group together a number of separate buildings: a terrace will be counted as one entry, rather than as separate units. Entries on this Register reflect how buildings are grouped and recorded on the statutory list.

Structures can occasionally be dual designated (both listed as buildings and scheduled as monuments). In such cases, scheduling controls take precedence.

SCHEDULED MONUMENTS

Scheduled monuments include single archaeological sites and complex archaeological landscapes. Nearly 20,000 examples have been designated because of their national importance. Scheduled monuments are not graded. They cover human activity from the prehistoric era, such as burial mounds, to 20th century military and industrial remains. For the millennia before written history, archaeology is the only testament to innumerable generations of people of whom there is no other record.

The later 20th century saw unprecedented changes to the landscape. As a result, some types of historic site that once were commonplace began to become rare. Those that survive often represent just small islands of what once characterised broad sweeps of our towns and countryside. Although protected by law, scheduled monuments are still at risk from a wide range of processes and intense pressures outside of the planning system. These include damage from cultivation, forestry and, often most seriously of all, wholly natural processes such as scrub growth, animal burrowing and coastal erosion. Scheduling is discretionary, and many archaeological sites of potential importance are not designated. Instead, they are managed through the planning system and other regimes.

REGISTERED PARKS AND GARDENS

There are over 1,600 designed landscapes on the current Historic England Register of Historic Parks and Gardens of Special Historic Interest. These registered landscapes are graded I, II* or II, and include private gardens, public parks and cemeteries, rural parkland and other green spaces. They are valued for their design and cultural importance, and are distinct from natural heritage designations.

Inclusion on the Historic England Register of Historic Parks and Gardens brings no statutory controls, but there is a clear presumption in favour of upholding their significance in government planning guidance, so they do gain protection. Local authorities are required to consult Historic England on applications affecting sites registered as grade I or II*, and the Gardens Trust on sites of all grades. The setting of other designated heritage assets can also protect registered landscapes.

REGISTERED BATTLEFIELDS

Historic England's Register of Historic Battlefields was set up in 1995, and is our youngest category of designation. Its aim is to protect and promote those sites where history was made through military engagement which can be securely identified on the ground. They range from the Battle of Maldon (991) to Sedgemoor (1685): almost half date from the period of the civil wars in the mid-17th century. These special places, where often thousands were killed, deserve our recognition and respect. Recently, additions have been made to the Register of Historic Battlefields for the first time since its creation. There are now 46 registered battlefields.

Protection is needed to prevent encroachment through inappropriate development, or insensitive (and damaging) metal detecting, which can permanently alter the archaeological record. As with registered parks and gardens, there is a clear presumption in favour of protecting registered battlefields in government planning policy.

PROTECTED WRECK SITES

England's 49 protected wreck sites represent a tiny proportion of the 33,000 or so pre-1945 wrecks and recorded casualties that are known to lie in the territorial waters. Wreck sites can be of importance for different reasons: the distinctive design or construction of a ship, the story it can tell about its past, its association with notable people or events and its cargo. The Protection of Wrecks Act 1973 empowers the appropriate Secretary of State to designate a restricted area around a vessel to protect it or its contents from unauthorised interference, and Historic England administers the attendant licensing scheme for divers seeking access.

CONSERVATION AREAS

Conservation areas are designated by local authorities and are areas of particular architectural or historic interest, the character or appearance of which it is desirable to preserve or enhance. For almost 50 years, ever since the 1967 Civic Amenities Act, conservation areas have proved a highly effective mechanism for managing change on an area-wide basis. There are currently nearly 10,000 conservation areas in England including town and city centres, suburbs, industrial areas, rural landscapes, cemeteries and residential areas. They form the historic backcloth to national and local life and are a crucial component of local identity.

Criteria for inclusion on the Register

RISK ASSESSMENTS

Heritage assets included on the Register are risk assessed according to the nature of the site rather than the type of designation. Building or structure assessments are used for secular listed buildings and structural scheduled monuments, typically masonry remains. Archaeology assessments are used for scheduled earthworks and below-ground remains. Thus a scheduled monument may appear on the Register in either or both the building and structure and the archaeology sections depending upon what puts it at risk. Listed buildings that are in use as places of worship are assessed using the places of worship assessment. Registered parks and gardens, conservation areas, battlefields and protected wreck sites have their own assessments because they each have their own particular characteristics and factors that may put them at risk.

BUILDINGS AND STRUCTURES

To be considered for inclusion on the Register, buildings or structures must be:

- designated and included on the National Heritage List for England
- a grade I or II* listed building
- a grade II listed building in London
- a structural scheduled monument with upstanding remains
- in secular (non-worship) use

Buildings or structures are assessed on the basis of condition and, where applicable, occupancy (or use) reflecting the fact that a building which is occupied is generally less vulnerable than one that is not.

Occupancy (or use) is assessed as 'vacant', 'part occupied', 'occupied', 'not applicable', or occasionally, 'unknown'. Many structures fall into the 'not applicable' category for example: ruins, walls, gates, headstones or boundary stones.

Condition is assessed as 'very bad', 'poor', 'fair' or 'good'. The condition of buildings or structures on the Register is typically very bad or poor, but can be fair or, very occasionally, good. This reflects the fact that some buildings or structures are vulnerable because they are empty, underused or face redundancy without a new use to secure their future. Assessing vulnerability in the case of buildings in fair condition necessarily involves judgement and discretion. A few buildings remain on the Register in good condition, having been repaired or mothballed, but still awaiting a new use or occupancy.

Buildings or structures are removed from the Register when they are fully repaired/consolidated, and their future secured either through occupation and use, or through the adoption of appropriate management.

PLACES OF WORSHIP

To be considered for inclusion on the Register places of worship must be designated and listed grade I, II* or II on the National Heritage List for England, and be used as a public place of worship at least six times a year.

Places of worship are assessed on the basis of condition only. If a place of worship is in very bad or poor condition it is added to the Register. This includes places of worship which are generally in fair or good condition but have major problems with one key element, like the tower.

Historic England has visited and assessed listed places of worship considered to be in poor or very bad condition according to local assessments. Those that are identified as at risk are included on the Register.

Once on the Register, places of worship can move through the condition categories (e.g. from very bad to poor, to fair, even good) as repairs are implemented and the condition improves, until they are fully repaired and can be removed from the Register. This means that there are some places of worship in good condition on the Register but with outstanding issues still to be resolved at the time when they were assessed.

ARCHAEOLOGY

To be considered for inclusion on the Register archaeological sites must be designated as scheduled monuments and included on the National Heritage List for England. Archaeology assessments cover scheduled earthworks and buried archaeology. The risk assessment is based on their condition and vulnerability, the trend in their condition, and their likely future vulnerability. A site's condition is expressed in terms of the scale and severity of adverse effects on it ranging from 'extensive significant problems', to 'minor localised problems'.

Archaeological entries are removed from the Register once sufficient progress has been made to address the identified issues, and a significant reduction in the level of risk has been demonstrated.

PARKS AND GARDENS

To be considered for inclusion on the Register parks and gardens must be designated as grade I, II* or grade II and included on the National Heritage List for England. Parks and gardens are assessed in terms of condition and vulnerability. Steps being taken by owners to address problems are also taken into consideration.

Parks and gardens assessed as being at risk are typically affected by development and neglect. They have frequently been altered by development or are faced with major change. The original function of these landscapes has often changed and divided ownership leads to the loss of their cohesive historic design.

Park and garden entries are removed from the Register once steps have been taken to address issues and positive progress is being made.

BATTLEFIELDS

To be considered for inclusion on the Register battlefields must be designated and included on the National Heritage List for England. Battlefields deemed to be at risk of loss of cultural significance are included on the Register.

The principal risks and threats are:

- development pressure e.g. encroachment of buildings
- pressures of particular use within the site e.g. arable cultivation
- damage e.g. unregulated metal detecting

Battlefields are removed from the Register either when damaging activities cease, are managed, or when threats recede due to effective planning.

WRECK SITES

To be considered for inclusion on the Register wrecks must be designated and included on the National Heritage List for England. Wreck sites are assessed based on their current condition, vulnerability and the way they are being managed.

Wrecks are vulnerable to both environmental and human impacts. Risks that contribute to inclusion on the Register range from unauthorised access to erosion and fishing damage.

The monitoring process ensures that the significance of the site is identified and maintained. In spite of the inherent difficulties in caring for this type of site, careful management must be maintained.

Wrecks are removed from the Register once an appropriate management and monitoring regime is operational.

CONSERVATION AREAS

Historic England has asked every local authority in England to complete (and update as appropriate) a survey of its conservation areas, highlighting current condition, threats and trends. Conservation areas that are deteriorating, or are in very bad or poor condition and not expected to change significantly in the next three years, are defined as being at risk.

The approach taken to assess conservation areas at risk has been refined since the first survey in 2008/2009. The information provides a detailed assessment of each conservation area. An overall category for condition, vulnerability and trend is included for each conservation area on this Register. Conservation areas identified as at risk in 2009, but not reassessed since using the revised methodology, are included on the Register but with limited information.

Conservation areas are removed from the Register once plans have been put in place to address the issues that led to the conservation area being at risk, and once positive progress is being made.

Reducing the risks

One of the primary aims of the Historic England Corporate Plan 2015-2018 is reducing the risk to heritage assets. In order to achieve this aim we are working to:

- better understand the nature and extent of risk
- encourage others to save and re-use heritage at risk
- build the capacity of the sector to deliver solutions for heritage at risk
- provide advice and grants to help remove heritage from the Register

Dedicated Heritage at Risk teams in our nine regional offices are tasked with achieving this aim.

Whilst each type of heritage asset and individual site will require its own approach and solution, there are some general approaches that are relevant to all 'at risk' assets. Finding solutions for heritage at risk requires working in close partnership with owners, local planning authorities and a wide variety of other organisations. The provision of clear advice is essential to further understanding of heritage at risk.

Maintenance and occupation or use (where appropriate) are essential in preventing heritage from becoming at risk. Maintenance of assets already at risk can prevent them from decaying further. Without maintenance, the cost of repair and consolidation escalates the challenge for owners and occupiers increases, and the scope for affordable solutions declines.

The Heritage at Risk Register helps us understand what factors lead to heritage assets becoming at risk, what action is most likely to influence their condition and where resources can be focused to best effect. Historic Environment Records and local heritage at risk registers, maintained by local authorities, are additional repositories of information on local historic assets. They underpin the work of local authority historic environment services and can help improve the protection, conservation and management of heritage assets.

Historic England provides a wide range of published guidance on reducing the risks, including: finding partners, funding, new uses for heritage assets, and enforcing urgent works and repairs. These are available to download from our website,

www.historicengland.org.uk. Key publications and guidance are listed on pages XV-XVI.

BUILDINGS AND STRUCTURES

Our nine regional teams can help existing and potential owners, developers and local authorities with the assessment of risk and the identification of appropriate programmes of repair. They can advise on the benefits of additional survey and assessment, help with feasibility studies and with brokering solutions. In particularly difficult cases, they can draw on the additional expertise of our national advisers specialising in structural engineering, quantity surveying, development economics, enforcement and planning law.

Historic England can help with access to funding. We have two principal grant streams ourselves: Repair Grants for Heritage at Risk for all asset types and Section 17 Management Agreements which are smaller grants for scheduled monuments. More information on funding can be found on the <u>Historic England</u> website. The support of other grant providers, including the Heritage Lottery Fund and Natural England, is also critical.

We know how useful our own Register is in managing risk, prioritising action and engaging partners. We are therefore working with local authorities to encourage them to develop strategies for tackling buildings in poor condition. These strategies should include the use of enforcement powers; 'Stopping the Rot' is our published guidance on this. Our Heritage at Risk Solicitor can provide training and support for local authorities considering enforcement action. In certain circumstances we can also provide grant aid to underwrite the cost of serving Urgent Works and Repairs Notices.

Building preservation trusts (BPTs) offer a tried and tested way of saving buildings at risk. We have close links with the <u>Architectural Heritage Fund</u> and fund their regional support officers to work across the country. They help BPTs and other notfor-profit organisations to access funding, carry out feasibility studies and develop solutions for buildings at risk. The <u>Heritage Network Trust</u> also provides information about support officers and BPTs. Guidance and case studies are available on the <u>Historic England</u> website.

PLACES OF WORSHIP

Regular maintenance helps to keep all buildings in good condition but those suffering major problems need repairs to minimise the risks to both the structure and the contents. Keeping drains and gutters clear so that water is taken away from the building efficiently is the most important thing congregations can do as this stops small problems developing into unnecessary crises. The overflowing gutter soon soaks the wall beneath, rots the roof timbers behind it and makes the whole building vulnerable.

In some areas congregations group together to engage reputable contractors at competitive rates to clear gutters and rainwater goods. Such cooperation enables them to get good quality work carried out at reasonable prices by firms that understand historic buildings. The <u>Maintenance</u> <u>Cooperatives Project</u> run by the Society for the Protection of Ancient Buildings helps to connect, inform and empower those people who look after places of worship. Other successful initiatives include the Yorkshire Maintenance Project run by the National Churches Trust.

The Heritage Lottery Fund runs the <u>Grants for Places</u> of <u>Worship</u> scheme. The main focus of the scheme is fabric repairs but it also provides funds for modest changes to enhance community use of the building. Historic England's architects and surveyors, based in our regional Heritage at Risk teams, provide technical advice to the Heritage Lottery Fund on fabric repairs to ensure appropriate conservation standards are met.

The Government's Listed Places of Worship scheme, enabling the reclaiming of VAT on eligible repairs, maintenance and authorised alterations, is available to all listed places of worship, whether they have obtained grants or are funding work themselves. Local and national charities also offer grants.

Historic England supports congregations wanting to keep their places of worship in use and recognises the need for appropriate new facilities such as kitchens and toilets that are sensitive to the building's special character. <u>New Work in Historic Places of Worship</u> helps congregations understand how changes can be achieved.

A network of support officers, employed locally but part funded by Historic England, offers direct advice and encouragement to congregations. Projects to effect repairs and develop necessary new facilities for both the community and visitors are breathing a new lease of life into these treasured parts of our heritage.

ARCHAEOLOGY

The excellent progress which is being made with reducing the number of scheduled monuments on the Register continues to demonstrate the value which owners and land managers are placing upon the positive management of archaeological sites.

The large majority of the 19,850 scheduled monuments in England are on land classified as agricultural. Effective information sharing with Natural England and Defra is therefore of great importance for prioritising management action and for targeting agrienvironment grant schemes to best effect. This has been especially important under the new Countryside Stewardship Scheme, under which the first agreements commenced in January 2016. Historic England, Natural England and local authority curators have collaborated on developing a new web portal for the scheme which provides local advice to support landowner applications. Our work in partnership with Natural England on agri-environment schemes has removed 778 scheduled monuments from the Register since 2009. We also continue to work closely with the Heritage Lottery Fund to identify the nationally important monuments deserving of grant-aid for enhanced conservation, presentation and access projects.

Loss and damage as a consequence of arable cultivation remains the greatest source of risk to scheduled monuments on the Register. The Conservation of Scheduled Monuments in Cultivation (COSMIC) project has provided updated risk assessments for all sites affected by arable cultivation on the Register. It provides bespoke recommendations for each monument, enabling cultivation to continue where it does not present a risk. It will also be an important tool for advising owners on the longer term management of their monuments as the existing ten year Environmental Stewardship agreements gradually expire.

Although great progress has been made, analysis of entries on the Register shows that prehistoric barrows continue to be one of the most 'at risk' types of archaeological site on the Register. Unmanaged woodland, tree, scrub and bracken growth remains one of the most widespread causes of long-term damage to both urban and rural archaeological sites - even if the effects are not as visible or as immediately destructive as other processes. In most cases simple, low cost but regular maintenance is the key. The delivery of this will always be reliant upon the help and goodwill of landowners.

PARKS AND GARDENS

Although a statutory list, the Register of Historic Parks and Gardens of Special Historic Interest in England in itself brings no additional statutory powers, instead it is used in the development control process to provide a valuable tool for the protection of the sites it includes. The Government's National Planning Policy Framework (NPPF) stresses the desirability of sustaining and enhancing the significance of all heritage assets and finding viable uses consistent with their conservation.

The NPPF states that great weight must be given to the conservation of sites included on the Register of Historic Parks and Gardens of Special Historic Interest and that substantial harm or loss of such features can only be justified in exceptional cases.

A great many historic parks and gardens are either privately owned or held in trust. In addition, local authorities are responsible for nearly all the public parks and cemeteries in our towns and cities. Registered parks and gardens are typically large, complex heritage assets, many of them in multiple ownership. It can take years to identify and implement proposals to improve their condition and trajectory. To help reduce the risks, Historic England encourages and works with owners to develop conservation management strategies. Landscape architects working in our Heritage at Risk teams can help tailor conservation management plans and funding packages for individual landscape features or whole sites. We work with partners, such as Natural England and the Heritage Lottery Fund, to help source funding to secure sustainable futures for parks and gardens at risk.

BATTLEFIELDS

As with registered parks and gardens, the Register of Historic Battlefields brings no additional statutory controls to registered battlefields, but the National Planning Policy Framework makes it clear that registered battlefields are of equal significance to scheduled monuments, buildings listed grade I and II*, registered parks and gardens and protected wreck sites. Therefore, the positive conservation and management of registered battlefields is a core element of current heritage legislation.

Historic England continues to work with owners to develop management plans for registered battlefields and, in appropriate cases, contribute towards the cost of management plans. We work to develop positive landscape strategies with owners and partners such as Defra through Environmental Stewardship schemes. In some circumstances, we may encourage the conversion from arable to pasture of especially sensitive locations to protect battlefield archaeology from the effects of ploughing and as part of a wider drive to prevent unauthorised or damaging metal detecting.

Historic England also continues to encourage greater access to battlefields and the improvement of their amenity value and visitors' understanding of the impact these dramatic historic events had on our development as a nation.

Local authorities can also invite comments from the Battlefields Trust on planning applications affecting the setting of registered battlefield sites.

WRECK SITES

At the strategic level, the major sources of risk to protected wreck sites have been identified. In terms of high priority sites, practical requirements have also been implemented through conservation management plans and appropriate intervention.

Risks to protected historic wreck sites can often be reduced through education, provision of marker buoys, or planning policies that take full account of their national importance. However, some sites require significant resources to stabilise their condition or to carry out detailed archaeological assessments of their conservation requirements. Although Historic England has statutory power to allocate funds to promote the preservation and maintenance of protected wreck sites, its financial resources can solve only a small proportion of the problems.

In spite of the inherent difficulties with caring for this type of site, careful management must be maintained if we are to avoid the loss of wreck sites. It is therefore close cooperation between the owners of protected wreck sites (where known), authorised divers and all organisations charged with care for the marine and coastal environment, that will make the real difference to their long term survival.

Practical advice on the management of historic wreck sites, whether at the coast edge or under water, is available from <u>Historic England</u>.

CONSERVATION AREAS

Looking after conservation areas is a responsibility shared by those of us who live, work or do business in them as well as those of us whose job it is to manage them or make decisions about their future.

The reasons conservation areas become at risk are difficult to address as they can cover large areas of land; they include streets, spaces, archaeology and trees as well as buildings and structures and therefore involve many different owners and approaches to management.

Local authorities complete the Conservation Areas Survey, providing us with an understanding of what is particularly affecting the character and appearance of conservation areas, what is working well or what is putting them at risk. Strong planning policies, guidance and a clear management strategy for individual conservation areas, backed up by effective enforcement, are all critical in managing change in these areas. Local authorities across the country continue to see their resources reduced, and this is making their task more difficult to deliver. Armed with the information provided by conservation area surveys, we, local authorities and other partners will have the evidence to direct resources much more accurately towards those conservation areas at greatest risk.

There are opportunities for members of the local community to get involved with protecting and enhancing their conservation area, either individually or through groups. Some local groups have helped to prepare character appraisals and management plans for conservation areas whilst others have carried out their own assessments to identify management issues.

Key statistics

BUILDINGS AND STRUCTURES

- Nationally, 3.8% of grade I and II* listed buildings (excluding places of worship) are on the Register. In the North West the percentage is 5.8% (92 listed secular buildings).
- 5 building or structure entries have been removed from the 2015 North West Register because their futures have been secured, and 6 have been added.
- 51.0% of buildings or structures (80) on the North West baseline 1999 Register have been removed because their futures have been secured, compared with the national figure of 61.2%.

PLACES OF WORSHIP

- Nationally, 6.3% of listed places of worship are on the Register. In the North West, 9.6% (124) are on the Register.
- 12 places of worship have been removed from the North West Register following repair work, and 6 have been added.

ARCHAEOLOGY

- 2,528 (13.9%) of England's 19,848 scheduled monuments are on the Register. 131 (9.9%) of the North West's 1,321 scheduled monuments are on the Register.
- 13 archaeology entries have been removed from the 2015 North West Register for positive reasons, and 2 have been added.
- 59.5% of archaeology entries (100) on the North West baseline 2009 Register have been removed for positive reasons, compared with the national figure of 42.2%.

• Nationally, damage from arable cultivation is the greatest cause of risk affecting 39% of archaeological entries on the Register. In the North West the proportion is 10%. The greatest risk, to 42.7% of entries on the North West Register is from unrestricted plant, scrub and tree growth. The national figure for plant, scrub and tree growth is 26.2%.

PARKS AND GARDENS

 95 (5.8%) of England's 1,639 registered parks and gardens are on the Register. Of the 134 registered parks and gardens in the North West, 7 (5.2%) are on the Register, the same as last year.

BATTLEFIELDS

• Of the 46 registered battlefields in England, 6 (13.0%) are on the Register. None of the 3 registered battlefields in the North West are on the Register.

WRECK SITES

• Of the 49 protected wreck sites around England's coast, 6 (12.2%) are on the Register. There are no protected wreck sites off the coast of the North West.

CONSERVATION AREAS

- 8,286 of England's 9,848 conservation areas have been surveyed by local authorities and 496 (6.0%) are on the Register. Of the 873 conservation areas in the North West, 825 have been surveyed and 69 (8.4%) are on the Register.
- 8 conservation areas have been removed from the 2015 North West Register for positive reasons, and 3 have been added.

HISTORIC ENGLAND FUNDING

• £1.4 million in grant was spent on 20 entries on the North West Register during 2015/16.

Risk assessments of heritage assets are based on the nature of the site. Buildings and structures include listed buildings (excluding listed places of worship) and structural scheduled monuments; archaeology assessments cover earthworks and buried archaeology.

Publications and guidance

Historic England has produced the following publications relating to heritage at risk, including:

<u>Assessment of Heritage at Risk from Environmental</u> <u>Threat: Key Message</u> (2013)

<u>Caring for Places of Worship 2010</u> (2010) - a report on the condition of England's listed places of worship and the needs of the congregations

COSMIC 3 – Grappling with a 140-Year-Old Conservation Problem (2014) – <u>Historic England</u> <u>Research News 21</u>, available online

<u>Counting our Heritage: a Heritage at Risk Survey for</u> <u>High Peak Staffordshire Moorlands by Community</u> <u>Volunteers</u> (2013)

Heritage at Risk 2010 - Report (2010)

Heritage at Risk: Conservation Areas (2009)

<u>Heritage at Risk 2016 – national summary leaflet</u> and <u>regional summary leaflets</u> for: East Midlands, East of England, London, North East, North West, South East, South West, West Midlands, and Yorkshire

<u>Heritage at Risk Online Register</u> – detailed listings for: East Midlands, East of England, London, North East, North West, South East, South West, West Midlands, and Yorkshire can be downloaded from our website or viewed on an interactive database.

<u>How to Assess the Condition of Historic Buildings</u> – an on-line introduction to assessing condition.

<u>Monuments at Risk (2008)</u> – summary of scheduled monuments at risk for: East Midlands, East of England, London, North East, North West, South East, South West, West Midlands, and Yorkshire

Protected Wreck Sites at Risk: A Risk Management Handbook (2008)

Saving London: 20 Years of Heritage at Risk in the Capital (2010)

Stopping the Rot: A Guide to Enforcement Action to Save Historic Buildings (2016)

Vacant Historic Buildings: An Owner's Guide to Temporary Uses, Maintenance and Mothballing (2011)

HERITAGE AT RISK ON THE WEB

To find out more about the Heritage at Risk programme visit <u>Heritage at Risk</u> where you will find an interactive database providing detailed information on all heritage sites at risk nationally.

Details of all nationally designated historic places in England are available in one place on the <u>National</u> <u>Heritage List for England</u> online database. Further information about the different classes of designated heritage assets, including listed buildings, scheduled monuments, registered parks and gardens, registered battlefields and protected wreck sites can be viewed at the same address.

CONSERVATION POLICIES AND GUIDANCE

The following publications are among the numerous guidance documents available on our website – <u>Historic England Publications</u>.

Caring for Historic Graveyard and Cemetery Monuments (2011)

Caring for Our Shipwreck Heritage: Guidelines on the First Aid Treatment and Conservation Management of Finds Recovered from Designated Wreck Sites Resulting from Licensed Investigations (2012)

<u>Caring for Places of Worship</u> (2010) – a practical booklet for everyone involved in caring for England's listed places of worship

<u>Conservation Area Designation, Appraisal and</u> <u>Management</u> (2016)

<u>Conservation Principles, Policies and Guidance for</u> <u>the Sustainable Management of the Historic</u> <u>Environment</u> (2008)

Conservation and Management of War Memorial Landscapes (2016)

The Conservation, Repair and Management of War Memorials (2015)

Constructive Conservation in Practice (2008)

Constructive Conservation: Sustainable Growth for Historic Places (2013)

<u>Creativity and Care: New Works in English Cathedrals</u> (2009)

<u>The Disposal of Heritage Assets: Guidance Note</u> <u>for Government Departments and Non</u> <u>Departmental Public Bodies</u> (2010) Enabling Development and the Conservation of Significant Places (2008)

Farming the Historic Landscape: Caring for Archaeological Sites on Arable Land (2004)

Farming the Historic Landscape: Caring for Archaeological Sites in Grassland (2004)

Farming the Historic Landscape: Caring for Historic Parkland (2005)

Guidance notes and application forms for grants:

- <u>Historic England Grant Schemes</u> overview of all our current grant schemes
- Grants to Local Authorities to Underwrite Urgent Works Notices (1998)
- Acquisition Grants to Local Authorities to Underwrite Repairs Notices (1998)
- Repair Grants for Heritage at Risk (2015)

Guidance on Looking after Historic Buildings

Guidance on Improving Streets and Public Spaces

Heritage Crime Prevention: A Guide for Owners, Tenants and Managers of Heritage Assets (2013)

Heritage Crime Risk: Quick Assessment Tool (2013)

Heritage Works: the Use of Historic Buildings in Regeneration (2013)

Landscape Advice Note: Trees and the Law (2014)

Managing Local Authority Heritage Assets: Some Guiding Principles for Decision Makers (2003)

Management and Maintenance of Historic Parks and Gardens. The English Heritage Handbook (2007)

New Uses for Former Places of Worship (2010)

New Work in Historic Places of Worship (2012)

<u>Options for the Disposal of Redundant Churches and</u> <u>Other Places of Worship</u> (2010)

Paradise Preserved: An Introduction to the Assessment, Evaluation, Conservation and Management of Historic Cemeteries (2007)

Pillars of the Community: the Transfer of Local Authority Heritage Assets (2015)

Post-War Public Art: Protection, Care and Conservation (2016) <u>Practical Building Conservation</u> – revised ten-part series: Glass & Glazing; Metals, Mortars, Renders & Plasters; Stone; Timber; Building Environment; Concrete; Conservation Basics; Earth, Brick & Terracotta; Roofing (2012–2015)

Scheduled Monument Consent: A Guide for Owners and Occupiers (2014)

<u>Shared Interest: Celebrating Investment in the</u> <u>Historic Environment</u> (2006)

Theft of Metal from Church Buildings (2011)

Valuing Places: Good Practice in Conservation Areas (2011)

Key to the entries

The Register includes the following risk assessment types:

- Building or structure (grade I and II* listed buildings, grade II listed buildings in London and structural scheduled
- monuments)Place of worship
 - (grade I, II* and II listed buildings)
- Archaeology (scheduled monuments – earthworks and buried archaeology)
- Park and garden (Registered parks and gardens)
- Battlefield
 - (Registered battlefields)
- Wreck site
 - (Protected wreck sites)
- Conservation area
 - (Conservation areas)

Details are given here for all risk assessment types even if entries are not present in the Regional Register.

ORDER

Entries are grouped and ordered alphabetically, first by County (dark grey bands) or Unitary Authority (light grey bands), and then by Local Planning Authority (National Park/Unitary Authority/District or Borough).

A blank band denotes the end of a county and the beginning of a unitary authority.

Sites that straddle more than one local planning authority are included under the lead authority.

Within each planning authority, entries are grouped by risk assessment type in the following order:

- Buildings or structures
- Places of worship
- Archaeology
- Parks and gardens
- Battlefields
- Wreck sites
- Conservation areas

Within each risk assessment type, entries are ordered alphabetically by parish, locality and street/site name (except for conservation areas and protected wreck sites which are ordered by site name only).

DESIGNATION

The principal designation is noted for each entry and includes:

- Listed Building (LB) grade I or II*
- Listed Place of Worship grade I, II* or II
- Scheduled Monument (SM)
- Registered Park and Garden (RPG) grade I, II* or II
- Registered Battlefield (RB)
- Protected Wreck Site (PWS)
- Conservation Area (CA)

Other designations that apply to the designated site, including location within a World Heritage Site (WHS), are also noted.

If an entry is dual designated (both listed and scheduled), 'and' rather than a comma is used (eg 'Scheduled Monument and Listed Building grade I'). If a scheduled monument entry is dual designated with a number of listed buildings, each is separated by a semicolon.

The National Heritage List Entry Number is included for all entries (except conservation areas). If a site is dual designated, all relevant List Entry Numbers are noted.

CONDITION

For buildings (including places of worship), condition is graded as: 'very bad', 'poor', 'fair' and 'good'.

For sites that cover areas (scheduled monuments (archaeology assessments), parks and gardens, battlefields and wreck sites) one overall condition category is recorded. The category may relate only to the part of the site or monument that is at risk and not the whole site:

- extensive significant problems
- generally unsatisfactory with major localised problems
- generally satisfactory but with significant localised problems
- generally satisfactory but with minor localised problems
- optimal
- unknown (noted for a number of scheduled monuments that are below-ground and where their condition cannot be established).

For conservation areas, condition is categorised as: 'very bad', 'poor', 'fair' and 'optimal'.

If a site has suffered from heritage crime it is noted in the summary. Heritage crime is defined as any offence which harms the heritage asset or its setting and includes arson, graffiti, lead theft and vandalism.

OCCUPANCY/USE

For buildings (excluding places of worship) that can be occupied or have a use, the main vulnerability is vacancy or under-use. Occupancy (or use) is noted as follows:

- vacant
- part occupied
- occupied
- unknown
- not applicable

VULNERABILITY

Principal vulnerability is noted for archaeology assessments and may relate only to the part of the site that is at risk, and include:

- animal burrowing
- arable ploughing
- coastal erosion
- collapse
- deterioration in need of management
- scrub/tree growth
- visitor erosion

For parks and gardens, battlefields, wreck sites and conservation areas, vulnerability is noted as high, medium or low.

PRIORITY CATEGORY

Priority for action is assessed on a scale of A to F, where 'A' is the highest priority for a site which is deteriorating rapidly with no solution to secure its future, and 'F' is the lowest priority.

For buildings and structures and places of worship the following priority categories are used as an indication of trend and as a means of prioritising action:

- A Immediate risk of further rapid deterioration or loss of fabric; no solution agreed
- B Immediate risk of further rapid deterioration or loss of fabric; solution agreed but not yet implemented
- C Slow decay; no solution agreed
- D Slow decay; solution agreed but not yet implemented
- E Under repair or in fair to good repair, but no user identified; or under threat of vacancy with no obvious new user (applicable only to buildings capable of beneficial use)
- F Repair scheme in progress and (where applicable) end use or user identified; or functionally redundant buildings with new use agreed but not yet implemented.

For battlefields and wreck sites the following priority categories are used as a means of prioritising action:

- A No action/strategy identified or agreed (where trend is declining or unknown)
- B Action/strategy agreed but not yet implemented (where trend is declining or unknown)
- C No action/strategy identified or agreed (where trend is stable or improving)
- D Action/strategy agreed but not yet implemented (where trend is stable or improving)
- E Monitoring as appropriate (any trend)
- F Action implemented/strategy underway/scheme in progress (any trend)

Previous year priority categories are given in brackets, otherwise 'New entry' is noted.

'New entry – re-assessed' indicates an existing site on the Register that has been re-assessed using a different risk assessment methodology and is included on this year's Register under the new assessment type.

TREND

Trend for archaeology entries, parks and gardens, battlefields and wreck sites may relate only to the part of the site that is at risk and is categorised as:

- declining
- stable
- improving
- unknown

For conservation areas trend is categorised as:

- deteriorating
- deteriorating significantly
- no significant change
- improving
- improving significantly
- unknown

OWNERSHIP

A principal ownership category is given for each entry, and if sites are in divided ownership, a 'multiple' ownership category is noted.

CONTACT

This is the member of the Historic England local team who acts as a first point of contact for the case, and to whom enquiries should be addressed.

For conservation areas, the contact is the conservation/planning officer at the relevant local planning authority (indicated by 'LPA').

We are not in any sense agents for the owners of the sites included, but we will endeavour to put people in touch with them where appropriate.

- CA Conservation Area
- HE Historic England
- HLF Heritage Lottery Fund
- LB Listed Building
- LPA Local Planning Authority
- NP National Park
- PWS Protected Wreck Site
- RB Registered Battlefield
- RPG Registered Park and Garden
- SM Scheduled Monument
- UA Unitary Authority
- WHS World Heritage Site

Entries on the Register by local planning authority

Local planning authority	Building and structure entries	Place of worship entries	Archaeology entries	Park and garden entries	Battlefield entries	Wreck site entries	Conservation area entries
BLACKBURN WITH DARW	EN (UA)	-		-			
Blackburn with Darwen (UA)	I	I	0	0	0	0	2
BLACKPOOL (UA)		1		1			
Blackpool (UA)	2	I	0	0	0	0	0
CHESHIRE EAST (UA)		1		1			
Cheshire East (UA)	5	3	7		0	0	6
CHESHIRE WEST AND CHE	STER (UA)	1		1			
Cheshire West and Chester (UA)	8	7	10	0	0	0	3
CUMBRIA		1					
Allerdale	3	5	4	0	0	0	3
Barrow-in-Furness	0	I	0	0	0	0	0
Carlisle	6	3	13	0	0	0	I
Copeland	1	3	3	0	0	0	0
Eden	8	3	14	0	0	0	2
Lake District (NP)	12	3	26	0	0	0	0
South Lakeland	6	2	10	0	0	0	0
Yorkshire Dales (NP)	0	0	0	0	0	0	0
GREATER MANCHESTER							
Bolton	<u> </u>	2	0	0	0	0	2
Bury		2	0	0	0	0	2
Manchester	6	10	0	0	0	0	0
Oldham (ND)	2	7	0	0	0	0	I
Peak District (NP)	0	0	0	0	0	0	0
Rochdale	5	5	0	0	0	0	2
Salford	1	10	0	0	0	0	4
Stockport	3	10	1	0	0	0	1
Tameside Trafford	4	6	0	0	0	0	2
Wigan	0	2	0	0	0	0	2
HALTON (UA)	0	Ζ	0	0	0	0	Z
Halton (UA)	1	3	0	0	0	0	0
LANCASHIRE	I	5	0	0	0	0	0
Burnley	4	0	0	0	0	0	3
Chorley	3		2	0	0	0	0
Fylde	J	0	0	0	0	0	0
Hyndburn	2		U	0	0	0	2
Lancaster	5	j	3		0	0	
Pendle	0		0	0	0	0	
Preston	1	2	0	0	0	0	
Ribble Valley	2		4	0	0	0	0
Ribble Valley / South Ribble / Blackburn with Darwen (UA) [†]		0	0	I	0	0	0
Rossendale	2	3	0	0	0	0	2
South Ribble	0		0	0	0	0	0
West Lancashire	6		4	I	0	0	I
Wyre	0	2	0	0	0	0	0
MERSEYSIDE							
Knowsley	0	0	0	0	0	0	1
Liverpool	3	8	0	I	0	0	7
Sefton	2	2	1	0	0	0	6
St Helens	3	3	4	0	0	0	3
Wirral	2	4	I	2	0	0	2

Local planning authority	Building and structure entries	Place of worship entries	Archaeology entries	Park and garden entries	Battlefield entries	Wreck site entries	Conservation area entries
WARRINGTON (UA)							
Warrington (UA)	3	2	2	0	0	0	3
TOTAL	121	124	110	7	0	0	69

 † Sites that cross local planning authority boundaries

OWNER TYPE:

LIST ENTRY NUMBER:

BLACKBURN WITH DARWEN (UA)



SITE NAME: Summerhouse east of Turton Tower, Chapeltown Road (off), North Turton DESIGNATION: Listed Building grade II* CONDITION: Poor OCCUPANCY: Vacant/not in use PRIORITY CATEGORY: C (E)

Private

1241997

Summerhouse or hunting lodge associated with nearby country house known as Turton Tower. The main house is managed by the Local Authority as a museum but the summerhouse is in separate private ownership. Some repair work carried out in 2015 but the structure lacks an internal first floor and it requires further maintenance works to the roof and stonework to prevent further decline. Historic England has been working closely with the Local Authority to encourage a resolution. The summerhouse is situated on land that is currently for sale.

Contact: Tamsin Cooke 0161 242 1427

© Historic England Archive



SITE NAME:	Church of St Cuthbert, Blackburn Road, Darwen
DESIGNATION:	Listed Place of Worship grade II
CONDITION:	Poor
PRIORITY CATEGORY:	C (C)
OWNER TYPE:	Religious organisation
LIST ENTRY NUMBER:	1072434

Church of 1878, by Paley and Austin, completed 1907-8. Yellow sandstone with pink bands, slate roof. West tower, aisled nave, chancel with north vestry and south chapel in eclectic Gothic style. The stained glass window to the main road was rebuilt and repaired under the Historic England / Heritage Lottery Fund Repair Grants for Places of Worship scheme in 2015. Further work is required to address issues of damp and water ingress.

Contact: Tim Wilkins 0161 242 1419

© Buttress

SITE NAME:	Corporation Park Blackburn		
DESIGNATION:	Conservation Area, 4 LBs, RPG grade II*	NEW ENTRY ?:	No
CONDITION:	Poor	TREND:	Deteriorating
VULNERABILITY:	Low	CONTACT:	Jackie Whelan (LPA) 01254 585846
SITE NAME:	Richmond Terrace/St Johns, Blackburn		
DESIGNATION:	Conservation Area, 5 LBs	NEW ENTRY ?:	No
CONDITION:	Poor	TREND:	Deteriorating
CONDITION: VULNERABILITY:	Poor Medium	TREND: CONTACT:	Deteriorating Jackie Whelan (LPA) 01254 585846

BLACKPOOL (UA)

T 11

© I

· · ·			
A REAL	SITE NAME:	The Winter Gardens, Adelaide Street, Blackpool	Seaside entertainment complex built 1875-8 with later additions. Buildings were suffering from serious neglect
	DESIGNATION:	Listed Building grade II*	when acquired by Blackpool Council in 2010. A major investment programme of repair and refurbishment is now
Company Co	CONDITION:	Poor	underway. Parts of the complex are now restored and are well used while other areas offer scope for creative and
a Historic England	OCCUPANCY:	Part occupied/part in use	sustainable re-use. Historic England is working closely with
	PRIORITY CATEGORY:	E (E)	the Council and has recently contributed £80k towards a condition survey. The Council has also been successful in
	OWNER TYPE:	Local authority	securing a Stage 1 pass for a major scheme to be funde the Heritage Lottery Fund.
	LIST ENTRY NUMBER:	1072007	Contact: Peter Barlow 0161 242 1428
	SITE NAME:	Thanksgiving Shrine of Our Lady of Lourdes, Whinney Heys Road, Blackpool	Exemplary C20 war memorial thanksgiving chapel with magnificent interior. Vacant since 1998. The chapel's external appearance belies the extent of severe damage to
	DESIGNATION:	Listed Building grade II*	internal historic fabric. Now in the hands of the Historic Chapels Trust, which has implemented a scheme of urgent

		Road, Blackpool
© Historic England	DESIGNATION:	Listed Building grad
	CONDITION:	Good
	OCCUPANCY:	Vacant/not in use
	PRIORITY CATEGORY:	E (E)
	OWNER TYPE:	Charity (heritage)
		1207210

Е

Contact: Tim Wilkins 0161 242 1419

England.

repairs and refurbishment with the help of Historic

PRIORITY CATEGORIES

- Immediate risk of further rapid deterioration or loss of fabric; no
- solution agreed. Immediate risk of further rapid В deterioration or loss of fabric; solution agreed but not yet implemented.
- C Slow decay; no solution agreed.
- Slow decay; solution agreed but F not yet implemented. D Under repair or in fair to good repair, but no user identified; or under threat of vacancy with no

LIST ENTRY NUMBER:

obvious new user (applicable only to buildings capable of beneficial use)

1387319

Repair scheme in progress and (where applicable) end use or user identified; or functionally redundant buildings with new use agreed but not yet implemented.

NOTE Last year's priority category is shown in brackets (otherwise, New Entry is noted).

- Conservation Area Listed Building CA LB
- LPA
- Local Planning Authority National Park NP
- RPG
- Registered Park and Garden Scheduled Monument SM
- ΪA Unitary Authority World Heritage Site ŴĤS

HERITAGE AT RISK 2016 / NORTH WEST / BLACKPOOL (UA) / CHESHIRE EAST (UA)

SITE NAME:

DESIGNATION:

CONDITION:

OCCUPANCY:

PRIORITY CATEGORY:

SITE NAME:	Church of the Holy Trinity, Dean Street, Blackpool	Constructed in 1878 and 1894-5 to the designs of R K Freeman. East end and transepts built first as extensions to
DESIGNATION:	Listed Place of Worship grade II	an existing church. The high nave and five stage tower were added in the later phase. There is significant stained glass by
CONDITION:	Poor	Shrigley and Hunt in the south transept. High level inspection in 2015 found issues with high level masonry on
PRIORITY CATEGORY:	C (New entry)	the tower.
OWNER TYPE:	Religious organisation	
LIST ENTRY NUMBER:	1072008	Contact: Tim Wilkins 0161 242 1419
	DESIGNATION: CONDITION: PRIORITY CATEGORY: OWNER TYPE:	Dean Street, Blackpool DESIGNATION: Listed Place of Worship grade II CONDITION: Poor PRIORITY CATEGORY: C (New entry) OWNER TYPE: Religious organisation

© Historic England

© Histori

CHESHIRE EAST (UA)

	SITE NAME:	Big Fenton, Peover Lane, Buglawton, Congleton	C16 timber-framed house. Some repair work is needed to the timber frame and infill panels. Discussions with the
	DESIGNATION:	Listed Building grade II*	owner are on-going about undertaking the removal of vegetation to the central and north wings.
	CONDITION:	Poor	
	OCCUPANCY:	Part occupied/part in use	
	PRIORITY CATEGORY:	C (C)	
	OWNER TYPE:	Private	
pric England	LIST ENTRY NUMBER:	1106368	Contact: Tamsin Cooke 0161 242 1427

Barn and farm buildings at Demesne Farm, Doddington

Park, Doddington

Vacant/not in use

Poor

C (C)

Listed Building grade II*









Contraction Property	OWNER TYPE:	Private	
	LIST ENTRY NUMBER:	1138505	Contact: Marie Smallwood 01612421430
SITE NAME: DESIGNATION: CONDITION:	Delves Hall (otherwise known as Doddington Castle), Doddington Park, Doddington	C14 tower with late C16/early C17 external stair. Roofed. Located 500 metres north of Doddington Hall in parkland landscaped by Lancelot 'Capability' Brown in the 1770s, but	
	Listed Building grade I, RPG grade II	now used as arable farmland. Building suffering from erosion and cracks. Urgent repairs are needed. Discussions are ongoing about securing the necessary repairs in	
	Very bad	association with the proposed conversion of Doddington Hall to a hotel.	
	OCCUPANCY:	N/A	
	PRIORITY CATEGORY:	A (A)	
OWNER TYPE:	OWNER TYPE:	Private	
	LIST ENTRY NUMBER:	1330165	Contact: Marie Smallwood 01612421430

© Historic England Archive	SITE NAME:	Doddington Hall, Doddington Park, Doddington	Country house built between 1777 and 1790 by Samuel Wyatt. Park landscaped by Lancelot Brown in 1770s, which
	DESIGNATION:	Listed Building grade I, RPG grade II	now has few remaining trees due to intensive arable agriculture. Grant aid from Historic England has enabled a major programme of repairs to make the basic fabric of the
	CONDITION:	Poor	building wind and watertight. A planning and listed building consent application to convert the Hall into a hotel has
	OCCUPANCY:	Vacant/not in use	been recently approved by the Local Authority.
	PRIORITY CATEGORY:	E (E)	
	OWNER TYPE:	Private	
	LIST ENTRY NUMBER:	1136840	Contact: Marie Smallwood 01612421430

PRIORITY CATEGORIES

- Immediate risk of further rapid deterioration or loss of fabric; no А
- solution agreed. Immediate risk of further rapid deterioration or loss of fabric; В solution agreed but not yet implemented.
- C Slow decay; no solution agreed.
- Slow decay; solution agreed but F not yet implemented. Under repair or in fair to good repair, but no user identified; or under threat of vacancy with no obvious powy user (coplicable only

D

Е

- obvious new user (applicable only to buildings capable of beneficial use).
- Repair scheme in progress and (where applicable) end use or user identified; or functionally redundant buildings with new use agreed but not yet implemented.
- NOTE Last year's priority category is shown in brackets (otherwise, New Entry is noted).

ABBREVIATIONS

Barn and farm buildings built between 1771 and 1790 by Samuel Wyatt, located 750 metres north west of

Doddington Hall. Suffering from long term neglect. Some urgent stabilisation and repair works have been carried out,

including propping of the roof structure.

- CA
- LB LPA
- Conservation Area Listed Building Local Planning Authority National Park NP RPG
- Registered Park and Garden Scheduled Monument SM

UA Unitary Authority WHS World Heritage Site

HERITAGE AT RISK 2016 / NORTH WEST / CHESHIRE EAST (UA)

	SITE NAME:	Tabley Old Hall, Chester Road, Tabley Inferior	Former timber manor house on moated island. Derelict since abandonment in the 1920s, evacuated following
	DESIGNATION:	Scheduled Monument and Listed Building grade II*, RPG grade II	considerable subsidence due to nearby brine pumping. Historic England's Research Team has completed phase one of a research project to enhance understanding of th
	CONDITION:	Very bad	site. The owner's agents have progressed removal of mos
	OCCUPANCY:	Vacant/not in use	unstable trees near the structure following agreement from Natural England. Discussions are on-going concerning long
	PRIORITY CATEGORY:	B (A)	term management of wider site.
	OWNER TYPE:	Crown	
© Historic England	LIST ENTRY NUMBER:	1012354 and 1139011	Contact: Tamsin Cooke 0161 242 1427
	SITE NAME:	Church of St Phillip, Church Lane, Alderley Edge	Designed by Crowther and built in 1853, of sandstone rubble with ashlar dressings. Generally a well maintained
A	DESIGNATION:	Listed Place of Worship grade II*	church but built-in iron cramps have resulted in a failu the spire. A fracture line is evident around the head of upper lucarnes and the central holding-down rod thro the apex of the spire has split the surrounding stone.
	CONDITION:	Very bad	
A CALLYNE	PRIORITY CATEGORY:	F (B)	application to the Heritage Lottery Fund Grants for Place
	OWNER TYPE:	Religious organisation	of Worship scheme has been sucessful, with work on site during the summer of 2016.
	LIST ENTRY NUMBER:	1138867	Contact: Peter Barlow 0161 242 1428
© Historic England			
بللل ٤	SITE NAME:	Church of St Peter, Chapel Street, Congleton	Town centre church of 1740 in Georgian neoclassical style with Gothic pinnacled west tower completed in 1786. Iro
	DESIGNATION:	Listed Place of Worship grade I, CA	casement windows with semi-circular heads. The interior has galleries to three sides carried on Roman Doric columns off square piers. Almost fully complete boxed
ALL DE LINK	CONDITION:	Poor	pews to nave, aisles and galleries. There are problems of iron corrosion to the windows which has a

© Historic England

A STATE OF A

	SITE NAME:	Church of St Michael and All Angels, Middlewich, Middlewich	Town centre church predominantly dated c1500. The crenellated western tower with diagonal buttresses echoes
	DESIGNATION:	Listed Place of Worship grade II*, CA	the side aisle parapet and crocketed pinnacles. Four and a half bay nave with eastern chapels with screens adjoining the chancel. North chapel has basket arched truss on
Life III' MANA	CONDITION:	Very bad	carved corbels. Significant instability associated with the pinnacles to the aisle parapet walls, which have been
	PRIORITY CATEGORY:	B (A)	temporarily removed after growing concerns about public
and a second sec	OWNER TYPE:	Religious organisation	safety. The church has been successful with a Heritage Lottery Fund Grants for Places of Worship application.
and the second sec	LIST ENTRY NUMBER:	1138795	Contact: Peter Barlow 0161 242 1428

© Historic England

SITE NAME:World War II defences of the former airfield of RAF Cranage,					
CONDITION:Generally satisfactory but with significant localised problemsTREND:DecliningPRINCIPAL VULNERABILITY:Scrub/tree growthNEW ENTRY?:NoOWNER TYPE:Mixed, multiple ownersCONTACT:Andrew Davison 0161 242 1412SITE NAME:Foxtwist moated site, two fishponds and connecting channels, Prestburger1011864DESIGNATION:Scheduled MonumentLIST ENTRY NUMBER:1011864CONDITION:Extensive significant problemsTREND:DecliningPRINCIPAL VULNERABILITY:Arable ploughingNEW ENTRY?:No	SITE NAME:	World War II defences of the former airfield of RAF Cranage, Cranage / Byley			
CONDITION:problemsproblemsDecliningPRINCIPAL VULNERABILITY:Scrub/tree growthNEW ENTRY:NoOWNER TYPE:Mixed, multiple ownersCONTACT:Andrew Davison 0161 242 1412SITE NAME:Foxtwist moated site, two fishponds and connecting transls, PrestburgIntervolution 0161 242 1412DESIGNATION:Scheduled MonumentLIST ENTRY NUMBER:1011864CONDITION:Extensive significant problemsTREND:DecliningPRINCIPAL VULNERABILITY:Arable ploughingNEW ENTRY?:No	DESIGNATION:	Scheduled Monument	LIST ENTRY NUMBER:	1020762	
OWNER TYPE:Mixed, multiple ownersCONTACT:Andrew Davison 0161 242 1412SITE NAME:Foxtwist moated site, two fishponds and connecting channels, PrestburgerDESIGNATION:Scheduled MonumentLIST ENTRY NUMBER:CONDITION:Extensive significant problemsTREND:PRINCIPAL VULNERABILITY:Arable ploughingNEW ENTRY?:	CONDITION:		TREND:	Declining	
SITE NAME: Foxtwist moated site, two fishponds and connecting knewster DESIGNATION: Scheduled Monument CONDITION: Extensive significant problems PRINCIPAL VULNERABILITY: Arable ploughing	PRINCIPAL VULNERABILITY:	Scrub/tree growth	NEW ENTRY ?:	No	
DESIGNATION:Scheduled MonumentLIST ENTRY NUMBER:1011864CONDITION:Extensive significant problemsTREND:DecliningPRINCIPAL VULNERABILITY:Arable ploughingNEW ENTRY?:No	OWNER TYPE:	Mixed, multiple owners	CONTACT:	Andrew Davison 0161 242 1412	
CONDITION: Extensive significant problems TREND: Declining PRINCIPAL VULNERABILITY: Arable ploughing NEW ENTRY?: No		Foxtwist moated site, two fishponds and connecting channels, Prestbury			
PRINCIPAL VULNERABILITY: Arable ploughing NEW ENTRY?: No	SITE NAME:	Foxtwist moated site, two fishponds and connectin	g channels, Prestbu	ıry	
		· •			
OWNER TYPE: Private CONTACT: Tamsin Cooke 0161 242 1427	DESIGNATION:	Scheduled Monument	LIST ENTRY NUMBER:	1011864	
	DESIGNATION: CONDITION:	Scheduled Monument Extensive significant problems	LIST ENTRY NUMBER: TREND:	1011864 Declining	

PRIORITY CATEGORIES

Immediate risk of further rapid deterioration or loss of fabric; no А

Immediate risk of further rapid deterioration or loss of fabric; solution agreed but not yet В implemented.

C Slow decay; no solution agreed.

PRIORITY CATEGORY:

LIST ENTRY NUMBER:

OWNER TYPE:

A(C)

1330322

Religious organisation

 D Slow decay: solution agreed but F not yet implemented.
 E Under repair or in fair to good repair, but no user identified; or under threat of vacancy with no obvious new user (applicable only to buildings capable of beneficial use) use).

Repair scheme in progress and (where applicable) end use or user identified; or functionally redundant buildings with new use agreed but not yet implemented.

NOTE Last year's priority category is shown in brackets (otherwise, New Entry is noted).

disproportionate effect on the stained glass. There is a

inconsistent bonding to the timber support laths.

Contact: Peter Barlow 0161 242 1428

considerable detachment risk for the plaster ceilings due to

ABBREVIATIONS

CA LB

LPA NP RPG SM

- Conservation Area Listed Building Local Planning Authority National Park Registered Park and Garden Scheduled Monument

UA Unitary Authority WHS World Heritage Site

HERITAGE AT RISK 2016 / NORTH WEST / CHESHIRE EAST (UA)

SITE NAME:	Round cairn 200	metres south west of Sutton Hall,	Sutton		
DESIGNATION:	Scheduled Monur	nent	LIST ENTRY NUMBER:	1007397	
CONDITION:	Generally unsatisf problems	actory with major localised	TREND:	Declining	
PRINCIPAL VULNERABILITY:	Stock erosion - m	oderate	NEW ENTRY ?:	No	
OWNER TYPE:	Private		CONTACT:	Tamsin Cooke 0161 242 1427	
SITE NAME:	Brine pumps at B	rooks Lane, Middlewich			
DESIGNATION:	Scheduled Monur	nent	LIST ENTRY NUMBER:	1020122	
CONDITION:	Generally unsatisf problems	actory with major localised	TREND:	Declining	
PRINCIPAL VULNERABILITY:	Deterioration - in	need of management	NEW ENTRY?:	No	
OWNER TYPE:	Local authority		CONTACT:	Tamsin Cooke 0161 242 1427	
SITE NAME:	Moated site and f	ishpond north east of Wood Farm	n, Woolstanwood		
DESIGNATION:	Scheduled Monur	nent	LIST ENTRY NUMBER:	1017838	
CONDITION:	Generally unsatisf problems	actory with major localised	TREND:	Stable	
PRINCIPAL VULNERABILITY:	Arable ploughing		NEW ENTRY?:	No	
OWNER TYPE:	Private, multiple c	owners	CONTACT:	Tamsin Cooke 0161 242 1427	
	SITE NAME:	Crewe Hall, Crewe Green / Weston	Degraded mid-C19 formal gardens by WA Ne associated with a country house, with remains		
	DESIGNATION: Registered Park and Garden grade II, 8 LBs		landscaped park on which William Eames and Humphry Repton are said to have worked. The Hall is now a hote with adjoining conference centre and spa and associated car parking dominating the former pleasure grounds. A large poplar plantation currently occupies the site of a former substantial lake, once the centrepiece of the parkland landscape.		
	CONDITION: Generally unsatisfactory with major localised problems				
	VULNERABILITY: High				
the second	TREND:	Declining			
) Historic England	NEW ENTRY?:	No			
	OWNER TYPE:	OWNER TYPE: Mixed, multiple owners			
		LIST ENTRY NUMBER: 1000124 Contact: Chris Mayes 0191 269 1226			
	LIST ENTRY NUMBER:	1000124	Contact: Chris M	1ayes 0191 269 1226	
SITE NAME:		1000124 noated site and gatehouse, Cheste			
	Tabley Old Hall r Scheduled Monur				
designation:	Tabley Old Hall r	noated site and gatehouse, Cheste nent and Listed Building grade II*,	r Road, Tabley Infe	erior 1012354 and 1139011	
DESIGNATION: CONDITION:	Tabley Old Hall r Scheduled Monur RPG grade II	noated site and gatehouse, Cheste nent and Listed Building grade II*,	er Road, Tabley Infe	erior	
DESIGNATION: CONDITION: PRINCIPAL VULNERABILITY:	Tabley Old Hall r Scheduled Monur RPG grade II Extensive significa	noated site and gatehouse, Cheste nent and Listed Building grade II*,	r Road, Tabley Infe LIST ENTRY NUMBER: TREND:	erior 1012354 and 1139011 Declining	
DESIGNATION: CONDITION: PRINCIPAL VULNERABILITY: OWNER TYPE:	Tabley Old Hall r Scheduled Monur RPG grade II Extensive significa Collapse Crown	noated site and gatehouse, Cheste nent and Listed Building grade II*,	r Road, Tabley Infe LIST ENTRY NUMBER: TREND: NEW ENTRY?:	erior 1012354 and 1139011 Declining No	
DESIGNATION: CONDITION: PRINCIPAL VULNERABILITY: OWNER TYPE: SITE NAME:	Tabley Old Hall r Scheduled Monur RPG grade II Extensive significa Collapse Crown	noated site and gatehouse, Cheste nent and Listed Building grade II*, nt problems avenham Close, Tytherington	r Road, Tabley Infe LIST ENTRY NUMBER: TREND: NEW ENTRY?:	erior 1012354 and 1139011 Declining No	
DESIGNATION: CONDITION: PRINCIPAL VULNERABILITY: OWNER TYPE: SITE NAME: DESIGNATION:	Tabley Old Hall r Scheduled Monur RPG grade II Extensive signification Collapse Crown Bowl barrow in L Scheduled Monur	noated site and gatehouse, Cheste nent and Listed Building grade II*, nt problems avenham Close, Tytherington	r Road, Tabley Infe LIST ENTRY NUMBER: TREND: NEW ENTRY?: CONTACT:	erior 1012354 and 1139011 Declining No Tamsin Cooke 0161 242 1427	
DESIGNATION: CONDITION: PRINCIPAL VULNERABILITY: OWNER TYPE: SITE NAME: DESIGNATION: CONDITION:	Tabley Old Hall r Scheduled Monur RPG grade II Extensive signification Collapse Crown Bowl barrow in L Scheduled Monur Generally satisfaction	noated site and gatehouse, Cheste nent and Listed Building grade II*, nt problems avenham Close, Tytherington nent	Image: Road, Tabley Infe LIST ENTRY NUMBER: TREND: NEW ENTRY?: CONTACT:	erior 1012354 and 1139011 Declining No Tamsin Cooke 0161 242 1427	
SITE NAME: DESIGNATION: CONDITION: PRINCIPAL VULNERABILITY: OWNER TYPE: SITE NAME: DESIGNATION: CONDITION: PRINCIPAL VULNERABILITY: OWNER TYPE:	Tabley Old Hall r Scheduled Monur RPG grade II Extensive signification Collapse Crown Bowl barrow in L Scheduled Monur Generally satisfaction problems	noated site and gatehouse, Cheste nent and Listed Building grade II*, nt problems avenham Close, Tytherington nent	r Road, Tabley Infe LIST ENTRY NUMBER: TREND: NEW ENTRY?: CONTACT: LIST ENTRY NUMBER: TREND:	erior 1012354 and 1139011 Declining No Tamsin Cooke 0161 242 1427 1011119 Declining	
DESIGNATION: CONDITION: PRINCIPAL VULNERABILITY: OWNER TYPE: SITE NAME: DESIGNATION: CONDITION: PRINCIPAL VULNERABILITY: OWNER TYPE:	Tabley Old Hall r Scheduled Monur RPG grade II Extensive signification Collapse Crown Bowl barrow in L Scheduled Monur Generally satisfaction problems Digging Local authority	noated site and gatehouse, Cheste nent and Listed Building grade II*, nt problems avenham Close, Tytherington nent	Image: Road, Tabley Infe Ist ENTRY NUMBER: TREND: NEW ENTRY?: CONTACT: Ist ENTRY NUMBER: TREND: NEW ENTRY?: Ist ENTRY NUMBER: TREND: NEW ENTRY?	erior 1012354 and 1139011 Declining No Tamsin Cooke 0161 242 1427 1011119 Declining No	
DESIGNATION: CONDITION: PRINCIPAL VULNERABILITY: OWNER TYPE: SITE NAME: DESIGNATION: CONDITION: PRINCIPAL VULNERABILITY: OWNER TYPE: SITE NAME: SITE NAME:	Tabley Old Hall r Scheduled Monur RPG grade II Extensive signification Collapse Crown Bowl barrow in L Scheduled Monur Generally satisfaction problems Digging Local authority	noated site and gatehouse, Cheste nent and Listed Building grade II*, nt problems avenham Close, Tytherington nent tory but with significant localised derley Edge / Nether Alderley	Image: Road, Tabley Infe Ist ENTRY NUMBER: TREND: NEW ENTRY?: CONTACT: Ist ENTRY NUMBER: TREND: NEW ENTRY?: Ist ENTRY NUMBER: TREND: NEW ENTRY?	erior 1012354 and 1139011 Declining No Tamsin Cooke 0161 242 1427 1011119 Declining No	
DESIGNATION: CONDITION: PRINCIPAL VULNERABILITY: OWNER TYPE: SITE NAME: DESIGNATION: CONDITION: PRINCIPAL VULNERABILITY:	Tabley Old Hall r Scheduled Monur RPG grade II Extensive signification Collapse Crown Bowl barrow in L Scheduled Monur Generally satisfaction problems Digging Local authority	noated site and gatehouse, Cheste nent and Listed Building grade II*, nt problems avenham Close, Tytherington nent tory but with significant localised derley Edge / Nether Alderley	r Road, Tabley Infe LIST ENTRY NUMBER: TREND: NEW ENTRY?: CONTACT: LIST ENTRY NUMBER: TREND: NEW ENTRY?: CONTACT:	erior 1012354 and 1139011 Declining No Tamsin Cooke 0161 242 1427 1011119 Declining No Tamsin Cooke 0161 242 1427	

PRIORITY CATEGORIES

Immediate risk of further rapid deterioration or loss of fabric; no А

B Immediate risk of further rapid deterioration or loss of fabric; solution agreed.
 C Slow decay; no solution agreed.

use).

D Slow decay; solution agreed but F not yet implemented.
 E Under repair or in fair to good repair, but no user identified; or under threat of vacancy with no obvious new user (applicable only to buildings capable of beneficial use)

Repair scheme in progress and (where applicable) end use or user identified; or functionally redundant buildings with new use agreed but not yet implemented.

NOTE Last year's priority category is shown in brackets (otherwise, New Entry is noted).

- CA Conservation Area LB Listed Building LPA Local Planning Authon NP National Park RPG Registered Park and 0 SM Scheduled Monumen UA Unitary Authority WHS World Heritage Site
 - Conservation Area Listed Building Local Planning Authority National Park Registered Park and Garden Scheduled Monument

HERITAGE AT RISK 2016 / NORTH WEST / CHESHIRE EAST (UA) / CHESHIRE WEST AND CHESTER (UA)

		ND CHESTER (GA)	
SITE NAME:	Christ Church Macclesfield		
DESIGNATION:	Conservation Area, 16 LBs	NEW ENTRY ?:	No
CONDITION:	Poor	TREND:	Deteriorating
VULNERABILITY:	Low	CONTACT:	Andrew Ramshall (LPA) 01625 383734
SITE NAME:	Congleton West Street, Town Centre, C	Congleton, Congleton	
DESIGNATION:	Conservation Area, 23 LBs	NEW ENTRY ?:	No
CONDITION:	Poor	TREND:	Deteriorating
VULNERABILITY:	Low	CONTACT:	Andrew Ramshall (LPA) 01625 383734
SITE NAME:	Congleton, Lawton Street/Moody Street	, Congleton, Congleton	
DESIGNATION:	Conservation Area, 46 LBs	NEW ENTRY ?:	No
CONDITION:	Poor	TREND:	Deteriorating
VULNERABILITY:	Low	CONTACT:	Andrew Ramshall (LPA) 01625 383734
SITE NAME:	Knutsford Legh Road, Knutsford, Knutsf	ord	
DESIGNATION:	Conservation Area, 25 LBs	NEW ENTRY ?:	No
CONDITION:	Poor	TREND:	Deteriorating
VULNERABILITY:	Low	CONTACT:	Andrew Ramshall (LPA) 01625 383734
SITE NAME:	Middlewich Town Centre, Middlewich		
DESIGNATION:	Conservation Area, 5 LBs	NEW ENTRY ?:	No
CONDITION:	Very bad	TREND:	No significant change
VULNERABILITY:	Medium	CONTACT:	Andrew Ramshall (LPA) 01625 383734

CHESHIRE WEST AND CHESTER (UA)

	SITE NAME:	Stanlow Abbey Cistercian Monastery and Monastic Grange	Late C12 monastery with a cell and grange from the late C13 incorporated in C18 buildings. Overgrown and
	DESIGNATION:	Scheduled Monument	collapsing. Access difficult. Historic England has carried our a desk based assessment to improve understanding of the
	CONDITION:	Very bad	site. Historic England and the Council continue to seek a sustainable solution with the owners to stabilise the
AN LAS	OCCUPANCY:	N/A	upstanding remains and secure the below-ground
	PRIORITY CATEGORY:	A (A)	archaeology.
	OWNER TYPE:	Commercial company	
Archive	LIST ENTRY NUMBER:	1011117	Contact: Tamsin Cooke 0161 242 1427

© Historic England A



Moat bridge in red sandstone of CI5 origins, now of CI8 SITE NAME: Bridge over moat, Hulme Hall appearance. The structure is in dilapidated condition with Lane, Allostock cement mortar joints. The repair to the neighbouring hall DESIGNATION: Listed Building grade II*, SM has been completed and further works are awaited to address the condition of the bridge. Advice provided to CONDITION: Poor owner, awaiting confirmation of commencement of repairs. OCCUPANCY: N/A PRIORITY CATEGORY: D (C) OWNER TYPE: Private LIST ENTRY NUMBER: 1138456 Contact: Tamsin Cooke 0161 242 1427

© Historic England

PRIORITY CATEGORIES

- Immediate risk of further rapid deterioration or loss of fabric; no А
- solution agreed. Immediate risk of further rapid deterioration or loss of fabric; в solution agreed but not yet implemented.
- C Slow decay; no solution agreed.
- Slow decay; solution agreed but F not yet implemented.

D

Е

Under repair or in fair to good repair, but no user identified; or under threat of vacancy with no obvious new user (applicable only to buildings capable of beneficial use).

Repair scheme in progress and (where applicable) end use or user identified; or functionally redundant buildings with new use agreed but not yet implemented.

NOTE Last year's priority category is shown in brackets (otherwise, New Entry is noted).

- Conservation Area Listed Building Local Planning Authority National Park CA
- LB LPA
- NP RPG
- Registered Park and Garden Scheduled Monument SM
- UA Unitary Authority WHS World Heritage Site

HERITAGE AT RISK 2016 / NORTH	H WEST / CHESHIRE WI	est and chester (UA)	
	SITE NAME:	Aston dovecote, Aston	Dovecote, 1691, of Flemish bond brown brick. Roofless,
	DESIGNATION:	Scheduled Monument and Listed Building grade II	with deterioration to the walls of the building. Ownership of the dovecote has now been established but discussions regarding stabilisation and repair have stagnated.
	CONDITION:	Very bad	Considerable risk of collapse to the upper course of masonry with the establishment of mature ivy and woody
	OCCUPANCY:	Vacant/not in use	vegetation. The interior is strewn with debris and an
A second se	PRIORITY CATEGORY:	A (A)	accumulation of composting vegetation.
	OWNER TYPE:	Private	
© Historic England	LIST ENTRY NUMBER:	1018703 and 1253143	Contact: Peter Barlow 0161 242 1428
	SITE NAME:	Central General Service Hangar, South Road, Hooton, Ellesmere Port	One of a group of three former World War I aircraft hangars. Substantial repairs to massive valley gutter implemented with grant support from Historic England.
	DESIGNATION:	Listed Building grade II*	New roof surface has been installed, a significant improvement to the condition of the building. Proposals
	CONDITION:	Poor	are in development to undertake final set of outstanding
	OCCUPANCY:	Occupied/in use	repairs. Owned by a trust dedicated to its restoration and largely used at present as a storage facility.
	PRIORITY CATEGORY:	F (F)	
	OWNER TYPE:	Charity (heritage)	
© Chris Grocott, Hooton Park Trust	LIST ENTRY NUMBER:	1075378	Contact: Tim Wilkins 0161 242 1419
	SITE NAME:	Northern General Service Hangar, South Road, Hooton, Ellesmere Port	One of a group of three former World War I aircraft hangars. Now vacant with significant roof collapse. Owned by a trust dedicated to securing its future. Disucssions are
	DESIGNATION:	Listed Building grade II*	on-going regarding options for the future of this hangar.
	CONDITION:	Very bad	
	OCCUPANCY:	Vacant/not in use	
	PRIORITY CATEGORY:	A (A)	
	OWNER TYPE:	Charity (heritage)	
© Historic England	LIST ENTRY NUMBER:	1075377	Contact: Tim Wilkins 0161 242 1419
	SITE NAME:	Southern General Service Hangar, South Road, Hooton, Ellesmere Port	One of a group of three former World War I aircraft hangars. Partially used for storage, but roof deteriorating and needing urgent and comprehensive repair works.
	DESIGNATION:	Listed Building grade II*	Owned by a trust dedicated to its restoration, which is seeking to raise the substantial funds required. Roof repairs
	CONDITION:	Very bad	are in progress, grant aided by Historic England.
Presentation in the Present	OCCUPANCY:	Part occupied/part in use	
A PARTY STREET	PRIORITY CATEGORY:	F (F)	
	OWNER TYPE:	Charity (heritage)	
© Ellesmere Port and Neston Borough Council	LIST ENTRY NUMBER:	1242397	Contact: Tim Wilkins 0161 242 1419
1.00	SITE NAME:	Calveley Old Hall, Chapel Lane, Handley	House built 1684 for Lady Mary Calveley. Remodelled in 1818 for Sir Thomas Legh of Lyme. Some C20 alterations. Major causes for concern include the roof, brickwork and
	DESIGNATION:	Listed Building grade II*	external joinery. There have been discussions with the
	CONDITION:	Poor	owner about the most urgently needed repairs. Long term solution still required.
	OCCUPANCY:	Part occupied/part in use	
	PRIORITY CATEGORY:	C (C)	
- Date of the	OWNER TYPE:	Private	
© Historic England	LIST ENTRY NUMBER:	1278640	Contact: Tamsin Cooke 0161 242 1427

PRIORITY CATEGORIES

- Immediate risk of further rapid deterioration or loss of fabric; no А
- B Immediate risk of further rapid deterioration or loss of fabric; solution agreed.
 C Slow decay; no solution agreed.

 D Slow decay; solution agreed but F not yet implemented.
 E Under repair or in fair to good repair, but no user identified; or under threat of vacancy with no obvious new user (applicable only to buildings capable of beneficial use) use).

Repair scheme in progress and (where applicable) end use or user identified; or functionally redundant buildings with new use agreed but not yet implemented.

NOTE Last year's priority category is shown in brackets (otherwise, New Entry is noted).

- CA Conservation Area LB Listed Building LPA Local Planning Authon NP National Park RPG Registered Park and 0 SM Scheduled Monumen UA Unitary Authority WHS World Heritage Site
 - Conservation Area Listed Building Local Planning Authority National Park Registered Park and Garden Scheduled Monument

HERITAGE AT RISK 2016 / NORTH WEST / CHESHIRE WEST AND CHESTER (UA)

	SITE NAME:	Utkinton Hall, Utkinton Lane, Utkinton	Manor house, C17 origins, but complex design and evolution. Now used as a farmhouse. Roof flashings,
	DESIGNATION:	Listed Building grade I	rainwater goods and windows in poor condition with a general lack of maintenance. Minor repairs to roof and
	CONDITION:	Poor	guttering have been carried out. Discussions with the owner have not proven successful and no long-term
	OCCUPANCY:	Part occupied/part in use	solution has been identified.
	PRIORITY CATEGORY:	C (C)	
	OWNER TYPE:	Private	
© Cheshire West and Chester	LIST ENTRY NUMBER:	1329835	Contact: Tamsin Cooke 0161 242 1427



Å	SITE NAME:	Church of St Paul, Boughton, Chester	Church of 1876, extended in 1902 by John Douglas with richly painted interior in robust Arts and Crafts manner.	
	DESIGNATION:	Listed Place of Worship grade II*, CA	High quality stained glass by Kempe and Morris. Vulnerable due to the very poor condition of the electrical installation which represents a significant fire risk to the church fabric,	
	CONDITION:	Very bad	rendering the building temporarily unusable.	
	PRIORITY CATEGORY:	A (A)		
	OWNER TYPE:	Religious organisation		
	LIST ENTRY NUMBER:	1375705	Contact: Peter Barlow 0161 242 1428	

© Historic England



	SITE NAME:	Church of St John the Baptist, Vicars Lane, Chester	Built of local red sandstone, and close to the remains of the Roman amphitheatre, this church building has the
	DESIGNATION:	Listed Place of Worship grade I, CA	scheduled ancient ruins of the CII to CI2 cathedral integrated into its fabric. The most recent repair work has concentrated on the high level stonework and the
	CONDITION:	Poor	replacement of the nave and chancel roof. A further phase of work is required to the lower transept roof.
	PRIORITY CATEGORY:	C (C)	of work is required to the lower transept root.
	OWNER TYPE:	Religious organisation	
	LIST ENTRY NUMBER:	1375977	Contact: Peter Barlow 0161 242 1428

© Historic England

	SITE NAME:	Christ Church, Neston Road, Willaston	Parish church 1854, north aisle added in 1926. Tooled red Bunter sandstone in squared course rubble with ashlar
	DESIGNATION:	Listed Place of Worship grade II, CA	dressings. Concern about water ingress, particularly to rear (northern) extension where there is a mix of interlinking junction details.
	CONDITION:	Poor	
	PRIORITY CATEGORY:	C (C)	
T	OWNER TYPE:	Religious organisation	
	LIST ENTRY NUMBER:	1387703	Contact: Peter Barlow 0161 242 1428

© Historic England



	SITE NAME:	Church of St John the Baptist, Church Lane, Aldford	Church, 1866, by John Douglas, built at the expense of 2nd Marquis of Westminster. Three-stage tower with recessed
	DESIGNATION:	Listed Place of Worship grade II, CA	octagonal spire. Signs of damp where rainwater goods have failed in the past, particularly emphasised by leaching of salts from mortar and masonry.
	CONDITION:	Poor	
a gas	PRIORITY CATEGORY:	C (C)	
1 ×	OWNER TYPE:	Religious organisation	
	LIST ENTRY NUMBER:	1135984	Contact: Peter Barlow 0161 242 1428

© Historic England

PRIORITY CATEGORIES

- Immediate risk of further rapid deterioration or loss of fabric; no А
- Immediate risk of further rapid deterioration or loss of fabric; solution agreed but not yet В implemented.
- C Slow decay; no solution agreed.

 D Slow decay; solution agreed but F not yet implemented.
 E Under repair or in fair to good repair, but no user identified; or under threat of vacancy with no obvious new user (applicable only to buildings capable of beneficial use) use).

Repair scheme in progress and (where applicable) end use or user identified; or functionally redundant buildings with new use agreed but not yet implemented.

NOTE Last year's priority category is shown in brackets (otherwise, New Entry is noted).

- CA Conservation Area LB Listed Building LPA Local Planning Authon NP National Park RPG Registered Park and 0 SM Scheduled Monumen UA Unitary Authority WHS World Heritage Site Conservation Area Listed Building Local Planning Authority National Park Registered Park and Garden Scheduled Monument

HERITAGE AT RISK 2016 / NORTH WEST / CHESHIRE WEST AND CHESTER (UA)

	SITE NAME:	Church of St Mary, Aldersey Green Lane, Coddington	Built 1833, with c1916 porch. Sandstone with grey slate roof. Stone bellcote with short square, concave spire,
	DESIGNATION:	Listed Place of Worship grade II, CA	crenellated parapet and two light bell-openings. Signs of damp to the north elevation as well as signs of movement to the porch, where the mortar fillet is opening up.
	CONDITION:	Poor	
	PRIORITY CATEGORY:	C (C)	
	OWNER TYPE:	Religious organisation	
	LIST ENTRY NUMBER:	1230235	Contact: Peter Barlow 0161 242 1428

© Historic England

18. T	SITE NAME:	ThreapwoodListed Place of Worship grade II*PoorC (C)Religious organisation	An intact rectangular plan church with iron galleries to three sides, dated 1815, which was formerly an
	DESIGNATION:	Listed Place of Worship grade II*	general condition. This includes: downpipes; some
	CONDITION:	Poor	
	PRIORITY CATEGORY:	C (C)	
• • PR	OWNER TYPE:	Religious organisation	
	LIST ENTRY NUMBER:	1129936	Contact: Peter Barlow 0161 242 1428

© Historic England

	SITE NAME:	United Reformed Church, Over (former Congregational Church, Over), Winsford	Former Congregational church built in 1864-5 to the design of John Douglas. The porch to the east with gallery and organ chamber was added c1900. It has a distinctive
	DESIGNATION:	Listed Place of Worship grade II	appearance, constructed of red brick with ashlar stone dressings and a patterned slate roof. Contains areas of
	CONDITION:	Very bad	weathered brickwork.
000	PRIORITY CATEGORY:	A (New entry)	
	OWNER TYPE:	Religious organisation	
	LIST ENTRY NUMBER:	1160821	Contact: Peter Barlow 0161 242 1428

© Historic England

SITE NAME:Stanlow Abbey Cistercian monastery and monastic grageDESIGNATION:Scheduled MonumentLIST ENTRY NUMBER:101117CONDITION:Extensive significant problemsTREND:DecliningPRINCIPAL VULNERABILITY:Scrub/tree growthNEW ENTRY:NoOWNER TYPE:Commercial companyCONTACT:Tamsin Cooke 0161 242 1427SITE NAME:Roman camp at Stamford Lodge, 350m north west / Stamford HollserFarm, ChristletonDESIGNATION:Scheduled MonumentLIST ENTRY NUMBER:1014380CONDITION:Extensive significant problemsTREND:StableCONDITION:Extensive significant problemsTREND:StablePRINCIPAL VULNERABILITY:Arable ploughingNEW ENTRY:NoOWNER TYPE:PrivateCONTACT:Tamsin Cooke 0161 242 1427SITE NAME:Shocklach Castle motte and moated enclosure, ChristerNoOWNER TYPE:Scheduled MonumentLIST ENTRY NUMBER:1012620OWNER TYPE:Scheduled MonumentLIST ENTRY NUMBER:1012620OWNER TYPE:Scheduled MonumentLIST ENTRY NUMBER:1012620OSIGNATION:Scheduled MonumentLIST ENTRY NUMBER:1012620CONDITION:Generally unsatisfactory with major localised problemsTREND:DecliningPRINCIPAL VULNERABILITY:Scrub/tree growthNEW ENTRY:NoOWNER TYPE:PrivateCONTACT:Tamsin Cooke 0161 242 1427PRINCIPAL VULNERABILITY:Scrub/tree growthNEW ENTRY:NoPR				
CONDITION:Extensive significant problemsTREND:DecliningPRINCIPAL VULNERABILITY:Scrub/tree growthNEW ENTRY?:NoOWNER TYPE:Commercial companyCONTACT:Tamsin Cooke 0161 242 1427SITE NAME:Roman camp at Stamford Lodge, 350m north west of Stamford Hollows Farm, ChristletonDESIGNATION:Scheduled MonumentLIST ENTRY NUMBER:1014380CONDITION:Extensive significant problemsTREND:StablePRINCIPAL VULNERABILITY:Arable ploughingNEW ENTRY?:NoOWNER TYPE:PrivateCONTACT:Tamsin Cooke 0161 242 1427SITE NAME:Shocklach Castle motte and moated enclosure, Church:NoOWNER TYPE:Scheduled MonumentLIST ENTRY NUMBER:1012620OWNER TYPE:Shocklach Castle motte and moated enclosure, Church:Stocklach / CastleSITE NAME:Scheduled MonumentLIST ENTRY NUMBER:1012620CONDITION:Scheduled MonumentLIST ENTRY NUMBER:1012620CONDITION:Scheduled MonumentLIST ENTRY NUMBER:1012620CONDITION:Generally unsatisfactory with major localised problemsTREND:DecliningPRINCIPAL VULNERABILITY:Scrub/tree growthNEW ENTRY?:No	SITE NAME:	Stanlow Abbey Cistercian monastery and monasti	c grange	
PRINCIPAL VULNERABILITY:Scrub/tree growthNEW ENTRY?:NoOWNER TYPE:Commercial companyCONTACT:Tamsin Cooke 0161 242 1427SITE NAME:Roman camp at Stamford Lodge, 350m north west of Stamford Hollows Farm, ChristletonDESIGNATION:Scheduled MonumentLIST ENTRY NUMBER:1014380CONDITION:Extensive significant problemsTREND:StablePRINCIPAL VULNERABILITY:Arable ploughingNEW ENTRY?:NoOWNER TYPE:PrivateCONTACT:Tamsin Cooke 0161 242 1427SITE NAME:Shocklach Castle motte and moated enclosure, Churter Shocklach / CalecottTamsin Cooke 0161 242 1427DESIGNATION:Scheduled MonumentLIST ENTRY NUMBER:1012620OWNER TYPE:PrivateContact:1012620CONDITION:Scheduled MonumentLIST ENTRY NUMBER:1012620CONDITION:Scheduled MonumentNEW ENTRY?:NoPRINCIPAL VULNERABILITY:Scrub/tree growthNEW ENTRY?:No	DESIGNATION:	Scheduled Monument	LIST ENTRY NUMBER:	1011117
OWNER TYPE:Commercial companyCONTACT:Tamsin Cooke 0161 242 1427SITE NAME:Roman camp at Stamford Lodge, 350m north west of Stamford HollowsFarm, ChristletonDESIGNATION:Scheduled MonumentLIST ENTRY NUMBER:1014380CONDITION:Extensive significant problemsTREND:StablePRINCIPAL VULNERABILITY:Arable ploughingNEW ENTRY:NoOWNER TYPE:PrivateCONTACT:Tamsin Cooke 0161 242 1427SITE NAME:Shocklach Castle motte and moated enclosure, Church:Shocklach / Castle motte and moated enclosure, Church:I012620SITE NAME:Scheduled MonumentLIST ENTRY NUMBER:1012620OWNER TYPE:Scheduled MonumentLIST ENTRY NUMBER:1012620SITE NAME:Scheduled MonumentLIST ENTRY NUMBER:1012620CONDITION:Generally unsatisfactory with major localised problemsTREND:DecliningPRINCIPAL VULNERABILITY:Scrub/tree growthNEW ENTRY:No	CONDITION:	Extensive significant problems	TREND:	Declining
SITE NAME:Roman camp at Stamford Lodge, 350m north west of Stamford HollowsDESIGNATION:Scheduled MonumentUST ENTRY NUMBER:1014380CONDITION:Extensive significant problemsTREND:StablePRINCIPAL VULNERABILITY:Arable ploughingNEW ENTRY?:NoOWNER TYPE:PrivateCONTACT:Tamsin Cooke 0161 242 1427SITE NAME:Shocklach Castle motte and moated enclosure, Church Shocklach / Castle MonumentUST ENTRY NUMBER:1012620DESIGNATION:Scheduled MonumentUST ENTRY NUMBER:1012620CONDITION:Generally unsatisfactory with major localised problemsTREND:DecliningPRINCIPAL VULNERABILITY:Scrub/tree growthNEW ENTRY?:No	PRINCIPAL VULNERABILITY:	Scrub/tree growth	NEW ENTRY?:	No
DESIGNATION:Scheduled MonumentLIST ENTRY NUMBER:1014380CONDITION:Extensive significant problemsTREND:StablePRINCIPAL VULNERABILITY:Arable ploughingNEW ENTRY?:NoOWNER TYPE:PrivateCONTACT:Tamsin Cooke 0161 242 1427SITE NAME:Shocklach Castle motte and moated enclosure, Church:Shocklach 242 1427DESIGNATION:Scheduled MonumentLIST ENTRY NUMBER:1012620CONDITION:Generally unsatisfactory with major localised problemsTREND:DecliningPRINCIPAL VULNERABILITY:Scrub/tree growthNEW ENTRY?:No	OWNER TYPE:	Commercial company	CONTACT:	Tamsin Cooke 0161 242 1427
CONDITION:Extensive significant problemsTREND:StablePRINCIPAL VULNERABILITY:Arable ploughingNEW ENTRY?:NoOWNER TYPE:PrivateCONTACT:Tamsin Cooke 0161 242 1427SITE NAME:Shocklach Castle motte and moated enclosure, Church Shocklach / CastleIst ENTRY NUMBER:1012620DESIGNATION:Scheduled MonumentLIST ENTRY NUMBER:1012620CONDITION:Generally unsatisfactory with major localised problemsTREND:DecliningPRINCIPAL VULNERABILITY:Scrub/tree growthNEW ENTRY?:No	SITE NAME:	Roman camp at Stamford Lodge, 350m north wes	t of Stamford Hollo	ws Farm, Christleton
PRINCIPAL VULNERABILITY: Arable ploughing NEW ENTRY?: No OWNER TYPE: Private CONTACT: Tamsin Cooke 0161 242 1427 SITE NAME: Shocklach Castle motte and moated enclosure, Church Shocklach / Callecott Iol 12620 DESIGNATION: Scheduled Monument LIST ENTRY NUMBER: Iol 12620 CONDITION: Generally unsatisfactory with major localised problems TREND: Declining PRINCIPAL VULNERABILITY: Scrub/tree growth NEW ENTRY?: No	DESIGNATION:	Scheduled Monument	LIST ENTRY NUMBER:	1014380
OWNER TYPE: Private CONTACT: Tamsin Cooke 0161 242 1427 SITE NAME: Shocklach Castle motte and moated enclosure, Church Shocklach / Caldecott DESIGNATION: Scheduled Monument LIST ENTRY NUMBER: 1012620 CONDITION: Generally unsatisfactory with major localised problems TREND: Declining PRINCIPAL VULNERABILITY: Scrub/tree growth NEW ENTRY: No	CONDITION:	Extensive significant problems	TREND:	Stable
SITE NAME: Shocklach Castle motte and moated enclosure, Church Shocklach / Castle cott DESIGNATION: Scheduled Monument LIST ENTRY NUMBER: 1012620 CONDITION: Generally unsatisfactory with major localised problems TREND: Declining PRINCIPAL VULNERABILITY: Scrub/tree growth NEW ENTRY?: No	PRINCIPAL VULNERABILITY:	Arable ploughing	NEW ENTRY ?:	No
DESIGNATION: Scheduled Monument LIST ENTRY NUMBER: 1012620 CONDITION: Generally unsatisfactory with major localised problems TREND: Declining PRINCIPAL VULNERABILITY: Scrub/tree growth NEW ENTRY?: No	OWNER TYPE:	Private	CONTACT:	Tamsin Cooke 0161 242 1427
CONDITION: Generally unsatisfactory with major localised problems TREND: Declining PRINCIPAL VULNERABILITY: Scrub/tree growth NEW ENTRY?: No	SITE NAME:	Shocklach Castle motte and moated enclosure, Cl	nurch Shocklach / C	aldecott
PRINCIPAL VULNERABILITY: Scrub/tree growth NEW ENTRY: No	DESIGNATION:	Scheduled Monument	LIST ENTRY NUMBER:	1012620
	CONDITION:		TREND:	Declining
OWNER TYPE: Private CONTACT: Tamsin Cooke 0161 242 1427	PRINCIPAL VULNERABILITY:	Scrub/tree growth	NEW ENTRY?:	No
	OWNER TYPE:	Private	CONTACT:	Tamsin Cooke 0161 242 1427

PRIORITY CATEGORIES

Immediate risk of further rapid deterioration or loss of fabric; no А

- Immediate risk of further rapid deterioration or loss of fabric; solution agreed but not yet В implemented.
- C Slow decay; no solution agreed.

 D Slow decay; solution agreed but F not yet implemented.
 E Under repair or in fair to good repair, but no user lidentified; or under threat of vacancy with no obvious new user (applicable only to buildings capable of beneficial use) use).

Repair scheme in progress and (where applicable) end use or user identified; or functionally redundant buildings with new use agreed but not yet implemented.

NOTE Last year's priority category is shown in brackets (otherwise, New Entry is noted).

- CA Conservation Area LB Listed Building LPA Local Planning Authon NP National Park RPG Registered Park and 0 SM Scheduled Monumen UA Unitary Authority WHS World Heritage Site Conservation Area Listed Building Local Planning Authority National Park Registered Park and Garden Scheduled Monument

HERITAGE AT RISK 2016 / NORTH WEST / CHESHIRE WEST AND CHESTER (UA)

SITE NAME:	Bowl barrow 120 metres north east of Rose Farm, Coddington		
DESIGNATION:	Scheduled Monument, CA	LIST ENTRY NUMBER:	1007389
CONDITION:	Generally unsatisfactory with major localised problems	TREND:	Declining
PRINCIPAL VULNERABILITY:	Animal burrowing - extensive	NEW ENTRY?:	No
OWNER TYPE:	Private	CONTACT:	Tamsin Cooke 0161 242 1427
SITE NAME:	Eddisbury hillfort east of Old Pale Farm, Delamere	9	
DESIGNATION:	Scheduled Monument	LIST ENTRY NUMBER:	1013295
CONDITION:	Extensive significant problems	TREND:	Declining
PRINCIPAL VULNERABILITY:	Arable ploughing	NEW ENTRY?:	No
OWNER TYPE:	Private	CONTACT:	Tamsin Cooke 0161 242 1427
SITE NAME:	Huntington Hall moated site, Huntington		
DESIGNATION:	Scheduled Monument	LIST ENTRY NUMBER:	1012112
CONDITION:	Extensive significant problems	TREND:	Declining
PRINCIPAL VULNERABILITY:	Scrub/tree growth	NEW ENTRY?:	No
OWNER TYPE:	Private	CONTACT:	Tamsin Cooke 0161 242 1427
SITE NAME:	Castle Cob motte, Manley		
DESIGNATION:	Scheduled Monument	LIST ENTRY NUMBER:	1011122
CONDITION:	Generally unsatisfactory with major localised problems	TREND:	Declining
PRINCIPAL VULNERABILITY:	Animal burrowing - extensive	NEW ENTRY?:	No
OWNER TYPE:	Private	CONTACT:	Tamsin Cooke 0161 242 1427
SITE NAME:	Glassworking remains in Glazier's Hollow, 330 me	etres south of Kings	wood Cottage, Manley
DESIGNATION:	Scheduled Monument	LIST ENTRY NUMBER:	1020705
CONDITION:	Generally unsatisfactory with major localised problems	TREND:	Declining
PRINCIPAL VULNERABILITY:	Forestry	NEW ENTRY?:	No
OWNER TYPE:	Government or agency	CONTACT:	Tamsin Cooke 0161 242 1427
SITE NAME:	Motte and bailey 360 metres north of Harthill Ban	ık, Oakmere	
DESIGNATION:	Scheduled Monument	LIST ENTRY NUMBER:	1011792
CONDITION:	Generally unsatisfactory with major localised problems	TREND:	Declining
PRINCIPAL VULNERABILITY:	Animal burrowing - extensive	NEW ENTRY?:	No
OWNER TYPE:	Private	CONTACT:	Tamsin Cooke 0161 242 1427
SITE NAME:	Roman camp 50 metres south of Elm Bank, Wave	rton	
DESIGNATION:	Scheduled Monument	LIST ENTRY NUMBER:	1014115
CONDITION:	Generally satisfactory but with significant localised problems	TREND:	Declining
PRINCIPAL VULNERABILITY:	Arable ploughing	NEW ENTRY?:	No
		CONTACT:	Tamsin Cooke 0161 242 1427

PRIORITY CATEGORIES

Immediate risk of further rapid deterioration or loss of fabric; no А

- Immediate risk of further rapid deterioration or loss of fabric; solution agreed but not yet В
- implemented. C Slow decay; no solution agreed.

 D Slow decay; solution agreed but F not yet implemented.
 E Under repair or in fair to good repair, but no user identified; or under threat of vacancy with no obvious new user (applicable only to buildings capable of beneficial use) use).

Repair scheme in progress and (where applicable) end use or user identified; or functionally redundant buildings with new use agreed but not yet implemented.

NOTE Last year's priority category is shown in brackets (otherwise, New Entry is noted).

- CA Conservation Area LB Listed Building LPA Local Planning Authon NP National Park RPG Registered Park and 0 SM Scheduled Monumen UA Unitary Authority WHS World Heritage Site
- Conservation Area Listed Building Local Planning Authority National Park Registered Park and Garden Scheduled Monument

HERITAGE AT RISK 2016 / NORTH WEST / CHESHIRE WEST AND CHESTER (UA) / ALLERDALE

SITE NAME:	Northwich Town Centre, Northwich		
DESIGNATION:	Conservation Area, 23 LBs	NEW ENTRY?:	No
CONDITION:	Very bad	TREND:	Improving significantly
VULNERABILITY:	Medium	CONTACT:	Kirsty Henderson (LPA) 01244 972829
SITE NAME:	Picton		
DESIGNATION:	Conservation Area, LB grade II	NEW ENTRY?:	No
CONDITION:	Very bad	TREND:	Deteriorating
VULNERABILITY:	Medium	CONTACT:	Kirsty Henderson (LPA) 01244 972829
SITE NAME:	Saughall		
DESIGNATION:	Conservation Area, LB grade II	NEW ENTRY ?:	No
CONDITION:	Fair	TREND:	Deteriorating
VULNERABILITY:	Medium	CONTACT:	Kirsty Henderson (LPA) 01244 972829

CUMBRIA

ALLERDALE

	SITE NAME:	Hadrian's Wall between Port Carlisle and Bowness on Solway, Port Carlisle, Bowness	Section of Hadrian's Wall (wall miles 78 and 79), surviving within a modern field boundary. In places the Wall facing is exposed up to four courses high. It appears likely that the
	DESIGNATION:	Scheduled Monument, part in CA, WHS	future of the monument could be secured by limited works to control tree and scrub growth, some consolidation and fencing. A scheme of works has been discussed with the
LAUX CALL	CONDITION:	Poor	owner, but the closure in 2014 of the Hadrian's Wall Trust has delayed its implementation.
INC.	OCCUPANCY:	N/A	has delayed its imperioritation.
	PRIORITY CATEGORY:	D (D)	
© Historic England	OWNER TYPE:	Private	
	LIST ENTRY NUMBER:	1015951	Contact: Mike Collins 0191 269 1212

Z Par	SITE NAME:	Cockermouth Castle bell tower and kitchen tower, Cockermouth	Castle dates from C13, with major rebuilding occurring in the C14 and C19, plus C20 additions. Mostly in good repair, though the C13 bell tower is badly leaning and the
	DESIGNATION:	Scheduled Monument and Listed Buildings - 2 grade I, 4 LBs, CA	C14 kitchen tower has water ingress. The curtain wall on the NW side of the Castle was threatened with undermining in December 2015 as a result of the impact of
	CONDITION:	Very bad	flooding on the river bank below it. Temporary reinforcement of the bank with piling and rock armour has
	OCCUPANCY:	Part occupied/part in use	reduced the immediate risk whilst investigations are
S. C. Brand M. P. S.	PRIORITY CATEGORY:	C (C)	undertaken to inform a long-term solution.
© Historic England Archive	OWNER TYPE:	Private	
	LIST ENTRY NUMBER:	1013333 and 1144724; 1144726	Contact: Tim Wilkins 0161 242 1419

	SITE NAME:	Workington Hall tower house and later medieval fortified house, Workington	Medieval tower house, expanded and enlarged, most recently in the C18. A decision to de-roof the building and consolidate it as a ruin was taken in the 1970s. In the past
Contraction of the second	DESIGNATION:	Scheduled Monument and Listed Building grade I, RPG grade II	decade it has seldom been accessible to the public, and maintenance has declined. A condition survey has been completed and Scheduled Monument Consent obtained
	CONDITION:	Poor	for emergency repairs, which are being carried out duri 2016.
it is and	OCCUPANCY:	Vacant/not in use	2010.
	PRIORITY CATEGORY:	F (F)	
© Historic England	OWNER TYPE:	Local authority	
	LIST ENTRY NUMBER:	1020458 and 1144479	Contact: Tim Wilkins 0161 242 1419

PRIORITY CATEGORIES

- Immediate risk of further rapid deterioration or loss of fabric; no А
- Immediate risk of further rapid deterioration or loss of fabric; solution agreed but not yet В implemented.
- C Slow decay; no solution agreed.
- D Slow decay; solution agreed but F not yet implemented.
 E Under repair or in fair to good repair, but no user identified; or under threat of vacancy with no obvious new user (applicable only to buildings capable of beneficial use)
 - use).

Repair scheme in progress and (where applicable) end use or user identified; or functionally redundant buildings with new use agreed but not yet implemented.

NOTE Last year's priority category is shown in brackets (otherwise, New Entry is noted).

- CA Conservation Area LB Listed Building LPA Local Planning Authon NP National Park RPG Registered Park and 0 SM Scheduled Monumen UA Unitary Authority WHS World Heritage Site Conservation Area Listed Building Local Planning Authority National Park Registered Park and Garden Scheduled Monument

HERITAGE AT RISK 2016 / NORTH WEST / ALLERDALE

	SITE NAME:	Church of All Hallows, B5299, Fletchertown, Allhallows	Late CI9 church designed by CJ Ferguson in an inventive version of the traditional style of the CI1 and CI2. Though
	DESIGNATION:	Listed Place of Worship grade II	solidly built and generally well cared for, some blocked and damaged rainwater goods, together with slipped coping
	CONDITION:	Poor	stones, are causing significant areas of saturation to wall surfaces, especially to the vestry, north transept and north
1 Martin	PRIORITY CATEGORY:	C (C)	face of the tower.
	OWNER TYPE:	Religious organisation	
	LIST ENTRY NUMBER:	1144493	Contact: Tim Wilkins 0161 242 1419

© Historic England

	SITE NAME:	Church of St Mungo, Church Street, Dearham	Church of the late CI2, with CI3 and CI9 extensions, including work by CJ Ferguson. It is famed for the
	DESIGNATION:	Listed Place of Worship grade I	incorporation of much earlier sculpture predating its Norman foundation into the fabric. There are considerable
	CONDITION:	Poor	patches of stone erosion caused by repointing in hard cement. The chancel, and its east wall in particular, suffers
	PRIORITY CATEGORY:	A (A)	from damp caused by blocked gutters. It has stonework
	OWNER TYPE:	Religious organisation	church received a grant through the Listed Places of
	LIST ENTRY NUMBER:	1144506	Worship Roof Repair Fund in 2015.
			Contact: Tim Wilkins 0161 242 1419
	OWNER TYPE:	Religious organisation	from damp caused by blocked gutters. It has stonewo with large open joints, and is subject to movement. Th church received a grant through the Listed Places of Worship Roof Repair Fund in 2015.

© Historic England

Ann	SITE NAME:	Church of St Mary, Churchtown, Sebergham	St Mary's is a medieval parish church predominantly designed in the C13 Early English phase of Gothic
	DESIGNATION:	Listed Place of Worship grade II*	architecture. Later repairs and alterations have given it an Edwardian appearance. The fabric is showing signs of
	CONDITION:	Poor	considerable stone decay, loss of mortar and minor
	PRIORITY CATEGORY:	A (A)	north face of the tower. Elsewhere, damaged stonework is
	OWNER TYPE:	Religious organisation	causing shattering of window openings from rusting window restraints.
	LIST ENTRY NUMBER:	1327246	Contact: Tim Wilkins 0161 242 1419
	CONDITION: PRIORITY CATEGORY: OWNER TYPE:	Poor A (A) Religious organisation	Edwardian appearance. The fabric is showing signs of considerable stone decay, loss of mortar and minor movement to the south west aisle, the west end, and th north face of the tower. Elsewhere, damaged stonework causing shattering of window openings from rusting window restraints.

© Historic England

SITE NAME:	Church of St Hilda, Church Hill, Westward	An idiosyncratic church of 1785 to 1786, minimally Gothicised later, probably on the site of an earlier church
DESIGNATION:	Listed Place of Worship grade II	and picturesquely located above the River Wiza. The church is in poor condition, showing signs of significant
CONDITION:	Poor	water penetration and the need for repointing and stone repair. A power cable attached to the 1828 hall is pulling
PRIORITY CATEGORY:	C (C)	stone out of the north east corner, allowing further water
OWNER TYPE:	Religious organisation	ingress.
LIST ENTRY NUMBER:	1158087	Contact: Tim Wilkins 0161 242 1419
	DESIGNATION: CONDITION: PRIORITY CATEGORY: OWNER TYPE:	WestwardDESIGNATION:Listed Place of Worship grade IICONDITION:PoorPRIORITY CATEGORY:C (C)OWNER TYPE:Religious organisation

© Historic England



SITE NAME:	Church of St John and adjoining parish room, Washington Street, Workington	Built as a Chapel of Ease to the design of Thomas Hardwick in 1822 to 1823, with later C19 additions. Sandstone and slate construction with tetrastyle Tuscan portico.
DESIGNATION:	Listed Place of Worship grade II*	Deteriorating roofs and water ingress affecting ceilings. The church received a grant through the Listed Places of
CONDITION:	Poor	Worship Roof Repair Fund in 2015.
PRIORITY CATEGORY:	C (C)	
OWNER TYPE:	Religious organisation	
LIST ENTRY NUMBER:	1138257	Contact: Tim Wilkins 0161 242 1419

© Historic England

PRIORITY	CATEGORIES

- А
- Immediate risk of further rapid deterioration or loss of fabric; no solution agreed. Immediate risk of further rapid deterioration or loss of fabric; solution agreed but not yet implemented В implemented.
- C Slow decay; no solution agreed.

 D Slow decay; solution agreed but F not yet implemented.
 E Under repair or in fair to good repair, but no user lacentified; or under threat of vacancy with no obvious new user (applicable only to buildings capable of beneficial use) use).

Repair scheme in progress and (where applicable) end use or user identified; or functionally redundant buildings with new use agreed but not yet implemented.

NOTE Last year's priority category is shown in brackets (otherwise, New Entry is noted).

- CA Conservation Area LB Listed Building LPA Local Planning Authon NP National Park RPG Registered Park and 0 SM Scheduled Monumen UA Unitary Authority WHS World Heritage Site Conservation Area Listed Building Local Planning Authority National Park Registered Park and Garden Scheduled Monument

HERITAGE AT RISK 2016 / NORTH WEST / ALLERDALE

SITE NAME:	Brownrigg North tower 21b, 830 metres north along the Cumbrian coast, Crosscanonby	west of Canonby Hall	, part of the Roman frontier defence
DESIGNATION:	Scheduled Monument, WHS	LIST ENTRY NUMBER:	1014811
CONDITION:	Generally unsatisfactory with major localised problems	TREND:	Declining
PRINCIPAL VULNERABILITY:	Arable ploughing	NEW ENTRY ?:	No
OWNER TYPE:	Private	CONTACT:	Mike Collins 0191 269 1212
ITE NAME:	Beckfoot Roman fort, Holme St. Cuthbert		
DESIGNATION:	Scheduled Monument, WHS	LIST ENTRY NUMBER:	1007170
CONDITION:	Generally unsatisfactory with major localised problems	TREND:	Declining
PRINCIPAL VULNERABILITY:	Arable ploughing	NEW ENTRY?:	No
OWNER TYPE:	Private, multiple owners	CONTACT:	Mike Collins 0191 269 1212
SITE NAME:	Roman fortlet 40 metres SSW of Castle Fields, H	Iolme St. Cuthbert	
DESIGNATION:	Scheduled Monument, WHS	LIST ENTRY NUMBER:	1007171
CONDITION:	Extensive significant problems	TREND:	Declining
PRINCIPAL VULNERABILITY:	Coastal erosion	NEW ENTRY ?:	No
OWNER TYPE:	Local authority	CONTACT:	Mike Collins 0191 269 1212
SITE NAME:	Wolsty South tower 13b, 200 metres WNW of Cumbrian coast, Holme St. Cuthbert	New House, part of	the Roman frontier defences along th
DESIGNATION:	Scheduled Monument, WHS	LIST ENTRY NUMBER:	1014807
CONDITION:	Generally unsatisfactory with major localised problems	TREND:	Declining
PRINCIPAL VULNERABILITY:	Arable ploughing	NEW ENTRY?:	No
OWNER TYPE:	Private CONTACT: Mike Collins 019		Mike Collins 0191 269 1212
SITE NAME:	Maryport, Allerdale, Maryport		
DESIGNATION:	Conservation Area, 48 LBs, 5 SMs, WHS	NEW ENTRY ?:	No
CONDITION:	Poor	TREND:	Deteriorating
/ULNERABILITY:	High	CONTACT:	Helen Brownlie (LPA) 01900 70271
SITE NAME:	St Michaels, Workington, Workington		
DESIGNATION:	Conservation Area, 4 LBs	NEW ENTRY?:	No
CONDITION:	Very bad	TREND:	Deteriorating
/ULNERABILITY:	High	CONTACT:	Helen Brownlie (LPA) 01900 7027
SITE NAME:	Wigton, Allerdale, Wigton		
DESIGNATION:	Conservation Area, 44 LBs	NEW ENTRY?:	No
CONDITION:	Poor	TREND:	No significant change

PRIORITY CATEGORIES

Immediate risk of further rapid deterioration or loss of fabric; no А

- B Immediate risk of further rapid deterioration or loss of fabric; solution agreed.
 C Slow decay; no solution agreed.

 D Slow decay; solution agreed but F not yet implemented.
 E Under repair or in fair to good repair, but no user identified; or under threat of vacancy with no obvious new user (applicable only to buildings capable of beneficial use) use).

Repair scheme in progress and (where applicable) end use or user identified; or functionally redundant buildings with new use agreed but not yet implemented.

NOTE Last year's priority category is shown in brackets (otherwise, New Entry is noted).

- CA Conservation Area LB Listed Building LPA Local Planning Authon NP National Park RPG Registered Park and 0 SM Scheduled Monumen UA Unitary Authority WHS World Heritage Site Conservation Area Listed Building Local Planning Authority National Park Registered Park and Garden Scheduled Monument

BARROW-IN-FURNESS

	SITE NAME:	Church of St Mary of Furness, Duke Street, Barrow in Furness	Built to the design of EW Pugin in 1867. Spire added 1888. Stone decay to spire and corroding squinch beams and
	DESIGNATION:	Listed Place of Worship grade II, CA	cramps has been addressed in 2016 with the assistance of a Heritage Lottery Fund grant. Lower roofs are deteriorating with consequent water ingress. A further application for
	CONDITION:	Poor	grant aid has been made in 2016.
	PRIORITY CATEGORY:	D (D)	
	OWNER TYPE:	Religious organisation	
	LIST ENTRY NUMBER:	1283023	Contact: Tim Wilkins 0161 242 1419

© Historic England

CARLISLE

© Historic England

	SITE NAME:	Hadrian's Wall at Banks Green, Burtholme	Upstanding section of the core of Hadrian's Wall close to Banks Green. Issues present with tree growth into Wall
	DESIGNATION:	Scheduled Monument, WHS	fabric and loose stonework that requires limited consolidation. These issues have been the subject of
	CONDITION:	Poor	positive discussions between the owner and Historic England, with a view to securing the necessary repairs.
	OCCUPANCY:	Vacant/not in use	
	PRIORITY CATEGORY:	D (D)	
	OWNER TYPE:	Private	
	LIST ENTRY NUMBER:	1010997	Contact: Mike Collins 0191 269 1212



Colliery built in 1895. The stone-built generating house and SITE NAME: Roachburn Colliery, Farlam pumping house are both roofless. The walls are affected by DESIGNATION: Scheduled Monument substantial cracks, rotting of timber lintels and imminent partial collapse. The pumping house is infested with CONDITION: Very bad vegetation which is causing bulging, particularly in the OCCUPANCY: Vacant/not in use exposed wall tops. PRIORITY CATEGORY: A (A) OWNER TYPE: Private LIST ENTRY NUMBER: 1017643 Contact: Tim Wilkins 0161 242 1419

© Historic England

A late CI6 bastle which has been roofless and in a bad The Stonehouse (north of SITE NAME: condition for some years. There is now damaging Denton Foot), Naworth Park, Nether Denton vegetation growth in the walls. Initial discussions with the owner regarding possible reuse have taken place. The site Scheduled Monument and Listed was surveyed in 2015 as part of a Historic England thematic DESIGNATION: Building grade II project on Bastles. CONDITION: Very bad OCCUPANCY: Vacant/not in use PRIORITY CATEGORY: A (A) © Historic England OWNER TYPE: Private LIST ENTRY NUMBER: 1019210 and 1087557 Contact: Sarah Howard 0161 242 1402

	SITE NAME:	Stonehouse Tower remains, Nicholforest	Medieval pele tower. Only two walls stand to any height (approximately 4.5 metres). The east wall is used as part of
	DESIGNATION:	Scheduled Monument	a cattle shed, but the remainder of the structure is in poor condition and suffering from slow decay. No solution has
A state of the	CONDITION:	Very bad	been agreed.
	OCCUPANCY:	N/A	
	PRIORITY CATEGORY:	C (C)	
	OWNER TYPE:	Unknown	
Historic England	LIST ENTRY NUMBER:	1019530	Contact: Sarah Howard 0161 242 1402

© Historic England

PRIORITY CATEGORIES

- Immediate risk of further rapid deterioration or loss of fabric; no
- solution agreed. Immediate risk of further rapid deterioration or loss of fabric; В solution agreed but not yet implemented.
- C Slow decay; no solution agreed.
- Slow decay; solution agreed but F not yet implemented.

D

Е

- Under repair or in fair to good repair, but no user identified; or under threat of vacancy with no obvious new user (applicable only to buildings capable of beneficial use)
- Repair scheme in progress and (where applicable) end use or user identified; or functionally redundant buildings with new use agreed but not yet implemented.
- NOTE Last year's priority category is shown in brackets (otherwise, New Entry is noted).

ABBREVIATIONS

- Conservation Area Listed Building CA LB
- LPA
- Local Planning Authority National Park NP
- RPG Registered Park and Garden Scheduled Monument
- SM ŬA

Unitary Authority World Heritage Site WHS

HERITAGE AT RISK 2016 / NORTH WEST / CARLISLE

	SITE NAME:	Enclosure castle known as Triermain Castle, Waterhead	Fragment of C12 castle. Now in perilous condition. No consolidation work has ever been undertaken as far as is
	DESIGNATION:	Scheduled Monument	known. A rectified photographic survey has now been completed, and scope of consolidation work discussed
	CONDITION:	Very bad	with owner.
A CONTRACTOR OF THE OWNER	OCCUPANCY:	N/A	
	PRIORITY CATEGORY:	A (A)	
	OWNER TYPE:	Private	
© Historic England	LIST ENTRY NUMBER:	1014876	Contact: Sarah Howard 0161 242 1402

	SITE NAME:	Cornmill at Warwick Bridge, Warwick Bridge, Wetheral	Early C19 water powered corn mill. Significant for its intact machinery and waterwheel (dated 1843). Now in the
	DESIGNATION:	Listed Building grade II*	ownership of the North of England Civic Trust. Historic England has provided grant aid towards the most critical
1. The	CONDITION:	Poor	repairs, on site during 2016. The Trust has also secured funding from the Heritage Lottery Fund to bring the
	OCCUPANCY:	Vacant/not in use	building back into beneficial use as a heritage centre and
	PRIORITY CATEGORY:	D (D)	artisan bakery.
	OWNER TYPE:	Private	
oric England	LIST ENTRY NUMBER:	1087686	Contact: Tim Wilkins 0161 242 1419

Small United Succession Church, rectangular plan and set SITE NAME: Church of St Andrew, Bridge Street, Longtown, Arthuret back behind street frontage. Constructed from hammerdressed red sandstone with ashlar dressings and slate roof. Listed Place of Worship grade II, The interior is clad in board sheeting which in a number of DESIGNATION: CA places has signs of serious rising and penetrating damp. Some further detailed internal inspections would be CONDITION Poor beneficial to understand the issues. PRIORITY CATEGORY: A (A) OWNER TYPE: Religious organisation LIST ENTRY NUMBER: 1087526 Contact: Tim Wilkins 0161 242 1419 © Historic England

	SITE NAME:	Church of St Peter, off Rectory Road, Castle Carrock	This church was rebuilt in 1828 on a medieval site. Small west tower and nave/chancel. Rendered stone walls and
	DESIGNATION:	Listed Place of Worship grade II	slate roofs. Render is becoming detached and rainwater drainage is inadequate, so there are damp problems
	CONDITION:	Poor	internally.
	PRIORITY CATEGORY:	C (C)	
aller marken LIP	OWNER TYPE:	Religious organisation	
	LIST ENTRY NUMBER:	1335596	Contact: Tim Wilkins 0161 242 1419

© Historic England

© Histori



SITE NAME:	Church of St Mary and St Wilfred, A69, Warwick Bridge, Wetheral	Church built to the designs of AWN Pugin in 1841. Nave and chancel with sacristy added to south wall. Red sandstone walls with slate roof and bellcote to west gable.
DESIGNATION:	Listed Place of Worship grade II*	The internal decorative scheme to Pugin's design is threatened by a failing roof and moisture trapped in walls
CONDITION:	Poor	by inappropriate pointing. An application for a repair grant was made to the Heritage Lottery Fund in 2014.
PRIORITY CATEGORY:	D (D)	was made to the Hentage Lottery Fund in 2011.
OWNER TYPE:	Religious organisation	
LIST ENTRY NUMBER:	897	Contact: Tim Wilkins 0161 242 1419

© Historic England

PRIORITY CATEGORIES

- Immediate risk of further rapid deterioration or loss of fabric; no А
- solution agreed. Immediate risk of further rapid deterioration or loss of fabric; в solution agreed but not yet implemented.
- C Slow decay; no solution agreed.
- Slow decay; solution agreed but F not yet implemented.

D

Е

Under repair or in fair to good repair, but no user identified; or under threat of vacancy with no obvious new user (applicable only to buildings capable of beneficial use).

Repair scheme in progress and (where applicable) end use or user identified; or functionally redundant buildings with new use agreed but not yet implemented.

NOTE Last year's priority category is shown in brackets (otherwise, New Entry is noted).

- CA
- LB LPA
- Conservation Area Listed Building Local Planning Authority National Park
- NP RPG Registered Park and Garden Scheduled Monument
- SM
- UA Unitary Authority WHS World Heritage Site

HERITAGE AT RISK 2016 / NORTH WEST / CARLISLE

HERITAGE AT RISK 2016 / NO	RTH WEST / CARLISLE				
SITE NAME:	Hadrian's Wall and vallum in wall mile 66, Stanwix Bank to Stainton				
DESIGNATION:	Scheduled Monument, part in CA, WHS	LIST ENTRY NUMBER:	1007248		
CONDITION:	Generally satisfactory but with significant localised problems	TREND:	Declining		
PRINCIPAL VULNERABILITY:	Development requiring planning permission	NEW ENTRY?:	Yes		
OWNER TYPE:	Local authority	CONTACT:	Mike Collins 0191 269 1212		
SITE NAME:	Round cairn in Mollen Wood, 640 metres east of Parkgate Bridge, Askerton				
DESIGNATION:	Scheduled Monument	LIST ENTRY NUMBER:	1015766		
CONDITION:	Extensive significant problems	TREND:	Declining		
PRINCIPAL VULNERABILITY:	Plant growth	NEW ENTRY?:	No		
OWNER TYPE:	Private	CONTACT:	Sarah Howard 0161 242 1402		
ITE NAME:	Two round cairns in Mollen Wood, 660 metres east of Parkgate Bridge, Askerton				
DESIGNATION:	Scheduled Monument	LIST ENTRY NUMBER:	1015767		
CONDITION:	Extensive significant problems	TREND:	Declining		
PRINCIPAL VULNERABILITY:	Plant growth	NEW ENTRY?:	No		
OWNER TYPE:	Private	CONTACT:	Sarah Howard 0161 242 1402		
GITE NAME:	Prehistoric enclosure, field system and cairnfield, and medieval and early post-medieval settlements and fiele systems 600m SSW of Blacklyne House, Bewcastle				
DESIGNATION:	Scheduled Monument	LIST ENTRY NUMBER:	1016089		
CONDITION:	Extensive significant problems	TREND:	Stable		
PRINCIPAL VULNERABILITY:	Plant growth	NEW ENTRY?:	No		
OWNER TYPE:	Government or agency	CONTACT:	Sarah Howard 0161 242 1402		
SITE NAME:	Ten medieval shielings on north bank of White Ly	ne at confluence wi	th Little Hare Grain, Bewcastle		
DESIGNATION:	Scheduled Monument	LIST ENTRY NUMBER:	1016404		
CONDITION:	Extensive significant problems	TREND:	Declining		
PRINCIPAL VULNERABILITY:	Plant growth	NEW ENTRY?:	No		
OWNER TYPE:	Mixed, multiple owners	CONTACT:	Sarah Howard 0161 242 1402		
SITE NAME:	The Loan medieval bastle and post-medieval cotta	ge, Bewcastle			
DESIGNATION:	Scheduled Monument	LIST ENTRY NUMBER:	1016085		
CONDITION:	Generally unsatisfactory with major localised problems	TREND:	Declining		
PRINCIPAL VULNERABILITY:	Deterioration - in need of management	NEW ENTRY?:	No		
OWNER TYPE:	Private	CONTACT:	Sarah Howard 0161 242 1402		
SITE NAME:	Brampton Old Church Roman fort and the medieval Church of St Martin, Brampton				
DESIGNATION:	Scheduled Monument, LB grade II*, WHS	LIST ENTRY NUMBER:	1014586		
CONDITION:	Generally satisfactory but with significant localised problems	TREND:	Declining		
PRINCIPAL VULNERABILITY:	Animal burrowing - moderate	NEW ENTRY ?:	No		
OWNER TYPE:	Charity (non-heritage)	CONTACT:	Sarah Howard 0161 242 1402		

PRIORITY CATEGORIES

Immediate risk of further rapid deterioration or loss of fabric; no А

- B Immediate risk of further rapid deterioration or loss of fabric; solution agreed.
 C Slow decay; no solution agreed.

 D Slow decay; solution agreed but F not yet implemented.
 E Under repair or in fair to good repair, but no user lidentified; or under threat of vacancy with no obvious new user (applicable only to buildings capable of beneficial use) use).

Repair scheme in progress and (where applicable) end use or user identified; or functionally redundant buildings with new use agreed but not yet implemented.

NOTE Last year's priority category is shown in brackets (otherwise, New Entry is noted).

- CA Conservation Area LB Listed Building LPA Local Planning Authon NP National Park RPG Registered Park and 0 SM Scheduled Monumen UA Unitary Authority WHS World Heritage Site Conservation Area Listed Building Local Planning Authority National Park Registered Park and Garden Scheduled Monument

HERITAGE AT RISK 2016 / NORTH WEST / CARLISLE

SITE NAME:	Tower Tye ringwork, Brampton			
DESIGNATION:	Scheduled Monument	LIST ENTRY NUMBER:	1013969	
CONDITION:	Extensive significant problems	TREND:	Declining	
PRINCIPAL VULNERABILITY:	Plant growth	NEW ENTRY ?:	No	
OWNER TYPE:	Private	CONTACT:	Sarah Howard 0161 242 1402	
SITE NAME:	Written Rock of Gelt: Roman quarry inscriptions,	Brampton		
DESIGNATION:	Scheduled Monument, WHS	LIST ENTRY NUMBER:	1014582	
CONDITION:	Generally satisfactory but with minor localised problems	TREND:	Declining	
PRINCIPAL VULNERABILITY:	Natural erosion - moderate	NEW ENTRY?:	No	
OWNER TYPE:	Unknown	CONTACT:	Sarah Howard 0161 242 1402	
SITE NAME:	Roachburn Colliery, Farlam			
DESIGNATION:	Scheduled Monument	LIST ENTRY NUMBER:	1017643	
CONDITION:	Extensive significant problems	TREND:	Declining	
PRINCIPAL VULNERABILITY:	Deterioration - in need of management	NEW ENTRY?:	No	
OWNER TYPE:	Utility	CONTACT:	Tim Wilkins 0161 242 1419	
SITE NAME:	Shieling 150 metres south of Tinkler Crags, Kingwater			
DESIGNATION:	Scheduled Monument	LIST ENTRY NUMBER:	1017731	
CONDITION:	Extensive significant problems	TREND:	Declining	
PRINCIPAL VULNERABILITY:	Collapse	NEW ENTRY?:	No	
OWNER TYPE:	Government or agency	CONTACT:	Sarah Howard 0161 242 1402	
site name:	Medieval fishponds and moat at Denton Hall, Neth	er Denton		
DESIGNATION:	Scheduled Monument	LIST ENTRY NUMBER:	1007090	
CONDITION:	Generally satisfactory but with significant localised problems	TREND:	Declining	
PRINCIPAL VULNERABILITY:	Stock erosion - moderate	NEW ENTRY?:	No	
OWNER TYPE:	Private	CONTACT:	Sarah Howard 0161 242 1402	
SITE NAME:	Enclosure castle known as Triermain Castle, Waterhead			
DESIGNATION:	Scheduled Monument	LIST ENTRY NUMBER:	1014876	
CONDITION:	Extensive significant problems	TREND:	Declining	
PRINCIPAL VULNERABILITY:	Deterioration - in need of management	NEW ENTRY?:	No	
OWNER TYPE:	Private	CONTACT:	Sarah Howard 0161 242 1402	
SITE NAME:	Botchergate, Carlisle			
DESIGNATION:	Conservation Area, 9 LBs	NEW ENTRY?:	No	
CONDITION:	Very bad	TREND:	Deteriorating	
VULNERABILITY:	Low	CONTACT:	Roger Higgins (LPA) 01228 817077	

PRIORITY CATEGORIES

Immediate risk of further rapid deterioration or loss of fabric; no А

- B Immediate risk of further rapid deterioration or loss of fabric; solution agreed.
 C Slow decay; no solution agreed.

 D Slow decay; solution agreed but F not yet implemented.
 E Under repair or in fair to good repair, but no user lidentified; or under threat of vacancy with no obvious new user (applicable only to buildings capable of beneficial use) use).

Repair scheme in progress and (where applicable) end use or user identified; or functionally redundant buildings with new use agreed but not yet implemented.

NOTE Last year's priority category is shown in brackets (otherwise, New Entry is noted).

- CA Conservation Area LB Listed Building LPA Local Planning Authon NP National Park RPG Registered Park and 0 SM Scheduled Monumen UA Unitary Authority WHS World Heritage Site Conservation Area Listed Building Local Planning Authority National Park Registered Park and Garden Scheduled Monument

HERITAGE AT RISK 2016 / NORTH WEST / COPELAND

COPELAND

••••			
© Copeland Borough Council	SITE NAME:	Millom Castle (ruined portions), Millom	Ruins of castle or moated manor house incorporating the present farmhouse. Built in early C14 and much altered in
	DESIGNATION:	Scheduled Monument and Listed Building grade I	the later CI4 and again in the CI6 and CI7. Gate piers to east and north east are listed grade II. A major problem is the heavy sapling growth on upstanding ruins which the
	CONDITION:	Poor	owner has agreed to clear. Discussions about a schem consolidation continue.
	OCCUPANCY:	Vacant/not in use	
	PRIORITY CATEGORY:	C (C)	
	OWNER TYPE:	Unknown	
	LIST ENTRY NUMBER:	1007126 and 1086619	Contact: Sarah Howard 0161 242 1402

	SITE NAME:	Church of St John Evangelist, Leconfield Street, Cleator Moor	Parish church in Romanesque style built in 1872 to the designs of Cory and Ferguson. Deteriorating slating, open	
	DESIGNATION:	Listed Place of Worship grade II	coping joints and corroded rainwater goods.	
	CONDITION:	Poor		
	PRIORITY CATEGORY:	C (C)		
	OWNER TYPE:	Religious organisation		
	LIST ENTRY NUMBER:	1336035	Contact: Tim Wilkins 0161 242 1419	

© Historic England

Ô

	SITE NAME:	Church of St Michael, Stygate, Lamplugh	Parish church of 1870 by Butterfield. Aisleless nave, chancel with vestry on south side, and bellcote at west end. In
	DESIGNATION:	Listed Place of Worship grade II*	Perpendicular style with some windows and other features reused from an earlier building. High quality C19 glass, with
	CONDITION:	Poor	four windows by Kempe. Evidence of structural movement: fracturing of tracery in easternmost window on north side;
	PRIORITY CATEGORY:	A (A)	problems with porch and buttress at north west corner; and suggestion that roof is detaching from west wall. In addition, damp in the south and north walls. Must be regarded as at high risk until the extent of the movement clarified.
	OWNER TYPE:	Religious organisation	
	LIST ENTRY NUMBER:	1086674	
© Historic England			Contact: Tim Wilkins 0161 242 1419
Part of the second s			

	SITE NAME:	Church of St Bridget, Parton	Built on the site of a Roman fort and in an exceedingly
	DESIGNATION:	Listed Place of Worship grade II	exposed position, St Bridget's was built in 1822 and replaced an earlier medieval church. A stout and elegant
	CONDITION:	Poor	classical design, some of the stonework to the west front (that faces the prevailing winds coming off the Irish Sea) is
	PRIORITY CATEGORY:	C (C)	severely eroded and a cause for concern, along with
	OWNER TYPE:	Religious organisation	efflorescence to the north parapet.
	LIST ENTRY NUMBER:	1336001	Contact: Tim Wilkins 0161 242 1419

© Historic England

SITE NAME:	Barrowmouth gypsum and alabaster mine at Saltom Bay			
DESIGNATION:	Scheduled Monument	LIST ENTRY NUMBER:	1021106	
CONDITION:	Extensive significant problems	TREND:	Declining	
PRINCIPAL VULNERABILITY:	Scrub/tree growth	NEW ENTRY?:	No	
OWNER TYPE:	Commercial company	CONTACT:	Sarah Howard 0161 242 1402	

PRIORITY CATEGORIES

- implemented. C Slow decay; no solution agreed.

 A Immediate risk of further rapid deterioration or loss of fabric; no solution agreed.
 B Immediate risk of further rapid deterioration or loss of fabric; solution agreed but not yet implemented.
 C Slow decay; no solution agreed.
 D Slow decay; solution agreed but F not yet implemented.
 D Slow decay; solution agreed but not yet implemented.
 C Slow decay; no solution agreed. use).

Repair scheme in progress and (where applicable) end use or user identified; or functionally redundant buildings with new use agreed but not yet implemented.

NOTE Last year's priority category is shown in brackets (otherwise, New Entry is noted).

- CA Conservation Area LB Listed Building LPA Local Planning Authon NP National Park RPG Registered Park and 0 SM Scheduled Monumen UA Unitary Authority WHS World Heritage Site Conservation Area Listed Building Local Planning Authority National Park Registered Park and Garden Scheduled Monument

HERITAGE AT RISK 2016 / NORTH WEST / COPELAND / EDEN

SITE NAME:	Saltom coal pit		
DESIGNATION:	Scheduled Monument	LIST ENTRY NUMBER:	1017558
CONDITION:	Extensive significant problems	TREND:	Declining
PRINCIPAL VULNERABILITY:	Natural erosion - extensive	NEW ENTRY?:	No
OWNER TYPE:	Local authority	CONTACT:	Sarah Howard 0161 242 1402
SITE NAME:	Settlement 25 metres south east of Gatra, Lamplugh	ı	
DESIGNATION:	Scheduled Monument	LIST ENTRY NUMBER:	1007139
CONDITION:	Generally unsatisfactory with major localised problems	TREND:	Declining
PRINCIPAL VULNERABILITY:	Gardening	NEW ENTRY?:	No
	Caldening		

EDEN

	SITE NAME:	Rotherhopefell Ore Works, Rotherhopefell, Alston Moor	A large two storey building, the remains of lead ore and fluorspar processing plant. Originally constructed in the late
	DESIGNATION:	Scheduled Monument	C19, rebuilt by the Vieille Montagné Company circa 1912 and finally abandoned in 1947, now roofless and partly
	CONDITION:	Very bad	collapsed. Historic England is in discussions with the owner regarding possible reuse of the building.
	OCCUPANCY:	Vacant/not in use	
	PRIORITY CATEGORY:	A (A)	
	OWNER TYPE:	Private	
	LIST ENTRY NUMBER:	1015827	Contact: Andrew Davison 0161 242 1412

© Historic England



SITE NAME:

DESIGNATION:

© Historic England



© Historic England

	•	
CONDITION:	Poor	
OCCUPANCY:	Vacant/not in use	
PRIORITY CATEGORY:	C (New entry)	
OWNER TYPE:	Private	
LIST ENTRY NUMBER:	3785	Contact: Tim Wilkins 0161 242 1419
SITE NAME:	The Keep (Caesar's Tower), Appleby Castle, Appleby-in- Westmorland	Square stone keep, three lower storeys built circa 1170, upper storey later. Upper parts altered C17 and C18. Has suffered from lack of maintenance for many years, resulting
DESIGNATION:	Scheduled Monument and Listed Building grade I, LB grade I, part	in cracking and differential settling of the structure, and problems with water ingress. Investigative works funded by grant aid from Historic England have been undertaken, and

CONDITION: Poor OCCUPANCY: Vacant/not in use PRIORITY CATEGORY: F (B) OWNER TYPE: Commercial company LIST ENTRY NUMBER: 1003276 and 1145604

in RPG grade II*, CA

Former Coach Houses and

Boroughgate, Appleby-in-

Listed Building grade I, RPG

Stables, Castle Park,

Westmorland

grade II*, CA

Contact: Charles Smith 0161 242 1436

a schedule of repairs has been identified.

Former stable block built in 1652 for Lady Anne Clifford,

now divided into dwellings. The single and two storey

courtyard. The walls are sandstone rubble with hipped

building has a quadrangle plan arranged around a

slate roofs. The buildings are currently derelict and

suffering from significant water ingress.

PRIORITY CATEGORIES

- Immediate risk of further rapid deterioration or loss of fabric; no А
- solution agreed. Immediate risk of further rapid В deterioration or loss of fabric; solution agreed but not yet implemented.
- C Slow decay; no solution agreed.
- Slow decay; solution agreed but $\ \ F$ not yet implemented.

D

Е

Under repair or in fair to good repair, but no user identified; or under threat of vacancy with no obvious new user (applicable only to buildings capable of beneficial use).

Repair scheme in progress and (where applicable) end use or user identified; or functionally redundant buildings with new use agreed but not yet implemented.

NOTE Last year's priority category is shown in brackets (otherwise, New Entry is noted).

- CA
- LB LPA
- NP
- Conservation Area Listed Building Local Planning Authority National Park RPG
- Registered Park and Garden Scheduled Monument SM
- UA Unitary Authority WHS World Heritage Site

HERITAGE AT RISK 2016 / NORTH WEST / EDEN

OCCUPANCY:

OWNER TYPE:

PRIORITY CATEGORY:

LIST ENTRY NUMBER:

N/A

A (A)

Private

1019939 and 1327059

	SITE NAME:	Smardale Gill Lime Kilns, Smardale, Crosby Garrett	Remains of a major mid-C19 lime production centre, with two kilns and related engine house and railway structures.
	DESIGNATION:	Scheduled Monument and Listed Building grade II	The right hand wall of the furnace is bulging, and there are problems with the stability of the retaining walls of the railway embankments. The site has been included in a
	CONDITION:	Very bad	Heritage Lottery Fund landscape partnership bid within the Yorkshire Dales National Park extension area.
	OCCUPANCY:	N/A	Torkshire Dales National Fark extension area.
	PRIORITY CATEGORY:	C (C)	
	OWNER TYPE:	Charity (heritage)	
	LIST ENTRY NUMBER:	1021107 and 1145018	Contact: Sarah Howard 0161 242 1402
	SITE NAME:	Kirkoswald Castle, Kirkoswald	Heavily overgrown late CI5 ruin with stone bridge over
	DESIGNATION:	Scheduled Monument and Listed Building grade II, CA	the moat. North tower 20 metres high with staircase. Vaulted cellars. West tower collapsed in 1993. Large saplings grow from the walls at all levels and roots are
	CONDITION:	Very bad	dislodging the facing stones. Mature hawthorns growing on the bridge have also dislodged many stones.
	0.0011011101	N1/A	the bridge have also disiodged many stories.

© Historic England

© Historic

	SITE NAME:	High Head Castle, High Head, Skelton	Elegant Georgian house, incorporating part of medieval castle, now a structurally unsound shell. Following the
	DESIGNATION:	Listed Building grade II*	completion of emergency stabilisation works, Historic England, in collaboration with the owner, has
	CONDITION:	Very bad	commissioned an options appraisal to identify a viable and sustainable use.
	OCCUPANCY:	Part occupied/part in use	
	PRIORITY CATEGORY:	A (A)	
	OWNER TYPE:	Private	
ic England	LIST ENTRY NUMBER:	4545	Contact: Charles Smith 0161 242 1436

	SITE NAME.	Lammerside Castle Wharton	CI4 ruined castle of two storeys and with vaulted cellars
© Historic England	LIST ENTRY NUMBER:	1019763	Contact: Sarah Howard 0161 242 1402
	OWNER TYPE:	Charity (heritage)	
	PRIORITY CATEGORY:	A (A)	
	OCCUPANCY:	N/A	
	CONDITION:	Very bad	monument are under discussion, but no solution to the structural problems has yet been agreed.
	DESIGNATION:	Scheduled Monument	out to the lintel over the door in 2005. Proposals to remove trees and undergrowth from around the
	SITE NAME:	Augill Lead Mine Smelting Mill, Stainmore	C19 lead smelting building, containing remains of furnaces. Roof removed in mid C20. Emergency repairs were carried



	LIST ENTRY NUMBER:	1019763	Contact: Sarah Howard 0161 242 1402
	SITE NAME:	Lammerside Castle, Wharton	C14 ruined castle of two storeys and with vaulted cellars. Collapse of facing stone and rubble core owing to frost action, root action and cattle. Mature trees grow on the walls. Deterioration has accelerated during the past couple
	DESIGNATION:	Scheduled Monument and Listed Building grade II	
	CONDITION:	Very bad	of years. Requires major consolidation works.
	OCCUPANCY:	N/A	
	PRIORITY CATEGORY:	A (A)	
	OWNER TYPE:	Private	
	LIST ENTRY NUMBER:	1019580 and 1145017	Contact: Sarah Howard 0161 242 1402

© Historic England

PRIORITY CATEGORIES

- Immediate risk of further rapid deterioration or loss of fabric; no А
- Immediate risk of further rapid deterioration or loss of fabric; solution agreed but not yet В implemented.
- C Slow decay; no solution agreed.

 D Slow decay: solution agreed but F not yet implemented.
 E Under repair or in fair to good repair, but no user identified; or under threat of vacancy with no obvious new user (applicable only to buildings capable of beneficial use) use).

Repair scheme in progress and (where applicable) end use or user identified; or functionally redundant buildings with new use agreed but not yet implemented.

NOTE Last year's priority category is shown in brackets (otherwise, New Entry is noted).

Contact: Sarah Howard 0161 242 1402

- CA LB LPA NP RPG SM
- Conservation Area Listed Building Local Planning Authority National Park Registered Park and Garden Scheduled Monument
- UA Unitary Authority WHS World Heritage Site

HERITAGE AT RISK 2016 / NORTH WEST / EDEN

	SITE NAME:	Church of St Stephen, Market Square, Kirkby Stephen	Church of 1230 with later additions and alterations. C16 west tower, aisled seven bay nave of C13, transept to the
	DESIGNATION:	Listed Place of Worship grade II*, CA	north and chancel. Generally appears in good condition, but water dripping from the roof just inside the main south west door suggests that the nave roof, not visible because
	CONDITION:	Poor	of the parapet, is in poor condition, placing the church risk.
	PRIORITY CATEGORY:	A (A)	TISK.
	OWNER TYPE:	Religious organisation	
	LIST ENTRY NUMBER:	1136925	Contact: Tim Wilkins 0161 242 1419
Historic England			

© His

	SITE NAME:	Parish Church of St Andrew, St Andrew's Place, Penrith	The parish church of Penrith has a red sandstone rubble west tower built in the C12 and C13. The remainder of the
	DESIGNATION:	Listed Place of Worship grade I, CA	church was rebuilt in 1720 in red sandstone ashlar. It has been restored several times, most recently in 1972 wher worm-infested roof timbers were removed. The roof is
	CONDITION:	Poor	almost flat, and efflorescence around the parapets indicates the parapet gutters are failing. Failing downpipes have led
	PRIORITY CATEGORY:	C (C)	to staining of the walls and inside there are many patches of
	OWNER TYPE:	Religious organisation	damp, with peeling plaster, some of which have been repaired.
	LIST ENTRY NUMBER:	1145048	Contact: Tim Wilkins 0161 242 1419

© Historic England

	SITE NAME:	Christ Church, Stricklandgate, Penrith	Built in 1850 by Travis and Magnell in an early Perpendicular style. Constructed of coursed red sandstone
	DESIGNATION:	Listed Place of Worship grade II, CA	rubble, with slate roofs and a large east window. The church has a new porch roof, and some repointing of high level stonework and replacement of ridge tiles has taken
	CONDITION:	Poor	place. The gutters and downpipes need attention, with gutters missing on the south side of the chancel and nave.
	PRIORITY CATEGORY:	C (C)	gutters missing on the south side of the chancer and have.
	OWNER TYPE:	Religious organisation	
	LIST ENTRY NUMBER:	145060	Contact: Tim Wilkins 0161 242 1419
d			

© Historic England

SITE NAME:Broomrigg I: standing stone in Broomrigg Plantation, 920 metres south east of Street House, AinstableDESIGNATION:Scheduled MonumentLIST ENTRY NUMBER:1015277CONDITION:Extensive significant problemsTREND:DecliningPRINCIPAL VULNERABILITY:Plant growthNEW ENTRY:NoOWNER TYPE:Government or agencyCONTACT:Sarah Howard 0161 242 1402SITE NAME:Broomrigg P: shieling in Broomrigg Plantation, 775Street House, AinstableDESIGNATION:Scheduled MonumentLIST ENTRY NUMBER:1015278CONDITION:Extensive significant problemsTREND:DecliningPRINCIPAL VULNERABILITY:Plant growthNEW ENTRY:NoOWNER TYPE:Government or agencyCONTACT:Sarah Howard 0161 242 1402SITE NAME:Brough Castle and Brough (Verterae) Roman for trivin Settlement, SoughSarah Howard 0161 242 1402SITE NAME:Brough Castle and Brough (Verterae) Roman for trivin Settlement, Brough1007148OWNER TYPE:Scheduled Monument, part in CALIST ENTRY NUMBER:1007148CONDITION:Generally satisfactory but with significant localised problemsTREND:DecliningPRINCIPAL VULNERABILITY:Natural erosion - extensiveNEW ENTRY:NoOWNER TYPE:Government or agencyCONTACT:Sarah Howard 0161 242 1402SITE NAME:Scheduled Monument, part in CALIST ENTRY NUMBER:1007148CONDITION:Generally satisfactory but with significant localised problemsTREND: </th <th></th> <th></th> <th></th> <th></th>				
CONDITION:Extensive significant problemsTREND:DecliningPRINCIPAL VULNERABILITY:Plant growthNEW ENTRY?:NoOWNER TYPE:Government or agencyCONTACT:Sarah Howard 0161 242 1402SITE NAME:Broomrigg P: shieling in Broomrigg Plantation, 775 metres south east of Street House, AinstableDESIGNATION:Scheduled MonumentLIST ENTRY NUMBER:1015278CONDITION:Extensive significant problemsTREND:DecliningPRINCIPAL VULNERABILITY:Plant growthNEW ENTRY?:NoOWNER TYPE:Government or agencyCONTACT:Sarah Howard 0161 242 1402SITE NAME:Brough Castle and Brough (Verterae) Roman fort art civil settlement, BroughOot 148DESIGNATION:Scheduled Monument, part in CALIST ENTRY NUMBER:1007148CONDITION:Generally satisfactory but with significant localised problemsTREND:DecliningPRINCIPAL VULNERABILITY:Natural erosion - extensiveNEW ENTRY?:No	SITE NAME:	Broomrigg I: standing stone in Broomrigg Plantatio	n, 920 metres sout	h east of Street House, Ainstable
PRINCIPAL VULNERABILITY: Plant growth NEW ENTRYP: No OWNER TYPE: Government or agency CONTACT: Sarah Howard 0161 242 1402 SITE NAME: Broomrigg P: shieling in Broomrigg Plantation, 775 metres south east of Street House, Ainstable DESIGNATION: Scheduled Monument LIST ENTRY NUMBER: 1015278 CONDITION: Extensive significant problems TREND: Declining PRINCIPAL VULNERABILITY: Plant growth NEW ENTRYP: No OWNER TYPE: Government or agency CONTACT: Sarah Howard 0161 242 1402 SITE NAME: Brough Castle and Brough (Verterae) Roman fort and civil settlement, Brough Scheduled Monument, part in CA LIST ENTRY NUMBER: 1007148 CONDITION: Scheduled Monument, part in CA LIST ENTRY NUMBER: 1007148 Declining PRINCIPAL VULNERABILITY: Natural erosion - extensive NEW ENTRYP: No Declining	DESIGNATION:	Scheduled Monument	LIST ENTRY NUMBER:	1015277
OWNER TYPE:Government or agencyCONTACT:Sarah Howard 0161 242 1402SITE NAME:Broomrigg P: shieling in Broomrigg Plantation, 775 metres south east of Street House, AinstableDESIGNATION:Scheduled MonumentLIST ENTRY NUMBER:1015278CONDITION:Extensive significant problemsTREND:DecliningPRINCIPAL VULNERABILITY:Plant growthNEW ENTRY:NoOWNER TYPE:Government or agencyCONTACT:Sarah Howard 0161 242 1402SITE NAME:Brough Castle and Brough (Verterae) Roman fort activil settlement, BroughSarah Howard 0161 242 1402SITE NAME:Brough Castle and Brough (Verterae) Roman fort activil settlement, Brough1007 148DESIGNATION:Scheduled Monument, part in CALIST ENTRY NUMBER:1007 148CONDITION:Generally satisfactory but with significant localised problemsTREND:DecliningPRINCIPAL VULNERABILITY:Natural erosion - extensiveNEW ENTRY:No	CONDITION:	Extensive significant problems	TREND:	Declining
SITE NAME: Broomrigg P: shieling in Broomrigg Plantation, 775 metres south east of Street House, Ainstable DESIGNATION: Scheduled Monument LIST ENTRY NUMBER: 1015278 CONDITION: Extensive significant problems TREND: Declining PRINCIPAL VULNERABILITY: Plant growth NEW ENTRY: No OWNER TYPE: Government or agency CONTACT: Sarah Howard 0161 242 1402 SITE NAME: Brough Castle and Brough (Verterae) Roman fort activit settlement, Brough 1007148 DESIGNATION: Scheduled Monument, part in CA LIST ENTRY NUMBER: 1007148 CONDITION: Generally satisfactory but with significant localised problems TREND: Declining PRINCIPAL VULNERABILITY: Natural erosion - extensive NEW ENTRY: No	PRINCIPAL VULNERABILITY:	Plant growth	NEW ENTRY?:	No
DESIGNATION:Scheduled MonumentLIST ENTRY NUMBER:1015278CONDITION:Extensive significant problemsTREND:DecliningPRINCIPAL VULNERABILITY:Plant growthNEW ENTRY?:NoOWNER TYPE:Government or agencyCONTACT:Sarah Howard 0161 242 1402SITTE NAME:Brough Castle and Brough (Verterae) Roman fort art civil settlement, BroughBrough Castle and Brough (Verterae) Roman fort art civil settlement, BroughDESIGNATION:Scheduled Monument, part in CALIST ENTRY NUMBER:1007148CONDITION:Generally satisfactory but with significant localised problemsTREND:DecliningPRINCIPAL VULNERABILITY:Natural erosion - extensiveNEW ENTRY?:No	OWNER TYPE:	Government or agency CON		Sarah Howard 0161 242 1402
CONDITION:Extensive significant problemsTREND:DecliningPRINCIPAL VULNERABILITY:Plant growthNEW ENTRY?:NoOWNER TYPE:Government or agencyCONTACT:Sarah Howard 0161 242 1402SITE NAME:Brough Castle and Brough (Verterae) Roman fort are civil settlement.BroughDESIGNATION:Scheduled Monument, part in CALIST ENTRY NUMBER:1007148CONDITION:Generally satisfactory but with significant localised problemsTREND:DecliningPRINCIPAL VULNERABILITY:Natural erosion - extensiveNEW ENTRY?:No	SITE NAME:	Broomrigg P: shieling in Broomrigg Plantation, 775	metres south east	of Street House, Ainstable
PRINCIPAL VULNERABILITY: Plant growth NEW ENTRY?: No OWNER TYPE: Government or agency CONTACT: Sarah Howard 0161 242 1402 SITE NAME: Brough Castle and Brough (Verterae) Roman fort art civil settlement, Brough DESIGNATION: Scheduled Monument, part in CA LIST ENTRY NUMBER: 1007148 CONDITION: Generally satisfactory but with significant localised problems TREND: Declining PRINCIPAL VULNERABILITY: Natural erosion - extensive NEW ENTRY?: No	DESIGNATION:	Scheduled Monument	LIST ENTRY NUMBER:	1015278
OWNER TYPE:Government or agencyCONTACT:Sarah Howard 0161 242 1402SITE NAME:Brough Castle and Brough (Verterae) Roman fort art civil settlement, BroughBrough Castle and Brough (Verterae) Roman fort art civil settlement, BroughDESIGNATION:Scheduled Monument, part in CALIST ENTRY NUMBER:1007148CONDITION:Generally satisfactory but with significant localised problemsTREND:DecliningPRINCIPAL VULNERABILITY:Natural erosion - extensiveNEW ENTRY?:No	CONDITION:	Extensive significant problems	TREND:	Declining
SITE NAME: Brough Castle and Brough (Verterae) Roman fort and civil settlement, Brough DESIGNATION: Scheduled Monument, part in CA LIST ENTRY NUMBER: 1007148 CONDITION: Generally satisfactory but with significant localised problems TREND: Declining PRINCIPAL VULNERABILITY: Natural erosion - extensive NEW ENTRY?: No	PRINCIPAL VULNERABILITY:	Plant growth	NEW ENTRY ?:	No
DESIGNATION: Scheduled Monument, part in CA LIST ENTRY NUMBER: 1007148 CONDITION: Generally satisfactory but with significant localised problems TREND: Declining PRINCIPAL VULNERABILITY: Natural erosion - extensive NEW ENTRY?: No	OWNER TYPE:	Government or agency	CONTACT:	Sarah Howard 0161 242 1402
CONDITION: Generally satisfactory but with significant localised problems TREND: Declining PRINCIPAL VULNERABILITY: Natural erosion - extensive NEW ENTRY?: No	SITE NAME:	Brough Castle and Brough (Verterae) Roman fort a	and civil settlement	, Brough
PRINCIPAL VULNERABILITY: Natural erosion - extensive NEW ENTRY?: No	DESIGNATION:	Scheduled Monument, part in CA	LIST ENTRY NUMBER:	1007148
	CONDITION:		TREND:	Declining
OWNER TYPE: Government or agency CONTACT: Sarah Howard 0161 242 1402	PRINCIPAL VULNERABILITY:	Natural erosion - extensive	NEW ENTRY?:	No
	OWNER TYPE:	Government or agency	CONTACT:	Sarah Howard 0161 242 1402

PRIORITY CATEGORIES

Immediate risk of further rapid deterioration or loss of fabric; no А

- Immediate risk of further rapid deterioration or loss of fabric; solution agreed but not yet В
- implemented. C Slow decay; no solution agreed.

 D Slow decay; solution agreed but F not yet implemented.
 E Under repair or in fair to good repair, but no user lidentified; or under threat of vacancy with no obvious new user (applicable only to buildings capable of beneficial use) use).

Repair scheme in progress and (where applicable) end use or user identified; or functionally redundant buildings with new use agreed but not yet implemented.

NOTE Last year's priority category is shown in brackets (otherwise, New Entry is noted).

- CA Conservation Area LB Listed Building LPA Local Planning Authon NP National Park RPG Registered Park and 0 SM Scheduled Monumen UA Unitary Authority WHS World Heritage Site
 - Conservation Area Listed Building Local Planning Authority National Park Registered Park and Garden Scheduled Monument

HERITAGE AT RISK 2016 / NORTH WEST / EDEN

	The Old Kiln, Wetheriggs Pottery, Clifton		
DESIGNATION:	Scheduled Monument, LB grade II	LIST ENTRY NUMBER:	1007120
CONDITION:	Generally unsatisfactory with major localised problems	TREND:	Declining
PRINCIPAL VULNERABILITY:	Stock erosion - extensive	NEW ENTRY?:	No
OWNER TYPE:	Private	CONTACT:	Tim Wilkins 0161 242 1419
SITE NAME:	Bowl barrow 20 metres east of Ravens' Gill, Crosb	y Ravensworth	
DESIGNATION:	Scheduled Monument	LIST ENTRY NUMBER:	1007603
CONDITION:	Generally unsatisfactory with major localised problems	TREND:	Declining
PRINCIPAL VULNERABILITY:	Stock erosion - extensive	NEW ENTRY?:	No
OWNER TYPE:	Private	CONTACT:	Sarah Howard 0161 242 1402
SITE NAME:	Medieval shieling south of Cow Green, Crosby Rav	ensworth	
DESIGNATION:	Scheduled Monument	LIST ENTRY NUMBER:	1007596
CONDITION:	Generally unsatisfactory with major localised problems	TREND:	Declining
PRINCIPAL VULNERABILITY:	Vehicle damage/erosion - extensive	NEW ENTRY?:	No
OWNER TYPE:	Private	CONTACT:	Sarah Howard 0161 242 1402
SITE NAME:	Roman camp 200 metres west of Galleygill Bridge,	Hesket	
DESIGNATION:	Scheduled Monument	LIST ENTRY NUMBER:	1007869
CONDITION:	Generally satisfactory but with significant localised problems	TREND:	Declining
PRINCIPAL VULNERABILITY:	Arable ploughing	NEW ENTRY ?:	No
OWNER TYPE:	Private	CONTACT:	Sarah Howard 0161 242 1402
SITE NAME:	Long Meg and Her Daughters stone circle, associat	ed cursus and preh	istoric enclosure, Hunsonby
DESIGNATION:	Scheduled Monument	LIST ENTRY NUMBER:	1007866
CONDITION:	Generally unsatisfactory with major localised problems	TREND:	Declining
PRINCIPAL VULNERABILITY:	Vehicle damage/erosion - limited/localised	NEW ENTRY ?:	Yes
OWNER TYPE:	Private	CONTACT:	Sarah Howard 0161 242 1402
SITE NAME:	Haresceugh Fell medieval dispersed settlement 100	metres south wes	t of Busk lime kiln, Kirkoswald
DESIGNATION:	Scheduled Monument	LIST ENTRY NUMBER:	1021185
	Scheduled Monument Extensive significant problems	LIST ENTRY NUMBER: TREND:	1021185 Declining
CONDITION:			
Condition: 'Rincipal Vulnerability:	Extensive significant problems	TREND:	Declining
CONDITION: PRINCIPAL VULNERABILITY: OWNER TYPE:	Extensive significant problems Plant growth	TREND: NEW ENTRY?:	Declining No
CONDITION: PRINCIPAL VULNERABILITY: OWNER TYPE: SITE NAME:	Extensive significant problems Plant growth Private	TREND: NEW ENTRY?:	Declining No
CONDITION: PRINCIPAL VULNERABILITY: OWNER TYPE: SITE NAME: DESIGNATION:	Extensive significant problems Plant growth Private Kirkoswald Castle moated site, Kirkoswald Scheduled Monument and Listed Building grade II,	TREND: NEW ENTRY?: CONTACT:	Declining No Sarah Howard 0161 242 1402
DESIGNATION: CONDITION: PRINCIPAL VULNERABILITY: OWNER TYPE: SITE NAME: DESIGNATION: CONDITION: PRINCIPAL VULNERABILITY:	Extensive significant problems Plant growth Private Kirkoswald Castle moated site, Kirkoswald Scheduled Monument and Listed Building grade II, CA	TREND: NEW ENTRY?: CONTACT: UST ENTRY NUMBER:	Declining No Sarah Howard 0161 242 1402 1019939 and 1327059

PRIORITY CATEGORIES

Immediate risk of further rapid deterioration or loss of fabric; no А

- B Immediate risk of further rapid deterioration or loss of fabric; solution agreed.
 C Slow decay; no solution agreed.

 D Slow decay; solution agreed but F not yet implemented.
 E Under repair or in fair to good repair, but no user identified; or under threat of vacancy with no obvious new user (applicable only to buildings capable of beneficial use) use).

Repair scheme in progress and (where applicable) end use or user identified; or functionally redundant buildings with new use agreed but not yet implemented.

NOTE Last year's priority category is shown in brackets (otherwise, New Entry is noted).

- CA Conservation Area LB Listed Building LPA Local Planning Authon NP National Park RPG Registered Park and 0 SM Scheduled Monumen UA Unitary Authority WHS World Heritage Site Conservation Area Listed Building Local Planning Authority National Park Registered Park and Garden Scheduled Monument

SITE NAME:	Village settlement and circular enclosure on Lazonl	by Fell, Lazonby	
DESIGNATION:	Scheduled Monument	LIST ENTRY NUMBER:	1007195
CONDITION:	Generally unsatisfactory with major localised problems	TREND:	Improving
PRINCIPAL VULNERABILITY:	Plant growth	NEW ENTRY?:	No
OWNER TYPE:	Private	CONTACT:	Sarah Howard 0161 242 1402
SITE NAME:	Maiden Way Roman road, Ousby / Culgaith		
DESIGNATION:	Scheduled Monument	LIST ENTRY NUMBER:	1003053
CONDITION:	Generally satisfactory but with significant localised problems	TREND:	Stable
PRINCIPAL VULNERABILITY:	Road construction	NEW ENTRY?:	No
OWNER TYPE:	Private	CONTACT:	Sarah Howard 0161 242 1402
SITE NAME:	Augill lead smelting mill, later iron roasting plant, as signal station immediately east of Augill Bridge, Stai	ssociated reservoir.	, leats, flue and chimney and a Roma
DESIGNATION:	Scheduled Monument	LIST ENTRY NUMBER:	1019763
CONDITION:	Extensive significant problems	TREND:	Declining
PRINCIPAL VULNERABILITY:	Collapse	NEW ENTRY?:	No
OWNER TYPE:	Charity (heritage)	CONTACT:	Sarah Howard 0161 242 1402
SITE NAME:	Lammerside Castle medieval tower house, Wharto	on	
DESIGNATION:	Scheduled Monument and Listed Building grade II	LIST ENTRY NUMBER:	1019580 and 1145017
CONDITION:	Extensive significant problems	TREND:	Declining
PRINCIPAL VULNERABILITY:	Collapse	NEW ENTRY?:	No
OWNER TYPE:	Private	CONTACT:	Sarah Howard 0161 242 1402
SITE NAME:	Alston, Alston Moor		
DESIGNATION:	Conservation Area, 32 LBs	NEW ENTRY?:	No
CONDITION:	Poor	TREND:	Deteriorating
VULNERABILITY:	Medium	CONTACT:	Gwyn Clark (LPA) 01768 212158
SITE NAME:	Appleby, Appleby, Appleby-in-Westmorland		
DESIGNATION:	Conservation Area, 129 LBs, RPG grade II*, 2 SMs	NEW ENTRY?:	Yes
designation: condition:	Conservation Area, 129 LBs, RPG grade II*, 2 SMs Very bad	NEW ENTRY?: TREND:	Yes Deteriorating

LAKE DISTRICT (NP)



SITE NAME:	Monk's Bridge 320m south east of Farthwaite, Ennerdale and Kinniside, Copeland	Narrow, single span packhorse bridge across River Caldew. Built in C17 or C18 from rough dressed sandstone blocks. Erosion of mortar has resulted in loosening and
designation:	Scheduled Monument, LB grade II	displacement of arch stones and loss of stones from soffit and buttresses.
CONDITION:	Poor	
OCCUPANCY:	Vacant/not in use	
PRIORITY CATEGORY:	C (C)	
OWNER TYPE:	Charity (heritage)	
LIST ENTRY NUMBER:	1016552	Contact: Tim Wilkins 0161 242 1419

© Historic England

PRIORITY CATEGORIES

- Immediate risk of further rapid deterioration or loss of fabric; no А
- Immediate risk of further rapid deterioration or loss of fabric; solution agreed but not yet В implemented.
- C Slow decay; no solution agreed.

 D Slow decay; solution agreed but F not yet implemented.
 E Under repair or in fair to good repair, but no user identified; or under threat of vacancy with no obvious new user (applicable only to buildings capable of beneficial use) use).

Repair scheme in progress and (where applicable) end use or user identified; or functionally redundant buildings with new use agreed but not yet implemented.

NOTE Last year's priority category is shown in brackets (otherwise, New Entry is noted).

- CA LB
- LB LPA NP RPG SM
- Conservation Area Listed Building Local Planning Authority National Park Registered Park and Garden Scheduled Monument
- UA Unitary Authority WHS World Heritage Site

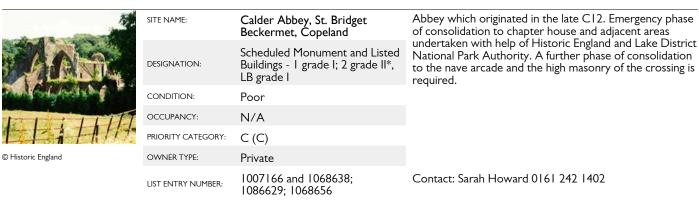
		· · · ·	
DESIGNATION: Lister CONDITION: Poor	Duddon Iron Furnace, Millom Without, Copeland	Blast furnace built c. 1737 from stone rubble. Consolidation work was undertaken in the 1980s, but gradual	
	DESIGNATION:	Listed Building grade II*, SM	deterioration of the complex and movement of the structures have caused significant localised problems,
	CONDITION:	Poor	including a split lintel holding up the eastern wall of the charcoal barn. Without intervention the condition of the
	OCCUPANCY:	Vacant/not in use	site will worsen. Historic England has funded a condition
	PRIORITY CATEGORY:	A (New entry)	survey.
PEO CON	OWNER TYPE:	Private	
 Source and the second se	LIST ENTRY NUMBER:	1068577	Contact: Sarah Howard 0161 242 1402

© Historic England



© Lake District National Park Author

LIST ENTRY NOMBER:		1068577	Contact: Saran Howard 0161 242 1402		
	SITE NAME:	Calder Abbey House, incorporating ruins and courtyard buildings adjoining to the east, St. Bridget Beckermet, Copeland	An extension to Calder Abbey following the Dissolution of the Abbey, the house dates from early C18 but contains elements of the earlier monastic building. Further extension and alterations were designed by G Faulkner Armitage in the early C20 creating an impressive Arts and Crafts		
The second	DESIGNATION:	Listed Building grade I, SM	interior. Flashings and rainwater goods are in poor condition. The condition of the building is slowly		
	CONDITION:	Poor	deteriorating.		
	OCCUPANCY:	Part occupied/part in use			
ority	PRIORITY CATEGORY:	C (C)			
,	OWNER TYPE:	Private			
	LIST ENTRY NUMBER:	1336040	Contact: Charles Smith 0161 242 1436		





© Historic England

Large detached oven associated with Calder Abbey. Roof, SITE NAME: The Monks Oven, Calder Abbey, St. Bridget Beckermet, wall structure and pointing are in poor condition. Copeland Widespread and serious defects with the loss of the building possible in the short to medium term. In 2016 the Scheduled Monument and Listed oven was surveyed by Historic England using a laser DESIGNATION: Buildings - I grade I; 2 grade II*, scanner to record the structure and inform future repairs. LB grade I CONDITION: Poor OCCUPANCY: N/A PRIORITY CATEGORY: C (A) OWNER TYPE: Private 1007166 and 1068638; Contact: Sarah Howard 0161 242 1402 LIST ENTRY NUMBER: 1086629; 1068656

PRIORITY CATEGORIES

Immediate risk of further rapid deterioration or loss of fabric; no А

D

Е

- solution agreed. Immediate risk of further rapid В deterioration or loss of fabric; solution agreed but not yet implemented.
- C Slow decay; no solution agreed.
- Slow decay; solution agreed but F not yet implemented.
- Under repair or in fair to good repair, but no user identified; or under threat of vacancy with no obvious new user (applicable only to buildings capable of beneficial use)

Repair scheme in progress and (where applicable) end use or user identified; or functionally redundant buildings with new use agreed but not yet implemented.

NOTE Last year's priority category is shown in brackets (otherwise, New Entry is noted).

ABBREVIATIONS

WHS

- CA LB
- I PA
- Conservation Area Listed Building Local Planning Authority National Park NP
- RPG Registered Park and Garden Scheduled Monument
- SM ŬA
 - Unitary Authority World Heritage Site

à a_	SITE NAME:	Lowther Castle, Near Penrith,	Gothic house designed by Smirke 1806 to 1814. Closed in
	LIST ENTRY NUMBER:	1343690	Contact: Tim Wilkins 0161 242 1419
© Historic England	OWNER TYPE:	Private	
	PRIORITY CATEGORY:	F (F)	
	OCCUPANCY:	N/A	
Edit English	CONDITION:	Poor	as a major heritage attraction. Repairs are in progress in 2016.
	DESIGNATION:	Listed Building grade II*, RPG grade II	structure's consolidation is to be taken forward by the Lowther Estate Trust as part of the initiative led by the Lowther and Castles Gardens Trust to promote Lowther
	SITE NAME:	Inner terrace wall, ramps and steps, north of Lowther Castle, Near Penrith, Lowther, Eden	Sandstone terrace and turreted retaining wall, built 1806 to 1819 by Smirke. The structure faces the North Park in front of the castle and is enclosed by the outer terrace. The
		(),	

Outer terrace wall, north of

Lowther Castle, Near Penrith,



© Historic England

	SITE NAME:	Lowther Castle, Near Penrith, Lowther, Eden	Gothic house designed by Smirke 1806 to 1814. Closed in 1935 and removal of the roof in 1957 led to ruination of
	DESIGNATION:	Listed Building grade II*, RPG grade II	the main building's fabric. Historic England has grant aided repairs to the staircase tower. An ambitious programme of restoration and conversion of the surviving buildings and
	CONDITION:	Very bad	grounds commenced in February 2011 with funding from the North West Regional Development Agency. Opened
	OCCUPANCY:	Vacant/not in use	as a visitor attraction in 2012. A phase of repair to the
1	PRIORITY CATEGORY:	F (F)	north elevation was carried out in 2014 with grant aid from Historic England. Further phases are being discussed.
	OWNER TYPE:	Charity (heritage)	
	LIST ENTRY NUMBER:	1068767	Contact: Tim Wilkins 0161 242 1419



Lowther, Eden Listed Building grade II*, RPG DESIGNATION: grade II CONDITION: Poor OCCUPANCY: N/A PRIORITY CATEGORY: F (F) © Historic England OWNER TYPE: Private

LIST ENTRY NUMBER:

1145327

SITE NAME:

Battlemented, sandstone ashlar garden-wall, built 1806 to 1819 by Smirke. It encloses the north terrace of Lowther Castle, at the centre of the extensive registered park. The wall's repair is a component of the initiative, led by the Lowther Castle and Gardens Trust, to create a major visitor attraction. Major repair works funded by the former North West Development Agency are now nearing completion.

Contact: Tim Wilkins 0161 242 1419

	SITE NAME:	Greenside Lead Mine, Glenridding, Patterdale, Eden	Extensive remains of lead mine. Some consolidation w have been carried out by the Lake District National Pa
	DESIGNATION:	Scheduled Monument	Authority. The results of a condition survey commissioned by Historic England in 2015 will inform a conservation
	CONDITION:	Very bad	management plan for the complex to inform and priorit future repairs.
	OCCUPANCY:	N/A	
	PRIORITY CATEGORY:	F (F)	
	OWNER TYPE:	Local authority	
© Historic England	LIST ENTRY NUMBER:	1015654	Contact: Sarah Howard 0161 242 1402



	SITE NAME:	Coniston Copper Mines, Coniston, South Lakeland	Remains of extensive copper mine which operated from C16 to C20. The site was surveyed by the Royal
	DESIGNATION:	Scheduled Monument	Commission on the Historical Monuments of England and limited consolidation has been carried out by the Lake
	CONDITION:	Very bad	District National Park Authority and Historic England. Flooding has caused damage in recent years, and further
	OCCUPANCY:	Part occupied/part in use	repairs are required. In 2016 a Heritage Lottery Fund
	PRIORITY CATEGORY:	D (D)	project to secure a programme of conservation for the archaeological remains started.
	OWNER TYPE:	Private	-
	LIST ENTRY NUMBER:	1003055	Contact: Sarah Howard 0161 242 1402

© Historic England

PRIORITY CATEGORIES

- Immediate risk of further rapid deterioration or loss of fabric; no А
- solution agreed. Immediate risk of further rapid deterioration or loss of fabric; В solution agreed but not yet implemented.
- C Slow decay; no solution agreed.
- Slow decay; solution agreed but F not yet implemented.

D

Е

Under repair or in fair to good repair, but no user identified; or under threat of vacancy with no obvious new user (applicable only to buildings capable of beneficial use).

Repair scheme in progress and (where applicable) end use or user identified; or functionally redundant buildings with new use agreed but not yet implemented.

NOTE Last year's priority category is shown in brackets (otherwise, New Entry is noted).

- CA LB
- LPA
- Conservation Area Listed Building Local Planning Authority National Park NP RPG
 - Registered Park and Garden Scheduled Monument
- SM
- UA Unitary Authority WHS World Heritage Site

	SITE NAME:	Backbarrow Ironworks, Haverthwaite, South Lakeland	The surviving structures of this derelict ironworks represent the best illustration nationally of iron-smelting
A A A A A A A A A A A A A A A A A A A	DESIGNATION:	Scheduled Monument	technology development from the early C18th to the C20th. Planning consent has been granted in 2016 for
	CONDITION:	Poor	development of part of the site for residential units to fund repair of the monument through a Section 106 agreement.
	OCCUPANCY:	N/A	
	PRIORITY CATEGORY:	C (D)	
	OWNER TYPE:	Commercial company	
© Historic England	LIST ENTRY NUMBER:	1007084	Contact: Charles Smith 0161 242 1436

	SITE NAME:	Lowwood Gunpowder Works, Haverthwaite, South Lakeland	Remains of gunpowder works, in operation from 1799 to 1935. A detailed survey of the remains by Historic England		
	DESIGNATION:	Scheduled Monument	Archaeological Survey Branch has been completed. Discussions on the proposals for consolidation of the		
	CONDITION:	Very bad	remains are underway.		
	OCCUPANCY:	Part occupied/part in use			
A she was	PRIORITY CATEGORY:	A (A)			
	OWNER TYPE:	Commercial company			
d	LIST ENTRY NUMBER:	1018134	Contact: Sarah Howard 0161 242 1402		

	SITE NAME:	Church of St Mary, Thornthwaite, Above Derwent, Allerdale	Church of 1831, extended in 1853. Nave, chancel, north and south transepts all in Early English style, with bellcote west end and west porch. Generally appears well cared for	
A MARINA	DESIGNATION:	Listed Place of Worship grade II	but there are signs of damp in the south and west walls. Roofs have slipped slates and broken ridge tiles.	
	CONDITION:	Poor	· · · ·	
	PRIORITY CATEGORY	C (C)		
and a second	OWNER TYPE:	Religious organisation		
	LIST ENTRY NUMBER:	1144575	Contact: Tim Wilkins 0161 242 1419	
© Historic England				

	SITE NAME:	Church of St Michael, Lowther Park, Askham, Lowther, Eden	Originally C12 and C13, extensively rebuilt C17 with C19 alterations and additions. Houses collection of family
	DESIGNATION:	Listed Place of Worship grade II*, RPG grade II	monuments. Damp masonry exacerbated by cementitious render. Timber decay of tower windows. North side gutter malfunctioning.
THE CHICKE	CONDITION:	Poor	
11111	PRIORITY CATEGORY:	C (C)	
I MILLING	OWNER TYPE:	Religious organisation	
	LIST ENTRY NUMBER:	1145328	Contact: Tim Wilkins 0161 242 1419
d			

© Historic England

© Historic England



	SITE NAME:	Church of St Anne, Meadowcroft, Ings, Hugill, South Lakeland	Parish church of 1743, north transept added in 1877. West tower, nave and chancel. Venetian window at east end and remaining windows round headed. Built of rough coursed
	DESIGNATION:	Listed Place of Worship grade II*	stonework with stone slate roofs. Interior has late C19/early C20 pews and a mixture of C18 and Victorian
	CONDITION:	Poor	fittings. Generally well maintained but signs of damp in north west corner.
	PRIORITY CATEGORY:	C (C)	
T	OWNER TYPE:	Religious organisation	
	LIST ENTRY NUMBER:	1281325	Contact: Tim Wilkins 0161 242 1419

© Historic England

PRIOR	IT	CAI	EGO	RIES

- А
- Immediate risk of further rapid deterioration or loss of fabric; no solution agreed. Immediate risk of further rapid deterioration or loss of fabric; solution agreed but not yet implemented В implemented.
- C Slow decay; no solution agreed.

 D Slow decay; solution agreed but F not yet implemented.
 E Under repair or in fair to good repair, but no user identified; or under threat of vacancy with no obvious new user (applicable only to buildings capable of beneficial use) use).

Repair scheme in progress and (where applicable) end use or user identified; or functionally redundant buildings with new use agreed but not yet implemented.

NOTE Last year's priority category is shown in brackets (otherwise, New Entry is noted).

- CA Conservation Area LB Listed Building LPA Local Planning Authon NP National Park RPG Registered Park and 0 SM Scheduled Monumen UA Unitary Authority WHS World Heritage Site Conservation Area Listed Building Local Planning Authority National Park Registered Park and Garden Scheduled Monument

SITE NAME:	Bowl barrow on Brund Fell, Borrowdale, Allerdale			
DESIGNATION:	Scheduled Monument	LIST ENTRY NUMBER:	1013389	
CONDITION:	Extensive significant problems	TREND:	Declining	
PRINCIPAL VULNERABILITY:	Plant growth	NEW ENTRY?:	No	
OWNER TYPE:	Private	CONTACT:	Sarah Howard 0161 242 1402	
SITE NAME:	Green How West unenclosed prehistoric hut circle settlement 540 metres NNE of Birkerthwaite, Eskda Copeland			
DESIGNATION:	Scheduled Monument	LIST ENTRY NUMBER:	1019618	
CONDITION:	Extensive significant problems	TREND:	Declining	
PRINCIPAL VULNERABILITY:	Plant growth	NEW ENTRY?:	No	
OWNER TYPE:	Private	CONTACT:	Sarah Howard 0161 242 1402	
ITE NAME:	Hare Gill prehistoric cairnfield and field system 715	5 metres SSE of Fisl	her Gate, Eskdale, Copeland	
DESIGNATION:	Scheduled Monument	LIST ENTRY NUMBER:	1019556	
CONDITION:	Extensive significant problems	TREND:	Declining	
PRINCIPAL VULNERABILITY:	Plant growth	NEW ENTRY?:	No	
OWNER TYPE:	Private	CONTACT:	Sarah Howard 0161 242 1402	
SITE NAME:	Prehistoric cairnfield and associated field system 73	0 metres ENE of B	Birkerthwaite, Eskdale, Copeland	
DESIGNATION:	Scheduled Monument	LIST ENTRY NUMBER:	1019616	
CONDITION:	Generally satisfactory but with significant localised problems	TREND:	Declining	
PRINCIPAL VULNERABILITY:	Plant growth	NEW ENTRY?:	No	
OWNER TYPE:	Private	CONTACT:	Sarah Howard 0161 242 1402	
SITE NAME:	Prehistoric cairnfield and associated field system no Eskdale, Copeland	orth of Pike How, 6	50 metres west of High Ground,	
DESIGNATION:	Scheduled Monument	LIST ENTRY NUMBER:	1019555	
CONDITION:	Generally satisfactory but with significant localised problems	TREND:	Declining	
PRINCIPAL VULNERABILITY:	Plant growth	NEW ENTRY ?:	No	
OWNER TYPE:	Private	CONTACT:	Sarah Howard 0161 242 1402	
SITE NAME:	Prehistoric cairnfield, field system, two funerary ca medieval haematite mine at Brantrake Moss, Eskda	irns, a Romano-Brit le, Copeland	tish farmstead, field system and a pos	
DESIGNATION:	Scheduled Monument	LIST ENTRY NUMBER:	1019990	
CONDITION:	Extensive significant problems	TREND:	Declining	
PRINCIPAL VULNERABILITY:	Plant growth	NEW ENTRY?:	No	
OWNER TYPE:	Private	CONTACT:	Sarah Howard 0161 242 1402	
	Prehistoric cairnfield, hut circle settlement and associated field system 290 metres south east of Low Birker Tarn, Eskdale, Copeland			
SITE NAME:	Tarn, Eskdale, Copeland	,		
		LIST ENTRY NUMBER:	1019617	
DESIGNATION:	Tarn, Eskdale, Copeland			
SITE NAME: DESIGNATION: CONDITION: PRINCIPAL VULNERABILITY:	Tarn, Eskdale, Copeland Scheduled Monument Generally satisfactory but with significant localised	LIST ENTRY NUMBER:	1019617	

PRIORITY CATEGORIES

Immediate risk of further rapid deterioration or loss of fabric; no А

- B Immediate risk of further rapid deterioration or loss of fabric; solution agreed.
 C Slow decay; no solution agreed.

 D Slow decay; solution agreed but F not yet implemented.
 E Under repair or in fair to good repair, but no user identified; or under threat of vacancy with no obvious new user (applicable only to buildings capable of beneficial use) use).

Repair scheme in progress and (where applicable) end use or user identified; or functionally redundant buildings with new use agreed but not yet implemented.

NOTE Last year's priority category is shown in brackets (otherwise, New Entry is noted).

- CA Conservation Area LB Listed Building LPA Local Planning Authon NP National Park RPG Registered Park and 0 SM Scheduled Monumen UA Unitary Authority WHS World Heritage Site Conservation Area Listed Building Local Planning Authority National Park Registered Park and Garden Scheduled Monument
- 26

SITE NAME:	Lath Rigg prehistoric cairnfield, 600 metres NNW of Thwaite Yeat, Millom Without, Copeland			
DESIGNATION:	Scheduled Monument	LIST ENTRY NUMBER:	1021141	
CONDITION:	Generally satisfactory but with significant localised problems	TREND:	Declining	
PRINCIPAL VULNERABILITY:	Plant growth	NEW ENTRY?:	No	
OWNER TYPE:	Charity (heritage)	CONTACT:	Sarah Howard 0161 242 1402	
SITE NAME:	Prehistoric cairnfield 570 metres south west of Bar	nscar settlement, N	Muncaster, Copeland	
DESIGNATION:	Scheduled Monument	LIST ENTRY NUMBER:	1019425	
CONDITION:	Generally satisfactory but with significant localised problems	TREND:	Declining	
PRINCIPAL VULNERABILITY:	Stock erosion - moderate	NEW ENTRY?:	No	
OWNER TYPE:	Private	CONTACT:	Sarah Howard 0161 242 1402	
SITE NAME:	Prehistoric cairnfield and associated field system 35	50 metres west of 7	The Knott, Muncaster, Copeland	
DESIGNATION:	Scheduled Monument	LIST ENTRY NUMBER:	1019431	
CONDITION:	Generally satisfactory but with significant localised problems	TREND:	Declining	
PRINCIPAL VULNERABILITY:	Plant growth	NEW ENTRY?:	No	
OWNER TYPE:	Private	CONTACT:	Sarah Howard 0161 242 1402	
SITE NAME:	Prehistoric cairnfield and associated field system south west of Birkby Fell, 750 metres north east of The Knott, Muncaster, Copeland			
DESIGNATION:	Scheduled Monument	LIST ENTRY NUMBER:	1019432	
CONDITION:	Generally satisfactory but with significant localised problems	TREND:	Declining	
PRINCIPAL VULNERABILITY:	Plant growth	NEW ENTRY?:	No	
OWNER TYPE:	Private	CONTACT:	Sarah Howard 0161 242 1402	
SITE NAME:	Prehistoric cairnfield on Birkby Fell, 360 metres so	uth east of Raven O	Crag, Muncaster, Copeland	
DESIGNATION:	Scheduled Monument	LIST ENTRY NUMBER:	1019433	
CONDITION:	Generally satisfactory but with significant localised problems	TREND:	Declining	
PRINCIPAL VULNERABILITY:	Plant growth	NEW ENTRY?:	No	
OWNER TYPE:	Private	CONTACT:	Sarah Howard 0161 242 1402	
SITE NAME:	Prehistoric cairnfield, hut circle settlement, field sy west of Devoke Water, Muncaster, Copeland	stem, funerary cair	n, and a medieval shieling on Birkby Fel	
DESIGNATION:	Scheduled Monument	LIST ENTRY NUMBER:	1019551	
CONDITION:	Generally satisfactory but with significant localised problems	TREND:	Declining	
PRINCIPAL VULNERABILITY:	Plant growth	NEW ENTRY?:	No	
OWNER TYPE:	Private	CONTACT:	Sarah Howard 0161 242 1402	
SITE NAME:	Greenside lead mines, ore works and smelt mill, G	lenridding, Patterda	ale, Eden	
DESIGNATION:	Scheduled Monument	LIST ENTRY NUMBER:	1015654	
CONDITION:	Generally unsatisfactory with major localised problems	TREND:	Declining	
PRINCIPAL VULNERABILITY:	Natural erosion - moderate	NEW ENTRY?:	No	
OWNER TYPE:	Local authority	CONTACT:	Sarah Howard 0161 242 1402	

PRIORITY CATEGORIES

Immediate risk of further rapid deterioration or loss of fabric; no А

B Immediate risk of further rapid deterioration or loss of fabric; solution agreed.
 C Slow decay; no solution agreed.

 D Slow decay; solution agreed but F not yet implemented.
 E Under repair or in fair to good repair, but no user identified; or under threat of vacancy with no obvious new user (applicable only to buildings capable of beneficial use) use).

Repair scheme in progress and (where applicable) end use or user identified; or functionally redundant buildings with new use agreed but not yet implemented.

NOTE Last year's priority category is shown in brackets (otherwise, New Entry is noted).

- CA Conservation Area LB Listed Building LPA Local Planning Authon NP National Park RPG Registered Park and 0 SM Scheduled Monumen UA Unitary Authority WHS World Heritage Site

 - Conservation Area Listed Building Local Planning Authority National Park Registered Park and Garden Scheduled Monument

HERITAGE AT RISK 2016 / NO	RTH WEST / LAKE DISTRICT (NP)				
SITE NAME:	Nibthwaite furnace (millpond), Colton, South Lake	land			
DESIGNATION:	Scheduled Monument, LB grade II*	LIST ENTRY NUMBER:	1007072		
CONDITION:	Generally satisfactory but with significant localised problems	TREND:	Stable		
PRINCIPAL VULNERABILITY:	Natural erosion - extensive	NEW ENTRY?:	No		
OWNER TYPE:	Private	CONTACT:	Sarah Howard 0161 242 1402		
SITE NAME:	Cairns and enclosure on The Rigg, Banishead, Coniston, South Lakeland				
DESIGNATION:	Scheduled Monument	LIST ENTRY NUMBER:	1007246		
CONDITION:	Extensive significant problems	TREND:	Improving		
PRINCIPAL VULNERABILITY:	Plant growth	NEW ENTRY?:	No		
OWNER TYPE:	Private	CONTACT:	Sarah Howard 0161 242 1402		
SITE NAME:	Cairns on Foul Scrow, Coniston, South Lakeland				
DESIGNATION:	Scheduled Monument	LIST ENTRY NUMBER:	1007247		
CONDITION:	Extensive significant problems	TREND:	Improving		
PRINCIPAL VULNERABILITY:	Plant growth	NEW ENTRY?:	No		
OWNER TYPE:	Private	CONTACT:	Sarah Howard 0161 242 1402		
SITE NAME:	Coniston copper mines, Coniston, South Lakeland				
DESIGNATION:	Scheduled Monument	LIST ENTRY NUMBER:	1003055		
CONDITION:	Generally satisfactory but with significant localised problems	TREND:	Improving		
PRINCIPAL VULNERABILITY:	Natural erosion - extensive	NEW ENTRY ?:	No		
OWNER TYPE:	Private	CONTACT:	Sarah Howard 0161 242 1402		
SITE NAME:	Backbarrow ironworks, Haverthwaite, South Lakel	and			
DESIGNATION:	Scheduled Monument	LIST ENTRY NUMBER:	1007084		
CONDITION:	Generally unsatisfactory with major localised problems	TREND:	Declining		
PRINCIPAL VULNERABILITY:	Deterioration - in need of management	NEW ENTRY?:	No		
OWNER TYPE:	Private	CONTACT:	Charles Smith 0161 242 1436		
SITE NAME:	Lowwood gunpowder works, Haverthwaite, South	Lakeland			
DESIGNATION:	Scheduled Monument	LIST ENTRY NUMBER:	1018134		
CONDITION:	Generally satisfactory but with significant localised problems	TREND:	Declining		
PRINCIPAL VULNERABILITY:	Scrub/tree growth	NEW ENTRY?:	No		
OWNER TYPE:	Private	CONTACT:	Sarah Howard 0161 242 1402		
SITE NAME:	Romano-British enclosed stone hut circle settleme House Barn, Kentmere, South Lakeland	nt and Romano-Bri	tish farmstead north west of Tongue		
DESIGNATION:	Scheduled Monument	LIST ENTRY NUMBER:	1008899		
CONDITION:	Extensive significant problems	TREND:	Improving		
PRINCIPAL VULNERABILITY:	Plant growth	NEW ENTRY?:	No		
OWNER TYPE:	Private	CONTACT:	Sarah Howard 0161 242 1402		

PRIORITY CATEGORIES

Immediate risk of further rapid deterioration or loss of fabric; no А

Immediate risk of further rapid deterioration or loss of fabric; solution agreed but not yet В

implemented. C Slow decay; no solution agreed.

 D Slow decay; solution agreed but F not yet implemented.
 E Under repair or in fair to good repair, but no user identified; or under threat of vacancy with no obvious new user (applicable only to buildings capable of beneficial use) use).

Repair scheme in progress and (where applicable) end use or user identified; or functionally redundant buildings with new use agreed but not yet implemented.

NOTE Last year's priority category is shown in brackets (otherwise, New Entry is noted).

- CA Conservation Area LB Listed Building LPA Local Planning Authon NP National Park RPG Registered Park and 0 SM Scheduled Monumen UA Unitary Authority WHS World Heritage Site Conservation Area Listed Building Local Planning Authority National Park Registered Park and Garden Scheduled Monument

HERITAGE AT RISK 2016 / NORTH WEST / LAKE DISTRICT (NP) / SOUTH LAKELAND

SITE NAME:	Prehistoric hut circle settlements, enclosure, cairn field system and kilns on Heathwaite Fell, Kirkby Ir	fields, funerary cair eleth / Blawith and	ns, a dispersed medieval settlement, Subberthwaite, South Lakeland		
DESIGNATION:	Scheduled Monument	LIST ENTRY NUMBER:	1020802		
CONDITION:	Generally unsatisfactory with major localised problems	TREND:	Improving		
PRINCIPAL VULNERABILITY:	Plant growth	NEW ENTRY?:	No		
OWNER TYPE:	Private	CONTACT:	Sarah Howard 0161 242 1402		
SITE NAME:	Round cairn 15 metres east of Hagg Gill, Lakes, So	uth Lakeland			
DESIGNATION:	Scheduled Monument	LIST ENTRY NUMBER:	1011358		
CONDITION:	Generally satisfactory but with significant localised problems	TREND:	Improving		
PRINCIPAL VULNERABILITY:	Plant growth	NEW ENTRY?:	No		
OWNER TYPE:	Charity (heritage)	CONTACT:	Sarah Howard 0161 242 1402		
SITE NAME:	Settlement on west slope of The Tongue, Troutbe	Settlement on west slope of The Tongue, Troutbeck Park, Lakes, South Lakeland			
DESIGNATION:	Scheduled Monument	LIST ENTRY NUMBER:	1007201		
CONDITION:	Extensive significant problems	TREND:	Improving		
PRINCIPAL VULNERABILITY:	Plant growth	NEW ENTRY ?:	No		
OWNER TYPE:	Private	CONTACT:	Sarah Howard 0161 242 1402		
SITE NAME:	Three round cairns 70 metres east of Rydal Beck,	Lakes, South Lakela	and		
DESIGNATION:	Scheduled Monument	LIST ENTRY NUMBER:	1011351		
CONDITION:	Extensive significant problems	TREND:	Declining		
PRINCIPAL VULNERABILITY:	Plant growth	NEW ENTRY?:	No		
OWNER TYPE:	Private	CONTACT:	Sarah Howard 0161 242 1402		
SITE NAME:	Cairns on Throng Moss 210 metres south west of	the reservoir, Torv	ver, South Lakeland		
DESIGNATION:	Scheduled Monument	LIST ENTRY NUMBER:	1007213		
CONDITION:	Extensive significant problems	TREND:	Improving		
PRINCIPAL VULNERABILITY:	Plant growth	NEW ENTRY?:	No		
OWNER TYPE:	Government or agency	CONTACT:	Sarah Howard 0161 242 1402		

SOUTH LAKELAND



© Historic England

	SITE NAME:	Gleaston Castle, Gleaston, Aldingham	Early C14 to late C15 castle, now part of a working farm. Its condition is deteriorating: two corner towers are
	DESIGNATION:	Scheduled Monument and Listed Building grade I	standing; the other two have collapsed. A feasibility study was completed in 1998 but no agreement was reached regarding a scheme of consolidation. In 2015 a programme
	CONDITION:	Very bad	of building recording and geophysical survey was started and a conservation statement produced as part of
	OCCUPANCY:	Vacant/not in use	Morecambe Bay Partnership's Headlands to Headspace
	PRIORITY CATEGORY:	A (A)	project, supported by the Heritage Lottery Fund.
	OWNER TYPE:	Unknown	
	LIST ENTRY NUMBER:	1013966 and 1312114	Contact: Sarah Howard 0161 242 1402

PRIORITY CATEGORIES

- Immediate risk of further rapid deterioration or loss of fabric; no А
- Immediate risk of further rapid deterioration or loss of fabric; solution agreed but not yet В
- implemented. C Slow decay; no solution agreed.
- D Slow decay; solution agreed but F not yet implemented.
 E Under repair or in fair to good repair, but no user identified; or under threat of vacancy with no obvious new user (applicable only to buildings capable of beneficial use) use).

Repair scheme in progress and (where applicable) end use or user identified; or functionally redundant buildings with new use agreed but not yet implemented.

NOTE Last year's priority category is shown in brackets (otherwise, New Entry is noted).

- CA LB LPA NP RPG SM
- Conservation Area Listed Building Local Planning Authority National Park Registered Park and Garden Scheduled Monument
- UA Unitary Authority WHS World Heritage Site

HERITAGE AT RISK 2016 / NORTH WEST / SOUTH LAKELAND

dhanna a	SITE NAME:	Arnside Tower, Arnside	Fortified tower house, probably C15. Burnt 1602, repaired probably mid C17. One wall has completely collapsed and
	DESIGNATION:	Scheduled Monument and Listed Building grade II*	there are cracks in some lintels. No repair works have been undertaken for a number of years, although a
	CONDITION:	Very bad	conservation plan was produced in 2005. Historic England has recently entered into discussions with the owner about
	OCCUPANCY:	N/A	developing a sustainable management solution.
Sa the	PRIORITY CATEGORY:	C (C)	
	OWNER TYPE:	Private, multiple owners	
© Historic England	LIST ENTRY NUMBER:	1007142 and 1312275	Contact: Sarah Howard 0161 242 1402
	SITE NAME:	Beetham Hall (curtain wall and uninhabited portion), Beetham	Fortified manor house, mid C14. Hall block and cross wings, with an extensive courtyard enclosed by defensive
	DESIGNATION:	Scheduled Monument and Listed Building grade II*, LB grade II	curtain wall. A conservation plan was produced in 2004. Plans to reuse the remaining medieval buildings, including the Hall, were approved in 2016.
	CONDITION:	Poor	
A REAL TO BELLE	OCCUPANCY:	Occupied/in use	
	PRIORITY CATEGORY:	F (F)	
	OWNER TYPE:	Private	
© Historic England	LIST ENTRY NUMBER:	1007143 and 1137542	Contact: Sarah Howard 0161 242 1402
	SITE NAME:	Hazelslack Tower, Beetham	CI4 pele tower, probably in ruins since CI7. Recent ston
	DESIGNATION:	Scheduled Monument and Listed Building grade II	collapse within the interior and cracks on the outside. Saplings growing through the walls. Only limited maintenance carried out in recent years, although a
© Historic England	CONDITION:	Very bad	conservation plan was produced in 2005. Historic England
	OCCUPANCY:	Vacant/not in use	has recently entered into discussions with the owner about developing a sustainable management solution.
	PRIORITY CATEGORY:	C (C)	
		D.	
	OWNER TYPE:	Private	
© Historic England	OWNER TYPE:	Private 1007144 and 1137786	Contact: Sarah Howard 0161 242 1402
© Historic England			
© Historic England	LIST ENTRY NUMBER:	1007144 and 1137786 Newland Blast Furnace (Blacking Mill only), Egton with	Built 1799 as a water-powered rolling mill associated with Newland Furnace, became a blacking mill and, by 1913, a sawmill. Has been in a deteriorating condition for many years. Initial discussions have been held about the possibility of repair and conversion of the building. Rest of
© Historic England	LIST ENTRY NUMBER:	1007144 and 1137786 Newland Blast Furnace (Blacking Mill only), Egton with Newland / Mansriggs	Built 1799 as a water-powered rolling mill associated with Newland Furnace, became a blacking mill and, by 1913, a sawmill. Has been in a deteriorating condition for many years. Initial discussions have been held about the
© Historic England	LIST ENTRY NUMBER: SITE NAME: DESIGNATION:	1007144 and 1137786 Newland Blast Furnace (Blacking Mill only), Egton with Newland / Mansriggs Scheduled Monument, LB grade II*	Built 1799 as a water-powered rolling mill associated with Newland Furnace, became a blacking mill and, by 1913, a sawmill. Has been in a deteriorating condition for many years. Initial discussions have been held about the possibility of repair and conversion of the building. Rest of the scheduled monument in good condition following
D Historic England	LIST ENTRY NUMBER: SITE NAME: DESIGNATION: CONDITION:	1007144 and 1137786 Newland Blast Furnace (Blacking Mill only), Egton with Newland / Mansriggs Scheduled Monument, LB grade II* Very bad	Built 1799 as a water-powered rolling mill associated with Newland Furnace, became a blacking mill and, by 1913, a sawmill. Has been in a deteriorating condition for many years. Initial discussions have been held about the possibility of repair and conversion of the building. Rest of the scheduled monument in good condition following
© Historic England	LIST ENTRY NUMBER: SITE NAME: DESIGNATION: CONDITION: OCCUPANCY:	1007144 and 1137786 Newland Blast Furnace (Blacking Mill only), Egton with Newland / Mansriggs Scheduled Monument, LB grade II* Very bad Vacant/not in use	Built 1799 as a water-powered rolling mill associated with Newland Furnace, became a blacking mill and, by 1913, a sawmill. Has been in a deteriorating condition for many years. Initial discussions have been held about the possibility of repair and conversion of the building. Rest of the scheduled monument in good condition following
	LIST ENTRY NUMBER: SITE NAME: DESIGNATION: CONDITION: OCCUPANCY: PRIORITY CATEGORY:	1007144 and 1137786Newland Blast Furnace (Blacking Mill only), Egton with Newland / MansriggsScheduled Monument, LB grade II*Very badVacant/not in use A (New entry)	Built 1799 as a water-powered rolling mill associated with Newland Furnace, became a blacking mill and, by 1913, a sawmill. Has been in a deteriorating condition for many years. Initial discussions have been held about the possibility of repair and conversion of the building. Rest of the scheduled monument in good condition following
	LIST ENTRY NUMBER: SITE NAME: DESIGNATION: CONDITION: OCCUPANCY: PRIORITY CATEGORY: OWNER TYPE:	1007144 and 1137786 Newland Blast Furnace (Blacking Mill only), Egton with Newland / Mansriggs Scheduled Monument, LB grade II* Very bad Vacant/not in use A (New entry) Private 1020667 Tower at Burneside Hall, Hall Road, Burneside, Strickland	Built 1799 as a water-powered rolling mill associated with Newland Furnace, became a blacking mill and, by 1913, a sawmill. Has been in a deteriorating condition for many years. Initial discussions have been held about the possibility of repair and conversion of the building. Rest of the scheduled monument in good condition following repairs by Newland Furnace Trust. Contact: Andrew Davison 0161 242 1412 C14 hall house. Part of a tenanted farm. Consolidation of the tower was undertaken over 30 years ago. Historic
	LIST ENTRY NUMBER: SITE NAME: DESIGNATION: CONDITION: OCCUPANCY: PRIORITY CATEGORY: OWNER TYPE: LIST ENTRY NUMBER:	1007144 and 1137786 Newland Blast Furnace (Blacking Mill only), Egton with Newland / Mansriggs Scheduled Monument, LB grade II* Very bad Vacant/not in use A (New entry) Private 1020667 Tower at Burneside Hall, Hall	Built 1799 as a water-powered rolling mill associated with Newland Furnace, became a blacking mill and, by 1913, a sawmill. Has been in a deteriorating condition for many years. Initial discussions have been held about the possibility of repair and conversion of the building. Rest of the scheduled monument in good condition following repairs by Newland Furnace Trust. Contact: Andrew Davison 0161 242 1412
	LIST ENTRY NUMBER: SITE NAME: DESIGNATION: CONDITION: OCCUPANCY: PRIORITY CATEGORY: OWNER TYPE: LIST ENTRY NUMBER: SITE NAME:	1007144 and 1137786 Newland Blast Furnace (Blacking Mill only), Egton with Newland / Mansriggs Scheduled Monument, LB grade II* Very bad Vacant/not in use A (New entry) Private 1020667 Tower at Burneside Hall, Hall Road, Burneside, Strickland Roger Scheduled Monument and Listed	Built 1799 as a water-powered rolling mill associated with Newland Furnace, became a blacking mill and, by 1913, a sawmill. Has been in a deteriorating condition for many years. Initial discussions have been held about the possibility of repair and conversion of the building. Rest of the scheduled monument in good condition following repairs by Newland Furnace Trust. Contact: Andrew Davison 0161 242 1412 C14 hall house. Part of a tenanted farm. Consolidation of the tower was undertaken over 30 years ago. Historic England has recently entered into discussions with the owner about developing a sustainable management
	LIST ENTRY NUMBER: SITE NAME: DESIGNATION: CONDITION: OCCUPANCY: PRIORITY CATEGORY: OWNER TYPE: LIST ENTRY NUMBER: SITE NAME: DESIGNATION:	1007144 and 1137786 Newland Blast Furnace (Blacking Mill only), Egton with Newland / Mansriggs Scheduled Monument, LB grade II* Very bad Vacant/not in use A (New entry) Private 1020667 Tower at Burneside Hall, Hall Road, Burneside, Strickland Roger Scheduled Monument and Listed Building grade II*	Built 1799 as a water-powered rolling mill associated with Newland Furnace, became a blacking mill and, by 1913, a sawmill. Has been in a deteriorating condition for many years. Initial discussions have been held about the possibility of repair and conversion of the building. Rest of the scheduled monument in good condition following repairs by Newland Furnace Trust. Contact: Andrew Davison 0161 242 1412 C14 hall house. Part of a tenanted farm. Consolidation of the tower was undertaken over 30 years ago. Historic England has recently entered into discussions with the owner about developing a sustainable management
	LIST ENTRY NUMBER: SITE NAME: DESIGNATION: CONDITION: CONDITION: OCCUPANCY: PRIORITY CATEGORY: OWNER TYPE: LIST ENTRY NUMBER: SITE NAME: DESIGNATION: CONDITION:	1007144 and 1137786 Newland Blast Furnace (Blacking Mill only), Egton with Newland / Mansriggs Scheduled Monument, LB grade II* Very bad Vacant/not in use A (New entry) Private 1020667 Tower at Burneside Hall, Hall Road, Burneside, Strickland Roger Scheduled Monument and Listed Building grade II* Fair Part occupied/part in use	Built 1799 as a water-powered rolling mill associated with Newland Furnace, became a blacking mill and, by 1913, a sawmill. Has been in a deteriorating condition for many years. Initial discussions have been held about the possibility of repair and conversion of the building. Rest of the scheduled monument in good condition following repairs by Newland Furnace Trust. Contact: Andrew Davison 0161 242 1412 C14 hall house. Part of a tenanted farm. Consolidation of the tower was undertaken over 30 years ago. Historic England has recently entered into discussions with the owner about developing a sustainable management
	LIST ENTRY NUMBER: SITE NAME: DESIGNATION: CONDITION: OCCUPANCY: PRIORITY CATEGORY: OWNER TYPE: LIST ENTRY NUMBER: SITE NAME: SITE NAME: CONDITION: CONDITION:	1007144 and 1137786 Newland Blast Furnace (Blacking Mill only), Egton with Newland / Mansriggs Scheduled Monument, LB grade II* Very bad Vacant/not in use A (New entry) Private 1020667 Scheduled Monument and Listed Building grade II*	Built 1799 as a water-powered rolling mill associated with Newland Furnace, became a blacking mill and, by 1913, a sawmill. Has been in a deteriorating condition for many years. Initial discussions have been held about the possibility of repair and conversion of the building. Rest of the scheduled monument in good condition following repairs by Newland Furnace Trust. Contact: Andrew Davison 0161 242 1412 C14 hall house. Part of a tenanted farm. Consolidation of the tower was undertaken over 30 years ago. Historic England has recently entered into discussions with the owner about developing a sustainable management

PRIORITY CATEGORIES

- Immediate risk of further rapid deterioration or loss of fabric; no А
- B Immediate risk of further rapid deterioration or loss of fabric; solution agreed.
 C Slow decay; no solution agreed.
- D Slow decay; solution agreed but F not yet implemented.
 E Under repair or in fair to good repair, but no user identified; or under threat of vacancy with no obvious new user (applicable only to buildings capable of beneficial use)

use).

Repair scheme in progress and (where applicable) end use or user identified; or functionally redundant buildings with new use agreed but not yet implemented.

NOTE Last year's priority category is shown in brackets (otherwise, New Entry is noted).

- CA Conservation Area LB Listed Building LPA Local Planning Authon NP National Park RPG Registered Park and 0 SM Scheduled Monumen UA Unitary Authority WHS World Heritage Site
- Conservation Area Listed Building Local Planning Authority National Park Registered Park and Garden Scheduled Monument

HERITAGE AT RISK 2016 / NORTH WEST / SOUTH LAKELAND

	SITE NAME:	Church of St Peter, Woodhouse Lane, Heversham	C12 origins with C14, C15 and C16 additions. Rebuilt after fire in early C17 and restored by Paley and Austin in 1868.
	DESIGNATION:	Listed Place of Worship grade II*	West tower, nave, north and south aisles, chancel and south porch. Suffering from water ingress in both
	CONDITION:	Poor	clerestory and north aisle walls.
	PRIORITY CATEGORY:	C (C)	
	OWNER TYPE:	Religious organisation	
	LIST ENTRY NUMBER:	1086557	Contact: Tim Wilkins 0161 242 1419

© Historic England

inity and St Church of 1835 in Gothic style by George Webster. Nave and chancel in single cell form, with enclosed porch under
ship grade II* western organ loft. Interior shows signs of water ingress at eastern corners, causing loss of plaster and damage to
decorative scheme.
on
Contact: Tim Wilkins 0161 242 1419
r

© Historic England

SITE NAME:	Enclosure castle known as Gleaston Castle, Gleasto	on, Aldingham	
DESIGNATION:	Scheduled Monument and Listed Building grade I	LIST ENTRY NUMBER:	1013966 and 1312114
CONDITION:	Extensive significant problems	TREND:	Declining
PRINCIPAL VULNERABILITY:	Deterioration - in need of management	NEW ENTRY?:	No
OWNER TYPE:	Private	CONTACT:	Sarah Howard 0161 242 1402
SITE NAME:	Arnside Tower, Arnside		
DESIGNATION:	Scheduled Monument and Listed Building grade II*	LIST ENTRY NUMBER:	1007142 and 1312275
CONDITION:	Generally unsatisfactory with major localised problems	TREND:	Declining
PRINCIPAL VULNERABILITY:	Deterioration - in need of management	NEW ENTRY?:	No
OWNER TYPE:	Private, multiple owners	CONTACT:	Sarah Howard 0161 242 1402
SITE NAME:	Beetham Hall (curtain wall and uninhabited portion)), Beetham	
DESIGNATION:	Scheduled Monument and Listed Building grade II*, LB grade II	LIST ENTRY NUMBER:	1007143 and 1137542
CONDITION:	Generally satisfactory but with significant localised problems	TREND:	Declining
PRINCIPAL VULNERABILITY:	Deterioration - in need of management	NEW ENTRY?:	No
OWNER TYPE:	Private	CONTACT:	Sarah Howard 0161 242 1402
SITE NAME:	Roman milestone near Middleton vicarage, Middleto	on	
DESIGNATION:	Scheduled Monument, LB grade II*	LIST ENTRY NUMBER:	1007175
CONDITION:	Generally unsatisfactory with major localised problems	TREND:	Declining
PRINCIPAL VULNERABILITY:	Stock erosion - extensive	NEW ENTRY ?:	No

PRIORITY CATEGORIES

Immediate risk of further rapid deterioration or loss of fabric; no А

- Immediate risk of further rapid deterioration or loss of fabric; solution agreed but not yet В implemented.
- C Slow decay; no solution agreed.

 D Slow decay; solution agreed but F not yet implemented.
 E Under repair or in fair to good repair, but no user lidentified; or under threat of vacancy with no obvious new user (applicable only to buildings capable of beneficial use) use).

Repair scheme in progress and (where applicable) end use or user identified; or functionally redundant buildings with new use agreed but not yet implemented.

NOTE Last year's priority category is shown in brackets (otherwise, New Entry is noted).

- CA Conservation Area LB Listed Building LPA Local Planning Authon NP National Park RPG Registered Park and 0 SM Scheduled Monumen UA Unitary Authority WHS World Heritage Site

 - Conservation Area Listed Building Local Planning Authority National Park Registered Park and Garden Scheduled Monument

HERITAGE AT RISK 2016 / NORTH WEST / SOUTH LAKELAND

SITE NAME:	Castle Hill, Pennington		
DESIGNATION:	Scheduled Monument	LIST ENTRY NUMBER:	1007127
CONDITION:	Generally unsatisfactory with major localised problems	TREND:	Declining
PRINCIPAL VULNERABILITY:	Stock erosion - extensive	NEW ENTRY?:	No
OWNER TYPE:	Private	CONTACT:	Sarah Howard 0161 242 1402
SITE NAME:	Low Gatebeck gunpowder works, 540 metres sour Richard	th west of Gatebec	k Farm, Preston Patrick / Preston
DESIGNATION:	Scheduled Monument	LIST ENTRY NUMBER:	1018135
CONDITION:	Generally unsatisfactory with major localised problems	TREND:	Declining
PRINCIPAL VULNERABILITY:	Scrub/tree growth	NEW ENTRY?:	No
OWNER TYPE:	Private	CONTACT:	Sarah Howard 0161 242 1402
SITE NAME:	Burneside Hall, pele tower and gatehouse, Hall Roa	ad, Burneside, Stric	kland Roger
DESIGNATION:	Scheduled Monument and Listed Building grade II*	LIST ENTRY NUMBER:	1007129 and 1289216
CONDITION:	Generally satisfactory but with significant localised problems	TREND:	Declining
PRINCIPAL VULNERABILITY:	Natural erosion - localised/limited	NEW ENTRY?:	No
OWNER TYPE:	Private	CONTACT:	Sarah Howard 0161 242 1402
SITE NAME:	Concentric stone circle on Birkrigg Common, Urs	wick	
DESIGNATION:	Scheduled Monument	LIST ENTRY NUMBER:	1013501
CONDITION:	Extensive significant problems	TREND:	Improving
PRINCIPAL VULNERABILITY:	Bracken	NEW ENTRY?:	No
OWNER TYPE:	Government or agency	CONTACT:	Sarah Howard 0161 242 1402
SITE NAME:	Prehistoric enclosed hut circle settlement, an assoc Slack, Urswick	ciated enclosure, an	d a bowl barrow NNE of Appleby
DESIGNATION:	Scheduled Monument	LIST ENTRY NUMBER:	1013818
CONDITION:	Extensive significant problems	TREND:	Improving
PRINCIPAL VULNERABILITY:	Plant growth	NEW ENTRY?:	No
OWNER TYPE:	Government or agency	CONTACT:	Sarah Howard 0161 242 1402
SITE NAME:	Round cairn on Appleby Hill, Urswick		
DESIGNATION:	Scheduled Monument	LIST ENTRY NUMBER:	1013963
CONDITION:	Extensive significant problems	TREND:	Improving
PRINCIPAL VULNERABILITY:	Plant growth	NEW ENTRY?:	No
OWNER TYPE:	Government or agency	CONTACT:	Sarah Howard 0161 242 1402

PRIORITY CATEGORIES

Immediate risk of further rapid deterioration or loss of fabric; no А

- B Immediate risk of further rapid deterioration or loss of fabric; solution agreed.
 C Slow decay; no solution agreed.

 D Slow decay; solution agreed but F not yet implemented.
 E Under repair or in fair to good repair, but no user identified; or under threat of vacancy with no obvious new user (applicable only to buildings capable of beneficial use) use).

Repair scheme in progress and (where applicable) end use or user identified; or functionally redundant buildings with new use agreed but not yet implemented.

NOTE Last year's priority category is shown in brackets (otherwise, New Entry is noted).

- CA Conservation Area LB Listed Building LPA Local Planning Authon NP National Park RPG Registered Park and 0 SM Scheduled Monumen UA Unitary Authority WHS World Heritage Site Conservation Area Listed Building Local Planning Authority National Park Registered Park and Garden Scheduled Monument

SITE NAME:

CONDITION:

OCCUPANCY:

OWNER TYPE:

PRIORITY CATEGORY:

LIST ENTRY NUMBER:

GREATER MANCHESTER

BOLTON

	COLUMN AND	
P		Ne

Cotton spinning mill, designed by Stott and Sons of Oldham in 1914. Part of a complex of three. Unusually tall, eight storeys high (six plus a double attic). At the time of completion of the second mill, the complex is said to have formed the largest spinning mill in the world. The building is in a very poor condition, with a large number of windows missing, significant water penetration and widespread vegetation growth.

Contact: Tim Wilkins 0161 242 1419

© Historic England



	SITE NAME:	Church of St Catherine, Richmond Street, Horwich	Church, 1902-1932 by Frank Freeman. Red brick with stone dressings. Interior has unusual fittings. Precarious,
	DESIGNATION:	Listed Place of Worship grade II	loose masonry on parapets. A Heritage Lottery Fund Grants for Places of Worship scheme is progressing and
	CONDITION:	Poor	expected to be on site in 2016. The building has also be the subject of heritage crime.
	PRIORITY CATEGORY:	D (D)	
A DESCRIPTION OF A DESC	OWNER TYPE:	Religious organisation	
- Barbarter and	LIST ENTRY NUMBER:	1350355	Contact: Tim Wilkins 0161 242 1419

© Historic England

Ĩ	SITE NAME:	Church of St Chad, Tonge Fold Road, Tonge Fold	1937 church by R Nickson. Modern style with Scandinavian influences. Suffering from damaged rainwater goods.
	DESIGNATION:	Listed Place of Worship grade II	deteriorating concrete and cracking to the tower. The building has also been the subject of heritage crime.
	CONDITION:	Poor	
-	PRIORITY CATEGORY:	C (C)	
	OWNER TYPE:	Religious organisation	
The second	LIST ENTRY NUMBER:	1390493	Contact: Tim Wilkins 0161 242 1419
		DESIGNATION: CONDITION: PRIORITY CATEGORY: OWNER TYPE:	Road, Tonge Fold DESIGNATION: Listed Place of Worship grade II CONDITION: Poor PRIORITY CATEGORY: C (C) OWNER TYPE: Religious organisation

Swan Lane Mill No. 3, Higher

Swan Lane, Bolton

Very bad

Unknown

1388071

A (A)

Listed Building grade II*

Commercial company

© Historic England

SITE NAME:	Birley Street, Bolton		
DESIGNATION:	Conservation Area	NEW ENTRY ?:	No
CONDITION:	Poor	TREND:	No significant change
VULNERABILITY:	High	CONTACT:	Helen Williams (LPA) 01204 336042
SITE NAME:	Horwich Locomotive Works, Bolton		
DESIGNATION:	Conservation Area	NEW ENTRY ?:	No
CONDITION:	Very bad	TREND:	Improving significantly
VULNERABILITY:	Medium	CONTACT:	Helen Williams (LPA) 01204 336042

BURY



WHILE REPORTS	SITE NAME:	Lower Chesham Hall, Bell Lane, Bury	House of 1713. Some repairs have been carried out, although general upgrading is still required. The Local
	DESIGNATION:	Listed Building grade II*	Authority and Historic England have had a number of discussions with the owner about cross-funding the repair
	CONDITION:	Fair	through the development of adjacent land, though there has been no positive outcome as yet.
	OCCUPANCY:	Occupied/in use	
	PRIORITY CATEGORY:	C (C)	
	OWNER TYPE:	Private	
	LIST ENTRY NUMBER:	1067281	Contact: Tim Wilkins 0161 242 1419

PRIORITY CATEGORIES

© Historic England

- Immediate risk of further rapid deterioration or loss of fabric; no А
- solution agreed. Immediate risk of further rapid deterioration or loss of fabric; В solution agreed but not yet implemented.
- C Slow decay; no solution agreed.
- Slow decay; solution agreed but F not yet implemented.

D

Е

Under repair or in fair to good repair, but no user identified; or under threat of vacancy with no obvious new user (applicable only to buildings capable of beneficial use).

Repair scheme in progress and (where applicable) end use or user identified; or functionally redundant buildings with new use agreed but not yet implemented.

NOTE Last year's priority category is shown in brackets (otherwise, New Entry is noted).

- CA
- LB LPA
- Conservation Area Listed Building Local Planning Authority National Park NP RPG
- Registered Park and Garden Scheduled Monument
- SM ŬA
- Unitary Authority World Heritage Site WHS

HERITAGE AT RISK 2016 / NORTH WEST / BURY / MANCHESTER

	SITE NAME:	Church of St Paul, Crow Lane, Ramsbottom	Church of 1844-50 by I and J P Holden. In Early English style with lancet windows. Sandstone with slate roofs.
	DESIGNATION:	Listed Place of Worship grade II, CA	Additions paid for by William Grant of Nuttall Hall in the 1870s.The spire is structurally unstable and leaning.
	CONDITION:	Poor	
	PRIORITY CATEGORY:	D (C)	
	OWNER TYPE:	Religious organisation	
	LIST ENTRY NUMBER:	1163267	Contact: Tim Wilkins 0161 242 1419
listoric England			



	SITE NAME:	Church of All Saints, Church Lane, Stand	Commissioners' Church dating to 1822, thought to be Charles Barry's first building. Constructed from ashlar in a
	DESIGNATION:	Listed Place of Worship grade I, CA	Gothic style, the church forms a striking feature within the skyline. Repair works have been ongoing for a number of years but there remains structural movement of the tower
	CONDITION:	Poor	top, resulting in the outward rotation of the pinnacles. A repair project commenced in 2016 funded under the
	PRIORITY CATEGORY:	F (B)	Heritage Lottery Fund's Grants for Places of Worship
	OWNER TYPE:	Religious organisation	scheme.
	LIST ENTRY NUMBER:	1356818	Contact: Peter Barlow 0161 242 1428

© Historic England

© His

SITE NAME:	Bury Town Centre		
DESIGNATION:	Conservation Area, 28 LBs, SM	NEW ENTRY?:	No
CONDITION:	Poor	TREND:	Deteriorating
VULNERABILITY:	Medium	CONTACT:	David Marno (LPA) 0161 253 5291
SITE NAME:	Rowlands/Brookbottoms, Ramsbottom		
DESIGNATION:	Conservation Area, 2 LBs	NEW ENTRY?:	No
CONDITION:	Poor	TREND:	Deteriorating
VULNERABILITY:	Medium	CONTACT:	David Marno (LPA) 0161 253 5291
			()

MANCHESTER

	SITE NAME:	Wythenshawe Hall, Wythenshawe Park	Enlarged timber framed and brick house, originally the seat of the Egerton Family of Tatton. Central core is an early C16 timber framed hall, altered in C17, partly rebuilt in 1797, then enlarged in the early C19. Later extensions. Building suffered a major fire in March 2016, which has caused significant damage to the historic timber framed core. Historic England is supporting Manchester City Council in undertaking remedial works. The Council is commencing work to identify a sustainable use for the Hall post-restoration, working with all interested parties,
	DESIGNATION:	Listed Building grade II*, RPG grade II	
	CONDITION:	Very bad	
	OCCUPANCY:	Part occupied/part in use	
© Historic England	PRIORITY CATEGORY:	A (New entry)	
	OWNER TYPE:	Local authority	including an active Friends Group.
	LIST ENTRY NUMBER:	1255034	Contact: Peter Barlow 0161 242 1428



	SITE NAME:	Baguley Hall, Hall Lane, Manchester	Medieval hall managed by English Heritage on behalf of the Secretary of State for Culture, Media and Sport. English	
	DESIGNATION:	Listed Building grade I	Heritage and Historic England are committed to securi sustainable long term solution for the building.	
	CONDITION:	Poor		
	OCCUPANCY:	Vacant/not in use		
	PRIORITY CATEGORY:	E (E)		
	OWNER TYPE:	English Heritage		
	LIST ENTRY NUMBER:	1291962	Contact: Charles Smith 0161 242 1436	
	CONDITION: OCCUPANCY: PRIORITY CATEGORY: OWNER TYPE:	Listed Building grade I Poor Vacant/not in use E (E) English Heritage	Heritage and Historic England are committed to sustainable long term solution for the building.	

© Historic England Archive

PRIORITY CATEGORIES

- Immediate risk of further rapid deterioration or loss of fabric; no А
- Immediate risk of further rapid deterioration or loss of fabric; solution agreed but not yet В implemented.
- C Slow decay; no solution agreed.

 D Slow decay; solution agreed but F not yet implemented.
 E Under repair or in fair to good repair, but no user identified; or under threat of vacancy with no obvious new user (applicable only to buildings capable of beneficial use) use).

Repair scheme in progress and (where applicable) end use or user identified; or functionally redundant buildings with new use agreed but not yet implemented.

NOTE Last year's priority category is shown in brackets (otherwise, New Entry is noted).

ABBREVIATIONS

- CA Conservation Area LB Listed Building LPA Local Planning Authon NP National Park RPG Registered Park and 0 SM Scheduled Monumen UA Unitary Authority WHS World Heritage Site

 - Conservation Area Listed Building Local Planning Authority National Park Registered Park and Garden Scheduled Monument

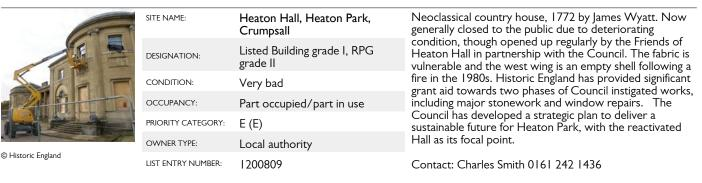
34

HERITAGE AT	RISK 2016 /	NORTH WEST	/ MANCHESTER
HERITAGE AT	KI3K 2010 /		/ PIANCHESTER



© Historic England Archive

Rei .	SITE NAME:	Former Welsh Baptist Chapel, Upper Brook Street, Chorlton on Medlock	Former Unitarian / Welsh Baptist Chapel and Sunday School designed by Charles Barry. Deterioration continues despite emergency works designed to make the structure
	DESIGNATION:	Listed Building grade II*	safe, including removal of the roof and limited demolition of unsafe masonry. Further works are required to protect
	CONDITION:	Very bad	the surviving fabric. A private development company now has Planning Permission and Listed Building Consent to
	OCCUPANCY:	Vacant/not in use	convert the building to student accommodation.
	PRIORITY CATEGORY:	B (B)	
	OWNER TYPE:	Commercial company	
	LIST ENTRY NUMBER:	1270670	Contact: Tamsin Cooke 0161 242 1427



Victoria Baths with attached

forecourt walls, Hathersage

Listed Building grade II*

Part occupied/part in use

Road, Longsight

Poor

D (D)

1197918



CONDITION:

PRIORITY CATEGORY:

LIST ENTRY NUMBER:

© Historic England Archive



Local authority LIST ENTRY NUMBER: 1200808 Contact: Peter Barlow 0161 242 1428 Former Police and Fire Station, built between 1901 and SITE NAME: Police and Fire Station, London 1906 as the fire headquarters. The building is in poor Road, Manchester condition but is mainly weather proof. A recent change in DESIGNATION: Listed Building grade II*, CA ownership has initiated new negotiations about the future use of this important heritage asset. CONDITION: Poor OCCUPANCY: Vacant/not in use PRIORITY CATEGORY: D (D) OWNER TYPE: Commercial company

application.

© Historic England Archive



SITE NAME:	Church of St Nicholas, Kingsway, Burnage	Important and prominent 1930s modernist church designed by Cachemaille-Day. Described as "a milestone in
DESIGNATION:	Listed Place of Worship grade II*	the history of church architecture in England" by Pevsner. The fabric has deteriorated rapidly over the last few years
CONDITION:	Poor	with constant leaks resulting from repeated heritage crime. Despite extensive and repeated repairs, the building is still
PRIORITY CATEGORY:	B (B)	suffering from water ingress. Parapet walls are saturated
OWNER TYPE:	Religious organisation	and water is dripping into the nave. The reinforced concrete beams are corroding. Repairs are currently on
LIST ENTRY NUMBER:	1219254	site, funded by the Heritage Lottery Fund's Grants for Places of Worship scheme.
		riaces of troising scheme.

© Historic England

Contact: Peter Barlow 0161 242 1428

Contact: Anna Boxer 0161 242 1431

Public baths complex, 1906. A major programme of repairs

Pool Hall now completed. Historic England is working with

the Victoria Baths Preservation Trust and Manchester City Council to complete the restoration project, which is

condition survey update has recently been completed with

Historic England funding to inform a Heritage Lottery Fund

continues, led by the Victoria Baths Preservation Trust,

with repairs to the front block and the Male First Class

designed to bring the baths back into operation. A

PRIORITY CATEGORIES

Immediate risk of further rapid deterioration or loss of fabric; no

- solution agreed. Immediate risk of further rapid В deterioration or loss of fabric; solution agreed but not yet implemented.
- С Slow decay; no solution agreed.

Slow decay; solution agreed but F not yet implemented.

D

Е

Under repair or in fair to good repair, but no user identified; or under threat of vacancy with no obvious new user (applicable only to buildings capable of beneficial use)

Repair scheme in progress and (where applicable) end use or user identified; or functionally redundant buildings with new use agreed but not yet implemented.

NOTE Last year's priority category is shown in brackets (otherwise. New Entry is noted).

ABBREVIATIONS

- Conservation Area Listed Building
- LB I PA
- Local Planning Authority National Park NP
- RPG
- Registered Park and Garden Scheduled Monument SM

UA Unitary Authority WHS World Heritage Site

35

HERITAGE AT RISK 2016 / NORTH WEST / MANCHESTER

	SITE NAME:	Church of Emmanuel, Barlow Moor Road, Didsbury	Victorian church built in 1858 by Starkey and Cuffley. Reordered interior with cafe and crèche facilities featuring
	DESIGNATION:	Listed Place of Worship grade II, CA	a William Morris glass in the south transept window. Water ingress is apparent in the north and south aisle below inaccessible valley gutters. There are extensive
	CONDITION:	Poor	slipped slates on the roof and localised stone erosion to window tracery.
	PRIORITY CATEGORY:	C (C)	
	OWNER TYPE:	Religious organisation	
	LIST ENTRY NUMBER:	1207907	Contact: Peter Barlow 0161 242 1428
: England			

© Historic E

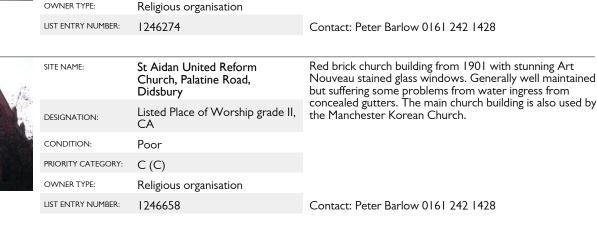
© Historic England



	SITE NAME:	Synagogue of Withington Congregation of Spanish and Portuguese Jews, Old Lansdowne Road, Didsbury	Red brick synagogue of 1925-6 by Delissa Joseph under th supervision of Joseph Sunlight in the Art Deco/neoclassica style of the time. The building appears to be generally in good condition but is suffering from some water ingress from concealed parapet gutters and failing downpipes. It has flat roofs which were not visible to inspect.	
	DESIGNATION:	Listed Place of Worship grade II, CA		
	CONDITION:	Poor		
15	PRIORITY CATEGORY:	A (A)		
	OWNER TYPE:	Religious organisation		
	LIST ENTRY NUMBER:	1246274	Contact: Peter Barlow 0161 242 1428	



0	1.12.4.4.4.4.4	Example of the
U	Historic	England



SITE NAME:	Christ Church, Princess Road, Didsbury	Victorian church of 1881-2, built in sandstone. The west end tower is void of the original pinnacles. A completed initial phase of parapet gutter replacement was followed by a reroofing to replace solidly bedded concrete tiles which caused extensive timber decay. An application to the Heritage Lottery Fund's Grant for Places of Worship scheme was successful and internal replastering will be completed by the autumn of 2016. The church has been a victim of heritage crime.
DESIGNATION:	Listed Place of Worship grade II	
CONDITION:	Poor	
PRIORITY CATEGORY:	F (B)	
OWNER TYPE:	Religious organisation	
LIST ENTRY NUMBER:	1247379	Contact: Peter Barlow 0161 242 1428
	DESIGNATION: CONDITION: PRIORITY CATEGORY: OWNER TYPE:	DidsburyDESIGNATION:Listed Place of Worship grade IICONDITION:PoorPRIORITY CATEGORY:F (B)OWNER TYPE:Religious organisation

© Historic England



23	SITE NAME:	Church of St James, Stenner Lane, Didsbury	C17 church rebuilt and enlarged in C19. Distinctive tower of 1620, with a parapet of large openwork hoops with
-	DESIGNATION:	Listed Place of Worship grade II*, CA	crocketed corner pinnacles. There are incidents of severe water ingress caused by defective rainwater goods. At the time of visiting, plaster had been removed from the interior
	CONDITION:	Very bad	in one problem area to allow the wall to dry out, and plans to improve drainage were in development.
	PRIORITY CATEGORY:	A (B)	
	OWNER TYPE:	Religious organisation	
	LIST ENTRY NUMBER:	1270663	Contact: Peter Barlow 0161 242 1428

© Historic England

PRIORITY CATEGORIES

- Immediate risk of further rapid deterioration or loss of fabric; no А
- solution agreed. Immediate risk of further rapid deterioration or loss of fabric; В solution agreed but not yet implemented.
- C Slow decay; no solution agreed.

D

Е

Slow decay; solution agreed but F not yet implemented. Under repair or in fair to good repair, but no user identified; or under threat of vacancy with no obvious powy user (coplicable only obvious new user (applicable only to buildings capable of beneficial use).

Repair scheme in progress and (where applicable) end use or user identified; or functionally redundant buildings with new use agreed but not yet implemented.

NOTE Last year's priority category is shown in brackets (otherwise, New Entry is noted).

- CA LB
- LPA
- Conservation Area Listed Building Local Planning Authority National Park NP RPG
- Registered Park and Garden Scheduled Monument
- SM
- UA Unitary Authority WHS World Heritage Site

HERITAGE AT RISK 2016 / NORTH WEST / MANCHESTER / OLDHAM

	SITE NAME:	Brookfield Unitarian Church, Hyde Road, Gorton	Landmark sandstone church in a churchyard surrounded by woodland. Designed by Thomas Worthington in 1869-71,
	DESIGNATION:	Listed Place of Worship grade II*, CA	it has a six bay nave with north and south aisles. Arcade columns are of polished granite and wall faces are plaster lined with a large painting over the chancel arch. The roofs have been repaired but the interior has suffered from consequential water damage to the plasterwork which, at the time of visiting, was drying out. The church has been a
	CONDITION:	Poor	
	PRIORITY CATEGORY:	C (C)	
	OWNER TYPE:	Religious organisation	victim of heritage crime.
	LIST ENTRY NUMBER:	1218832	Contact: Peter Barlow 0161 242 1428
storic England			

© Histo



SITE NAME:	Church of St Ann, St Ann Street, Manchester City Centre	Classical style church, 1709-12, with strong Anti-Jacobite connections. Restored 1886 by Alfred Waterhouse. Large
DESIGNATION:	Listed Place of Worship grade I, CA	round-headed windows and internal aisle arcade of Tuscan columns supporting upper balconies. Plays key role in defining character of St Ann's Square. Extensive restoration
CONDITION:	Good	of the tower masonry was successfully completed in December 2012 with grant assistance from the Historic
PRIORITY CATEGORY:	C (C)	England / Heritage Lottery Fund Repair Grants for Places
OWNER TYPE:	Religious organisation	of Worship scheme. The church has completed the reroofing of the nave whilst the east apse masonry is in
LIST ENTRY NUMBER:	1247612	need of a further phase of repair.
		Contact: Peter Barlow 0161 242 1428

© Historic England

SA	SITE NAME:	Church of All Saints, Old Church Street, Newton Heath	Gothic style church, built 1814, with nave and two stage tower. Building enlarged in 1844 with side aisles and a
1.	DESIGNATION:	Listed Place of Worship grade II	chancel added in 1880. Stone ashlar walls with concealed roof construction above fan vaulted lath and plaster
	CONDITION:	Very bad	ceilings. Truncated north and south aisle galleries with their east bays removed. Church has already undergone several
	PRIORITY CATEGORY:	A (B)	repair phases, but further works needed to rectify roof
	OWNER TYPE:	Religious organisation	faults and several dry rot outbreaks. The church has been a victim of heritage crime.
	LIST ENTRY NUMBER:	1246272	Contact: Peter Barlow 0161 242 1428

© Historic England

	SITE NAME:	Roman Catholic Church of St Chad and presbytery, Cheetham Hill Road, Strangeways	Designed by Weightman and Hadfield in 1846-7 in the Perpendicular style, with coursed sandstone rubble, slate roofs and a prominent 3-stage tower. Simple plan of sanctuary and nave, with aisles to north and south. Issues
V V and	DESIGNATION:	Listed Place of Worship grade II	with water penetration and dry rot. A first phase of repair work funded by the Heritage Lottery Fund's Grants for
ATAL TOTAL	CONDITION:	Poor	Places of Worship scheme completed at the end of 2015.
	PRIORITY CATEGORY:	C (New entry)	
	OWNER TYPE:	Religious organisation	
oric England	LIST ENTRY NUMBER:	1208542	Contact: Peter Barlow 0161 242 1428

OLDHAM

© Historic England

© Histori

Ex.S	Ju -	Sta.
		NE.

SITE NAME:	Foxdenton Hall, Foxdenton Lane, Chadderton	
DESIGNATION:	Listed Building grade II*	:
CONDITION:	Poor	1
OCCUPANCY:	Vacant/not in use	i
PRIORITY CATEGORY:	C (C)	1
OWNER TYPE:	Local authority	1
LIST ENTRY NUMBER:	1356429	,

Early C18 two storey house, built on a basement which reuses features and stonework from a building of 1620. It has a U-shaped plan with two-bay wings projecting either side. Original features remain, including some glazing, wall panelling and a fire surround. The house is vacant and its condition is deteriorating with further damage from water ingress, both through the roof and the basement. Discussions are ongoing with Oldham Council regarding the schedule of repair works and finding a long-term use for the building.

Contact: Peter Barlow 0161 242 1428

PRIORITY CATEGORIES

Immediate risk of further rapid deterioration or loss of fabric; no А

- solution agreed. Immediate risk of further rapid deterioration or loss of fabric; В solution agreed but not yet implemented.
- C Slow decay; no solution agreed.
- Slow decay; solution agreed but F not yet implemented.

D

Е

use).

Under repair or in fair to good repair, but no user identified; or under threat of vacancy with no obvious new user (applicable only to buildings capable of beneficial

Repair scheme in progress and (where applicable) end use or user identified; or functionally redundant buildings with new use agreed but not yet implemented.

NOTE Last year's priority category is shown in brackets (otherwise, New Entry is noted).

- CA LB
- LPA
- Conservation Area Listed Building Local Planning Authority National Park NP RPG
- Registered Park and Garden Scheduled Monument SM
- UA Unitary Authority WHS World Heritage Site

HERITAGE AT RISK 2016 / NORTH WEST / OLDHAM



and the second s	SITE NAME:	I-5, Hollins Road, Oldham	One of very few pre-industrial revolution buildings in
	DESIGNATION:	Listed Building grade II*	Oldham, believed to date from the C16, possibly incorporating parts of an earlier C15 manor house on the
	CONDITION:	Poor	site. The present building is a fragment of a more extensive range of buildings and was divided into cottages following
	OCCUPANCY:	Occupied/in use	its abandonment in the early part of the C19. Four of th
	PRIORITY CATEGORY:	C (C)	cottages were converted back into one dwelling and extensively restored by the current owners in the 1970s.
	OWNER TYPE:	Private	Now at risk because of the poor condition of the roof, which is allowing considerable water ingress.
	LIST ENTRY NUMBER:	1217873	Contact: Peter Barlow 0161 242 1428

© Historic England



1	SITE NAME:	Church of St John, Oldham Road, Failsworth	Large 1845 Gothic church of hammer dressed stone with slate roof. Soaring four-stage west tower with broach
	DESIGNATION:	Listed Place of Worship grade II, CA	spire. Repair phases to the eastern roofs and the tower and spire now completed, but slate roofs to the nave and aisles remain in a vulnerable condition.
	CONDITION:	Poor	
	PRIORITY CATEGORY:	C (C)	
	OWNER TYPE:	Religious organisation	
1	LIST ENTRY NUMBER:	1356416	Contact: Peter Barlow 0161 242 1428

© Historic England



SITE NAME:	Church of St Mark with Christchurch, Glodwick Road, Glodwick	Church built in 1875 in a Gothic style, of rusticated coursed and squared rubble with Welsh slate roofs containing scalloped cut grey banding. The tower and spire are
DESIGNATION:	Listed Place of Worship grade II	landmarks in the area. Inside, the nave arcade is on polished granite columns. The building is generally in very bad condition with the roof and high level stonework of particular concern.
CONDITION:	Very bad	
PRIORITY CATEGORY:	A (A)	
OWNER TYPE:	Religious organisation	
LIST ENTRY NUMBER:	1201673	Contact: Peter Barlow 0161 242 1428

© Historic England

I	SITE NAME:	Church of St Margaret, Chapel Road, Hollinwood	Built in 1877 in a Decorated Gothic style, of squared rubble with gritstone tracery and ashlars. Three Historic
	DESIGNATION:	Listed Place of Worship grade II	England / Heritage Lottery Fund Repair Grant for Places of Worship projects have been completed, addressing the
	CONDITION:	Very bad	failings of the tower, the north roofs and the west window
	PRIORITY CATEGORY:	C (C)	The south slate roofs need replacing and problems associated with rot and lost plaster remain to be resolved.
	OWNER TYPE:	Religious organisation	
	LIST ENTRY NUMBER:	1201707	Contact: Peter Barlow 0161 242 1428

© Historic England



SITE NAME:	Church of the Holy Trinity, Church Street, Oldham	Parish church of 1847 with tower and spire added later. Deficiences is the original roof design are causing water
DESIGNATION:	Listed Place of Worship grade II	ingress. The church has completed two phases roof repair work through Heirtage Lottery Fund grants. A third phase
CONDITION:	Poor	to repair the tower is currently on site. The building has been the victim of heritage crime.
PRIORITY CATEGORY:	F (D)	been the vicum of heritage clime.
OWNER TYPE:	Religious organisation	
LIST ENTRY NUMBER:	1282528	Contact: Peter Barlow 0161 242 1428

© Historic England

PRIORITY CATEGORIES

Immediate risk of further rapid deterioration or loss of fabric; no А

- Immediate risk of further rapid deterioration or loss of fabric; solution agreed but not yet В implemented.
- C Slow decay; no solution agreed.
- D Slow decay; solution agreed but F not yet implemented.
 E Under repair or in fair to good repair, but no user lacentified; or under threat of vacancy with no obvious new user (applicable only to buildings capable of beneficial use) use).

Repair scheme in progress and (where applicable) end use or user identified; or functionally redundant buildings with new use agreed but not yet implemented.

NOTE Last year's priority category is shown in brackets (otherwise, New Entry is noted).

- CA Conservation Area LB Listed Building LPA Local Planning Authon NP National Park RPG Registered Park and 0 SM Scheduled Monumen UA Unitary Authority WHS World Heritage Site

 - Conservation Area Listed Building Local Planning Authority National Park Registered Park and Garden Scheduled Monument

HERITAGE AT RISK 2016 / NORTH WEST / OLDHAM / ROCHDALE



	SITE NAME:	Church of St Stephen and All Martyrs, St Stephen's Street, Oldham	Church of 1873 by Mitchell of Oldham. Rock-faced stone with ashlar dressings, and slate roofs with stone-coped gables with finials. A first phase of work under the Historic
	DESIGNATION:	Listed Place of Worship grade II	England / Heritage Lottery Fund Repair Grants for Places of Worship scheme was completed in July 2014. An
玩	CONDITION:	Very bad	application for further funding for urgent structural and roof repairs has been made to the Heritage Lottery Fund's
1	PRIORITY CATEGORY:	B (B)	Grants for Places of Worship scheme. The building has
	OWNER TYPE:	Religious organisation	been a victim of heritage crime.
_!	LIST ENTRY NUMBER:	1350344	Contact: Peter Barlow 0161 242 1428

© Historic England

© Historic England

	SI
male	
	D
	С
	P
	С

	SITE NAME:	Union Street United Reformed and Methodist Church, Union Street, Oldham	and a castellated top added. The tracery to the south
	DESIGNATION:	Listed Place of Worship grade II, CA	and tower. The original spire was removed in the 1930s and a castellated top added. The tracery to the south
	CONDITION:	Poor	window onto Union Street is in very poor condition. The stone is badly eroded and 1980s cement based repairs are
	PRIORITY CATEGORY:	D (C)	failing. The Heritage Lottery Fund has awarded a grant for
	OWNER TYPE:	Religious organisation	repair work under the Grants for Places of Worship scheme.
	LIST ENTRY NUMBER:	1282575	Contact: Peter Barlow 0161 242 1428

Chapel of 1863 by James Simpson and Sunday school of SITE NAME: St Paul's Methodist Church, Rochdale Road, Shaw and 1871 by John Wild of Oldham, built in a classical style, with ashlar wall and slate roof. The site was shared with a day Crompton school until 1975, when a new school building was built. DESIGNATION: Listed Place of Worship grade II With reduced income, the Chapel building ceased to be used, with worship moved into the attached Sunday CONDITION: Very bad School. The original Chapel has been empty ever since and PRIORITY CATEGORY: its condition is declining. A (C) OWNER TYPE: Religious organisation LIST ENTRY NUMBER: Contact: Peter Barlow 0161 242 1428 1309549 © Historic England

SITE NAME:	Oldham Town Centre, Oldham		
DESIGNATION:	Conservation Area, 20 LBs	NEW ENTRY?:	No
CONDITION:	Poor	TREND:	Deteriorating
VULNERABILITY:	Medium	CONTACT:	Martyn Leigh (LPA) 0161 770 4105

ROCHDALE

© Hist

	SITE NAME:	Birchinley Manor Farmhouse, Wild House Lane, Milnrow	Early C17 farmhouse, 1631 on door lintel but with modern rebuilt wing. Hammer dressed stone with diminishing
	DESIGNATION:	Listed Building grade II*	coursed stone slate roof. Repair and reuse scheme for farmhouse and barns has been granted consent and is in
	CONDITION:	Good	the final stages of implementation.
	OCCUPANCY:	Vacant/not in use	
7	PRIORITY CATEGORY:	F (F)	
	OWNER TYPE:	Private	
istoric England	LIST ENTRY NUMBER:	1334330	Contact: Peter Barlow 0161 242 1428

PRIORITY CATEGORIES А

- Immediate risk of further rapid deterioration or loss of fabric; no
- solution agreed. Immediate risk of further rapid deterioration or loss of fabric; в solution agreed but not yet implemented.
- C Slow decay; no solution agreed.
- Slow decay; solution agreed but F not yet implemented.

D

Е

Under repair or in fair to good repair, but no user identified; or under threat of vacancy with no obvious new user (applicable only to buildings capable of beneficial use).

Repair scheme in progress and (where applicable) end use or user identified; or functionally redundant buildings with new use agreed but not yet implemented.

NOTE Last year's priority category is shown in brackets (otherwise, New Entry is noted).

ABBREVIATIONS

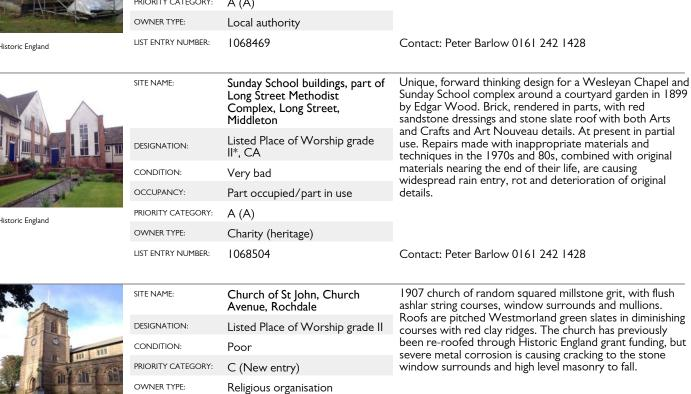
- CA
- LB LPA
- Conservation Area Listed Building Local Planning Authority National Park NP RPG
 - Registered Park and Garden Scheduled Monument
- SM

UA Unitary Authority WHS World Heritage Site

	SITE NAME:	Crimble Mill, Crimble Lane, Heywood	Early C19 cotton mill, subsequently modified and enlarged. Retains rare water wheel housing. Roof and gutters are
A LINE	DESIGNATION:	Listed Building grade II*	leaking and windows are missing. Brickwork is decaying at upper levels. Signs of more rapid high level deterioration in
	CONDITION:	Very bad	recent years.
	OCCUPANCY:	Vacant/not in use	
6	PRIORITY CATEGORY:	A (A)	
	OWNER TYPE:	Commercial company	
D Historic England	LIST ENTRY NUMBER:	87 24	Contact: Peter Barlow 0161 242 1428
	SITE NAME:	Hopwood Hall, Rochdale Road, Middleton	House, dating from C17 and C18, incorporating parts of ar early C16 open hall timber framed structure with some
- Alara	DESIGNATION:	Listed Building grade II*	C19 and C20 additions. Now vacant. Emergency repairs have been undertaken by the Local Authority to make the
	CONDITION:	Very bad	building wind and weathertight. Historic England has provided structural advice to the Local Authority.
	OCCUPANCY:	Vacant/not in use	Discussions are ongoing with the Local Authority about
	PRIORITY CATEGORY:	C (C)	potential new uses for the Hall.
	OWNER TYPE:	Local authority	
D Historic England	LIST ENTRY NUMBER:	1068466	Contact: Peter Barlow 0161 242 1428
	SITE NAME:	Tonge Hall, William Street, Middleton	House dating from 1580s, with C18 and C19 alterations. Ravaged by fire in 2007. Now in the ownership of
	DESIGNATION:	Listed Building grade II*	Rochdale Council. A Historic England funded urgent works/repair grant to stabilise the most vulnerable part of
	CONDITION:	Very bad	the structure was completed in early 2014. An Archaeological Assessment, Conservation Management
	OCCUPANCY:	Vacant/not in use	Plan and Options Appraisal have been carried out.
ALL EX VIII STORE			
	PRIORITY CATEGORY:	A (A)	
	PRIORITY CATEGORY: OWNER TYPE:	A (A) Local authority	



© Historic England



© Historic England

PRIORITY CATEGORIES

- Immediate risk of further rapid deterioration or loss of fabric; no А
- solution agreed. Immediate risk of further rapid В deterioration or loss of fabric; solution agreed but not yet implemented.
- C Slow decay; no solution agreed.
- Slow decay; solution agreed but F not yet implemented.

1390504

LIST ENTRY NUMBER:

D

Е

Under repair or in fair to good repair, but no user identified; or under threat of vacancy with no obvious new user (applicable only to buildings capable of beneficial use).

Repair scheme in progress and (where applicable) end use or user identified; or functionally redundant buildings with new use agreed but not yet implemented.

NOTE Last year's priority category is shown in brackets (otherwise, New Entry is noted).

Contact: Peter Barlow 0161 242 1428

- Conservation Area Listed Building CA LB
- I PA
- Local Planning Authority National Park NP
- RPG Registered Park and Garden Scheduled Monument
- SM
- UA Unitary Authority WHS World Heritage Site

HERITAGE AT RISK 2016 / NORTH WEST / ROCHDALE

	SITE NAME:	Church of Christ, Gandy Lane,	Church of 1849-50 by G Shaw. Random roughly dressed
© Historic England			Contact: Peter Barlow 0161 242 1428
and the second s	LIST ENTRY NUMBER:	1068504	use as a place of worship.
Part I MA	OWNER TYPE:	Charity (heritage)	deterioration of original details. The chapel is in ownership of a charity and leased back to the Methodist Church for
And The Mill Inne	PRIORITY CATEGORY:	A (A)	their life, are causing widespread rain entry, rot and
and the second	CONDITION:	Very bad	inappropriate materials and techniques in the 1970s and 80s, combined with original materials nearing the end of
ANTA	DESIGNATION:	Listed Place of Worship grade II*, CA	1899 by Edgar Wood. Brick, rendered in parts, with red sandstone dressings and stone slate roof with both Arts and Crafts and Art Nouveau details. Repairs made with
1	SITE NAME:	Long Street Methodist Church, Long Street, Middleton	Unique, forward-thinking design for a Wesleyan Chapel and Sunday School complex around a courtyard garden in

		Rochdale	stone with ashlar dressings and slate roofs. Nave with
t	DESIGNATION:	Listed Place of Worship grade II	clerestory and aisles, with south west tower and north porch. Chancel with south chapel and north organ
	CONDITION:	Poor	chamber/vestry. The chancel, chapel and vestry are roofed separately resulting in a triple east gable. At risk due to
	PRIORITY CATEGORY:	D (D)	water ingress to the tower, general rainwater penetration
	OWNER TYPE:	Religious organisation	and structural issues. Repair work to the tower is underway, funded under the Heritage Lottery Fund's
	LIST ENTRY NUMBER:	1055744	Grants for Places of Worship scheme.
			Contact: Peter Barlow 0161 242 1428

© Historic England

	SITE NAME:	Bamford United Reformed Church, Norden Road, Heywood	Former Congregational chapel and attached Sunday School, now used as church hall. Chapel dates from 1801 although with a later Gothic facade thought to date from
Pla 200	DESIGNATION:	Listed Place of Worship grade II	building of the Sunday School in 1861. Both parts of the building are suffering from water ingress through the roof,
	CONDITION:	Poor	causing penetrating damp, and there has been partial collapse of the ceiling to the chapel. A grant has been
	PRIORITY CATEGORY:	D (D)	awarded by the Heritage Lottery Fund under their Grants
	OWNER TYPE:	Religious organisation	for Places of Worship scheme. The building has been the victim of heritage crime.
	LIST ENTRY NUMBER:	1084292	Contact: Peter Barlow 0161 242 1428

© Historic England

	SITE NAME:	Church of St Luke, York Street, Heywood	This 1862 church designed by Joseph Clark stands at the heart of Heywood where, with its tall spire, it forms the
	DESIGNATION:	Listed Place of Worship grade II*	town's main focal point. Built of sandstone and with a slate roof, it has a very tall nave with a clerestory and has a good
THE AS	CONDITION:	Poor	collection of Victorian stained glass. A first phase of work to repair the aisle roofs under the Historic England /
that the	PRIORITY CATEGORY:	C (C)	Heritage Lottery Fund Repair Grants for Places of Worship
	OWNER TYPE:	Religious organisation scheme has just been poor condition.	scheme has just been completed, but the nave roof is still in poor condition.
AND DESCRIPTION OF	LIST ENTRY NUMBER:	1346240	Contact: Peter Barlow 0161 242 1428

© Historic England

SITE NAME:	Castleton (South)		
DESIGNATION:	Conservation Area, LB grade II	NEW ENTRY?:	No
CONDITION:	Very bad	TREND:	No significant change
VULNERABILITY:	Medium	CONTACT:	Sue Oakley (LPA) 01706 924378
SITE NAME:	Rochdale Town Centre		
DESIGNATION:	Conservation Area, 21 LBs, part in RPG grade II	NEW ENTRY?:	No
CONDITION:	Very bad	TREND:	Improving
VULNERABILITY:	Medium	CONTACT:	Sue Oakley (LPA) 01706 924378

PRIORITY CATEGORIES

Immediate risk of further rapid deterioration or loss of fabric; no А

- Immediate risk of further rapid deterioration or loss of fabric; solution agreed but not yet В
- implemented. C Slow decay; no solution agreed.

 D Slow decay; solution agreed but F not yet implemented.
 E Under repair or in fair to good repair, but no user identified; or under threat of vacancy with no obvious new user (applicable only to buildings capable of beneficial use) use).

Repair scheme in progress and (where applicable) end use or user identified; or functionally redundant buildings with new use agreed but not yet implemented.

NOTE Last year's priority category is shown in brackets (otherwise, New Entry is noted).

- CA Conservation Area LB Listed Building LPA Local Planning Authon NP National Park RPG Registered Park and 0 SM Scheduled Monumen UA Unitary Authority WHS World Heritage Site
 - Conservation Area Listed Building Local Planning Authority National Park Registered Park and Garden Scheduled Monument

SALFORD



SITE NAME:	Former public baths, Collier Street, Salford	Former baths of 1855. Later used as a warehouse. Repairs undertaken several years ago but condition deteriorating.
DESIGNATION:	Listed Building grade II*	The support scaffold is being upgraded by the new owners as the building has recently been taken on by a private
CONDITION:	Poor	developer. An updated condition survey has been completed and Historic England is in discussions about a
OCCUPANCY:	Vacant/not in use	way forward with the owners and their representatives.
PRIORITY CATEGORY:	C (C)	
OWNER TYPE:	Commercial company	
LIST ENTRY NUMBER:	1386123	Contact: Tamsin Cooke 0161 242 1427

© Historic England Archive



S.	SITE NAME:	Higher Crumpsall Synagogue, Bury Old Road, Broughton Park	Dating from 1928 in a modern neoclassical style. The worship space, galleried on three sides within the main body is overseed avternally as two storages.
	DESIGNATION:	Listed Place of Worship grade II	body, is expressed externally as two storeys. Historically interesting original interior fittings. In 2006 grant assisted
	CONDITION:	Poor	works addressed dry rot and stabilisation issues, funded through the Historic England / Heritage Lottery Fund
	PRIORITY CATEGORY:	C (C)	Repair Grant for Places of Worship scheme. There is still
	OWNER TYPE:	Religious organisation	work to be done on the higher level stonework.
	LIST ENTRY NUMBER:	38584	Contact: Tim Wilkins 0161 242 1419

© Historic England

	SITE NAME:	Church of St Mary, Church Street, Eccles	A substantial church of great historical significance, with a four bay nave, aisles, south transept with porch and a west
	DESIGNATION:	Listed Place of Worship grade I	tower. Dating from the C15, but with C13 and C14 remnants, and a chancel reconstructed in the C16. Large scale rebuilding in 1862. The church appears to be sufferin from a localised sub floor collapse of a burial chamber in front of the communion rail and altar.
	CONDITION:	Poor	
	PRIORITY CATEGORY:	A (A)	
	OWNER TYPE:	Religious organisation	
	LIST ENTRY NUMBER:	1067498	Contact: Peter Barlow 0161 242 1428

© Historic England

	SITE NAME:	Church of St Mary Magdalene, Vaughan Street, Eccles	Church of 1913 of central crossing plan with chancel, no vestry and transept. Central crossing tower and nave wi aisles. The roof is in poor condition and the threat of rai entry remains.	nd nave with	
	DESIGNATION:	Listed Place of Worship grade II		1	
	CONDITION: Poor				
	PRIORITY CATEGORY:	C (C)			
	OWNER TYPE:	Religious organisation			
	LIST ENTRY NUMBER:	1390503	Contact: Peter Barlow 0161 242 1428		
	CONDITION: PRIORITY CATEGORY: OWNER TYPE:	Poor C (C) Religious organisation	entry remains.	JI Fain	

© Historic England

	SITE NAMI	E:	Church of the Ascension, Ascension Road, Salford	Church by Medland Taylor, built 1869. Failing roof coverings to chancel and transepts allowing water ingress.
2	DESIGNAT	FION:	Listed Place of Worship grade II	Timber decay active in floors. Roof and masonry repairs in progress.
	CONDITION: PRIORITY CATEGORY:	ON:	Poor	
		CATEGORY:	F (F)	
	OWNER T	TYPE:	Religious organisation	
And	LIST ENTR	Y NUMBER:	1386122	Contact: Tim Wilkins 0161 242 1419

© Historic England

PRIORITY CATEGORIES

- Immediate risk of further rapid deterioration or loss of fabric; no А
- Immediate risk of further rapid deterioration or loss of fabric; solution agreed but not yet В implemented.
- C Slow decay; no solution agreed.

 D Slow decay; solution agreed but F not yet implemented.
 E Under repair or in fair to good repair, but no user lacentified; or under threat of vacancy with no obvious new user (applicable only to buildings capable of beneficial use) use).

Repair scheme in progress and (where applicable) end use or user identified; or functionally redundant buildings with new use agreed but not yet implemented.

NOTE Last year's priority category is shown in brackets (otherwise, New Entry is noted).

- CA Conservation Area LB Listed Building LPA Local Planning Authon NP National Park RPG Registered Park and 0 SM Scheduled Monumen UA Unitary Authority WHS World Heritage Site

 - Conservation Area Listed Building Local Planning Authority National Park Registered Park and Garden Scheduled Monument

HERITAGE AT RISK 2016 / NORTH WEST / SALFORD

	SITE NAME:	Greek Church of the Annunciation, Bury New Road, Salford	Greek Orthodox church designed by Clegg and Knowles, dated 1860-61. Principal entrance at west end expressed with Corinthian portico. Failing felt to roof and gutters
	DESIGNATION:	Listed Place of Worship grade II	causing saturation of masonry at wall heads and decay of timber lintels. An offer of grant aid has been made by the
	CONDITION:	Poor	Heritage Lottery Fund under the Grants for Places of Worship scheme, and repair work to the main roofs is
	PRIORITY CATEGORY:	D (D)	progress in 2016.
	OWNER TYPE:	Religious organisation	
	LIST ENTRY NUMBER:	1386103	Contact: Tim Wilkins 0161 242 1419
© Historic England			

Ô ٦g



SITE NAME:	Church of St Clement, Hulton Street, Salford	A brick built large urban church by Paley & Austin, dated 1877. Gothic style, with large five-bay nave, north and
DESIGNATION:	Listed Place of Worship grade II	south side aisles and two-bay east chancel. Modern 1980s re-ordering internally. Three phases of repair work have
CONDITION:	Poor	been completed to repair and re-roof the entire church, with grants from Historic England / Heritage Lottery Fund
PRIORITY CATEGORY:	С (В)	Repair Grants for Places of Worship scheme. A further
OWNER TYPE:	Religious organisation	phase is needed to repair the external terracotta tracery.
LIST ENTRY NUMBER:	1386139	Contact: Peter Barlow 0161 242 1428
	DESIGNATION: CONDITION: PRIORITY CATEGORY: OWNER TYPE:	Street, Salford DESIGNATION: Listed Place of Worship grade II CONDITION: Poor PRIORITY CATEGORY: C (B) OWNER TYPE: Religious organisation

© Historic England

	SITE NAME:	Church of St Peter, Chorley Road, Swinton	Landmark 1869 GE Street church, completed as a single project. The roof is suffering failure of the gutter base and
	DESIGNATION:	Listed Place of Worship grade II*	inefficient water discharge, allowing water to enter along the arcade of the south aisle. The first of two phases of
	CONDITION:	Poor	work to renew the northern half of the roof has now been completed and a second phase to the southern roofs is
	PRIORITY CATEGORY:	C (C)	being considered.
	OWNER TYPE:	Religious organisation	
	LIST ENTRY NUMBER:	1067510	Contact: Peter Barlow 0161 242 1428

© Historic England

SITE NAME:	Church of St Paul, Walkden, Manchester Road, Swinton	Church of 1848 with nave, clerestory, aisles and chancel with south west tower, built in the Gothic Revival style.
DESIGNATION:	Listed Place of Worship grade II	Structural cracking is evident on the north side, with cracking at the base of some buttresses. The ground
CONDITION:	Poor	around the church is saturated, which may be contributing to the structural issues, and some further investigation is
PRIORITY CATEGORY:	A (A)	required.
OWNER TYPE:	Religious organisation	
LIST ENTRY NUMBER:	1309389	Contact: Peter Barlow 0161 242 1428
	DESIGNATION: CONDITION: PRIORITY CATEGORY: OWNER TYPE:	Manchester Road, SwintonDESIGNATION:Listed Place of Worship grade IICONDITION:PoorPRIORITY CATEGORY:A (A)OWNER TYPE:Religious organisation

© Historic England



SITE NAME:	Church of St Mark, Walkden Road, Swinton	Built in 1844-6, comprising a nave with clerestory, aisles and west tower, chancel, side chapel, vestry and organ
DESIGNATION:	Listed Place of Worship grade I, CA	chamber. The high level masonry is showing signs of deterioration, particularly the spire. Structural cracks are visible internally at the rear of the building. Water ingress is
CONDITION:	Poor	evident on the high level windows.
PRIORITY CATEGORY:	A (A)	
OWNER TYPE:	Religious organisation	
LIST ENTRY NUMBER:	1227895	Contact: Peter Barlow 0161 242 1428

© Historic England

- А
- Immediate risk of further rapid deterioration or loss of fabric; no solution agreed. Immediate risk of further rapid deterioration or loss of fabric; solution agreed but not yet implemented В implemented.
- C Slow decay; no solution agreed.

 D Slow decay; solution agreed but F not yet implemented.
 E Under repair or in fair to good repair, but no user identified; or under threat of vacancy with no obvious new user (applicable only to buildings capable of beneficial use) use).

Repair scheme in progress and (where applicable) end use or user identified; or functionally redundant buildings with new use agreed but not yet implemented.

NOTE Last year's priority category is shown in brackets (otherwise, New Entry is noted).

- CA Conservation Area LB Listed Building LPA Local Planning Authon NP National Park RPG Registered Park and 0 SM Scheduled Monumen UA Unitary Authority WHS World Heritage Site

 - Conservation Area Listed Building Local Planning Authority National Park Registered Park and Garden Scheduled Monument

HERITAGE AT RISK 2016 / NORTH WEST / SALFORD / STOCKPORT

	SITE NAME:	Church of St John the Baptist, Algernon Road, Walkden	Church of 1876 with transeptal vestry and organ chamber and crossing tower in the Gothic Revival style. Poor
	DESIGNATION:	Listed Place of Worship grade II	rainwater goods are creating excessive overflow with water streaming down the exterior walls. There are visible
	CONDITION:	Poor	signs of damp and fracturing at the base of several buttresses. The roof is mostly intact, although vegetation is
	PRIORITY CATEGORY:	A (A)	visible in some parts.
	OWNER TYPE:	Religious organisation	
	LIST ENTRY NUMBER:	1162779	Contact: Peter Barlow 0161 242 1428

© Historic England

SITE NAME:	Cliff, Higher Broughton		
DESIGNATION:	Conservation Area, 11 LBs	NEW ENTRY ?:	No
CONDITION:	Very bad	TREND:	Deteriorating
VULNERABILITY:	High	CONTACT:	Amelia Lucas (LPA) 0161 793 3287
SITE NAME:	Crescent		
DESIGNATION:	Conservation Area, 15 LBs	NEW ENTRY ?:	No
CONDITION:	Very bad	TREND:	No significant change
VULNERABILITY:	Medium	CONTACT:	Amelia Lucas (LPA) 0161 793 3287
SITE NAME:	Irlams o' th' Height		
DESIGNATION:	Conservation Area	NEW ENTRY ?:	No
CONDITION:	Poor	TREND:	No significant change
VULNERABILITY:	High	CONTACT:	Amelia Lucas (LPA) 0161 793 3287
SITE NAME:	St Augustine's, Pendlebury		
DESIGNATION:	Conservation Area, 3 LBs	NEW ENTRY ?:	No
CONDITION:	Poor	TREND:	Deteriorating
VULNERABILITY:	Medium	CONTACT:	Amelia Lucas (LPA) 0161 793 3287

STOCKPORT

	SITE NAME:	Moseley Old Hall, Cuthbert Road	Mid-C17 timber framed house, with many original features and fittings. Consists of three two storey bays with cross
	DESIGNATION:	Listed Building grade II*	passage to first and ground floors. Porch on garden elevation has 1666 carved lintel, though original south
	CONDITION:	Poor	garden now truncated with modern housing. Serious problems with timber frame components, in particular the
	OCCUPANCY:	Vacant/not in use	supports to the corner posts. Loss of integrity to the plir
	PRIORITY CATEGORY:	C (C)	beam and gradual collapse in process. Urgent works recently completed. However, property remains on the
	OWNER TYPE:	Private	market awaiting a new owner.
ngland	LIST ENTRY NUMBER:	1260364	Contact: Peter Barlow 0161 242 1428

© Historic Engl



	SITE NAME:	Houldsworth Mill Engine House, Houldsworth Street, Reddish, Stockport	1860s central engine to rear of massive double cotton mill. The mill has been converted to offices and housing. The engine house remains empty and water ingress remains a
	DESIGNATION:	Listed Building grade II*, CA	problem despite some repairs being undertaken. Unfortunately, no use has been identified for the building.
11111111	CONDITION:	Poor	Initial discussions are taking place about an end use with the Local Authority and owner's representative.
THE.	OCCUPANCY:	Vacant/not in use	
	PRIORITY CATEGORY:	C (C)	
	OWNER TYPE:	Commercial company	
	LIST ENTRY NUMBER:	1067171	Contact: Tamsin Cooke 0161 242 1427

PRIORITY CATEGORIES

© Historic England

- Immediate risk of further rapid deterioration or loss of fabric; no А
- Immediate risk of further rapid deterioration or loss of fabric; solution agreed but not yet В implemented.
- C Slow decay; no solution agreed.
- D Slow decay; solution agreed but F not yet implemented.
 E Under repair or in fair to good repair, but no user identified; or under threat of vacancy with no obvious new user (applicable only to buildings capable of beneficial use) use).
 - Repair scheme in progress and (where applicable) end use or user identified; or functionally redundant buildings with new use agreed but not yet implemented.
- NOTE Last year's priority category is shown in brackets (otherwise, New Entry is noted).

- Conservation Area Listed Building Local Planning Authority National Park Registered Park and Garden Scheduled Monument
- CA Conservation Area LB Listed Building LPA Local Planning Authon NP National Park RPG Registered Park and 0 SM Scheduled Monumen UA Unitary Authority WHS World Heritage Site

HERITAGE AT RISK 2016 / NORTH WEST / STOCKPORT



1812-14 villa in extensive grounds. Designed by Thomas SITE NAME: Woodbank Villa and Entrance Harrison in a Greek Revival style. The villa and annex are Portico, Woodbank Memorial Park predominantly vacant although guardians are on site. The building's condition is deteriorating. The Local Authority DESIGNATION: Listed Building grade II* has installed an internal scaffold to prevent deterioration of the cantilevered stone staircase. Historic England is CONDITION: Very bad discussing essential repairs with the Local Authority. OCCUPANCY: Part occupied/part in use PRIORITY CATEGORY: A (A) OWNER TYPE: Local authority LIST ENTRY NUMBER: 1162994 Contact: Peter Barlow 0161 242 1428



	SITE NAME:	Christ Church, Woodford, Wilmslow Road, Cheadle and Bramhall	Flemish bond brick church of 1841 with Jacobean-inspired Victorian interior with intricate woodcarvings and decoration. Well-maintained church, but there are
	DESIGNATION:	Listed Place of Worship grade II	structural distortions in the tower and central truss to th nave.
	CONDITION:	Poor	
	PRIORITY CATEGORY:	C (C)	
1	OWNER TYPE:	Religious organisation	
	LIST ENTRY NUMBER:	1241641	Contact: Peter Barlow 0161 242 1428

Wycliffe Congregational Chapel, Wellington Road North,

Listed Place of Worship grade II

Heaton Norris

Religious organisation

1259982

Very bad

Medium sized, Gothic style chapel, once surrounded by

roofs and valley gutters was completed in 2014, but the interior of the church is still in a very poor condition.

Designed by architect Edward Walters, and built in 1849 of small coursed stone with ashlar dressings. Renewal of the

terraced houses, north of Stockport town centre.

Masonry failure associated with movement to the

Contact: Peter Barlow 0161 242 1428

© Historic England

© Historic England



SITE NAME

DESIGNATION:

CONDITION:

OWNER TYPE:

LIST ENTRY NUMBER:

© Historic England



	PRIORITY CATEGORY:	A (F)	southern walls is ongoing and being monitored whilst a	
	OWNER TYPE:	Religious organisation	further phase of repairs is being prepared.	
	LIST ENTRY NUMBER:	1309408	Contact: Peter Barlow 0161 242 1428	
	SITE NAME:	Church of St Chad, Church Lane, Romiley	Church dated 1864 by Medland and Taylor. Rock-faced stone with ashlar dressings and a clay tile roof. The building	
	DESIGNATION:	Listed Place of Worship grade II, CA	comprises a nave, aisles, transepts, north west tower and polygonal apse. The church has a recently re-ordered interior with narthex meeting room and the roof coverings	
	CONDITION:	Poor	have been replaced. However, the broached spire has a failed iron ringbeam which has expanded and cracked the	
	PRIORITY CATEGORY:	C (C)	surrounding masonry. The church received a grant through	
		Delisione energiantica	the Listed Places of Worship Roof Repair Fund in 2016.	

© Historic England



Church of 1839-40, with chancel added in 1866 and vestry SITE NAME: Church of St Paul, Compstall Brow, Romiley in 1905. Built of tooled ashlar with a slate roof; the chancel is rock-faced snecked stone. Generally in a fair condition, Listed Place of Worship grade II, with some damp on the north elevation, possibly where the ground is higher than the floor level. Movement DESIGNATION: CA cracking around the window openings, and the stained CONDITION: Very bad glass in the majority of the openings has been heavily PRIORITY CATEGORY: A (A) distorted. Some have already been repaired whereas others are moving towards a point of collapse. There is OWNER TYPE: Religious organisation some ongoing settlement associated with the later chancel. LIST ENTRY NUMBER: 1242539 Contact: Peter Barlow 0161 242 1428

© Historic England

PRIORITY	CATEGORIES

- Immediate risk of further rapid deterioration or loss of fabric; no
- solution agreed. Immediate risk of further rapid deterioration or loss of fabric; solution agreed but not yet implemented.
- С Slow decay; no solution agreed.
- Slow decay; solution agreed but $\ \ F$ not yet implemented.

D

Е

Under repair or in fair to good repair, but no user identified; or under threat of vacancy with no obvious new user (applicable only to buildings capable of beneficial use)

Repair scheme in progress and (where applicable) end use or user identified; or functionally redundant buildings with new use agreed but not yet implemented.

NOTE Last year's priority category is shown in brackets (otherwise. New Entry is noted).

ABBREVIATIONS

WHS

- Conservation Area Listed Building
- LB I PA
- Local Planning Authority National Park NP
- RPG Registered Park and Garden Scheduled Monument
- SM ΪA
 - Unitary Authority World Heritage Site

HERITAGE AT RISK 2016 / NORTH WEST / STOCKPORT

	SITE NAME:	St Mary's in the Marketplace, Churchgate, Stockport	Large parish church. The east end chancel is medieval in origin, with much of the rest rebuilt in the C19 in
	DESIGNATION:	Listed Place of Worship grade I, CA	sandstone in a mostly Gothic style. There have been several phases of repair work, concentrating on urgent masonry repairs to the tower and chancel arch. The church
PER IN	CONDITION:	Poor	plays a significant role in the centre of the historic part of the town. Vestry repairs completed in 2016, supported by
	PRIORITY CATEGORY:	A (B)	the Heritage Lottery Fund under their Grants for Places of
	OWNER TYPE:	Religious organisation	Worship scheme. Further phases of work required to the side aisle pinnacles.
Listeria England	LIST ENTRY NUMBER:	1309701	Contact: Peter Barlow 0161 242 1428

© Historic England



	SITE NAME:	Church of St Paul, Heaton Moor Road, Stockport	Church of 1876-77 by Bird & Whittenbury. East end extended by Oakley in 1896 and tower built in 1900.
	DESIGNATION:	Listed Place of Worship grade II, CA	Hammer-dressed buff coloured sandstone with ashlar stone dressings and a slate roof. Tower repaired during 2014 but this uncovered poor roofing details which have
	CONDITION:	Poor	made this church vulnerable.
	PRIORITY CATEGORY:	C (C)	
	OWNER TYPE:	Religious organisation	
	LIST ENTRY NUMBER:	1067209	Contact: Peter Barlow 0161 242 1428

© Historic England



	SITE NAME:	Parish Church of St Peter, St Peters Square, Stockport	Dated 1768, built in Flemish bond brick with slate roof and bell turret dome. Additional phase built in 1888. The
	DESIGNATION:	Listed Place of Worship grade II, CA	church is suffering due to problems at high level. The bell tower is in need of repair, there is some cracking of eaves level stonework and vegetative growth is prevalent. There
	CONDITION:	Very bad	are problems inside with water ingress though the roof slating has had extensive temporary repairs. There is also
	PRIORITY CATEGORY:	A (A)	weathering of keystones at ground level.
	OWNER TYPE:	Religious organisation	
	LIST ENTRY NUMBER:	1067159	Contact: Peter Barlow 0161 242 1428

© Historic England



SITE NAME: Parish Church of St Thor Thomas's Place, Stockpor	rt has been the victim of heritage crime. Vegetation growth
DESIGNATION: Listed Place of Worship g	grade I, and pigeon infestation at eaves level, and falling masonry indicate problems with high level stonework. Inside damp patches indicate water ingress. The upper level windows
CONDITION: Poor	are currently replaced with corrugated plastic, not in keeping with such an important church. Embedded, rusting
PRIORITY CATEGORY: A (A)	iron cramps in the upper course of masonry along the side
OWNER TYPE: Religious organisation	elevations are resulting in localised destabilisation.
LIST ENTRY NUMBER: 1067160	Contact: Peter Barlow 0161 242 1428

© Historic England



	SITE NAME:	St Joseph's Church, Tatton Street, Stockport	Church of 1861-2 by Matthew Ellison Hadfield of Sheffield; built of hammer-dressed Yorkshire grit stone, Hollington
	DESIGNATION:	Listed Place of Worship grade II, CA	stone dressings and slate roofs. Particularly of concern is evidence of damp and water ingress at high level, and missing hood moulding to high level stonework.
	CONDITION:	Poor	
	PRIORITY CATEGORY:	C (C)	
	OWNER TYPE:	Religious organisation	
	LIST ENTRY NUMBER:	1067167	Contact: Peter Barlow 0161 242 1428

© Historic England

PRIORITY	CATEGORIES

- А
- Immediate risk of further rapid deterioration or loss of fabric; no solution agreed. Immediate risk of further rapid deterioration or loss of fabric; solution agreed but not yet implemented В implemented.
- C Slow decay; no solution agreed.

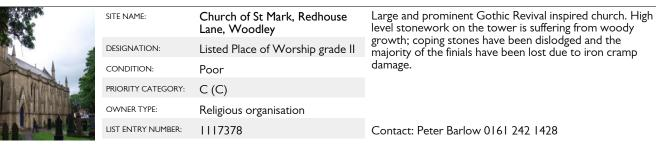
 D Slow decay; solution agreed but F not yet implemented.
 E Under repair or in fair to good repair, but no user identified; or under threat of vacancy with no obvious new user (applicable only to buildings capable of beneficial use) use).

Repair scheme in progress and (where applicable) end use or user identified; or functionally redundant buildings with new use agreed but not yet implemented.

NOTE Last year's priority category is shown in brackets (otherwise, New Entry is noted).

- CA Conservation Area LB Listed Building LPA Local Planning Authon NP National Park RPG Registered Park and 0 SM Scheduled Monumen UA Unitary Authority WHS World Heritage Site
 - Conservation Area Listed Building Local Planning Authority National Park Registered Park and Garden Scheduled Monument

HERITAGE AT RISK 2016 / NORTH WEST / STOCKPORT / TAMESIDE



© Historic England

SITE NAME:	Oldknow's Limekilns, Strines Road, Stockport		
DESIGNATION:	Scheduled Monument, part in CA	LIST ENTRY NUMBER:	1001955
CONDITION:	Generally unsatisfactory with major localised problems	TREND:	Declining
PRINCIPAL VULNERABILITY:	Deterioration - in need of management	NEW ENTRY?:	No
OWNER TYPE:	Local authority	CONTACT:	Charles Smith 0161 242 1436
SITE NAME:	Hillgate, Stockport Town Centre		
DESIGNATION:	Conservation Area, 6 LBs	NEW ENTRY ?:	No
CONDITION:	Very bad	TREND:	Deteriorating
VULNERABILITY:	Low	CONTACT:	Paul Hartley (LPA) 0161 474 4563

Hugh Mason House (Former

Listed Building grade II*, CA

Ashton under Lyne

Poor

1067992

Municipal Baths), Henry Square,

TAMESIDE



OCCUPANCY: Vacant/not in use PRIORITY CATEGORY: D (D) OWNER TYPE: Commercial company

LIST ENTRY NUMBER:

SITE NAME:

DESIGNATION:

CONDITION:

© Historic England



Once the domestic chapel of Dukinfield Hall and later a SITE NAME: Old Hall Chapel, Old Hall transept of the Congregational Chapel (neither of which is Street, Dukinfield extant). Applications for consolidation and presentation of DESIGNATION: Listed Building grade II* the chapel as a managed ruin were approved by the Local Authority but progress with the scheme stalled due to CONDITION: Very bad economic conditions. Historic England has funded a OCCUPANCY: Vacant/not in use recording exercise and is in discussions with a friends organisation about securing the future of the site. PRIORITY CATEGORY: B (B) OWNER TYPE: Commercial company LIST ENTRY NUMBER: 1356422 Contact: Peter Barlow 0161 242 1428

© Historic England



A REAL PROPERTY AND INC.	SITE NAME:	Hyde Hall, Town Lane, Denton	Late C16 farmhouse with later additions and part of good
	DESIGNATION:	Listed Building grade II*	farm group (outbuildings are grade II listed). The roof covering is failing with water ingress now threatening the
	CONDITION:	Very bad	interior. Discussions regarding urgent works to the Hall and outbuildings are taking place with Tameside Council
	OCCUPANCY:	Vacant/not in use	but no long-term solution has yet been identified. The
	PRIORITY CATEGORY:	A (A)	building is in urgent need of a temporary cover scaffold to protect it from the elements and to facilitate a proper
	OWNER TYPE:	Private	assessment of the structure's condition.
	LIST ENTRY NUMBER:	1318129	Contact: Tamsin Cooke 0161 242 1427

PRIORITY CATEGORIES

Immediate risk of further rapid deterioration or loss of fabric; no

- solution agreed. Immediate risk of further rapid В deterioration or loss of fabric; solution agreed but not yet implemented.
- C Slow decay; no solution agreed.
- Slow decay; solution agreed but F not yet implemented.

D

Е

Under repair or in fair to good repair, but no user identified; or under threat of vacancy with no obvious new user (applicable only to buildings capable of beneficial use)

Repair scheme in progress and (where applicable) end use or user identified; or functionally redundant buildings with new use agreed but not yet implemented.

NOTE Last year's priority category is shown in brackets (otherwise, New Entry is noted).

Former municipal swimming baths, built 1870-1 to the

the Heritage Lottery Fund, with the insertion of

is waiting for further promotion and some level of

Contact: Peter Barlow 0161 242 1428

sustained occupation.

designs of Paul and Robinson. The main municipal baths

area has been transformed into a business hub, funded by

contemporary pods and a communal reception. The East Turkish baths rooms are yet to be fitted out. The building

- Conservation Area Listed Building LB
- I PA
- Local Planning Authority National Park NP
- RPG Registered Park and Garden Scheduled Monument
- SM ΪA
- Unitary Authority World Heritage Site WHS

HERITAGE AT RISK 2016 / NORTH WEST / TAMESIDE

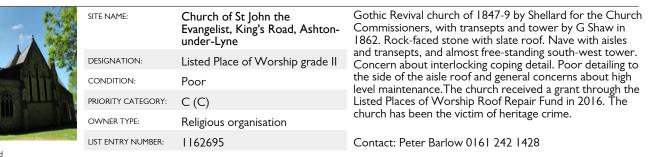
	SITE NAME:	Apethorn Farmhouse, Apethorn Lane, Hyde	C15 cruck-framed farmhouse and shippon. Recent discussions held with owner and local authority about long
	DESIGNATION:	Listed Building grade II*	term solution. Awaiting proposals.
	CONDITION:	Poor	
	OCCUPANCY:	Vacant/not in use	
	PRIORITY CATEGORY:	C (D)	
	OWNER TYPE:	Private	
e Metropolitan Borough	LIST ENTRY NUMBER:	1068079	Contact: Tamsin Cooke 0161 242 1427



	SITE NAME:	Holy Trinity Church, Dean Street, Ashton-under-Lyne	Built 1876-8 to designs of Henry and Medland Taylor. Red brick with blue brick banding and ashlar sandstone
DESIGNATION:	DESIGNATION:	Listed Place of Worship grade II	dressings. Coped gables, and patterned Welsh slate roof coverings. Buttressed belfry to west end, above lean-to
1	CONDITION:	Poor	baptistery and flanking porch. In dual use as church and community centre. Concern about water ingress at eaves
	PRIORITY CATEGORY:	C (C)	level.
	OWNER TYPE:	Religious organisation	
20200	LIST ENTRY NUMBER:	1084305	Contact: Peter Barlow 0161 242 1428

© Historic England

© Tameside I Council



© Historic England

Unitarian chapel of 1840, built to replace an earlier SITE NAME: Dukinfield Old Chapel, Chapel building, that has strong links with the nearby Old Hall Hill, Dukinfield Chapel of the 1640s. Cruciform plan with lofty nave, three-DESIGNATION: Listed Place of Worship grade II* sided gallery and east organ shrouding the elevated pulpit. Ceilings of quadripartite vaulting with plaster ribs and lath CONDITION: Very bad and plaster fields. Extensive glass by Morris, with various windows by Capronnier. The roof and associated PRIORITY CATEGORY: F (A) rainwater disposal pipework repeatedly fails and this has OWNER TYPE: Religious organisation resulted in outbreaks of dry rot. Repairs started in 2016, funded by the Heritage Lottery Fund's Grants for Places of LIST ENTRY NUMBER: 1068077 Worship scheme.

© Historic England



SITE NAME:	Church of St John the Baptist, High Street, Hyde	Church Commissioners' Church of 1849-50 by EH Shellard, with tower added in 1878. Built of snecked stone
DESIGNATION:	Listed Place of Worship grade II	with graduated slate roof. Nave, aisles, chancel and west tower. Four-bay aisles and two-bay chancel. The aisles are
CONDITION:	Poor	roofed separately and each bay has a weathered buttress, a stone plinth and a two-light window with bar tracery. Signs
PRIORITY CATEGORY:	A (A)	of water ingress with external and internal signs of damp.
OWNER TYPE:	Religious organisation	Unstable tower parapet and stair turret repairs are needed, together with various roof slate repairs.
LIST ENTRY NUMBER:	1068083	Contact: Peter Barlow 0161 242 1428

© Historic England

PRIORITY CATEGORIES

- Immediate risk of further rapid deterioration or loss of fabric; no А
- solution agreed. Immediate risk of further rapid В deterioration or loss of fabric; solution agreed but not yet implemented.
- С Slow decay; no solution agreed.
- Slow decay; solution agreed but F not yet implemented.

D

Е

Under repair or in fair to good repair, but no user identified; or under threat of vacancy with no obvious new user (applicable only to buildings capable of beneficial use)

Repair scheme in progress and (where applicable) end use or user identified; or functionally redundant buildings with new use agreed but not yet implemented.

NOTE Last year's priority category is shown in brackets (otherwise. New Entry is noted).

Contact: Peter Barlow 0161 242 1428

- Conservation Area Listed Building CA
- LB I PA
- Local Planning Authority National Park NP
- Registered Park and Garden Scheduled Monument RPG
- SM
- ÍΙΑ Unitary Authority World Heritage Site WHS

HERITAGE AT RISK 2016 / NORTH WEST / TAMESIDE / TRAFFORD

	SITE NAME:	Holy Trinity Church, Trinity Street, Stalybridge	Gothic style town centre church of 1851, designed by renowned Manchester architect, EH Shellard. Roof slating
	DESIGNATION:	Listed Place of Worship grade II, CA	and gutters have reached the end of their life expectancy and, despite repeated repairs, continue to suffer from extensive leaks. A grant from the Heritage Lottery Fund
	CONDITION:	Poor	extensive leaks. A grant from the Heritage Lottery Fund Grants for Places of Worship scheme has been awarded, with investigations and works commencing in the summer
	PRIORITY CATEGORY:	B (New entry)	of 2016
	OWNER TYPE:	Religious organisation	
	LIST ENTRY NUMBER:	1068022	Contact: Peter Barlow 0161 242 1428
gland			

© Historic Engla



一个	SITE NAME:	Church of St John the Baptist, Carrhill Road, Mossley	Built 1878 in Early Decorated style by architects Wild and Collins. Stained glass in east window and bells in tower
- 11	DESIGNATION:	Listed Place of Worship grade II	added in the early C20. Carved oak reredos forms a War Memorial. Rock-faced stone with ashlar dressings and slate
	CONDITION:	Poor	roof. The church has recently completed a second phase of work to the south nave roof under the Historic England /
	PRIORITY CATEGORY:	F (D)	Heritage Lottery Fund Repair Grants for Places of Worship
	OWNER TYPE:	Religious organisation	scheme, following earlier grant-aided works to stabilise the spire and tower. The north side roof and porch remain in a
	LIST ENTRY NUMBER:	1356439	poor condition. The building has been the victim of heritage crime.

Contact: Peter Barlow 0161 242 1428

© Historic England

SITE NAME:	Ashton Town Centre, Ashton-under-Lyne				
DESIGNATION:	Conservation Area, 17 LBs	NEW ENTRY?:	No		
CONDITION:	Very bad	TREND:	No significant change		
VULNERABILITY:	High	CONTACT:	Catherine Jones (LPA) 0161 342 3118		
SITE NAME:	Stalybridge Town Centre				
DESIGNATION:	Conservation Area, 13 LBs	NEW ENTRY?:	No		
DESIGNATION: CONDITION:	Conservation Area, 13 LBs Very bad	NEW ENTRY?: TREND:	No Deteriorating		
	,				

TRAFFORD

	SITE NAME:	Church of St Clement, Manor Avenue, Urmston	Substantial suburban Victorian Church by Medland Taylor, dated 1868, with various additions and modifications,
	DESIGNATION:	Listed Place of Worship grade II	including lengthening to the west by Whittenby in 1887 and the tower in 1899. Worship area roof and tower repairs
	CONDITION:	Poor	are being supported by the Heritage Lottery Fund's Grants for Places of Worship scheme. The church is at risk
	PRIORITY CATEGORY:	A (A)	because it needs a remaining third phase of repairs to
	OWNER TYPE:	Religious organisation	overhaul the eastern roofs.
	LIST ENTRY NUMBER:	1162878	Contact: Peter Barlow 0161 242 1428

© Historic England

SITE NAME:	Barton-upon-Irwell		
DESIGNATION:	Conservation Area	NEW ENTRY ?:	No
CONDITION:	Very bad	TREND:	Deteriorating significantly
VULNERABILITY:	Medium	CONTACT:	Rebecca Coley (LPA) 0161 912 3149
SITE NAME:	Empress, Old Trafford		
DESIGNATION:	Conservation Area	NEW ENTRY?:	No
DESIGNATION: CONDITION:	Conservation Area Very bad	NEW ENTRY?: TREND:	No Deteriorating

PRIORITY CATEGORIES

Immediate risk of further rapid deterioration or loss of fabric; no А

- Immediate risk of further rapid deterioration or loss of fabric; solution agreed but not yet В implemented.
- C Slow decay; no solution agreed.

 D Slow decay; solution agreed but F not yet implemented.
 E Under repair or in fair to good repair, but no user identified; or under threat of vacancy with no obvious new user (applicable only to buildings capable of beneficial use) use).

Repair scheme in progress and (where applicable) end use or user identified; or functionally redundant buildings with new use agreed but not yet implemented.

NOTE Last year's priority category is shown in brackets (otherwise, New Entry is noted).

- CA Conservation Area LB Listed Building LPA Local Planning Authon NP National Park RPG Registered Park and 0 SM Scheduled Monumen UA Unitary Authority WHS World Heritage Site Conservation Area Listed Building Local Planning Authority National Park Registered Park and Garden Scheduled Monument

HERITAGE AT RISK 2016 / NORTH WEST / TRAFFORD / WIGAN

SITE NAME:

SITE NAME:	George Street, Altrincham		
DESIGNATION:	Conservation Area, 35 LBs	NEW ENTRY ?:	No
CONDITION:	Poor	TREND:	Deteriorating
VULNERABILITY:	Low	CONTACT:	Rebecca Coley (LPA) 0161 912 3149

Headgear at Astley Green

Colliery, Higher Green Lane,

Pit head gear dating from 1912. The site operates as a

museum, but repairing and maintaining the gear requires

WIGAN

© Historic England



significant investment. Historic England has grant-aided a Astley Green, Tyldesley condition survey of the headgear, which will be used as the Scheduled Monument and Listed basis for specifying repairs. DESIGNATION Building grade II CONDITION: Poor OCCUPANCY: Occupied/in use PRIORITY CATEGORY: C (C) OWNER TYPE: Charity (heritage) LIST ENTRY NUMBER: 1017061 and 1068445 Contact: Tim Wilkins 0161 242 1419 SITE NAME: Haigh Hall, School Lane, Wigan



© Wigan Metropolitan Borough Council

-	SITE NAME:	Haigh Hall Park Gateway and Lodges, Wigan Lane, Wigan	Neo-classical gateway with attached lodges of 1840 forming the approach to Haigh Hall from the south west.
	DESIGNATION:	Listed Building grade II*, CA	Slates and flashings are missing, temporary roof covering provided. Lack of permanent repair and an end use
	CONDITION:	Very bad	continues to threaten buildings. Discussions are underway with the Local Authority about securing an end use.
IJ	OCCUPANCY:	Vacant/not in use	when the Local / Marioney about securing an end use.
	PRIORITY CATEGORY:	C (C)	
	OWNER TYPE:	Local authority	
	LIST ENTRY NUMBER:	1384570	Contact: Tim Wilkins 0161 242 1419

© English Heritage



C17 barn with stable of 1830s and gates of 1859. SITE NAME: Barn and stable to east of Emergency repairs have recently been carried out by Save Winstanley Hall and two Britain's Heritage with grant aid from Historic England. A attached gateways, Pemberton Road, Winstanley review of a 2010 options appraisal looking at reuse of both the Hall and the stable block is being commissioned. DESIGNATION: Listed Building grade II* CONDITION: Poor OCCUPANCY: Vacant/not in use PRIORITY CATEGORY: C (C) OWNER TYPE: Commercial company LIST ENTRY NUMBER: 1228164 Contact: Charles Smith 0161 242 1436

© Historic England Archive

PRIORITY CATEGORIES

- Immediate risk of further rapid deterioration or loss of fabric; no
- solution agreed. Immediate risk of further rapid deterioration or loss of fabric; solution agreed but not yet implemented.
- C Slow decay; no solution agreed.
- Slow decay; solution agreed but F not yet implemented.

D

Е

Under repair or in fair to good repair, but no user identified; or under threat of vacancy with no obvious new user (applicable only to buildings capable of beneficial use)

Repair scheme in progress and (where applicable) end use or user identified; or functionally redundant buildings with new use agreed but not yet implemented.

NOTE Last year's priority category is shown in brackets (otherwise, New Entry is noted).

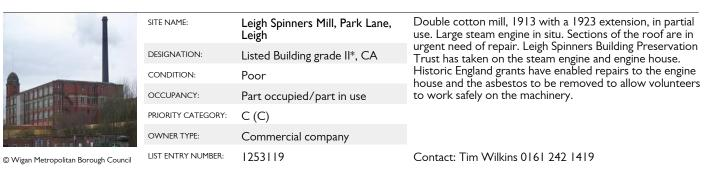
ABBREVIATIONS

WHS

- Conservation Area Listed Building
- LB I PA
- Local Planning Authority National Park
- NP RPG
- Registered Park and Garden Scheduled Monument SM
- ΪA
 - Unitary Authority World Heritage Site

HERITAGE AT RISK 2016 / NORTH WEST / WIGAN

	SITE NAME:	Winstanley Hall, Pemberton Road, Winstanley	House circa 1573 with extensions and alterations of 1818- 19 by Lewis Wyatt. Later extension of 1840s. Extensive dry
	DESIGNATION:	Listed Building grade II*	rot and roof leaks. Some stacks and internal floors have collapsed. A review of a 2010 options appraisal looking at
	CONDITION:	Very bad	reuse of both the Hall and the stable block is being commissioned.
	OCCUPANCY:	Vacant/not in use	
	PRIORITY CATEGORY:	A (A)	
	OWNER TYPE:	Commercial company	
© Wigan Metropolitan Borough Council	LIST ENTRY NUMBER:	1287365	Contact: Charles Smith 0161 242 1436



	SITE NAME:	Church of St Catherine, Lorne Street, Wigan	Church built to designs of Edmund Sharpe in 1840. Nave and aisles in single vessel, with galleries to three sides and
	DESIGNATION:	Listed Place of Worship grade II	short chancel. The west tower rises to an octagonal belfry and spire. Sandstone and slate. Recent major work grant
	CONDITION:	Poor	aided under the Historic England / Heritage Lottery Fund Repair Grants for Places of Worship scheme has stabilised
	PRIORITY CATEGORY:	C (C)	the tower and spire. A combination of subsidence and
	OWNER TYPE:	Religious organisation	corrosion of ironwork has damaged mullions, leaving the tower windows needing temporary support and the aisle
	LIST ENTRY NUMBER:	1384484	mullions cracked.
			Contact: Tim Wilkins 0161 242 1419

© Historic England

	SITE NAME:	Church of St Paul, St Pauls Avenue, Wigan	Church built to the designs of W Chasen Ralph and Son in 1915. Nave with side aisles, east chancel and west tower. Red sandstone with red tiled roof. The church has been the victim of heritage crime. The temporary repairs allow water ingress, resulting in progressive decay to wall head timbers.
	DESIGNATION:	Listed Place of Worship grade II	
	CONDITION:	Poor	
	PRIORITY CATEGORY:	C (C)	
	OWNER TYPE:	Religious organisation	
	LIST ENTRY NUMBER:	3845	Contact: Tim Wilkins 0161 242 1419

© Historic England

SITE NAME:	Leigh, Leigh Bridge		
DESIGNATION:	Conservation Area, 3 LBs	NEW ENTRY?:	No
CONDITION:	Poor	TREND:	No significant change
VULNERABILITY:	High	CONTACT:	lan Rowan (LPA) 01942 489251
SITE NAME:	Tyldesley Town Centre		
DESIGNATION:	Conservation Area, 7 LBs	NEW ENTRY ?:	No
CONDITION:	Very bad	TREND:	Deteriorating
VULNERABILITY:	Low	CONTACT:	lan Rowan (LPA) 01942 489251

PRIORITY CATEGORIES

Immediate risk of further rapid deterioration or loss of fabric; no А

- solution agreed. Immediate risk of further rapid deterioration or loss of fabric; в solution agreed but not yet implemented.
- C Slow decay; no solution agreed.

Slow decay; solution agreed but F not yet implemented.

D

Е

Under repair or in fair to good repair, but no user identified; or under threat of vacancy with no obvious new user (applicable only to buildings capable of beneficial use).

Repair scheme in progress and (where applicable) end use or user identified; or functionally redundant buildings with new use agreed but not yet implemented.

NOTE Last year's priority category is shown in brackets (otherwise, New Entry is noted).

ABBREVIATIONS

- CA
- LB LPA
- Conservation Area Listed Building Local Planning Authority National Park NP RPG
 - Registered Park and Garden Scheduled Monument
- SM

UA Unitary Authority WHS World Heritage Site

HALTON (UA)



SITE NAME: Daresbury Hall, Daresbury Mansion of 1759. A renewed application for an enabling development scheme for conversion to apartments with Lane, Daresbury housing development within the grounds has been Listed Building grade II* approved and is subject to a section 106 agreement. A fire in June destroyed much of the Hall, leaving large amounts CONDITION: Very bad of the masonry in an unstable situation. The building has OCCUPANCY: Vacant/not in use been secured and mothballed whilst emergency investigations take place. PRIORITY CATEGORY: A (B) OWNER TYPE: Private LIST ENTRY NUMBER: 1330337 Contact: David James 0161 242 1414

© Historic England



101	SITE NAME:	Church of the Holy Trinity, Trinity Street, Higher Runcorn	Large Gothic Revival style Commissioners' Church dating from 1838, with a chancel of 1867 by local architect, J Hartley. The parapet conceals a moderately pitched roof and there are some minor flower carvings as exterior decoration. The tower has pyramid pinnacles and a crenellated parapet. Internal balcony on cast iron columns. There is a need to undertake repairs to the roof and
	DESIGNATION:	Listed Place of Worship grade II	
	CONDITION:	Poor	
	PRIORITY CATEGORY:	C (D)	
	OWNER TYPE:	Religious organisation	investigatations to the cracking in the north east corner.
	LIST ENTRY NUMBER:	3044	Contact: Peter Barlow 0161 242 1428

© Historic England



Parish church dated 1851 by Sir GG Scott. Constructed in SITE NAME: Church of St Mary, Castle Road, local soft red sandstone with slate roof. Four-bay nave with Runcorn side aisles and lowered chancel. Porched entrances to the Listed Place of Worship grade II, north east vestry and south aisle. The sandstone is soft and DESIGNATION: has been heavily eroded, resulting in the loss of detail in places, especially the window hood moulds with their loss CA CONDITION: Poor of weather protection. The church has been a victim of PRIORITY CATEGORY: C (C) heritage crime. The abutment detail of the aisle roofs below the clerestory windows has failed and water ingress OWNER TYPE: Religious organisation is evident. LIST ENTRY NUMBER: 1330344 Contact: Peter Barlow 0161 242 1428

© Historic England

	SITE NAME:	Church of St Mary, Victoria Promenade, West Bank	Significant landmark church built alongside the lower Mersey river, adjacent to the Runcorn bridge. Designed by Austin and Paley and built in 1908. Two major phases of repair already completed to the tower and the roofs of the northern side of the nave and the chancel. Replacement of the tiled roofs and gutters on the south side is still required to ensure that the church is watertight and free from wet and dry rot. The church received a grant through the Lister	
	DESIGNATION:	Listed Place of Worship grade II*, CA		
	CONDITION:	Poor		
	PRIORITY CATEGORY:	B (F)		
	OWNER TYPE:	Religious organisation	Places of Worship Roof Repair Fund in 2015.	
	LIST ENTRY NUMBER:	1130420	Contact: Peter Barlow 0161 242 1428	

© Historic England

BURNLEY

LANCASHIRE

	SITE NAME:	Extwistle Hall and attached garden wall, Briercliffe	C16-17 gentry hall house with later C19 alterations. No progress has been made on either temporary or permanent repairs or refurbishment. The building is now in a seriously dilapidated condition and continues to
	DESIGNATION:	Listed Building grade II*	
	CONDITION:	Very bad	deteriorate at an accelerating rate. Historic England is working closely with the Local Authority to try to secure
	OCCUPANCY:	Vacant/not in use	this building.
	PRIORITY CATEGORY:	A (A)	
	OWNER TYPE:	Commercial company	
Historic England Archive	LIST ENTRY NUMBER:	1072655	Contact: Marie Smallwood 01612421430

PRIORITY CATEGORIES

©Ні

- Immediate risk of further rapid deterioration or loss of fabric; no А
- solution agreed. Immediate risk of further rapid В deterioration or loss of fabric; solution agreed but not yet implemented.
- С Slow decay; no solution agreed.
- Slow decay; solution agreed but $\ \ F$ not yet implemented. D Е Under repair or in fair to good repair, but no user identified; or under threat of vacancy with no obvious new user (applicable only to buildings capable of beneficial use)

Repair scheme in progress and (where applicable) end use or user identified; or functionally redundant buildings with new use agreed but not yet implemented.

NOTE Last year's priority category is shown in brackets (otherwise, New Entry is noted).

- Conservation Area Listed Building CA LB
- LPA
 - Local Planning Authority National Park NP
 - RPG
 - Registered Park and Garden Scheduled Monument SM
 - ÍΙΑ Unitary Authority World Heritage Site ŴĤS

HERITAGE AT RISK 2016 / NORTH WEST / BURNLEY

© The Holme October 2015	LIST ENTRY NUMBER:	1362053	Contact: Charles Smith 0161 242 1436
			building is regarded as at risk.
	OWNER TYPE:	Private	compliance and unauthorised works. Until resolved, the
A A A	PRIORITY CATEGORY:	F (B)	development is complete and the building re-occupied, work has not progressed as anticipated due to non-
	OCCUPANCY:	Vacant/not in use	apartments were granted in 2015 and, although the
	CONDITION:	Very bad	by a developer at auction in 2013. Conditional Planning Permission and Listed Building Consent for conversion to
	DESIGNATION:	Listed Building grade II*	Much original fabric was lost to fire in 2004 and subsequent architectural theft and vandalism. The building was acquired
	SITE NAME:	The Holme, Burnley Road, Cliviger	One of south Lancashire's few surviving country houses dating from the late CI6-early CI7, with later alterations.

Were a	~ A
~ 10	*

 $\ensuremath{\textcircled{}}$ Shuttleworth Hall wall and gate 2015

Arched gateway and garden wall attached to south front of SITE NAME: C17 gate and garden wall. Survey carried out in August 1991 but the structure has continued to deteriorate since then. Poor condition has been exacerbated by patch Shuttleworth Hall, Hapton repairs in cement mortar which is causing damage to the DESIGNATION: Listed Building grade II* historic stonework. Historic England is in discussion with the Local Authority about progressing the most urgent CONDITION: Poor repairs. OCCUPANCY: N/A PRIORITY CATEGORY: C (C) OWNER TYPE: Private LIST ENTRY NUMBER: Contact: Tamsin Cooke 0161 242 1427 1222599

	SITE NAME:	Shuttleworth Hall, Hapton	Early to mid C17 manor house, now two dwellings. The
DESIGNATION: Listed Building grade I inappropriate CONDITION: Poor inappropriate OCCUPANCY: Occupied/in use The Hall require PRIORITY CATEGORY: C (C) OWNER TYPE: Private	DESIGNATION:	Listed Building grade I	condition of the Hall is deteriorating due to lack of and inappropriate maintenance. The roof is in a bad state, and
	CONDITION:	Poor	cement render/pointing have damaged the stonework. The Hall requires a full condition survey and schedule of
	OCCUPANCY:	Occupied/in use	repair works. Historic England is working with the Loca
	Authority to encourage urgently needed repairs.		
	OWNER TYPE:	Private	
	LIST ENTRY NUMBER:	1274420	Contact: Tamsin Cooke 0161 242 1427

© Shuttleworth Hall 2015

SITE NAME:	Burnley Town Centre		
DESIGNATION:	Conservation Area	NEW ENTRY ?:	No
CONDITION:	Very bad	TREND:	Deteriorating
VULNERABILITY:	High	CONTACT:	Erika Eden-Porter (LPA) 01282 425011 ext 3307
SITE NAME:	Canalside, Burnley		
DESIGNATION:	Conservation Area	NEW ENTRY ?:	No
CONDITION:	Very bad	TREND:	Improving
VULNERABILITY:	High	CONTACT:	Erika Eden-Porter (LPA) 01282 425011 ext 3307
SITE NAME:	Padiham, Burnley		
DESIGNATION:	Conservation Area	NEW ENTRY ?:	No
CONDITION:	Very bad	TREND:	No significant change
VULNERABILITY:	High	CONTACT:	Erika Eden-Porter (LPA) 01282 425011 ext 3307

PRIORITY CATEGORIES

Immediate risk of further rapid deterioration or loss of fabric; no А

Е

- solution agreed. Immediate risk of further rapid deterioration or loss of fabric; в solution agreed but not yet implemented.
- C Slow decay; no solution agreed.
- D Slow decay; solution agreed but F not yet implemented.

Under repair or in fair to good repair, but no user identified; or under threat of vacancy with no obvious new user (applicable only to buildings capable of beneficial use).

Repair scheme in progress and (where applicable) end use or user identified; or functionally redundant buildings with new use agreed but not yet implemented.

NOTE Last year's priority category is shown in brackets (otherwise, New Entry is noted).

- CA
- LB LPA
- Conservation Area Listed Building Local Planning Authority National Park NP RPG
- Registered Park and Garden Scheduled Monument SM
- UA Unitary Authority WHS World Heritage Site

HERITAGE AT RISK 2016 / NORTH WEST / CHORLEY

CHORLEY



SITE NAME:	Bank Hall, Liverpool Road, Bretherton	Country house built 1608 and extensively added to in 1832-3. Derelict since 1985. Historic England funded
DESIGNATION:	Listed Building grade II*	emergency repairs to stabilise the stair tower in 2002. Permission has been granted for residential renovation of
CONDITION:	Very bad	the Hall with enabling development for further residential units. The scheme, supported by the Heritage Lottery
OCCUPANCY:	Vacant/not in use	Fund, is being undertaken by the Heritage Trust for the
PRIORITY CATEGORY:	B (B)	North West. Economic conditions resulted in a funding gap and a delay in starting. The condition of the Hall remains
OWNER TYPE:	Private	critical.
LIST ENTRY NUMBER:	1362113	Contact: Tamsin Cooke 0161 242 1427

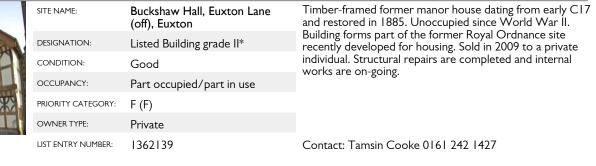
© Historic England Archive

© Chorley Borough Council



	SITE NAME:	Lower Burgh Hall, Coppull New Road, Chorley	Historic England funded a condition survey and structural	
Ver	DESIGNATION:	Listed Building grade II*	repairs were completed in 2009. Restoration works to the exterior are complete and works to the interior are	
	CONDITION:	Good	continuing but not yet complete.	
	OCCUPANCY:	Part occupied/part in use		
	PRIORITY CATEGORY:	F (F)		
1.	OWNER TYPE:	Private		
	LIST ENTRY NUMBER:	1072644	Contact: Tamsin Cooke 0161 242 1427	

© Donald Insall Associates



	SITE NAME:	Church of St George, St George's Street, Chorley	Church built to the designs of Thomas Rickman in 1825. The nave has galleried aisles, east chancel and west tower.
CONE PRIOR OWN	DESIGNATION:	Listed Place of Worship grade II*, CA	Constructed of ashlar sandstone with slate roof. Princip structure and envelope in fair condition, but foundation failure of internal sleeper walls on the north side is caus progressive deflection of the nave floor and gallery abov The church has been a victim of heritage crime.
	CONDITION:	Poor	
	PRIORITY CATEGORY:	C (C)	The church has been a vicum of heritage clinic.
	OWNER TYPE:	Religious organisation	
	LIST ENTRY NUMBER:	1072441	Contact: Tim Wilkins 0161 242 1419
nd			

© Historic England

SITE NAME:	Ingrave Farm moated site, moated site 100m west	of Ingrave Farm an	d connecting channel, Eccleston
DESIGNATION:	Scheduled Monument	LIST ENTRY NUMBER:	1012502
CONDITION:	Generally unsatisfactory with major localised problems	TREND:	Stable
PRINCIPAL VULNERABILITY:	Scrub/tree growth	NEW ENTRY?:	No
OWNER TYPE:	Private	CONTACT:	Tamsin Cooke 0161 242 1427

PRIORITY CATEGORIES

Immediate risk of further rapid deterioration or loss of fabric; no А

- solution agreed. Immediate risk of further rapid deterioration or loss of fabric; В solution agreed but not yet implemented.
- C Slow decay; no solution agreed.

Slow decay; solution agreed but F not yet implemented.

D

Е

Under repair or in fair to good repair, but no user identified; or under threat of vacancy with no obvious new user (applicable only to buildings capable of beneficial use).

Repair scheme in progress and (where applicable) end use or user identified; or functionally redundant buildings with new use agreed but not yet implemented.

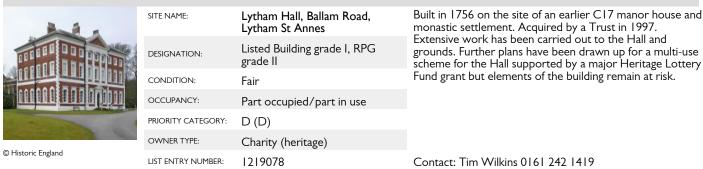
NOTE Last year's priority category is shown in brackets (otherwise, New Entry is noted).

- CA
- LB LPA
- Conservation Area Listed Building Local Planning Authority National Park NP RPG
- Registered Park and Garden Scheduled Monument SM
- UA Unitary Authority WHS World Heritage Site

HERITAGE AT RISK 2016 / NORTH WEST / CHORLEY / FYLDE / HYNDBURN

SITE NAME:	Bretters Farm moated site and two fishponds, Heath Charnock		
DESIGNATION:	Scheduled Monument	LIST ENTRY NUMBER:	1009350
CONDITION:	Generally satisfactory but with significant localised problems	TREND:	Declining
PRINCIPAL VULNERABILITY:	Deterioration - in need of management	NEW ENTRY?:	No
OWNER TYPE:	Private	CONTACT:	Tamsin Cooke 0161 242 1427

FYLDE



HYNDBURN

SITE NAME:	Sparth Manor, Sparth Road	Formerly Old Sparth House, early to mid-C17 in date,
DESIGNATION:	Listed Building grade II*	stone built with stone roof. Previously used as a bar/restaurant, the building was left vacant and sold to a
CONDITION:	Fair	private buyer. Planning permission and LBC were recently granted for conversion back to a single dwelling and repairs
OCCUPANCY:	Vacant/not in use	are now well under way.
PRIORITY CATEGORY:	F (A)	
OWNER TYPE:	Private	
LIST ENTRY NUMBER:	1205946	Contact: Tamsin Cooke 0161 242 1427
	DESIGNATION: CONDITION: OCCUPANCY: PRIORITY CATEGORY: OWNER TYPE:	DESIGNATION:Listed Building grade II*CONDITION:FairOCCUPANCY:Vacant/not in usePRIORITY CATEGORY:F (A)OWNER TYPE:Private

© Sparth Manor 2016

	SITE NAME:	Parkers Farmhouse, Cow Hill Lane, Rishton	Farmhouse dating to around 1600. End bay used for farm storage, but remainder of the house is vacant. In urgent
	DESIGNATION:	Listed Building grade II*	need of masonry, roof and rainwater goods repairs. Historic England is working closely with the Local Authority
	CONDITION:	Very bad	to save the building from serious harm but, despite recent discussions with the owner's agent, no progress has been made on urgent works or agreeing a longer term scheme for residential redevelopment.
	OCCUPANCY:	Vacant/not in use	
	PRIORITY CATEGORY:	A (A)	
	OWNER TYPE:	Private	
ric England	LIST ENTRY NUMBER:	1206115	Contact: Tamsin Cooke 0161 242 1427

© Historic



	SITE NAME:	Church of St Augustine of Hippo, Bolton Avenue, Accrington	Arts and Crafts Perpendicular style church built 1908-9. Some stonework and mortar is badly weathered. Internally the church has damp patches caused by leaking concealed
	DESIGNATION: CONDITION:	Listed Place of Worship grade II	gutter. There is also water ingress to the tower following repairs to the weather vane. Rainwater goods on all but
1		Poor	the north side of church are damaged or entirely missing.
1	PRIORITY CATEGORY:	C (C)	
	OWNER TYPE:	Religious organisation	
	LIST ENTRY NUMBER:	1072745	Contact: Tim Wilkins 0161 242 1419

© Historic England

PRIORITY CATEGORIES

- Immediate risk of further rapid deterioration or loss of fabric; no А
- solution agreed. Immediate risk of further rapid deterioration or loss of fabric; в solution agreed but not yet implemented.
- C Slow decay; no solution agreed.
- Slow decay; solution agreed but F not yet implemented.

D

Е

use).

Under repair or in fair to good repair, but no user identified; or under threat of vacancy with no obvious new user (applicable only to buildings capable of beneficial

Repair scheme in progress and (where applicable) end use or user identified; or functionally redundant buildings with new use agreed but not yet implemented.

NOTE Last year's priority category is shown in brackets (otherwise, New Entry is noted).

- CA
- LB LPA
- Conservation Area Listed Building Local Planning Authority National Park NP RPG
 - Registered Park and Garden Scheduled Monument
- SM
- UA Unitary Authority WHS World Heritage Site

HERITAGE AT RISK 2016 / NORTH WEST / HYNDBURN / LANCASTER

	SITE NAME:	Church of St James, St James Street, Accrington	Church of 1763 enlarged in C19 and altered in the early C20. West tower of 1804, with large two storey nave and
	DESIGNATION:	Listed Place of Worship grade II	chancel extended in 1820s with the vestry in the north e corner. North east corner of the chancel has serious problems with water ingress and the building has been assessed as at high risk until this is resolved.
	CONDITION:	Poor	
	PRIORITY CATEGORY:	C (C)	
	OWNER TYPE:	Religious organisation	
	LIST ENTRY NUMBER:	1072746	Contact: Tim Wilkins 0161 242 1419

© Historic England

i i

Δh	SITE NAME:	Church of St Bartholomew, Park Lane, Great Harwood	Church of medieval origin, extended in 1880-81. Walls are of graduated coursed rubble sandstone with stone slate
	DESIGNATION:	Listed Place of Worship grade II*	roof. Buttressed tower with castellated parapet, 5 bay nave and aisles both with stone mullion windows of 3 round-
	CONDITION:	Poor	headed lights. At risk due to the failure of the stone slate fixings, which are causing regular falls of the slates.
i m v	PRIORITY CATEGORY:	C (New entry)	invings, which are causing regular fails of the states.
THE REAL PROPERTY IN	OWNER TYPE:	Religious organisation	
	LIST ENTRY NUMBER:	1362006	Contact: Tim Wilkins 0161 242 1419
And in case of the local division of the loc			

© Historic England

SITE NAME:	Remains of Aspen Colliery, associated beehive coking ovens and canal basin			
DESIGNATION:	Scheduled Monument	LIST ENTRY NUMBER:	1016943	
CONDITION:	Generally unsatisfactory with major localised problems	TREND:	Declining	
PRINCIPAL VULNERABILITY:	Scrub/tree growth	NEW ENTRY?:	No	
OWNER TYPE:	Local authority	CONTACT:	Tamsin Cooke 0161 242 1427	
SITE NAME:	Accrington Town Centre			
DESIGNATION:	Conservation Area	NEW ENTRY?:	No	
CONDITION:	Very bad	TREND:	Improving	
VULNERABILITY:	Low	CONTACT:	David Morris (LPA) 01254 380160	
SITE NAME:	Church Canalside			
DESIGNATION:	Conservation Area	NEW ENTRY?:	No	
CONDITION:	Very bad	TREND:	No significant change	
VULNERABILITY:	Medium	CONTACT:	David Morris (LPA) 01254 380160	

LANCASTER

	SITE NAME:	Church of St John, North Road	Church built in 1755 with a tower by Thomas Harrison
	DESIGNATION:	Listed Building grade II*, CA	added in 1784. Nave with galleries to three sides and original box pews. Closed in 1983 and in the Care of the
	CONDITION:	Poor	Churches Conservation Trust, but used for occasional services. Structural movement at the east end has resulted
	OCCUPANCY:	Part occupied/part in use	in instability and cracking in the outer ashlar masonry ar
	PRIORITY CATEGORY:	C (C)	cracking of plaster. Water ingress problems are also occurring below the tower.
	OWNER TYPE:	Charity (heritage)	
	LIST ENTRY NUMBER:	1289679	Contact: Tim Wilkins 0161 242 1419

© Historic England

PRIORITY CATEGORIES

Immediate risk of further rapid deterioration or loss of fabric; no А

- Immediate risk of further rapid deterioration or loss of fabric; solution agreed but not yet В implemented.
- C Slow decay; no solution agreed.

 D Slow decay; solution agreed but F not yet implemented.
 E Under repair or in fair to good repair, but no user lidentified; or under threat of vacancy with no obvious new user (applicable only to buildings capable of beneficial use) use).

Repair scheme in progress and (where applicable) end use or user identified; or functionally redundant buildings with new use agreed but not yet implemented.

NOTE Last year's priority category is shown in brackets (otherwise, New Entry is noted).

- CA Conservation Area LB Listed Building LPA Local Planning Authon NP National Park RPG Registered Park and 0 SM Scheduled Monumen UA Unitary Authority WHS World Heritage Site Conservation Area Listed Building Local Planning Authority National Park Registered Park and Garden Scheduled Monument

HERITAGE AT RISK 2016 / NORTH			
	SITE NAME:	Queen Victoria Memorial, Dalton Square, Lancaster	1906 monument to Queen Victoria by Herbert Hampton, presented by Lord Ashton. Portland stone ashlar with
ð. 📥 🏄	DESIGNATION:	Listed Building grade II*, CA	bronze reliefs and statuary. Topped with a statue of Queen Victoria with side bas-relief panels portraying groups of
St News	CONDITION:	Poor	eminent Victorians. Problems include corroding bronze, graffiti, staining of the stonework and pointing. Historic
- JANESTE	OCCUPANCY:	N/A	England is in discussions with the Council about securing
	PRIORITY CATEGORY:	C (D)	the necessary repairs.
	OWNER TYPE:	Local authority	
© Lancaster City Council	LIST ENTRY NUMBER:	1290440	Contact: Tamsin Cooke 0161 242 1427
4	SITE NAME:	Former Chapel of St Mary in the grounds of Ellel Grange, Ellel	Former chapel built on the Ellel Grange estate in 1873 and designed by W and G Audsley. A striking building in the High Victorian style with ceiling paintings and good quality
	DESIGNATION:	Listed Building grade II*	internal fittings, some of which have been stolen. Building has been vacant for at least 17 years. In 2006-7, Planning
	CONDITION:	Poor	Permission and Listed Building Consent were granted for
	OCCUPANCY:	Vacant/not in use	repair and extension. Work has not commenced and permissions have now expired.
	PRIORITY CATEGORY:	A (A)	
	OWNER TYPE:	Charity (non-heritage)	
© Historic England	LIST ENTRY NUMBER:	1317926	Contact: Tim Wilkins 0161 242 1419
	SITE NAME:	Stables west of Over Hall, Ireby	Stables built 1690 belonging to Over Hall. Currently used
N N	DESIGNATION:	Listed Building grade II*	for storage. Large two storey stone block with stone slate roof in very poor condition. Structural roof members and
THE LAND	CONDITION:	Poor	stone slate coverings are deteriorating, permitting water ingress. The Local Authority and Historic England have
	OCCUPANCY:	Part occupied/part in use	been approached by the owner to discuss bringing the
	PRIORITY CATEGORY:	D (C)	building back into use as possible holiday lets and a scheme is currently being developed.
	OWNER TYPE:	Private	, , ,
© Lancaster City Council	LIST ENTRY NUMBER:	1071662	Contact: Tamsin Cooke 0161 242 1427
الم المطلق الم	SITE NAME:	The Winter Gardens, 207-214, Marine Road Central, Morecambe	Theatre built in 1896, had fallen into disuse and disrepair. Underwent major repair and refurbishment in 1998 with Historic England grant support to help weatherproof and
	DESIGNATION:	Listed Building grade II*, CA	stabilise the building. The Friends of the Winter Gardens purchased the building and continue in their efforts to
1 11 0000 0 0 0000 ···	CONDITION:	Fair	make the theatre suitable for public performances.
	OCCUPANCY:	Part occupied/part in use	
	PRIORITY CATEGORY:	C (C)	
	OWNER TYPE:	Charity (heritage)	
© Historic England Archive	LIST ENTRY NUMBER:	1025280	Contact: Tamsin Cooke 0161 242 1427
	SITE NAME:	Church of St Michael, Main Road, Bolton Le Sands, Bolton- le-Sands	Church with C15 west tower, nave of 1813, chancel of 1846 and north aisle of 1880. Sandstone and slate. The building has been the subject of heritage crime, and failure
	DESIGNATION:	Listed Place of Worship grade II*, CA	of the lining to the central valley gutter has allowed water ingress. This has encouraged decay in the roof timbers below the valley and damaged wall linings.
	CONDITION:	Poor	
	PRIORITY CATEGORY:	C (C)	
A Charles	OWNER TYPE:	Religious organisation	
© Historic England	LIST ENTRY NUMBER:	1071944	Contact: Tim Wilkins 0161 242 1419
0		10/1/11	

PRIORITY CATEGORIES

- Immediate risk of further rapid deterioration or loss of fabric; no А
- B Immediate risk of further rapid deterioration or loss of fabric; solution agreed.
 C Slow decay; no solution agreed.
- D Slow decay; solution agreed but F not yet implemented.
 E Under repair or in fair to good repair, but no user identified; or under threat of vacancy with no obvious new user (applicable only to buildings capable of beneficial use)

use).

Repair scheme in progress and (where applicable) end use or user identified; or functionally redundant buildings with new use agreed but not yet implemented.

NOTE Last year's priority category is shown in brackets (otherwise, New Entry is noted).

- CA Conservation Area LB Listed Building LPA Local Planning Authon NP National Park RPG Registered Park and 0 SM Scheduled Monumen UA Unitary Authority WHS World Heritage Site
- Conservation Area Listed Building Local Planning Authority National Park Registered Park and Garden Scheduled Monument

HERITAGE AT RISK 2016 / NORTH WEST / LANCASTER / PENDLE

SITE NAME:	Castle Stede mo	tte and bailey, Hornby, Hornby-wit	h-Farleton	
DESIGNATION:	Scheduled Monument		LIST ENTRY NUMBER:	1017689
CONDITION:	Generally unsatisfactory with major localised problems		TREND:	Declining
PRINCIPAL VULNERABILITY:	Natural erosion -	moderate	NEW ENTRY?:	No
OWNER TYPE:	Private		CONTACT:	Sarah Howard 0161 242 1402
SITE NAME:	Cockersand Pre	nonstratensian Abbey, Thurnham		
DESIGNATION:	Scheduled Monu	ment, LB grade l	LIST ENTRY NUMBER:	1018919
CONDITION:	Generally unsatisfactory with major localised problems		TREND:	Declining
PRINCIPAL VULNERABILITY:	Coastal erosion		NEW ENTRY?:	No
OWNER TYPE:	Private		CONTACT:	Sarah Howard 0161 242 1402
SITE NAME:	Warton Crag small multivallate hillfort, Warton			
DESIGNATION:	Scheduled Monument		LIST ENTRY NUMBER:	1007633
CONDITION:	Generally unsatisfactory with major localised problems		TREND:	Declining
PRINCIPAL VULNERABILITY:	Scrub/tree growth		NEW ENTRY?:	No
OWNER TYPE:	Charity (non-her	itage)	CONTACT:	Sarah Howard 0161 242 1402
	SITE NAME:	Capernwray Hall, Over Kellet / Borwick	Formal gardens of mid- to late C19, a rose garden of by Thomas Mawson and parkland of early C19.	
	DESIGNATION:	Registered Park and Garden grade II, 3 LBs	Historic England	l is owned by a religious organisation and has initiated discussions about producing n. Development south of the Hall has
A LINE	CONDITION:	Generally satisfactory but with significant localised problems	affected the histo is maturing and r	pric southern approach. New landscaping educing the impact of development and the rose garden and immediate environs of
	VULNERABILITY: Medium		the Hall are being restored. Parkland largely retains its	
Street of the Street of the	TREND:	Declining	 character, but parkland trees are declining in numl condition. 	
© Historic England	NEW ENTRY?:	No		
	OWNER TYPE:	Mixed, multiple owners		
	LIST ENTRY NUMBER:	1000945	Contact: Chris M	1ayes 0191 269 1226

SITE NAME:	Carnforth		
DESIGNATION:	Conservation Area	NEW ENTRY?:	Yes
CONDITION:	Poor	TREND:	Deteriorating
VULNERABILITY:	Low	CONTACT:	Richard Kirkby (LPA) 01254 582573

PENDLE



	SITE NAME:	Brierfield Methodist Church, Colne Road, Brierfield	Wesleyan Methodist Church built 1861. Imposing west front onto main street topped with prominent pediment.
7	DESIGNATION:	Listed Place of Worship grade II	Failing slating and cornice gutters allowing water penetration in several locations. An offer of grant aid has
	CONDITION:	Poor	been made by the Heritage Lottery Fund under the Grants for Places of Worship scheme.
	PRIORITY CATEGORY:	D (D)	
	OWNER TYPE:	Religious organisation	
	LIST ENTRY NUMBER:	1243086	Contact: Tim Wilkins 0161 242 1419

© Historic England

PRIORITY CATEGORIES

- A Immediate risk of further rapid deterioration or loss of fabric; no
- Immediate risk of further rapid deterioration or loss of fabric; solution agreed but not yet В implemented.
- C Slow decay; no solution agreed.

 D Slow decay; solution agreed but F not yet implemented.
 E Under repair or in fair to good repair, but no user identified; or under threat of vacancy with no obvious new user (applicable only to buildings capable of beneficial use) use).

Repair scheme in progress and (where applicable) end use or user identified; or functionally redundant buildings with new use agreed but not yet implemented.

NOTE Last year's priority category is shown in brackets (otherwise, New Entry is noted).

- CA Conservation Area LB Listed Building LPA Local Planning Authon NP National Park RPG Registered Park and 0 SM Scheduled Monumen UA Unitary Authority WHS World Heritage Site

 - Conservation Area Listed Building Local Planning Authority National Park Registered Park and Garden Scheduled Monument

HERITAGE AT RISK 2016 / NORTH WEST / PENDLE / PRESTON

SITE NAME:	Brierfield Mills, Brierfield, Brierfield		
DESIGNATION:	Conservation Area, 2 LBs	NEW ENTRY ?:	No
CONDITION:	Very bad	TREND:	Improving significantly
VULNERABILITY:	High	CONTACT:	Rosemary Lyons (LPA) 01282 661788

DECTON

PRESION			
	SITE NAME:	Wing of Former Barton Old Hall, circa 20 metres south of Old Hall Farmhouse, Jepps Lane, Barton	Detached two storey wing of former manor house, probably dating from C16, but now much altered. Timber frame construction with C18 and C20 brick infill. Vacant and deteriorating with widespread decay to timber frame.
	DESIGNATION:	Listed Building grade II*	
	CONDITION:	Poor	
	OCCUPANCY:	Vacant/not in use	
	PRIORITY CATEGORY:	C (C)	
© Historic England	OWNER TYPE:	Private	
	LIST ENTRY NUMBER:	1073560	Contact: Tim Wilkins 0161 242 1419



© Historic England

	SITE NAME:	Church of St George the Martyr, Georges Road, Preston	City centre church, originally dated 1725, enlarged in 1799, and encased in stone in 1843 with the addition of the
And a start	DESIGNATION:	Listed Place of Worship grade II*, CA	tower. Chancel added 1848 and interior re-modelled in 1884. Nave has side aisles and transepts with later apsidal chancel. Three-stage tower attached to the west end of the
	CONDITION:	Poor	south aisle. Six-bay nave with arcades to north and south. Significant issues associated with the 1843 stone
	PRIORITY CATEGORY:	C (C)	encasement of the earlier church, including multiple
	OWNER TYPE:	Religious organisation	fracturing of the stone caused by expanding iron cramps.
	LIST ENTRY NUMBER:	1217949	Contact: Peter Barlow 0161 242 1428

© Historic England

SITE NAME:	Fishergate Hill, Preston		
DESIGNATION:	Conservation Area, 22 LBs, part in RPG grade II*	NEW ENTRY?:	No
CONDITION:	Very bad	TREND:	Deteriorating
VULNERABILITY:	Low	CONTACT:	Diane Vaughton (LPA) 01772 906598

PRIORITY CATEGORIES

Immediate risk of further rapid deterioration or loss of fabric; no А

D

Е

- solution agreed. Immediate risk of further rapid deterioration or loss of fabric; в solution agreed but not yet implemented.
- C Slow decay; no solution agreed.

Slow decay; solution agreed but F not yet implemented.

Under repair or in fair to good repair, but no user identified; or under threat of vacancy with no obvious new user (applicable only to buildings capable of beneficial use).

Repair scheme in progress and (where applicable) end use or user identified; or functionally redundant buildings with new use agreed but not yet implemented.

NOTE Last year's priority category is shown in brackets (otherwise, New Entry is noted).

- Conservation Area Listed Building Local Planning Authority National Park CA
- LB LPA
- NP RPG
- Registered Park and Garden Scheduled Monument
- SM
- UA Unitary Authority WHS World Heritage Site

RIBBLE VALLEY

Whalley TION: Scheduled I Buildings - 2 CA ON: Very bad NCY: Vacant/not CATEGORY: A (A) TYPE: Religious of		The remains of this medieval Cistercian Monastery are jointly owned by the Church of England and the Roman Catholic Church. The west range survives as a standing building. Emergency repairs to the roof and consolidation work to some of the ruins have been undertaken, but the fabric remains in need of significant investment. No furthe use for the site has yet been identified. Contact: Charles Smith 0161 242 1436
IE: Whalley Al Whalley TION: Scheduled I Buildings - 2 CA ON: Very bad NCY: Vacant/not CATEGORY: A (A)	Monument and Listed 2 grade I, LB grade II, : in use	The remains of this medieval Cistercian Monastery are jointly owned by the Church of England and the Roman Catholic Church. The west range survives as a standing building. Emergency repairs to the roof and consolidation work to some of the ruins have been undertaken, but the fabric remains in need of significant investment. No furthe
IE: Whalley Al Whalley TION: Scheduled I Buildings - 2 CA ON: Very bad NCY: Vacant/not	Monument and Listed 2 grade I, LB grade II,	The remains of this medieval Cistercian Monastery are jointly owned by the Church of England and the Roman Catholic Church. The west range survives as a standing building. Emergency repairs to the roof and consolidation work to some of the ruins have been undertaken, but the fabric remains in need of significant investment. No furthe
E: Whalley Al Whalley Scheduled I Buildings - 2 CA ON: Very bad	Monument and Listed 2 grade I, LB grade II,	The remains of this medieval Cistercian Monastery are jointly owned by the Church of England and the Roman Catholic Church. The west range survives as a standing building. Emergency repairs to the roof and consolidation work to some of the ruins have been undertaken, but the fabric remains in need of significant investment. No furthe
IE: Whalley At Whalley Scheduled I TION: Buildings - 2 CA	Monument and Listed	The remains of this medieval Cistercian Monastery are jointly owned by the Church of England and the Roman Catholic Church. The west range survives as a standing building. Emergency repairs to the roof and consolidation work to some of the ruins have been undertaken, but the fabric remains in need of significant investment. No furthe
IE: Whalley Al Whalley Scheduled I TION: Buildings - 2	Monument and Listed	The remains of this medieval Cistercian Monastery are jointly owned by the Church of England and the Roman Catholic Church. The west range survives as a standing building. Emergency repairs to the roof and consolidation work to some of the ruins have been undertaken, but the
E: Whalley Al	obey (west range),	The remains of this medieval Cistercian Monastery are jointly owned by the Church of England and the Roman
RY NUMBER: 1021105		Contact: Tamsin Cooke 0161 242 1427
		Contact: Tamsin Cooke 0161 242 1427
TYPE: Commercia	al company	
CATEGORY: A (New en	try - re-assessed)	
NCY: N/A		with the owners about possible solutions.
ON: Very bad		in need of consolidation. Water ingress and vegtetation a also affecting the structure. Historic England is in discussion
TION: Scheduled I	Monument	high, and include bottle-shaped furnaces with brick arches The tunnels and arches are suffering from collapse and arc
of an assoc	iated tramway 180m	A rare example of a bank of late-C19 lime kilns with tramway access for railway wagons and direct loading facilities from kilns to wagons. Lime was transported from nearby Bellmanpark Quarry. The four kilns are up to 15m
	of an assoc north west Clitheroe TION: Scheduled I ON: Very bad NCY: N/A	of an associated tramway I 80m north west of Bellman Farm, Clitheroe TION: Scheduled Monument ON: Very bad NCY: N/A

Le y	SITE NAME:	Church of St Mary and All Saints, Church Lane, Whalley	Parish church with C13 origins, tower added and windows altered C15. Sandstone rubble with stone slate roofs.
	DESIGNATION:	Listed Place of Worship grade I, CA	Extensive cement mortar is causing delamination of historic stonework; decay will continue if the mortar is not removed. The joints between the coping stones appear to
	CONDITION:	Poor	be leaking badly, causing damp internally.
LETTRA	PRIORITY CATEGORY:	C (C)	
	OWNER TYPE:	Religious organisation	
	LIST ENTRY NUMBER:	1164684	Contact: Tim Wilkins 0161 242 1419
C Historic England			

© Historic England

SITE NAME:	The Old Lower Hodder Bridge, Great Mitton / Aig	nton, Bailey and Cl	naigley
DESIGNATION:	Scheduled Monument, 2 LBs	LIST ENTRY NUMBER:	1003563
CONDITION:	Extensive significant problems	TREND:	Declining
PRINCIPAL VULNERABILITY:	Natural erosion - extensive	NEW ENTRY?:	No
OWNER TYPE:	Local authority	CONTACT:	Tamsin Cooke 0161 242 1427
SITE NAME:	Ashnott lead mine and lime kiln, 90 metres south o	f Ashnott Farm, N	ewton
SITE NAME: DESIGNATION:	Ashnott lead mine and lime kiln, 90 metres south o Scheduled Monument	f Ashnott Farm, N list entry number:	ewton 1016550
	,	,	
DESIGNATION:	Scheduled Monument Generally satisfactory but with significant localised	LIST ENTRY NUMBER:	1016550

PRIORITY CATEGORIES

A Immediate risk of further rapid deterioration or loss of fabric; no

- Immediate risk of further rapid deterioration or loss of fabric; solution agreed but not yet В
- implemented. C Slow decay; no solution agreed.

 D Slow decay; solution agreed but F not yet implemented.
 E Under repair or in fair to good repair, but no user identified; or under threat of vacancy with no obvious new user (applicable only to buildings capable of beneficial use) use).

Repair scheme in progress and (where applicable) end use or user identified; or functionally redundant buildings with new use agreed but not yet implemented.

NOTE Last year's priority category is shown in brackets (otherwise, New Entry is noted).

- CA Conservation Area LB Listed Building LPA Local Planning Authon NP National Park RPG Registered Park and 0 SM Scheduled Monumen UA Unitary Authority WHS World Heritage Site Conservation Area Listed Building Local Planning Authority National Park Registered Park and Garden Scheduled Monument

HERITAGE AT RISK 2016 / NORTH WEST / RIBBLE VALLEY / ROSSENDALE

SITE NAME:	Ribchester Roman fort (Bremetennacum), Ribcheste	er	
DESIGNATION:	Scheduled Monument, part in CA	LIST ENTRY NUMBER:	1005110
CONDITION:	Generally satisfactory but with significant localised problems	TREND:	Unknown
PRINCIPAL VULNERABILITY:	Digging	NEW ENTRY?:	No
OWNER TYPE:	Private	CONTACT:	Sarah Howard 0161 242 1402
SITE NAME:	Peter of Chester's Chapel, Whalley Cistercian abbe	y, Whalley	
SITE NAME: DESIGNATION:	Peter of Chester's Chapel, Whalley Cistercian abbe Scheduled Monument and Listed Buildings - 2 grade I, LB grade II, CA	y, Whalley	1008636 and 1164643; 1362365
	Scheduled Monument and Listed Buildings - 2 grade	. ,	1008636 and 1164643; 1362365 Declining
DESIGNATION:	Scheduled Monument and Listed Buildings - 2 grade I, LB grade II, CA Generally unsatisfactory with major localised	LIST ENTRY NUMBER:	,

RIBBLE VALLEY / SOUTH RIBBLE / BLACKBURN WITH DARWEN (UA)

SITE NAME:

DESIGNATION:

CONDITION:

VULNERABILITY:

NEW ENTRY ?:

OWNER TYPE:

LIST ENTRY NUMBER:

TREND:

1001341



Woodfold Park, Pleasington / Samlesbury / Mellor	Park laid out in the 1790s providing the setting for a country house. The house is now subdivided into multiple
Registered Park and Garden grade II, 7 LBs	ownership and various estate buildings have been converted into private dwellings. This progressive redevelopment has impacted significantly upon the historic
Generally satisfactory but with significant localised problems	character of the designed landscape in the immediate vicinity of the principal buildings. Management of the wider parkland for agriculture, principally dairy farming, is further
High	diminishing the character of the landscape. The park is
Declining	within both Blackburn with Darwen and South Ribble Local Authorities.
No	
Private, multiple owners	

© Historic England

Contact: Chris Mayes 0191 269 1226

ROSSENDALE

M	SITE NAME:	Church of St John the Evangelist, Burnley Road, Crawshawbooth, Rawtenstall	Built in 1890-92 by important regional architects Austin and Paley. Large sandstone church building, a significant feature of the local area. Lofty interior with fine original fittings.
	DESIGNATION:	Listed Building grade II*	Has suffered from water ingress, severe dry rot and issues with maintenance. Closed for worship in 2012 and
	CONDITION:	Very bad	condition continues to deteriorate. A potential purchaser is in discussions with the Local Authority about a new
The second second	OCCUPANCY:	Vacant/not in use	scheme for the building.
	PRIORITY CATEGORY:	A (A)	
	OWNER TYPE:	Religious organisation	
	LIST ENTRY NUMBER:	1163934	Contact: Tim Wilkins 0161 242 1419

© Historic England

© Historic England



10	SITE NAME:	Grane Mill early C20 weaving mill power unit, Lane Side Road, Haslingden	Engine house, boiler house and chimney forming part of mill complex opened in 1907 and operated until 1979. The site is now affiliated to the Heritage Trust for the North
-	DESIGNATION:	Scheduled Monument	West. Urgent repairs to the chimney have been completed. There are issues with asbestos contamination
	CONDITION:	Poor	and the roof structure.
-	OCCUPANCY:	Part occupied/part in use	
	PRIORITY CATEGORY:	A (A)	
SACE C	OWNER TYPE:	Private	
	LIST ENTRY NUMBER:	1020996	Contact: Tim Wilkins 0161 242 1419

PRIORITY CATEGORIES

- Immediate risk of further rapid deterioration or loss of fabric; no А
- solution agreed. Immediate risk of further rapid deterioration or loss of fabric; В solution agreed but not yet implemented.
- C Slow decay; no solution agreed.
- Slow decay; solution agreed but F not yet implemented. Under repair or in fair to good repair, but no user identified; or under threat of vacancy with no obvious new user (applicable only to buildings capable of beneficial

D

Е

use).

Repair scheme in progress and (where applicable) end use or user identified; or functionally redundant buildings with new use agreed but not yet implemented.

NOTE Last year's priority category is shown in brackets (otherwise, New Entry is noted).

- CA
- LB LPA
- Conservation Area Listed Building Local Planning Authority National Park
- NP RPG
- Registered Park and Garden Scheduled Monument SM
- UA Unitary Authority WHS World Heritage Site

HERITAGE AT RISK 2016 / NORTH WEST / ROSSENDALE / WEST LANCASHIRE

15-10	SITE NAME:	Church of St James, Church Street, Haslingden	Church of 1780, enlarged and tower added in 1872, and later altered in C19. Watershot coursed sandstone with	
	DESIGNATION:	Listed Place of Worship grade II	rusticated quoins and slate roof. At risk because the tower is saturated. Water is also penetrating the south wall of the	
	CONDITION:	Poor	nave. The interior contains many original and historica interesting fixtures and fittings.	
1 1 1 1	PRIORITY CATEGORY:	C (C)		
111	OWNER TYPE:	Religious organisation		
	LIST ENTRY NUMBER:	1361943	Contact: Tim Wilkins 0161 242 1419	

© Historic England

4	SITE NAME:	Church of St Thomas, Helmshore Road, Haslingden	Commissioners' Church of 1850-57 by EH Shellard. Rock- faced sandstone, two span slate roof, Decorated style with
	DESIGNATION:	Listed Place of Worship grade II	reticulated tracery. Concerns over the tower, which is saturated. The wooden flooring is rotten and the interior
A	CONDITION:	Poor	plaster is wet in places. An application for grant funding has been made to the Heritage Lottery Fund's Grants for
-	PRIORITY CATEGORY:	C (C)	Places of Worship scheme.
	OWNER TYPE:	Religious organisation	
	LIST ENTRY NUMBER:	1072810	Contact: Tim Wilkins 0161 242 1419
F	OWNER TYPE:	Religious organisation	Places of Worship scheme.

© Historic England

	SITE NAME:	Church of St Bartholomew, Whitworth Rake, Whitworth	Church of 1847-50 by J Clarke. Seriously damaged by fire in 1984 and rebuilt in much reduced form by the Buttress
H	DESIGNATION:	Listed Place of Worship grade II, CA	Fuller Geoffrey Alsop Partnership in 1988. The only parts of the building to remain substantially intact were the embattled west front and tower, the aisle walls and
	CONDITION:	Poor	arcades. The walls are of sandstone rubble and the roof slate. At risk due to unsafe masonry at the top of the
	PRIORITY CATEGORY:	B (B)	tower.
	OWNER TYPE:	Religious organisation	
and	LIST ENTRY NUMBER:	1164533	Contact: Tim Wilkins 0161 242 1419

© Historic England

SITE NAME:	Bacup Town Centre, Rossendale		
DESIGNATION:	Conservation Area, 17 LBs	NEW ENTRY ?:	No
CONDITION:	Very bad	TREND:	Improving
VULNERABILITY:	Low	CONTACT:	Bethan Frost (LPA) 01706 238642
SITE NAME:	Rawtenstall Town Centre, Rossendale		
SITE NAME: DESIGNATION:	Rawtenstall Town Centre, Rossendale Conservation Area, 19 LBs	NEW ENTRY?:	No
		NEW ENTRY?: TREND:	No Deteriorating
DESIGNATION:	Conservation Area, 19 LBs		

WEST LANCASHIRE

	SITE NAME:	Water Tower, Tower Hill, Ormskirk	Water tower built between 1853-4. The site has recently been sold and the new owner is discussing a possible
	DESIGNATION:	Listed Building grade II*	scheme for conversion to residential use with the Local Authority and Historic England.
	CONDITION:	Poor	
	OCCUPANCY:	Vacant/not in use	
	PRIORITY CATEGORY:	D (C)	
	OWNER TYPE:	Private	
England Archive	LIST ENTRY NUMBER:	1197069	Contact: Tim Wilkins 0161 242 1419

© Historic England Archive

PRIORITY CATEGORIES

- Immediate risk of further rapid deterioration or loss of fabric; no А
- solution agreed. Immediate risk of further rapid deterioration or loss of fabric; solution agreed but not yet В implemented.
- C Slow decay; no solution agreed.
- D Slow decay; solution agreed but F not yet implemented.
 E Under repair or in fair to good repair, but no user identified; or under threat of vacancy with no obvious new user (applicable only to buildings capable of beneficial use)

use).

Repair scheme in progress and (where applicable) end use or user identified; or functionally redundant buildings with new use agreed but not yet implemented.

NOTE Last year's priority category is shown in brackets (otherwise, New Entry is noted).

ABBREVIATIONS

- CA LB LPA NP RPG SM
- Conservation Area Listed Building Local Planning Authority National Park Registered Park and Garden Scheduled Monument

UA Unitary Authority WHS World Heritage Site

HERITAGE AT RISK 2016 / NORTH WEST / WEST LANCASHIRE

Contraction of the	SITE NAME:	Scarisbrick Hall, Southport Road, Scarisbrick, Ormskirk	Country house by AWN and EW Pugin, dated 1836-45, of high architectural importance. Supported by an Historic
	DESIGNATION:	Listed Building grade I, RPG grade II, CA	England grant, the owners have undertaken urgent work to the roof of the main hall and further extensive repairs are ongoing. Work is well advanced to repair the north range
inter it and	CONDITION:	Poor	and bring it back into use. The condition of the tower remains of particular concern. Historic England is also in
	OCCUPANCY:	Occupied/in use	negotiation with the owners and the Local Authority
M Billing of The Contract	PRIORITY CATEGORY:	B (F)	regarding proposed enabling development on the site.
© Historic England	OWNER TYPE:	Commercial company	
	LIST ENTRY NUMBER:	1038565	Contact: Tim Wilkins 0161 242 1419



. I Durthite a
ed Building tial use, but
:



© Historic England

© Historic England

DESIGNA CONDITI OCCUPA PRIORITY	SITE NAME:	Ruins of Halsall Rectory 230 metres north north east of St Cuthberts Church, Halsall Road, Halsall	Ruins of rectory, C14. Suffering from structural movement poor pointing and vegetation growth. Some progress has been made through a grant aided Management Agreemen which saw the removal of trees which were damaging
	DESIGNATION:	Scheduled Monument, LB grade II, CA	archaeological remains. Further work is needed to address the structural issues. A management strategy (particularly in relation to vegetation) could bring the site into good
	CONDITION:	Poor	condition and provide a long term solution to the threats.
	OCCUPANCY:	N/A	
	PRIORITY CATEGORY:	A (A)	
	OWNER TYPE:	Religious organisation	
	LIST ENTRY NUMBER:	1007601	Contact: Tamsin Cooke 0161 242 1427

© Historic England

Remains of priory, C14. The boundary wall between the Conservative Club car park and the Priory House is SITE NAME: Remains of Up Holland Benedictine Priory, Church Street, Up Holland suffering from crumbling stone, defective pointing and extensive vegetation growth on the Priory House side. Scheduled Monument and Listed DESIGNATION: Building grade II, 2 LBs, CA CONDITION: Poor OCCUPANCY: N/A PRIORITY CATEGORY: C (C) OWNER TYPE: Private LIST ENTRY NUMBER: 1013649 and 1219780 Contact: Tamsin Cooke 0161 242 1427



	SITE NAME:	Old Grammar School, School Lane, Up Holland	School built early C17 and extended in the early C18. In use as workshops by the early C19 and into C20. The
	DESIGNATION:	Listed Building grade II*, CA	Local Authority is in discussion with the owner regarding a new use but options are limited due to a lack of curtilage
	CONDITION:	Poor	and poor access. No significant progress has been made to date.
	OCCUPANCY:	Part occupied/part in use	
	PRIORITY CATEGORY:	C (C)	
	OWNER TYPE:	Private	
© Historic England Archive	LIST ENTRY NUMBER:	1220218	Contact: Tamsin Cooke 0161 242 1427

PRIORITY CATEGORIES

- Immediate risk of further rapid deterioration or loss of fabric; no А
- solution agreed. Immediate risk of further rapid deterioration or loss of fabric; В solution agreed but not yet implemented.
- C Slow decay; no solution agreed.
- Slow decay; solution agreed but F not yet implemented. D Under repair or in fair to good repair, but no user identified; or under threat of vacancy with no Е obvious new user (applicable only to buildings capable of beneficial

use).

Repair scheme in progress and (where applicable) end use or user identified; or functionally redundant buildings with new use agreed but not yet implemented.

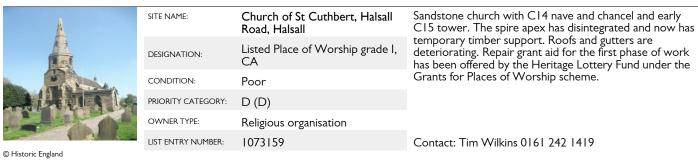
NOTE Last year's priority category is shown in brackets (otherwise, New Entry is noted).

ABBREVIATIONS

- CA LB
- LPA
- Conservation Area Listed Building Local Planning Authority National Park NP RPG
- Registered Park and Garden Scheduled Monument
- SM

UA WHS Unitary Authority World Heritage Site

HERITAGE AT RISK 2016 / NORTH WEST / WEST LANCASHIRE



SITE NAME:	Halsall medieval	rectory, Halsall			
DESIGNATION:	Scheduled Monu	ment, LB grade II, CA	LIST ENTRY NUMBER:	1007601	
CONDITION:	Extensive significa	ant problems	TREND:	Declining	
PRINCIPAL VULNERABILITY:	Scrub/tree grow	th	NEW ENTRY?:	No	
OWNER TYPE:	Private		CONTACT:	Tamsin Cooke 0161 242 1427	
SITE NAME:	Rufford moated site, Rufford				
DESIGNATION:	Scheduled Monu	ment, part in CA	LIST ENTRY NUMBER:	1012316	
CONDITION:	Generally unsatis problems	factory with major localised	TREND:	Declining	
PRINCIPAL VULNERABILITY:	Scrub/tree grow	th	NEW ENTRY?:	No	
OWNER TYPE:	Private		CONTACT:	Tamsin Cooke 0161 242 1427	
SITE NAME:	Moated site of So	carisbrick Hall, Scarisbrick			
DESIGNATION:	Scheduled Monu	ment, RPG grade II, CA	LIST ENTRY NUMBER:	1011997	
CONDITION:	Generally satisfac problems	ctory but with significant localised	TREND:	Declining	
PRINCIPAL VULNERABILITY:	Scrub/tree growth		NEW ENTRY ?:	No	
OWNER TYPE:	Private		CONTACT:	Tamsin Cooke 0161 242 1427	
SITE NAME:	Up Holland Benedictine priory, Church Street, Up H		Holland		
DESIGNATION:	Scheduled Monument and Listed Building grade II, 2 LBs, CA		LIST ENTRY NUMBER:	1013649 and 1219780	
CONDITION:	Generally unsatisfactory with major localised problems		TREND:	Declining	
PRINCIPAL VULNERABILITY:	Scrub/tree grow	th	NEW ENTRY?:	No	
OWNER TYPE:	Private, multiple	owners	CONTACT:	Tamsin Cooke 0161 242 1427	
	SITE NAME:	Scarisbrick Hall, Scarisbrick		oossibly altered following Humphry	
10. X35.	DESIGNATION:	Registered Park and Garden grade II, 7 LBs, 3 SMs, CA	surrounding Scar	ok proposals of 1803. Associated with isbrick Hall, a country house (now in us ol) extensively remodelled by AWN an	
	CONDITION:	Generally satisfactory but with significant localised problems	EW Pugin in C19 notably the cond	 The park is in multiple occupancy and lition of perimeter tree belts is poor. 	
	VULNERABILITY:	Medium	Hall will inevitabl	g development to secure the future of t y impact on the park. Historic England	
438 /	TREND:	Crahla currently in discu		ussions with the school regarding a n for the historic landscape to preserve	
	NEW ENTRY?:	No	and enhance the most important features.		
© Historic England	OWNER TYPE:	Mixed, multiple owners			
		1000051			

PRIORITY CATEGORIES

- Immediate risk of further rapid deterioration or loss of fabric; no А
- solution agreed. Immediate risk of further rapid deterioration or loss of fabric; В solution agreed but not yet implemented.
- C Slow decay; no solution agreed.
- Slow decay; solution agreed but F not yet implemented.

LIST ENTRY NUMBER:

D

Е

Under repair or in fair to good repair, but no user identified; or under threat of vacancy with no obvious new user (applicable only to buildings capable of beneficial use).

1000951

Repair scheme in progress and (where applicable) end use or user identified; or functionally redundant buildings with new use agreed but not yet implemented.

NOTE Last year's priority category is shown in brackets (otherwise, New Entry is noted).

Contact: Chris Mayes 0191 269 1226

- CA
- LB LPA
- Conservation Area Listed Building Local Planning Authority National Park NP RPG
- Registered Park and Garden Scheduled Monument SM
- UA WHS
 - Unitary Authority World Heritage Site

HERITAGE AT RISK 2016 / NORTH WEST / WEST LANCASHIRE / WYRE / KNOWSLEY / LIVERPOOL

SITE NAME:	Scarisbrick Park, Scarisbrick		
DESIGNATION:	Conservation Area, 10 LBs, RPG grade II, 3 SMs	NEW ENTRY?:	No
CONDITION:	Very bad	TREND:	Improving
VULNERABILITY:	Low	CONTACT:	lan Bond (LPA) 01695 585167

WYRE

	SITE NAME:	Sacred Heart Catholic Church, Heys Street, Thornton Cleveleys, Thornton	Roman Catholic church designed by Pugin and Pugin, dated 1899. External face of rock-faced coarse-dressed sandstone with ashlar dressing. Elaborate Gothic with
	DESIGNATION:	Listed Place of Worship grade II	mullioned pointed arched window with curvilinear tracery. Suspected inclusion of now corroding iron locating dowels
	CONDITION:	Poor	within base of tracery mullions is causing widespread
	PRIORITY CATEGORY:	A (A)	
	OWNER TYPE:	Religious organisation	
	LIST ENTRY NUMBER:	1391575	Contact: Tim Wilkins 0161 242 1419
and			

© Historic Englan

ensive te to the
vater ched roofs
ficant chancel.
chancel.
of A

© Historic England

MERSEYSIDE KNOWSLEY

SITE NAME:	Prescot Town Centre, Prescot, Prescot			
DESIGNATION:	Conservation Area, 19 LBs	NEW ENTRY?:	No	
CONDITION:	Very bad	TREND:	Improving	
VULNERABILITY:	Low	CONTACT:	Dorothy Bradwell (LPA) 0151 443 4780	

LIVERPOOL

	SITE NAME:	Church of St Luke	Former Anglican Church built 1811-1832 in the
	DESIGNATION:	Listed Building grade II*	Perpendicular Gothic style by John Foster, completed by his son John Foster Junior. Damaged by bombing in May
	CONDITION:	Poor	1941, now largely régarded as a War Memorial but not officially designated as such. Liverpool City Council has
	OCCUPANCY:	N/A	recently undertaken a consultaion exercise on the future
	PRIORITY CATEGORY:	F (D)	use of the building. In 2015 Historic England provided a grant towards a first phase of repairs, which has now been
	OWNER TYPE:	Local authority	completed. A further grant has been offered in 2016 for a second phase.
	LIST ENTRY NUMBER:	1280622	Contact: Tim Wilkins 0161 242 1419

© Liverpool City Council

PRIORITY CATEGORIES

- Immediate risk of further rapid deterioration or loss of fabric; no А
- Immediate risk of further rapid deterioration or loss of fabric; solution agreed but not yet В implemented.
- C Slow decay; no solution agreed.

 D Slow decay; solution agreed but F not yet implemented.
 E Under repair or in fair to good repair, but no user identified; or under threat of vacancy with no obvious new user (applicable only to buildings capable of beneficial use) use).

Repair scheme in progress and (where applicable) end use or user identified; or functionally redundant buildings with new use agreed but not yet implemented.

NOTE Last year's priority category is shown in brackets (otherwise, New Entry is noted).

- CA LB LPA NP RPG SM
- Conservation Area Listed Building Local Planning Authority National Park Registered Park and Garden Scheduled Monument
- UA Unitary Authority WHS World Heritage Site

HERITAGE AT RISK 2016 / NORTH WEST / LIVERPOOL

	SITE NAME:	Wellington Rooms, Mount Pleasant, Liverpool	Built as a private assembly room for the Wellington Club in 1815. Severe dry rot continues to be monitored. The lease
	DESIGNATION:	Listed Building grade II*	now rests with the Duchy of Lancaster. The Local Authority has set up a Steering Group, which has
	CONDITION:	Very bad	commissioned a condition survey and feasibility study to identify an end use. Steering Group members include
	OCCUPANCY:	Vacant/not in use	Historic England, Merseyside Buildings Preservation Trust
	PRIORITY CATEGORY:	A (A)	and Liverpool's universities.
	OWNER TYPE:	Commercial company	
and	LIST ENTRY NUMBER:	1208360	Contact: Charles Smith 0161 242 1436

	SITE NAME:	Greenbank Drive Synagogue, Greenbank Drive, Sefton Park	Art Deco style synagogue, built 1936. Vacated by the local congregation. Urgent repairs, grant aided by Historic England, to stabilise the building have now been carried
ATT IN THE TIME	DESIGNATION:	Listed Building grade II*	out. Discussions regarding its reuse are ongoing with a
	CONDITION:	Very bad	potential purchaser.
	OCCUPANCY:	Vacant/not in use	
	PRIORITY CATEGORY:	A (A)	
1/1 - Carlos	OWNER TYPE:	Religious organisation	
© Historic England	LIST ENTRY NUMBER:	1298791	Contact: Tim Wilkins 0161 242 1419

Church built in 1930 to designs of FX Verlade. Nave and SITE NAME: Church of St Matthew Roman aisles with side chapel and apsidal sanctuary. Connected to Catholic Church, Queens Drive, Clubmoor presbytery and campanile on north side of west end. Brick with pantile and felt roofs and copper dome roof to DESIGNATION: Listed Place of Worship grade II campanile. All roof finishes are life expired. Water ingress is damaging linings. Steel lintels and window frames are CONDITION Poor corroding. The Heritage Lottery Fund has offered repair grant aid under the Grants for Places of Worship scheme. PRIORITY CATEGORY: D (D) OWNER TYPE: Religious organisation LIST ENTRY NUMBER: 1391514 Contact: Tim Wilkins 0161 242 1419

signs of Giles Gilbert and chancel has
onstructed in grey oofs are concrete. It has resulted in
t has resulted in

© Historic England

© Historic England

© Historic Englar

Nave ncel and
atent the
oorch on is
51113
ate th

© Historic England

PRIORITY CATEGORIES

Immediate risk of further rapid deterioration or loss of fabric; no А

- solution agreed. Immediate risk of further rapid deterioration or loss of fabric; В solution agreed but not yet implemented.
- C Slow decay; no solution agreed.
- Slow decay; solution agreed but F not yet implemented.

D

Е

Under repair or in fair to good repair, but no user identified; or under threat of vacancy with no obvious new user (applicable only to buildings capable of beneficial use).

Repair scheme in progress and (where applicable) end use or user identified; or functionally redundant buildings with new use agreed but not yet implemented.

NOTE Last year's priority category is shown in brackets (otherwise, New Entry is noted).

- CA
- LB LPA
- Conservation Area Listed Building Local Planning Authority National Park NP RPG
- Registered Park and Garden Scheduled Monument SM
- UA Unitary Authority WHS World Heritage Site

HERITAGE AT RISK 2016 / NORTH WEST / LIVERPOOL

-	SITE NAME:	All Saints Church, Irvine Street, Liverpool	A brick church built 1812-13 with balconies to three sides. Contains two William Morris windows of 1870s. Suffers
1 1	DESIGNATION:	Listed Place of Worship grade II	from a persistent dry rot problem in floors and balconies, and cementitious pointing is preventing masonry from
	CONDITION:	Poor	drying out. The Heritage Lottery Fund has offered grant aid under the Grants for Places of Worship scheme.
L L	PRIORITY CATEGORY:	D (D)	
19 10 11 10	OWNER TYPE:	Religious organisation	
	LIST ENTRY NUMBER:	1279600	Contact: Tim Wilkins 0161 242 1419

© Historic England

SITE NAME: St Bride's Church, Percy Street, Liverpool Built in 1829-30 in the Greek Revival style Samuel Rowland. Inadequate roof pitches	s and rainwater
DESIGNATION: Listed Place of Worship grade II* systems have allowed long term water in consequent timber decay. The Heritage Listed Place of Worship grade II* consequent timber decay. The Heritage Listed Place of Worship grade II* offered repair grant aid under the Grants	gress and Lottery Fund has
CONDITION: Poor offered repair grant aid under the Grants Worship scheme.	for Places of
PRIORITY CATEGORY: D (D)	
OWNER TYPE: Religious organisation	
LIST ENTRY NUMBER: 1365835 Contact: Tim Wilkins 0161 242 1419	

© Historic England

	SITE NAME:	Church of St James, St James' Place	Nave and west tower built between 1774-5. Notable fits early use of cast iron columns. Transferred from the
	DESIGNATION:	Listed Place of Worship grade II*	Churches Conservation Trust to a newly established parish which is actively working to secure the repair and re-use of
	CONDITION:	Poor	the church. Major roof repairs, supported by a Historic England grant, are complete and discussions are ongoing regarding proposals to adapt the building to provide
	PRIORITY CATEGORY:	F (F)	
	OWNER TYPE:	Religious organisation	facilities for the congregation and community uses.
	LIST ENTRY NUMBER:	1209882	Contact: Tim Wilkins 0161 242 1419

© Historic England

	SITE NAME:	Church of St Agnes, Ullet Road, Liverpool	Church built to the designs of JL Pearson in 1885. Nave with aisles and transepts. Apsidal chancel with side chapels.	
	DESIGNATION:	Listed Place of Worship grade I	Brick with stone dressings and tiled roof. South side root coverings and rainwater goods deteriorating. Rising dam	
	CONDITION:	Poor	causing stone decay.	
	PRIORITY CATEGORY:	C (C)		
	OWNER TYPE:	Religious organisation		
	LIST ENTRY NUMBER:	1359871	Contact: Tim Wilkins 0161 242 1419	

© Historic England



SITE NAME:	Holy Trinity Church, Breck Road, Walton Breck	Landmark spire church which has roof, gutters and downpipes and high level stonework all in a poor state of
DESIGNATION:	Listed Place of Worship grade II	repair. It has received funds for the conversion of its undercroft for use by social organisations. Repairs grant-
CONDITION:	Poor	aided by the Heritage Lottery Fund have addressed the tower and main roofs, but roofs to the vestries remain in
PRIORITY CATEGORY:	C (C)	poor condition.
OWNER TYPE:	Religious organisation	
LIST ENTRY NUMBER:	1280619	Contact: Tim Wilkins 0161 242 1419

© Historic England

PRIORITY CATEGORIES

- Immediate risk of further rapid deterioration or loss of fabric; no А
- Immediate risk of further rapid deterioration or loss of fabric; solution agreed but not yet В implemented.
- C Slow decay; no solution agreed.
- D Slow decay; solution agreed but F not yet implemented.
 E Under repair or in fair to good repair, but no user lidentified; or under threat of vacancy with no obvious new user (applicable only to buildings capable of beneficial use) use).

Repair scheme in progress and (where applicable) end use or user identified; or functionally redundant buildings with new use agreed but not yet implemented.

NOTE Last year's priority category is shown in brackets (otherwise, New Entry is noted).

- CA Conservation Area LB Listed Building LPA Local Planning Authon NP National Park RPG Registered Park and 0 SM Scheduled Monumen UA Unitary Authority WHS World Heritage Site
 - Conservation Area Listed Building Local Planning Authority National Park Registered Park and Garden Scheduled Monument

HERITAGE AT RISK 2016 / NORTH WEST / LIVERPOOL

R	SITE NAME:	Anfield Cemetery, Anfield	A municipal cemetery designed by Edward Kemp and laid
	DESIGNATION:	Registered Park and Garden grade II*, 12 LBs	out in 1856-63. Contains buildings by Lucy & Littler. Of three original chapels, only one (listed grade II and now disused) remains. Positive progress has been made in the
	CONDITION:	Generally unsatisfactory with major localised problems	last year. Historic England is grant aiding a remedial repair scheme for the ruinous grade II listed catacombs in the centre of the cemetery. The Friends, the Local Authority
Contraction of the second	VULNERABILITY:	Medium	and Historic England maintain a close and positive
© Historic England	TREND:	Stable	relationship.
	NEW ENTRY ?:	No	
	OWNER TYPE:	Local authority	
	LIST ENTRY NUMBER:	1000993	Contact: Chris Mayes 0191 269 1226

SITE NAME:	Derwent Square, Liverpool		
DESIGNATION:	Conservation Area	NEW ENTRY ?:	No
CONDITION:	Poor	TREND:	Deteriorating
VULNERABILITY:	Low	CONTACT:	Chris Griffiths (LPA) 0151 233 0340
SITE NAME:	Duke Street, Liverpool		
DESIGNATION:	Conservation Area	NEW ENTRY ?:	No
CONDITION:	Poor	TREND:	Deteriorating
VULNERABILITY:	Medium	CONTACT:	Chris Griffiths (LPA) 0151 233 0340
SITE NAME:	Hartley's Village, Liverpool		
DESIGNATION:	Conservation Area	NEW ENTRY ?:	No
CONDITION:	Very bad	TREND:	No significant change
VULNERABILITY:	Low	CONTACT:	Chris Griffiths (LPA) 0151 233 0340
SITE NAME:	Newsham Park, Liverpool		
DESIGNATION:	Conservation Area	NEW ENTRY ?:	No
CONDITION:	Poor	TREND:	Deteriorating
VULNERABILITY:	Low	CONTACT:	Chris Griffiths (LPA) 0151 233 0340
SITE NAME:	Ogden Close, Liverpool		
DESIGNATION:	Conservation Area	NEW ENTRY ?:	No
CONDITION:	Poor	TREND:	Deteriorating
VULNERABILITY:	Medium	CONTACT:	Chris Griffiths (LPA) 0151 233 0340
SITE NAME:	Princes Road, Liverpool		
DESIGNATION:	Conservation Area	NEW ENTRY ?:	No
CONDITION:	Poor	TREND:	Deteriorating
VULNERABILITY:	Medium	CONTACT:	Chris Griffiths (LPA) 0151 233 0340
SITE NAME:	Stanley Dock, Liverpool		
DESIGNATION:	Conservation Area	NEW ENTRY ?:	No
CONDITION:	Very bad	TREND:	Improving
VULNERABILITY:	Medium	CONTACT:	Chris Griffiths (LPA) 0151 233 0340

PRIORITY CATEGORIES

Immediate risk of further rapid deterioration or loss of fabric; no А

- Immediate risk of further rapid deterioration or loss of fabric; solution agreed but not yet В
- implemented. C Slow decay; no solution agreed.

 D Slow decay; solution agreed but F not yet implemented.
 E Under repair or in fair to good repair, but no user identified; or under threat of vacancy with no obvious new user (applicable only to buildings capable of beneficial use) use).

Repair scheme in progress and (where applicable) end use or user identified; or functionally redundant buildings with new use agreed but not yet implemented.

NOTE Last year's priority category is shown in brackets (otherwise, New Entry is noted).

- CA Conservation Area LB Listed Building LPA Local Planning Authon NP National Park RPG Registered Park and 0 SM Scheduled Monumen UA Unitary Authority WHS World Heritage Site Conservation Area Listed Building Local Planning Authority National Park Registered Park and Garden Scheduled Monument

SITE NAME:

DESIGNATION:

CONDITION:

OCCUPANCY:

OWNER TYPE:

SITE NAME:

DESIGNATION:

CONDITION:

PRIORITY CATEGORY:

LIST ENTRY NUMBER:

OWNER TYPE:

PRIORITY CATEGORY:

LIST ENTRY NUMBER:

SEFTON

	SITE NAME:	Christ Church, Waterloo Road, Crosby	Church built between 1891-99 to the designs of Paley and Austin. Red Bootle sandstone and green Westmorland
	DESIGNATION:	Listed Building grade II*, CA	slate roofs. Closed for worship in 1982 and vested in Churches Conservation Trust in 1998. Particular concerns
	CONDITION:	Poor	relate to the condition of the tower masonry.
	OCCUPANCY:	Occupied/in use	
	PRIORITY CATEGORY:	C (New entry)	
	OWNER TYPE:	Religious organisation	
© Historic England	LIST ENTRY NUMBER:	1257311	Contact: Tim Wilkins 0161 242 1419

Ince Blundell Old Hall, Park

Listed Building grade II*, RPG

Wall Road, Ince Blundell

grade II*, CA

Vacant/not in use

Religious organisation

Church of St Nicholas, Bridge

Listed Place of Worship grade II,

Poor

C (C)

CA

Poor

F (B)

1379697

Religious organisation

1075872

Road, Crosby

The Allen	
- Aller	
State State State State State State	

© Historic England Archive





© Historic Engl

	PRIORITY CATEGORY:	C (C)	the north able root remains in poor condition.
	OWNER TYPE:	Religious organisation	
	LIST ENTRY NUMBER:	1257680	Contact: Tim Wilkins 0161 242 1419
gland			
	SITE NAME:	Church of Holy Trinity, Manchester Road, Southport	Built to the designs of Huon Matear in 1895-1913 in a free Perpendicular Gothic style. The walls are generally
	SITE NAME: DESIGNATION:	Church of Holy Trinity, Manchester Road, Southport Listed Place of Worship grade II*	

© Historic England		commenced in the summer of 2016. Contact: Peter Barlow 0161 242 1428		
SITE NAME:	Old Hall moated site and fishponds, Sefton			
DESIGNATION:	Scheduled Monument, CA	LIST ENTRY NUMBER:	1013629	
CONDITION:	Generally unsatisfactory with major localised problems	TREND:	Declining	
PRINCIPAL VULNERABILITY:	Deterioration - in need of management	NEW ENTRY?:	No	
OWNER TYPE:	Private, multiple owners	CONTACT:	Charles Smith 0161 242 1436	
SITE NAME:	Christ Church			
DESIGNATION:	Conservation Area, 10 LBs	NEW ENTRY?:	No	
CONDITION:	Poor	TREND:	Deteriorating	
VULNERABILITY:	Low	CONTACT:	Daniel Byron (LPA) 0151 934 3584	

PRIORITY CATEGORIES

Immediate risk of further rapid deterioration or loss of fabric; no А

D

Е

solution agreed. Immediate risk of further rapid В deterioration or loss of fabric; solution agreed but not yet implemented.

C Slow decay; no solution agreed.

Slow decay; solution agreed but $\ \ F$ not yet implemented.

Under repair or in fair to good repair, but no user identified; or under threat of vacancy with no obvious new user (applicable only to buildings capable of beneficial use).

Repair scheme in progress and (where applicable) end use or user identified; or functionally redundant buildings with new use agreed but not yet implemented.

NOTE Last year's priority category is shown in brackets (otherwise, New Entry is noted).

ABBREVIATIONS

House built circa 1590-1620, located approximately 150

metres south west of the new hall. In the C19 used as a

malt house. A restoration scheme had been considered,

but no further progress made.

Contact: Charles Smith 0161 242 1436

Church dating to 1874, with additions of 1894.

the north aisle roof remains in poor condition.

Incorporates a fleche between the nave and chancel. The

in frequent use for worship and community activities.

environment and the south and west facing elevational

stones have been eroded away to the point of localised

collapse. A Heritage Lottery Fund's Grants for Places of Worship application has been successful and the work

building occupies a prominent position on a junction and is

Recent phases of work grant aided by the Heritage Lottery Fund have addressed some of the stone decay issues, but

- Conservation Area Listed Building CA
- LB LPA
- Local Planning Authority National Park NP
- RPG
 - Registered Park and Garden Scheduled Monument

SM UA WHS

Unitary Authority World Heritage Site

HERITAGE AT RISK 2016 / NORTH WEST / SEFTON / ST HELENS

SITE NAME:	Lord Street		
DESIGNATION:	Conservation Area, 62 LBs	NEW ENTRY?:	No
CONDITION:	Poor	TREND:	Deteriorating
VULNERABILITY:	Low	CONTACT:	Daniel Byron (LPA) 0151 934 3584
SITE NAME:	North Meols, Southport		
DESIGNATION:	Conservation Area, 17 LBs, RPG grade II	NEW ENTRY ?:	No
CONDITION:	Poor	TREND:	Deteriorating
VULNERABILITY:	Low	CONTACT:	Daniel Byron (LPA) 0151 934 3584
SITE NAME:	Promenade		
DESIGNATION:	Conservation Area, 26 LBs, RPG grade II	NEW ENTRY?:	No
CONDITION:	Very bad	TREND:	No significant change
VULNERABILITY:	Medium	CONTACT:	Daniel Byron (LPA) 0151 934 3584
SITE NAME:	Waterloo Park		
DESIGNATION:	Conservation Area, LB grade II	NEW ENTRY?:	No
CONDITION:	Poor	TREND:	Deteriorating
VULNERABILITY:	Medium	CONTACT:	Daniel Byron (LPA) 0151 934 3584
SITE NAME:	West Birkdale		
DESIGNATION:	Conservation Area, LB grade II	NEW ENTRY?:	No
CONDITION:	Poor	TREND:	Deteriorating
VULNERABILITY:	Medium	CONTACT:	Daniel Byron (LPA) 0151 934 3584

ST HELENS



SITE NAME:	Cannington Shaw Bottle Shop, Site of Sherdley Works	Late C19 tank furnace glass shop, with oval 'chimney' and remains of furnace heating system. Derelict since closure of
DESIGNATION:	Scheduled Monument and Listed Building grade II	the works in the late 1980s; it is now badly overgrown, with structural deterioration. A local Friends Group have now established themselves as a Building Preservation
CONDITION:	Very bad	Trust and are campaigning to save the structure.
OCCUPANCY:	Vacant/not in use	
PRIORITY CATEGORY:	A (B)	
OWNER TYPE:	Private	
LIST ENTRY NUMBER:	1004917 and 1199288	Contact: Tamsin Cooke 0161 242 1427

© Historic England



© Historic England

F	SITE NAME:	Canterbury, Windlehurst 1548. Both the o	Ruins of a small chantry chapel founded C15, abolished 1548. Both the chapel and the surrounding graveyard are i a ruinous condition.
	DESIGNATION:	Scheduled Monument and Listed Building grade II*	
CONDITION:	CONDITION:	Poor	
	OCCUPANCY:	N/A	
1	PRIORITY CATEGORY:	C (D)	
	OWNER TYPE:	Religious organisation	
	LIST ENTRY NUMBER:	1015604 and 1199094	Contact: Tamsin Cooke 0161 242 1427

PRIORITY CATEGORIES

- Immediate risk of further rapid deterioration or loss of fabric; no А
- Immediate risk of further rapid deterioration or loss of fabric; solution agreed but not yet В implemented.
- C Slow decay; no solution agreed.

 D Slow decay; solution agreed but F not yet implemented.
 E Under repair or in fair to good repair, but no user identified; or under threat of vacancy with no obvious new user (applicable only to buildings capable of beneficial use) use).

Repair scheme in progress and (where applicable) end use or user identified; or functionally redundant buildings with new use agreed but not yet implemented.

NOTE Last year's priority category is shown in brackets (otherwise, New Entry is noted).

ABBREVIATIONS

- CA Conservation Area LB Listed Building LPA Local Planning Authon NP National Park RPG Registered Park and 0 SM Scheduled Monumen UA Unitary Authority WHS World Heritage Site

 - Conservation Area Listed Building Local Planning Authority National Park Registered Park and Garden Scheduled Monument

in

HERITAGE AT RISK 2016 / NORTH WEST / ST HELENS

	SITE NAME:	Rainhill Hall Farmhouse, Rainhill	The former Great Hall, now derelict, dates to the mid C14
	DESIGNATION:	Listed Building grade II*, SM	and has a five bay curved and quatrefoil braced roof. Significant parts of the building have collapsed or are
	CONDITION:	Very bad	roofless and at the point of further collapse. The early C19 south west two storey wing of five bays is one of the
	OCCUPANCY:	Vacant/not in use	roofless sections. All the hall complex buildings are capable
	PRIORITY CATEGORY:	A (A)	of beneficial use and could be isolated from the main farmyard activities.
	OWNER TYPE:	Private	
	LIST ENTRY NUMBER:	1253242	Contact: Tamsin Cooke 0161 242 1427
c England			

© Historic England

DESIGNA CONDITH PRIORITY	SITE NAME:	Church of St Helen, Church Street, St Helens	Town centre church designed by WD Caroe, built between 1916 and 1926. Constructed from brick with
	DESIGNATION:	Listed Place of Worship grade II	stone dressings and a slate roof. Following extensive repair of the aisle roofs, tower roof and parapet walls, all
	CONDITION:	Very bad	supported by the Heritage Lottery Fund's Grants for Places of Worship scheme, a considerable fault has been detected
	PRIORITY CATEGORY:	B (B)	to the East wall of the Chancel which is being monitored
	OWNER TYPE:	Religious organisation	prior to a further repair phase of work.
TANT	LIST ENTRY NUMBER:	99 4	Contact: Peter Barlow 0161 242 1428

© Historic England

	SITE NAME:	Church of St Mary, North Road, St Helens	This church is a local landmark of cathedral-like proportions, designed by CB Powell and built between
	DESIGNATION:	Listed Place of Worship grade II	1924-30 in Byzantine style, surmounted with dome on octagonal drum. It has an impressive, gabled west entrance,
	CONDITION:	Poor	flying buttresses and complicated roof junctions and detailing. Repair work is needed to the roof and also the
The second second	PRIORITY CATEGORY:	C (C)	gutters and downpipes.
In man and	OWNER TYPE:	Religious organisation	
	LIST ENTRY NUMBER:	1343271	Contact: Tim Wilkins 0161 242 1419

© Historic England

À	SITE NAME:	Church of Holy Trinity, Traverse Street, St Helens	Church constructed 1857 to design of W and J Hay. Chamfered sanctuary added 1884 by J Gandy. Unusual
	DESIGNATION:	Listed Place of Worship grade II	construction with facings in industrial waste material. Cementitious pointing causing long term damp issues. An offer of grant aid has been made by the Heritage Lottery
	CONDITION:	Poor	offer of grant aid has been made by the Heritage Lottery Fund under the Grants for Places of Worship scheme.
	PRIORITY CATEGORY:	D (D)	rund under the Grants for Flaces of Worship scheme.
	OWNER TYPE:	Religious organisation	
	LIST ENTRY NUMBER:	1199308	Contact: Tim Wilkins 0161 242 1419

© Historic England

SITE NAME:	St Anne's Well, St Helens		
DESIGNATION:	Scheduled Monument	LIST ENTRY NUMBER:	1019449
CONDITION:	Generally unsatisfactory with major localised problems	TREND:	Stable
PRINCIPAL VULNERABILITY:	Arable ploughing	NEW ENTRY?:	No
OWNER TYPE:	Private	CONTACT:	Andrew Davison 0161 242 1412
SITE NAME:	Ruins of the chapel of St Thomas of Canterbury in t	he Roman Catholi	c cemetery in Windlehurst
DESIGNATION:	Scheduled Monument and Listed Building grade II*	LIST ENTRY NUMBER:	1015604 and 1199094
CONDITION:	Extensive significant problems	TREND:	Declining
PRINCIPAL VULNERABILITY:	Vandalism	NEW ENTRY?:	No

PRIORITY CATEGORIES

Immediate risk of further rapid deterioration or loss of fabric; no А

Immediate risk of further rapid deterioration or loss of fabric; solution agreed but not yet В implemented.

C Slow decay; no solution agreed.

D Slow decay; solution agreed but F not yet implemented.
 E Under repair or in fair to good repair, but no user identified; or under threat of vacancy with no obvious new user (applicable only to buildings capable of beneficial use)

use).

Repair scheme in progress and (where applicable) end use or user identified; or functionally redundant buildings with new use agreed but not yet implemented.

NOTE Last year's priority category is shown in brackets (otherwise, New Entry is noted).

- CA Conservation Area LB Listed Building LPA Local Planning Authon NP National Park RPG Registered Park and 0 SM Scheduled Monumen UA Unitary Authority WHS World Heritage Site Conservation Area Listed Building Local Planning Authority National Park Registered Park and Garden Scheduled Monument

HERITAGE AT RISK 2016 / NORTH WEST / ST HELENS / WIRRAL

SITE NAME:	Old Moat House, Medieval Moated House, Bold		
DESIGNATION:	Scheduled Monument	LIST ENTRY NUMBER:	1017582
CONDITION:	Generally unsatisfactory with major localised problems	TREND:	Declining
PRINCIPAL VULNERABILITY:	Vehicle damage/erosion - extensive	NEW ENTRY?:	No
OWNER TYPE:	Private	CONTACT:	Tamsin Cooke 0161 242 1427
SITE NAME:	Rainhill Hall Farm moated site and twelve fishpond	s in The Rough, Blu	ındell's Lane, Rainhill
DESIGNATION:	Scheduled Monument, LB grade II*	LIST ENTRY NUMBER:	1017860
CONDITION:	Generally satisfactory but with significant localised problems	TREND:	Declining
PRINCIPAL VULNERABILITY:	Scrub/tree growth	NEW ENTRY?:	No
OWNER TYPE:	Private, multiple owners	CONTACT:	Tamsin Cooke 0161 242 1427
SITE NAME:	George Street, St Helens		
DESIGNATION:	Conservation Area, 2 LBs	NEW ENTRY?:	No
CONDITION:	Poor	TREND:	Deteriorating
VULNERABILITY:	High	CONTACT:	Jeremy Spencer (LPA) 01744 671629
SITE NAME:	Rainhill Conservation Area 1, Rainhill		
DESIGNATION:	Conservation Area, 5 LBs	NEW ENTRY?:	No
CONDITION:	Poor	TREND:	Deteriorating
VULNERABILITY:	Medium	CONTACT:	Jeremy Spencer (LPA) 01744 671629
SITE NAME:	Victoria Square, St Helens		
DESIGNATION:	Conservation Area, 3 LBs	NEW ENTRY?:	Yes
CONDITION:	Poor	TREND:	No significant change
VULNERABILITY:	High	CONTACT:	Jeremy Spencer (LPA) 01744 671629

WIRRAL

	SITE NAME:	Fort Perch Rock, Marine Promenade, New Brighton, Wallasey	Coastal fort 1826-9 with later additions. Built to defend the approach to Liverpool, now used as a museum and in need of general repair. Basic maintenance is undertaken.
	DESIGNATION:	Listed Building grade II*	However, an overall strategy to address condition is required for the long term.
	CONDITION:	Poor	
	OCCUPANCY:	Part occupied/part in use	
- Harris	PRIORITY CATEGORY:	C (C)	
	OWNER TYPE:	Private	
nive	LIST ENTRY NUMBER:	1258164	Contact: Tamsin Cooke 0161 242 1427

© Historic England Archiv



	SITE NAME:	Storeton Hall, Red Hill Road, Storeton, Bebington	C17 house with C14 architectural details (H-plan). North wing and east wall of the Great Hall incorporated into farm			
	DESIGNATION:	Scheduled Monument and Listed Building grade II*	buildings. North wing is deteriorating. Emergency work and an archaeological assessment have been carried out. A repairs scheme is being discussed.			
	CONDITION:	Fair				
	OCCUPANCY:	Part occupied/part in use				
	PRIORITY CATEGORY:	C (C)				
	OWNER TYPE:	Private				
	LIST ENTRY NUMBER:	1004918 and 1075385	Contact: Tamsin Cooke 0161 242 1427			

© Historic England Archive

PRIORITY CATEGORIES

- Immediate risk of further rapid deterioration or loss of fabric; no А
- Immediate risk of further rapid deterioration or loss of fabric; solution agreed but not yet В implemented.
- C Slow decay; no solution agreed.
- D Slow decay; solution agreed but F not yet implemented.
 E Under repair or in fair to good repair, but no user identified; or under threat of vacancy with no obvious new user (applicable only to buildings capable of beneficial use) use).

Repair scheme in progress and (where applicable) end use or user identified; or functionally redundant buildings with new use agreed but not yet implemented.

NOTE Last year's priority category is shown in brackets (otherwise, New Entry is noted).

- CA LB LPA NP RPG SM
- Conservation Area Listed Building Local Planning Authority National Park Registered Park and Garden Scheduled Monument
- UA Unitary Authority WHS World Heritage Site

HERITAGE AT RISK 2016 / NORTH WEST / WIRRAL

A	SITE NAME:	Trinity with Palm Grove United Reformed Church, Alton Road, Birkenhead	Presbyterian church by W&J Hay, 1865-6. Coursed and square rubble with red and yellow ashlar dressings and Welsh slate roof. There is concern about overflowing
	DESIGNATION:	Listed Place of Worship grade II	downpipes and effect of water ingress. There have been several outbreaks of dry rot within the exposed roof
	CONDITION:	Poor	timbers within the worship area and the roof has various dislocated slates, suggesting widespread nail fatigue. The
a star	PRIORITY CATEGORY:	C (C)	church has been successful in an application to the 2016
	OWNER TYPE:	Religious organisation	Listed Places of Worship Roof Repair Fund. The building has been a victim of heritage crime.
	LIST ENTRY NUMBER:	1201621	Contact: Peter Barlow 0161 242 1428
storic England			

© Historic England

	SITE NAME:	Church of St Peter and St Paul, Atherton Street, New Brighton	Significant local landmark with large dome to crossing. 1930 cast concrete barrel vaulted shell roof construction to
	DESIGNATION:	Listed Place of Worship grade II	nave, transept and sanctuary. Elevation in brick with single glazed steel windows. Very exposed marine environment.
	CONDITION:	Poor	Later cement repointing and failure of the roof membrane has led to significant ingress of water and damage to the
	PRIORITY CATEGORY:	A (B)	interior. Funding has been awarded under the Heritage
	OWNER TYPE:	Religious organisation	Lottery Fund's Grants for Places of Worship scheme to address urgent west end repairs. Further significant phases
	LIST ENTRY NUMBER:	1390763	of repair are needed to the dome and remaining roofs.
			Contact: Peter Barlow 0161 242 1428

© Historic England

AUC	SITE NAME:	Church of St James, Victoria Road, New Brighton	Sir GG Scott 1854 Gothic Revival church, elaborately painted canted chancel, five bay north and south arcade.
	DESIGNATION:	Listed Place of Worship grade II	Soaring landmark five-stage tower which has undergone extensive restoration with funding support under the
	CONDITION:	Very bad	Heritage Lottery Fund's Grants for Places of Worship scheme. A further phase is required to the lower tower
	PRIORITY CATEGORY:	A (B)	and bell louvres together with conservation of the wall
	OWNER TYPE:	Religious organisation	paintings of the chancel.
	LIST ENTRY NUMBER:	1273545	Contact: Peter Barlow 0161 242 1428

© Historic England

1 1	SITE NAME:	Church of St Paul, Church Crescent, Wallasey	Mid C19 Gothic style church, extended in 1859 and 1891, two phases of work have been recently completed to
	DESIGNATION:	Listed Place of Worship grade II	reinstate the spire top and to repair the west elevation and stair turret. Several further phases of reroofing works are
CAT BAR	CONDITION:	Very bad	needed to all the main roofs and the concealed valley gutter.
	PRIORITY CATEGORY:	C (F)	Sarreit
The second second	OWNER TYPE:	Religious organisation	
	LIST ENTRY NUMBER:	1393180	Contact: Peter Barlow 0161 242 1428

© Historic England

SITE NAME:	SITE NAME: Moated site 400m north east of New Hall, Wirral			
DESIGNATION:	Scheduled Monument	LIST ENTRY NUMBER:	1017063	
CONDITION:	Extensive significant problems	TREND:	Declining	
PRINCIPAL VULNERABILITY:	Scrub/tree growth	NEW ENTRY?:	No	
OWNER TYPE:	Private	CONTACT:	Tamsin Cooke 0161 242 1427	

PRIORITY CATEGORIES

Immediate risk of further rapid deterioration or loss of fabric; no А

- Immediate risk of further rapid deterioration or loss of fabric; solution agreed but not yet В implemented.
- C Slow decay; no solution agreed.

 D Slow decay; solution agreed but F not yet implemented.
 E Under repair or in fair to good repair, but no user identified; or under threat of vacancy with no obvious new user (applicable only to buildings capable of beneficial use) use).

Repair scheme in progress and (where applicable) end use or user identified; or functionally redundant buildings with new use agreed but not yet implemented.

NOTE Last year's priority category is shown in brackets (otherwise, New Entry is noted).

- CA Conservation Area LB Listed Building LPA Local Planning Authon NP National Park RPG Registered Park and 0 SM Scheduled Monumen UA Unitary Authority WHS World Heritage Site Conservation Area Listed Building Local Planning Authority National Park Registered Park and Garden Scheduled Monument

HERITAGE AT RISK 2016 / NORTH WEST / WIRRAL / WARRINGTON (UA)

HERITAGE AT KISK 2016 / NORTH	T VVEST / VVIKKAL / VV	ARRINGTON (UA)		
ter.	SITE NAME:	Flaybrick Memorial Gardens	A public cemete	ry opened in 1864 and extended in the late
	DESIGNATION:	Registered Park and Garden grade II*, 6 LBs, part in CA	Kemp and the b within the ceme	20. The layout was designed by Edward uildings by Lucy & Littler. Kemp is buried tery. Cemetery chapels now roofless and
	CONDITION:	Generally satisfactory but with significant localised problems	match funding a	some walls supported by scaffolding. Historic England is match funding a Local Authority scheme to undertake remedial works and localised masonry repairs to the
	VULNERABILITY:	Medium	chapels. There is	s a positive relationship with the Local
alera Laborat	TREND:	Stable	Authority and Friends Group through regular steering group meetings.	
	NEW ENTRY?:	No		
© Historic England	OWNER TYPE:	Local authority		
	LIST ENTRY NUMBER:	1001564	Contact: Chris N	Mayes 0191 269 1226
N.	SITE NAME:	Thornton Manor, Bebington	Park and garden	s designed by Thomas Hayton Mawson in
Lands All	DESIGNATION:	Registered Park and Garden grade II*, 5 LBs	 collaboration with the industrialist and philanthropist William Hesketh Lever, later first Viscount Leverhulme. This privately owned property, which is used for exclusive events, inherited a large backlog of conservation and repar work both in house and grounds. Gardens around the house are well maintained but the pergola is in an advance state of decay and lake and woodland are in poor condition. Contact: Chris Mayes 0191 269 1226 	
	CONDITION:	Generally unsatisfactory with major localised problems		
	VULNERABILITY:	High		
Mercand	TREND:	Unknown		
	NEW ENTRY?:	No		
© Historic England	OWNER TYPE:	Commercial company		
	LIST ENTRY NUMBER:	1001001		
SITE NAME:	Flavbrick Cemet	ery, Bidston, Birkenhead		
DESIGNATION:		ea, 5 LBs, part in RPG grade II*	NEW ENTRY?:	No
CONDITION:	Very bad		TREND:	No significant change
VULNERABILITY:	Low		CONTACT:	Jess Malpas (LPA) 0151 691 8212 or 0151 691 8274
SITE NAME:	Hamilton Square	, Birkenhead		
DESIGNATION:	Conservation Are	ea, 42 LBs	NEW ENTRY?:	No
CONDITION:	Very bad		TREND:	Deteriorating
VULNERABILITY:	Medium		CONTACT:	Jess Malpas (LPA) 0151 691 8212 or 0151 691 8274

WARRINGTON (UA)



© Historic England Archive

SITE NAME:	Bank Quay transporter bridge,	Т
	Warrington	fu
DESIGNATION:	Scheduled Monument and Listed Building grade II*	A st be
CONDITION:	Poor	∨ th
OCCUPANCY:	N/A	u
PRIORITY CATEGORY:	C (C)	
OWNER TYPE:	Local authority	
LIST ENTRY NUMBER:	1006768 and 1139433	С

Transporter bridge, opened in 1916. The bridge no longer functions although the gondola remains intact. The Local Authority plans to undertake a detailed inspection of the tructure, which is in poor condition. Discussions have een held between the Local Authority and the Friends of Varrington Transporter Bridge to discuss the future use of he bridge.

Contact: Tamsin Cooke 0161 242 1427

PRIORITY CATEGORIES

- Immediate risk of further rapid deterioration or loss of fabric; no А
- solution agreed. Immediate risk of further rapid deterioration or loss of fabric; В solution agreed but not yet implemented.
- C Slow decay; no solution agreed.
- D Slow decay; solution agreed but F not yet implemented. Under repair or in fair to good repair, but no user identified; or under threat of vacancy with no

Е

use).

Repair scheme in progress and (where applicable) end use or user identified; or functionally redundant buildings with new use agreed but not yet implemented. obvious new user (applicable only to buildings capable of beneficial

NOTE Last year's priority category is shown in brackets (otherwise, New Entry is noted).

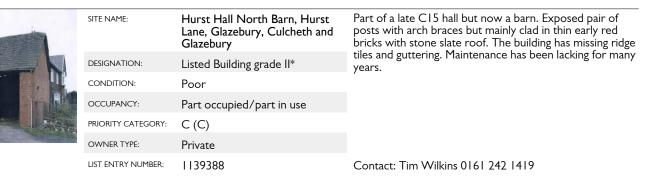
- CA
- LB LPA
- Conservation Area Listed Building Local Planning Authority National Park NP RPG
 - Registered Park and Garden Scheduled Monument
- SM
- UA Unitary Authority WHS World Heritage Site

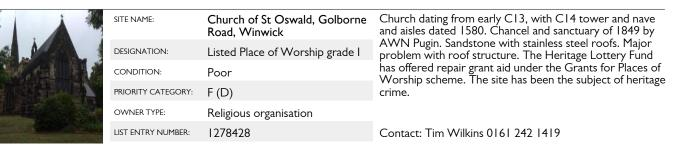
HERITAGE AT RISK 2016 / NORTH WEST / WARRINGTON (UA)



© Historic England

o al la al	SITE NAME:	Gatehouse to Bradlegh Old Hall, Bradley Lane, Burtonwood and Westbrook	Gatehouse c1460. Heavily weathered sandstone, whi in need of repair. The owner has been undertaking maintenance around the structure. Historic England, i
	DESIGNATION:	Listed Building grade II*, SM	partnership with the owner, is looking at a schedule of repairs to consolidate the masonry.
Real Property in	CONDITION:	Poor	
	OCCUPANCY:	N/A	
T.	PRIORITY CATEGORY:	D (B)	
J.	OWNER TYPE:	Private	
	LIST ENTRY NUMBER:	1278505	Contact: Tamsin Cooke 0161 242 1427





© Historic England

	SITE NAME:	Church of St Thomas, London Road, Stockton Heath, Stockton Heath	Constructed in 1868 to the designs of EG Paley. North side roof slating deteriorating. Tower masonry in poor condition, exacerbated by cementitious pointing.
	DESIGNATION:	Listed Place of Worship grade II, CA	Cementitious plastic repairs becoming detached. An offer of grant aid has been made by the Heritage Lottery Fund under the Grants for Places of Worship scheme.
	CONDITION:	Poor	
	PRIORITY CATEGORY:	F (D)	
State Property and	OWNER TYPE:	Religious organisation	
© Historic England	LIST ENTRY NUMBER:	1135939	Contact: Tim Wilkins 0161 242 1419

SITE NAME:	SITE NAME: Bradlegh Old Hall moated site and fishpond, Burtonwood and Westbrook				
DESIGNATION: Scheduled Monument, 2 LBs		LIST ENTRY NUMBER:	1011885		
CONDITION:	Generally unsatisfactory with major localised problems	TREND:	Stable		
PRINCIPAL VULNERABILITY:	Drainage/dewatering	NEW ENTRY?:	No		
OWNER TYPE:	Private	CONTACT:	Tamsin Cooke 0161 242 1427		

PRIORITY CATEGORIES

Immediate risk of further rapid deterioration or loss of fabric; no А

D

Е

- solution agreed. Immediate risk of further rapid В deterioration or loss of fabric; solution agreed but not yet implemented.
- C Slow decay; no solution agreed.

Slow decay; solution agreed but F not yet implemented.

Under repair or in fair to good repair, but no user identified; or under threat of vacancy with no obvious new user (applicable only to buildings capable of beneficial use)

Repair scheme in progress and (where applicable) end use or user identified; or functionally redundant buildings with new use agreed but not yet implemented.

NOTE Last year's priority category is shown in brackets (otherwise, New Entry is noted).

- Conservation Area Listed Building CA
- LB I PA
- Local Planning Authority National Park NP
- RPG
- Registered Park and Garden Scheduled Monument SM
- UA Unitary Authority WHS World Heritage Site

HERITAGE AT RISK 2016 / NORTH WEST / WARRINGTON (UA)

SITE NAME:	Bowl barrow west of Highfield Lane, Winwick		
DESIGNATION:	Scheduled Monument	LIST ENTRY NUMBER:	1011124
CONDITION:	Extensive significant problems	TREND:	Declining
PRINCIPAL VULNERABILITY:	Arable ploughing	NEW ENTRY ?:	No
OWNER TYPE:	Private	CONTACT:	Tamsin Cooke 0161 242 1427
SITE NAME:	Bewsey Street, Bewsey		
DESIGNATION:	Conservation Area, 8 LBs	NEW ENTRY ?:	No
CONDITION:	Fair	TREND:	Deteriorating
VULNERABILITY:	High	CONTACT:	Michael Bell (LPA) 01925 442795
SITE NAME:	Bridge Street, Warrington Town Centre		
DESIGNATION:	Conservation Area, 21 LBs	NEW ENTRY ?:	No
CONDITION:	Very bad	TREND:	Improving
VULNERABILITY:	High	CONTACT:	Michael Bell (LPA) 01925 442795
SITE NAME:	Church Street, Warrington Town Centre		
DESIGNATION:	Conservation Area, 13 LBs	NEW ENTRY ?:	No
CONDITION:	Very bad	TREND:	Improving
VULNERABILITY:	Medium	CONTACT:	Michael Bell (LPA) 01925 442795

PRIORITY CATEGORIES

Immediate risk of further rapid deterioration or loss of fabric; no А

- B Immediate risk of further rapid deterioration or loss of fabric; solution agreed.
 C Slow decay; no solution agreed.

 D Slow decay; solution agreed but F not yet implemented.
 E Under repair or in fair to good repair, but no user identified; or under threat of vacancy with no obvious new user (applicable only to buildings capable of beneficial use) use).

Repair scheme in progress and (where applicable) end use or user identified; or functionally redundant buildings with new use agreed but not yet implemented.

NOTE Last year's priority category is shown in brackets (otherwise, New Entry is noted).

- CA Conservation Area LB Listed Building LPA Local Planning Authon NP National Park RPG Registered Park and 0 SM Scheduled Monumen UA Unitary Authority WHS World Heritage Site Conservation Area Listed Building Local Planning Authority National Park Registered Park and Garden Scheduled Monument

This document is one in a series of publications produced as part of Historic England's national **Heritage at Risk** programme. More information about **Heritage at Risk** and other titles in the series can be found at **HistoricEngland.org.uk/har**

Heritage at Risk Published October 2016 1 Waterhouse Square 138–142 Holborn London EC1N 2ST © Copyright Historic England 2016 Product code: 52039



North West Register 2016