Heritage at Risk



Contents

The Register	II
Criteria	II
Key statistics	V
Key to the Entries	VI
Entries on the Register by local planning authority	IX
County Durham (UA)	I
Northumberland (UA)	10
Northumberland (NP)	26
Tees Valley	31
Darlington (UA) Hartlepool (UA) Middlesbrough (UA) North York Moors (NP) Redcar and Cleveland (UA) Stockton-on-Tees (UA)	31 32 33 33 33
Tyne and Wear	36
Gateshead Newcastle upon Tyne North Tyneside South Tyneside Sunderland	36 37 41 41 42
East Riding of Yorkshire (UA)	44
Kingston upon Hull, City of (UA)	59
North Yorkshire Council (UA)	59
North York Moors (NP)	84
Yorkshire Dales (NP)	91
South Yorkshire	94
Barnsley Doncaster Peak District (NP) Rotherham	94 97 100 101
Sheffield	103
West Yorkshire	107 107
Bradford Calderdale Kirklees Leeds	107 111 115 119
Wakefield	124
York (UA)	127

II

THE REGISTER

The Heritage at Risk Register includes historic buildings and sites that are at risk of loss through neglect, decay or development, or are vulnerable to becoming so. It includes all types of designated heritage assets, including Conservation Areas, which are designated and assessed by Local Planning Authorities.

The aim of the Register is to focus attention on those places in greatest need. Historic England, in partnership with others, is able to help tackle heritage at risk. We work with owners, friends groups, developers and other stakeholders to find imaginative solutions for historic places and sites at risk across England.

More information about our role, the advice and funding available, and useful publications and guidance is available on our website.

Criteria for inclusion on the Register

RISK ASSESSMENTS

Heritage assets included on the Register are assessed according to the nature of the site. This can be through on-site checks and/or desk-based assessments. The risk assessment methodologies outlined below are based on the different factors which can threaten the different types of heritage assets and lead to them becoming at risk.

BUILDINGS AND STRUCTURES

To be considered for inclusion on the Register, buildings or structures must be listed on the National Heritage List for England; and in secular (non-worship) use. And be either:

- a grade I or II* listed building, or
- a grade II listed building in London, or
- a structural scheduled monument with upstanding remains.

Buildings or structures are assessed on the basis of condition and, where applicable, occupancy (or use) reflecting the fact that a building which is occupied is generally less vulnerable than one that is not.

Occupancy (or use) is assessed as 'vacant', 'part-occupied', 'occupied', 'not applicable', or occasionally, 'unknown'.

Many structures fall into the 'not applicable' category, for example: ruins, walls, gates, headstones or boundary stones.

Condition is assessed as 'very bad', 'poor', 'fair' or 'good'. The condition of buildings or structures on the Register is typically very bad or poor, but can be fair or, very occasionally, good. This reflects the fact that some buildings or structures are vulnerable because they are empty, underused or face redundancy without a new use to secure their future.

A few buildings remain on the Register in good condition whilst solutions are being implemented as a reminder of the need for monitoring, and to ensure that repair and re-use are seen through to completion.

Buildings or structures are removed from the Register when they are fully repaired/consolidated, and their future secured either through occupation and use, or through the adoption of appropriate management.

PLACES OF WORSHIP

To be considered for inclusion on the Register, places of worship must be listed grade I, grade II* or grade II on the National Heritage List for England and be used as a public place of worship at least six times a year.

The method used to assess whether a place of worship is at risk is essentially the same as that used to assess other historic buildings or structures (as outlined above), with one important difference: the criterion as to whether a building is occupied is not used as by their nature, places of worship are in use. Places of worship will be assessed as at risk and added to the Register if their condition is assessed to be very bad or poor.

It is often the case that only part of a church building, e.g. the tower or one of the aisles, is in very bad or poor condition, and it then becomes a matter of professional judgement whether this puts the whole building at risk. Usually if a major or a very significant element of a church is considered to be at risk then the judgement is made that the whole building is at risk and it is included in the Register.

Once on the Register, places of worship can move through the condition categories (e.g. from very bad to poor, to fair, even to good) as repairs are implemented and the condition improves, until they are fully repaired and can be removed from the Register. This means that there are some places of worship in good condition on the Register but with outstanding issues still to be resolved at the time when they were assessed.

ARCHAEOLOGY

To be considered for inclusion on the Register, archaeological sites must be designated as scheduled monuments on the National Heritage List for England.

Archaeology assessments cover scheduled earthworks and buried archaeology.

The risk assessment is based on their condition and vulnerability, the trend in their condition, and their likely future vulnerability. A site's condition is expressed in terms of the scale and severity of adverse effects on it, ranging from 'extensive significant problems' to 'minor localised problems'. The trend will also be recorded as 'improving', 'stable', 'declining' or 'unknown'.

Archaeological entries are removed from the Register once sufficient progress has been made to address the identified issues, and a significant reduction in the level of risk has been demonstrated.

PARKS AND GARDENS

To be considered for inclusion on the Register, parks and gardens must be designated as grade I, grade II* or grade II on the National Heritage List for England. Parks and gardens are assessed in terms of their condition and vulnerability, the trend in their condition, and their likely future vulnerability. Steps being taken by owners to address problems are also taken into consideration.

Parks and gardens assessed as being at risk are typically affected by development and neglect. They have frequently been altered by development or are faced with major change. The original function of these landscapes has often changed and divided ownership leads to the loss of their cohesive historic design.

Park and garden entries are removed from the Register once steps have been taken to address issues and positive progress is being made.

BATTLEFIELDS

To be considered for inclusion on the Register, battlefields must be included on the National Heritage List for England. Battlefields deemed to be at risk of loss of cultural significance are included on the Register.

Each battlefield is assessed against four key criteria:

- Landscape readability is it possible to understand the context of the battle?
- Landscape features are hedgerows, walls and trees which had a significant impact on the battle still in place?
- Archaeological integrity is the archaeology of the battle being disturbed?
- Ambiance are activities such as development having a negative impact on the setting of the site?

Current condition, future vulnerability and trend are all taken into account.

Battlefields are removed from the Register either when damaging activities cease/are managed, or when threats recede due to effective planning.

WRECK SITES

To be considered for inclusion on the Register, wrecks must be designated as protected wreck sites on the National Heritage List for England.

Wreck sites are assessed based on their condition and vulnerability, the trend in their condition, and their likely future vulnerability.

Wrecks are considered to be at risk if there is a significant likelihood of loss or further loss of historical, archaeological or artistic significance from it within the foreseeable future.

Wrecks are vulnerable to both environmental and human impacts. Risks that contribute to inclusion on the Register range from unauthorised access to erosion and fishing damage. The monitoring process ensures that the significance of the site is identified and maintained.

Wrecks are removed from the Register once an appropriate management and monitoring regime is operational.

CONSERVATION AREAS

Once a year Historic England asks every local authority in England to consider the state of its conservation areas and fill in (and update as appropriate) risk assessment questionnaires for those that cause concern or are believed to no longer be at risk.

Conservation areas that are deteriorating or are in very bad or poor condition and not expected to

change significantly in the next three years are defined as being at risk.

Categories for condition, vulnerability and trend are included for each conservation area on the Heritage at Risk Register.

The approach taken to assess conservation areas at risk has been refined since the first survey in 2008/2009. Conservation areas identified as at risk in 2009 but not reassessed since using the revised methodology are included on the Register but with limited information.

Conservation area entries are removed from the Register once issues have been identified, plans put in place to address them, and positive progress is being made.

Key Heritage at Risk Statistics for North East & Yorkshire 2023

There are 785 entries on the HAR Register for 2023 in the North East & Yorkshire, 2 more than on the previous Register for 2022.

BUILDINGS AND STRUCTURES

- Of the 22,519 grade I and II* listed buildings and structures (excluding places of worship) in England, 765 (3.4%) are on the Register. Of the 2,535 grade I and II* listed secular buildings and structures in the North East & Yorkshire, I I 4 (4.5%) are on the Register. The North East & Yorkshire also has 2 grade I or II* listed secular buildings on the Register which form part of a listed place of worship but are in secular use.
- In addition to this, of the 3,992 scheduled monuments in the North East & Yorkshire, 58 (1.5%) are on the Register assessed as structural scheduled monuments (i.e. using the buildings or structures methodology).
- 3 building or structure entries (including structural scheduled monuments) have been removed from the previous North East & Yorkshire Register (2022) for positive reasons and one has been added.

PLACES OF WORSHIP

- Of the 14,797 listed places of worship (of all grades) in England, 943 (6.4%) are on the Register. Of the 1,816 listed places of worship in the North East & Yorkshire 81 (4.5%) are on the Register.
- 4 places of worship entries have been removed from the previous North East & Yorkshire Register (2022) for positive reasons and 2 have been added.

ARCHAEOLOGY

- Of the 19,954 scheduled monuments in England, 1,916 (9.6%) are on the Register assessed as archaeology. Of the 3,992 scheduled monuments in the North East & Yorkshire, 430 (10.8%) are on the Register assessed as archaeology.
- 5 archaeology entries have been removed from the previous North East & Yorkshire Register (2022) for positive reasons, and 15 have been added.

PARKS AND GARDENS

- Of the 1,701 registered parks and gardens in England 104 (6.1%) are on the Register. Of the 182 registered parks and gardens in the North East & Yorkshire, 16 (8.8%) are on the Register.
- 2 parks and gardens entries have been removed for positive reasons and one has been added to the previous North East & Yorkshire Register (2022).

BATTLEFIELDS

- Of the 47 registered battlefields in England, 3 (6.4%) are on the Register. Of the 13 registered battlefields in the North East & Yorkshire, 3 (23.1%) are on the Register.
- No battlefields entries have been removed for positive reasons or added to the previous North East & Yorkshire Register (2022).

WRECK SITES

• Of the 57 protected wreck sites around England's coast, 4 (7.0%) are on the Register. None of the 3 protected wreck sites in the North East & Yorkshire are on the Register.

CONSERVATION AREAS

- Of the 9,907 conservation areas in England, 483
 (4.9%) are on the Register. Of the 1,189
 conservation areas in North East & Yorkshire 81
 (6.8%) are on the Register.
- 4 conservation areas have been removed from the previous North East & Yorkshire Register (2022) for positive reasons and one has been added.

HISTORIC ENGLAND FUNDING

• £1.41 million in grant was spent on 18 entries (including conservation areas) on the North East & Yorkshire Register during 2022/23. (This figure includes funding for Heritage Action Zones and for Partnership Schemes in Conservation Areas. It does not include regional capacity building grants or funding for High Street Heritage Action Zones.)

Risk assessments of heritage assets are based on the nature of the site. Buildings and structures include structural scheduled monuments and listed buildings (excluding listed places of worship); archaeology assessments include earthworks and buried archaeology. Please note that some sites may have more than one entry under different risk assessment methodologies, for example if a site has more than one listing for its different elements or if it consists of both buried and structural remains.

2023 HAR data as at 4pm 29 June 2023 2022 HAR data as at 11am 11 July 2022

Key to the entries

The Register includes the following risk assessment types:

- Building or structure (for grade I and II* listed Buildings, grade II listed buildings in London and structural scheduled monuments)
- Place of worship (for grade I, II* and II listed buildings)
- Archaeology (for scheduled monuments earthworks and buried archaeology)
- Park and garden (for Registered parks and gardens)
- Battlefield (for Registered battlefields)
- Wreck site (for Protected wreck sites)
- Conservation area (for conservation areas)

(Please note not all assessment types appear in each of the regional registers.)

ORDER OF ENTRIES

Please refer to the 'Contents' page to see the order that the Planning Authorities are presented in.

Please note that Unitary Authorities are ordered under their own names and may not appear in the same section as the other planning authorities in their ceremonial (or former) county.

Sites that straddle more than one local planning authority are included under the lead authority.

Within each planning authority, entries are grouped by risk assessment type in the following order:

- Buildings or structures
- Places of worship
- Archaeology
- Parks and gardens
- Battlefields
- Wreck sites
- Conservation areas

Within each risk assessment type, entries are ordered alphabetically by parish, locality and street/site name (except for conservation areas and protected wreck sites which are ordered by site name only).

DESIGNATION/LISTING

The principal designation/listing type is noted for each entry:

- Listed Building (LB) grade I, II* or II
- Scheduled Monument (SM)
- Registered Park and Garden (RPG) grade I, II* or II
- Registered Battlefield (RB)
- Protected Wreck Site (PWS)
- Conservation Area (CA)

Any other listing types that also apply to the site are also noted (e.g. location within a World Heritage Site (WHS); where a LB or SM is sited within a CA or RPG; or where a CA contains many LBs or SMs).

If an entry is dual designated on the National Heritage List for England (i.e. it is both a listed building and a scheduled monument) the two designations will be joined with an 'and' (e.g. 'Scheduled Monument and Listed Building grade I').

The National Heritage List Entry Number is included for all entries (except conservation areas). If a site has dual list entries, all relevant List Entry Numbers are noted.

CONDITION

For buildings (including places of worship), condition is graded as: 'very bad', 'poor', 'fair' and 'good'.

For sites that cover areas (scheduled monuments – archaeology assessments, parks and gardens, battlefields and wreck sites) one overall condition category is recorded. The category may relate only to the part of the site or monument that is at risk and not the whole site:

- extensive significant problems
- generally unsatisfactory with major localised problems
- generally satisfactory but with significant localised problems
- generally satisfactory but with minor localised problems
- optimal
- unknown (noted for a number of scheduled monuments that are below-ground and where their condition cannot be established)

For conservation areas, condition is categorised as: 'very bad', 'poor', 'fair' and 'optimal'.

If a site has suffered from heritage crime it is noted in the summary. Heritage crime is defined as any offence which harms the heritage asset or its setting and includes arson, graffiti, lead theft and vandalism.

OCCUPANCY/USE

For buildings (excluding places of worship) that can be occupied or have a use, the main vulnerability is vacancy or under-use.

Occupancy (or use) is noted as follows:

- vacant (or not in use)
- part occupied (part in use)
- occupied (in use)
- unknown
- not applicable (for structural scheduled monuments)

VULNERABILITY

Principal vulnerability is noted for archaeology assessments and may relate only to the part of the site that is at risk:

- animal burrowing
- arable ploughing
- coastal erosion
- collapse
- deterioration in need of management
- scrub/tree growth
- visitor erosion

For parks and gardens, battlefields, wreck sites and conservation areas, vulnerability is noted as 'high', 'medium' or 'low'.

PRIORITY CATEGORY

Priority for action is assessed on a scale of A to F, where 'A' is the highest priority for a site which is deteriorating rapidly with no solution to secure its future, and 'F' is the lowest priority.

For buildings and structures and places of worship the following priority categories are used as an indication of trend and as a means of prioritising action:

- A Immediate risk of further rapid deterioration or loss of fabric; no solution agreed
- B Immediate risk of further rapid deterioration or loss of fabric; solution agreed but not yet implemented
- C Slow decay; no solution agreed
- D Slow decay; solution agreed but not yet implemented
- E Under repair or in fair to good repair, but no user identified; or under threat of vacancy with no obvious new user (applicable only to buildings capable of beneficial use)
- F Repair scheme in progress and (where applicable) end use or user identified; or functionally redundant buildings with new use agreed but not yet implemented

For battlefields and wreck sites the following priority categories are used as a means of prioritising action:

- A No action/strategy identified or agreed (where trend is declining or unknown)
- B Action/strategy agreed but not yet implemented (where trend is declining or unknown)
- C No action/strategy identified or agreed (where trend is stable or improving)
- D Action/strategy agreed but not yet implemented (where trend is stable or improving)
- E Monitoring as appropriate (any trend)
- F Action implemented/strategy underway/scheme in progress (any trend)

The priority category for the previous year for the entry is given in brackets, otherwise 'New entry' is noted.

'New entry – re-assessed' indicates an existing site on the Register that has been re-assessed using a different risk assessment methodology and is included on this year's Register under the new assessment type.

TREND

Trend for archaeology entries, parks and gardens, battlefields and wreck sites may relate only to the part of the site that is at risk and is categorised as:

- declining
- stable
- improving
- unknown

For conservation areas trend is categorised as:

- deteriorating
- deteriorating significantly
- no significant change
- improving
- improving significantly
- unknown

OWNERSHIP

A principal ownership category is given for each entry, and if sites are in divided ownership, a 'multiple' ownership category is noted.

CONTACT

This is the member of the Historic England local team who acts as a first point of contact for the case, and to whom enquiries should be addressed.

For conservation areas, the contact is the conservation/planning officer at the relevant local planning authority (indicated by 'LPA').

ABBREVIATIONS

CA Conservation Area HE Historic England

NLHF National Lottery Heritage Fund

LB Listed Building

LPA Local Planning Authority

NP National Park

PWS Protected Wreck Site RB Registered Battlefield

RPG Registered Park and Garden

SM Scheduled Monument UA Unitary Authority

WHS World Heritage Site

Entries on the Register by local planning authority

Local planning authority	Building and structure entries	Place of worship entries	Archaeology entries	Park and garden entries	Battlefield entries	Wreck site entries	Conservation area entries
COUNTY DURHAM (UA)	1		I	1			
County Durham (UA)	22	4	19	I	0	0	5
NORTHUMBERLAND (UA)	1		ı	T.	l .		
Northumberland (UA)	28	3	66	2	0	0	5
NORTHUMBERLAND (NP)	1	1	ı	T.	1		
Northumberland (NP)	0	0	32	0	0	0	0
TEES VALLEY		1		I			
Darlington (UA)	2	I	0		0	0	2
Hartlepool (UA)	0	2	2		0	0	4
Middlesbrough (UA)	0	0	0	_	0	0	2
North York Moors (NP)	0	0	I	0	0	0	0
Redcar and Cleveland (UA)	4	I	4	I	0	0	2
Stockton-on-Tees (UA)	2	0	0	0	0	0	0
TYNE AND WEAR		l		T			
Gateshead	4	l	3	0	0	0	1
Newcastle upon Tyne	5	6	2	2	0	0	0
Northumberland (UA) / Newcastle upon Tyne [†]	0	0	I	0	0	0	0
Newcastle upon Tyne / Gateshead [†]	0	0	0	0	I	0	0
North Tyneside	0	I	0	0	0	0	2
South Tyneside	1	2	0	0	0	0	3
Sunderland	2	3	I	0	0	0	3
Sunderland / Gateshead [†]	<u> </u>	0	0	0	0	0	0
EAST RIDING OF YORKSHIP	RE (UA)	I		1			
East Riding of Yorkshire (UA)	4	7	90	2	0	0	2
KINGSTON UPON HULL, C	ITY OF (UA)	l		1			
Kingston upon Hull, City of (UA)	0	0	0	0	0	0	2
NORTH YORKSHIRE COUN	ICIL (UA)						
North Yorkshire Council (UA)	27	9	110	3	I	0	8
NORTH YORK MOORS (NP)			1			
North York Moors (NP)	4	0	38	0	0	0	0
YORKSHIRE DALES (NP)		1	1	1			
Yorkshire Dales (NP)	7	I	9	0	0	0	3
SOUTH YORKSHIRE	I	I		I			
Barnsley	5	2	4	I	0	0	<u> </u>
Barnsley / Rotherham [†]	0	0	I	0	0	0	0
Doncaster	2	7	9		0	0	7
Peak District (NP)	0	0	3	0	0	0	0
Rotherham	4	0	7	0	0	0	3
Sheffield	7	4	6	I	0	0	3
WEST YORKSHIRE							
Bradford	5	7	2	I	0	0	11
Bradford / Kirklees / Leeds [†]	0	0	0	0	I	0	0
Calderdale	12	5	5	0	0	0	2
Kirklees	8	9	3	0	0	0	4
Leeds	- 11	4	5	2	0	0	5
Leeds / North Yorkshire Council (UA)†	0	0	2	0	0	0	0
Wakefield	6	I	5	0	0	0	I
YORK (UA)							
York (UA)	I	I	0	0	0	0	0

Local planning authority	Building and structure entries	Place of worship entries	Archaeology entries	Park and garden entries	Battlefield entries	Wreck site entries	Conservation area entries
TOTAL	174	81	430	16	3	0	81

 $^{^\}dagger$ Sites that cross local planning authority boundaries

COUNTY DURHAM (UA)



© Historic England

SITE NAME:	Brancepeth Castle, Brancepeth
DESIGNATION:	Listed Building grade I, RPG grade II, CA
CONDITION:	Poor
OCCUPANCY:	Part occupied/part in use
PRIORITY CATEGORY:	E (D)
OWNER TYPE:	Private

1159012

Brancepeth Castle is a medieval fortress, greatly enlarged in the C19 by architects John Paterson and (later) Anthony Salvin. It was occupied by the army during World War II and then by glassware makers, J A Joblings. Parts of the building are currently occupied while others are used for events. Urgent repair works were completed in 2018. CRF grants have allowed repairs to sash windows in the Billiard Room and Constable Tower and renewed the roof coverings to the Grand Stair and Entrance Hall, Russell Tower and Junction Rooms. Some roof areas still remain at risk.

Contact: Maria Carballeira 0191 4031650



© Historic England

SITE NAME:	Hedleyhill Colliery coke works, 500 metres south west of Hazlet House, Brandon and Byshottles / Hedleyhope
DESIGNATION:	Scheduled Monument
CONDITION:	Very bad
OCCUPANCY:	N/A
PRIORITY CATEGORY:	A (A)
OWNER TYPE:	Private
LIST ENTRY NUMBER:	1018230

C18-C19 lines of brick-built coke ovens. Many bricks have been dislodged by livestock sheltering within the ovens. Livestock has also eroded the grassy banks between each oven and established tree growth occurs along the entire structure.

Contact: Tom Gledhill 0191 4031623



© Historic England

SITE NAME:	No.4, and castle wall incorporated, North Bailey, City of Durham
DESIGNATION:	Listed Building grade II*, CA
CONDITION:	Poor
OCCUPANCY:	Occupied/in use
PRIORITY CATEGORY:	B (B)
OWNER TYPE:	Charity (non-heritage)
LIST ENTRY NUMBER:	1121421

The castle walls in this section are of varying periods, from the medieval through to modern repair. The walls are in a poor condition, with open joints, eroding foundations and structural cracks. Management of the walls is impeded by difficulty of access. A Historic England grant towards project development was completed in 2019 and a detailed scheme for repair has been prepared. Funding for repairs currently being sought.

Contact: Sara Rushton 0191 4031642



© Historic England

SITE NAME:	Durham Prison Officers' Club, ('The Tithe Barn'), Hallgarth Street, Durham, City of Durham
DESIGNATION:	Listed Building grade II*, CA
CONDITION:	Fair
OCCUPANCY:	Occupied/in use
PRIORITY CATEGORY:	D (D)
OWNER TYPE:	Government or agency
LIST ENTRY NUMBER:	1120616

C15 granary building, erroneously known as 'The Tithe Barn', forming part of an important group of medieval farm buildings. The building lies outside the secure perimeter of the adjoining prison and is used as part of the Prison Officers' Club. The roof, stonework and close-studded upper floor require attention. Repointing of the barn has been completed but further works are required, particularly to the granary.

Contact: Maria Carballeira 0191 4031650

PRIORITY CATEGORIES

- A Immediate risk of further rapid deterioration or loss of fabric; no solution agreed.
- solution agreed.

 B Immediate risk of further rapid deterioration or loss of fabric; solution agreed but not yet implemented.
- C Slow decay; no solution agreed.
- Slow decay; solution agreed but F not yet implemented.
- E Under repair or in fair to good repair, but no user identified; or under threat of vacancy with no obvious new user (applicable only to buildings capable of beneficial use).
- Repair scheme in progress and (where applicable) end use or user identified; or functionally redundant buildings with new use agreed but not yet implemented.

NOTE Last year's priority category is shown in brackets (otherwise, New Entry is noted).

ABBREVIATIONS

ABBREVIATIONS

CA Conservation Area
Listed Building
LPA Local Planning Authority
NP National Park
RPG Registered Park and Garden
SM Scheduled Monument
UA Unitary Authority
WHS World Heritage Site

I

LIST ENTRY NUMBER:



© Historic England

SITE NAME: Prebends Bridge, Durham and Framwellgate, City of Durham Scheduled Monument and Listed DESIGNATION: Building grade I, CA, WHS CONDITION: OCCUPANCY: Occupied/in use PRIORITY CATEGORY: C (C) OWNER TYPE:

Religious organisation

1002337 and 1121354

Bridge over the River Wear designed in 1772-8 by George Nicholson for the Dean and Chapter of Durham Cathedral. A programme of remedial works, part-funded by Historic England, was completed in 2011-12. Consent for repair of flagstones and kerbing and investigation of drainage issues was granted in June 2023. Part of balustrade protected by Heras fencing still awaits a repair strategy.

Contact: Lee McFarlane 0191 4031659



Niven Architects

SITE NAME:	Castle Wall, behind 3, North Bailey, Durham and Framwellgate, City of Durham
DESIGNATION:	Listed Building grade I, CA
CONDITION:	Very bad
OCCUPANCY:	N/A
PRIORITY CATEGORY:	B (B)
OWNER TYPE:	Charity (non-heritage)

1322845

C12 castle wall with base of angle tower. Consists of coursed squared sandstone. Suffering from progressive collapse of wall face and the core requires urgent attention to avoid further substantial failure. A Historic England grant towards project development was completed in 2019 and a detailed scheme for repair has been prepared. Funding for repairs currently being sought.

Contact: Sara Rushton 0191 4031642



© Historic England

SITE NAME:	Coke ovens at Inkerman Farm, Cornsay / Tow Law
DESIGNATION:	Scheduled Monument
CONDITION:	Poor
OCCUPANCY:	N/A
PRIORITY CATEGORY:	C (C)
OWNER TYPE:	Private
LIST ENTRY NUMBER:	1018228

Post-medieval beehive coke ovens. The management of the site was reviewed in 1998 with the involvement of Tow Law Town Council, which had a local heritage initiative. Historic England grant-aided the consolidation works, excavation and recording of finds. The initial repair programme is complete and half of the site is now open to the public. However, consolidation of the rest of the site is still required.

Contact: Tom Gledhill 0191 4031623



© Historic England

SITE NAME:	Church, 50 metres north east of Croxdale Hall, Croxdale Hall, Croxdale and Hett
DESIGNATION:	Scheduled Monument and Listed Buildings - I grade I; I grade II, RPG grade II*, CA
CONDITION:	Fair
OCCUPANCY:	Vacant/not in use
PRIORITY CATEGORY:	D (D)

Medieval former church with nave dating back to late C11 and chancel to late C12, on the Croxdale Estate. Altered in later centuries but Norman south doorway contains the original door with iron hinges. Planning approval was granted in 2021 for change of use to a civil wedding venue and repair works were undertaken with a grant from the Covid-19 Emergency Heritage at Risk Response Fund (roof abutments; masonry repair; lime washing and repairs to the ceiling). There are still unresolved damp issues currently being investigated.

Private LIST ENTRY NUMBER: 1019820 and 1120740; 1120741

OWNER TYPE:

Contact: Maria Carballeira 0191 4031650



© Historic England

SITE NAME:	Ushaw Home Farm, main block and wall attached, Esh
DESIGNATION:	Listed Building grade II*
CONDITION:	Poor
OCCUPANCY:	Vacant/not in use
PRIORITY CATEGORY:	A (A)
OWNER TYPE:	Charity (non-heritage)
LIST ENTRY NUMBER:	1185963

Part of a planned farm, constructed 1851-2 to designs by Joseph Hansom. Of three storeys, the main range is built into the bankside so that the lower two floors have ground level access. Two attached side wings and a projecting central bay create an E-shaped plan. Many original internal features survive. There is general deterioration to most external elements, including missing or displaced verge stones to some gable ends, defective rainwater goods and cracking to masonry walls. Many areas of slipped or displaced roof slates are allowing the ingress of rainwater.

Contact: Maria Carballeira 0191 4031650

PRIORITY CATEGORIES

- Immediate risk of further rapid deterioration or loss of fabric; no
- solution agreed. Immediate risk of further rapid deterioration or loss of fabric: solution agreed but not yet implemented.
- Slow decay; no solution agreed.
- Slow decay; solution agreed but not yet implemented.
- Under repair or in fair to good repair, but no user identified; or under threat of vacancy with no obvious new user (applicable only to buildings capable of beneficial
- Repair scheme in progress and (where applicable) end use or user identified; or functionally redundant buildings with new use agreed but not yet implemented.

Last year's priority category is shown in brackets (otherwise. New Entry is noted).

ABBREVIATIONS Conservation Area Listed Building Local Planning Authority National Park I PA ΝP Registered Park and Garden Scheduled Monument RPG Unitary Authority World Heritage Site

OWNER TYPE:

LIST ENTRY NUMBER:

LIST ENTRY NUMBER:

LIST ENTRY NUMBER:

SITE NAME:



© Historic England

SITE NAME:	Former Junior Seminary Chapel of St Aloysius, Ushaw College, Ushaw, Esh
DESIGNATION:	Listed Building grade II*
CONDITION:	Very bad
OCCUPANCY:	Vacant/not in use
PRIORITY CATEGORY:	A (A)

1299434

Charity (non-heritage)

Former Roman Catholic junior seminary chapel of 1857-9 by Edward W Pugin in the Gothic Revival style. Temporary urgent repairs were undertaken at the end of 2015 to stop significant water ingress caused by heritage crime. Discussions are in progress to define an economically viable strategy for the site as a whole and to ensure the early completion of a substantive phase of permanent repairs to the chapel.

Contact: Maria Carballeira 0191 4031650

Contact: Tom Gledhill 0191 4031623

SITE NAME:	Medieval chapel at Harbour House Farm, Plawsworth, Kimblesworth and Plawsworth
DESIGNATION:	Scheduled Monument and Listed Building grade II
CONDITION:	Poor
OCCUPANCY:	N/A
PRIORITY CATEGORY:	C (C)
OWNER TYPE:	Private
LIST ENTRY NUMBER:	1002325 and 1120959

Former chapel. A rare survival of a private manorial chapel dating to the C13-C14. A buttress was built in 2008 to support the leaning southern wall; however, further consolidation and repointing work is required.



© Historic England

SITE NAME:	Lamb Bridge, Lambton Park, North Lodge / Bournmoor
DESIGNATION:	Listed Building grade II*, RPG grade II
CONDITION:	Poor
OCCUPANCY:	N/A
PRIORITY CATEGORY:	D (B)
OWNER TYPE:	Private

Ashlar sandstone bridge over the River Wear. Built in 1819 by Ignatius Bonomi for John Lambton, first Earl of Durham. The bridge has structural distortions that are causing concern about its stability. Some works have been undertaken, including on-going structural monitoring. A substantive repair programme has yet to be undertaken but options are now being explored to help secure the long-term future of the various historic buildings and structures on the estate.

1120952 Contact: Maria Carballeira 0191 4031650



© Historic England

	Rokeby
DESIGNATION:	Listed Building grade II*, RPG grade II*
CONDITION:	Fair
OCCUPANCY:	Part occupied/part in use
PRIORITY CATEGORY:	C (C)
OWNER TYPE:	Private

1121673

Church of St Mary, Rokeby,

Former parish church, consecrated in 1778 with the chancel added in 1877. It stands on high ground within Rokeby Park (Registered grade II*) and just 30 metres from the A66. The building has been subject to multiple instances of heritage crime leading to water ingress issues, which have now been resolved for the short-term.

© Historic England

SITE NAME:	Gateway, Mortham Tower, Rokeby
DESIGNATION:	Listed Building grade I, RPG grade II*
CONDITION:	Poor
OCCUPANCY:	N/A
PRIORITY CATEGORY:	C (C)
OWNER TYPE:	Private

Late medieval gateway to grade I medieval fortified manor house, set within landscaped Rokeby Park (Registered grade II*). There is structural movement in the gateway. A support scaffold has been installed due to safety concerns. The flanking courtyard walls are also showing signs of deterioration with some invasive plant growth.

Contact: Maria Carballeira 0191 4031650

LIST ENTRY NUMBER: 1160832 Contact: Maria Carballeira 0191 4031650

PRIORITY CATEGORIES

- A Immediate risk of further rapid deterioration or loss of fabric; no solution agreed.
- solution agreed.

 B Immediate risk of further rapid deterioration or loss of fabric; solution agreed but not yet implemented.
- C Slow decay; no solution agreed.
- D Slow decay; solution agreed but F not yet implemented.
- E Under repair or in fair to good repair, but no user identified; or under threat of vacancy with no obvious new user (applicable only to buildings capable of beneficial use).
- Repair scheme in progress and (where applicable) end use or user identified; or functionally redundant buildings with new use agreed but not yet implemented.

NOTE Last year's priority category is shown in brackets (otherwise, New Entry is noted).

ABBREVIATIONS CA Conservation Area LB Listed Building LPA Local Planning Authority NP National Park RPG Registered Park and Garden SM Scheduled Monument UA Unitary Authority WHS World Heritage Site



© Historic England

SITE NAME:	Coal Drops, 110 metres east of Soho Engine Shed, Soho, Shildon
DESIGNATION:	Listed Building grade II*, CA
CONDITION:	Fair
OCCUPANCY:	N/A
PRIORITY CATEGORY:	F (F)

OWNER TYPE: Local authority

F (F)

LIST ENTRY NUMBER: 1160320

Built 1846, a very early, rarely surviving, facility for refuelling steam locomotives. It might originally have operated entirely using gravity, potentially influencing the design of mid-C19 coal staithes and later marshalling yards where gravity was also used in place of shunting with horses or locomotives. Built for the pioneering and internationally influential Stockton & Darlington Railway. The Coal Drops have suffered from structural movement and the stonework is eroded and open-jointed. Repairs are being carried out by Durham County Council, supported by a Levelling-Up Grant.

Contact: Giles Proctor 01904 601981



© Historic England Archive

SITE NAME:	Sherburn House Bridge, Shincliffe
DESIGNATION:	Scheduled Monument, CA
CONDITION:	Very bad
OCCUPANCY:	N/A
PRIORITY CATEGORY:	A (A)
OWNER TYPE:	Private

1002341

Medieval stone bridge dating from 1335 but upper part rebuilt at unknown later date. Tree growth and water ingress has started to push out masonry, as evidenced by pronounced gaps running throughout the structure. Drainage channels empty adjacent to the bridge abutments and this compounds the ongoing erosion.

Contact: Tom Gledhill 0191 4031623



SITE NAME: DESIGNATION: CONDITION: OCCUPANCY:

SITE NAME:

LIST ENTRY NUMBER:

Brandon Walls lead mine, Stanhope Scheduled Monument Poor Vacant/not in use C (C) Private

Mid-C19 lead mining complex situated on the east bank of the Rookhope Burn. The site was abandoned around 1903 and some elements of the complex are now in need of conservation action.

© Historic England

PRIORITY CATEGORY: OWNER TYPE: LIST ENTRY NUMBER: 1015831

Contact: Tom Gledhill 0191 4031623



© Historic England

	Greenlaws, Daddry Shield, Stanhope
DESIGNATION:	Scheduled Monument and Listed Buildings - 6 grade II
CONDITION:	Very bad
OCCUPANCY:	N/A
PRIORITY CATEGORY:	A (A)
OWNER TYPE:	Private

Middle Level lead mine,

C18 and C19 lead mine suffering from extensive flood damage and erosion problems. A Conservation Management Plan has been prepared. Funding to deliver the necessary repair works has yet to be identified.

LIST ENTRY NUMBER

1015828 and 1231495; 1231496; 1231634; 1231675; 1278086; 1278087

Contact: Tom Gledhill 0191 4031623



© Historic England

SITE NAME:	Westgate Primitive Methodist Chapel, Westgate, Stanhope
DESIGNATION:	Listed Building grade II*, CA
CONDITION:	Fair
OCCUPANCY:	Vacant/not in use
PRIORITY CATEGORY:	C (E)
OWNER TYPE:	Charity (heritage)
LIST ENTRY NUMBER:	1232510

Former Primitive Methodist chapel, with attached schoolroom, constructed in 1871 to the design of George Race Junior & Atkinson, incorporating parts of an earlier C19 chapel. Investigative works and urgent repairs, part-funded by Historic England, were completed in 2013. An updated condition assessment and conservation statement have been prepared to help inform a management plan. Urgent roof repairs were carried out in 2017 with funding from Historic England. Recent storm damage has highlighted challenges with the monitoring and maintenance regime. There is currently no viable use identified.

Contact: Tom Gledhill 0191 4031623

PRIORITY CATEGORIES

- Immediate risk of further rapid deterioration or loss of fabric; no
- solution agreed. Immediate risk of further rapid deterioration or loss of fabric; solution agreed but not yet implemented.
- Slow decay; no solution agreed.
- Slow decay; solution agreed but F not yet implemented.
- Under repair or in fair to good repair, but no user identified; or under threat of vacancy with no obvious new user (applicable only to buildings capable of beneficial
- Repair scheme in progress and (where applicable) end use or user identified; or functionally redundant buildings with new use agreed but not yet implemented.

Last year's priority category is shown in brackets (otherwise,

New Entry is noted).

ABBREVIATIONS

Conservation Area Listed Building Local Planning Authority National Park I PA ΝP Registered Park and Garden Scheduled Monument RPG Unitary Authority World Heritage Site

OWNER TYPE:

LIST ENTRY NUMBER:



© Historic England Archive

SITE NAME:	Clock Tower, Windlestone Hall, Windlestone Park, Windlestone
DESIGNATION:	Listed Building grade II*, RPG grade II, CA
CONDITION:	Poor
OCCUPANCY:	N/A
PRIORITY CATEGORY:	D (C)

Private

1160369

Early C19 clock tower and stables gateway by Ignatius Bonomi. The cupola was repaired with a Historic England grant in 1989, but stonework repairs and general maintenance are now needed. The clock faces have been removed.

Contact: Martin Lowe 0191 4031653

2	

© Historic England

SITE NAME:	Windlestone Hall, Windlestone Park, Windlestone
DESIGNATION:	Listed Building grade II*, RPG grade II, CA
CONDITION:	Poor
OCCUPANCY:	Part occupied/part in use
PRIORITY CATEGORY:	F (F)

OWNER TYPE: Private
LIST ENTRY NUMBER: 1160327

LIST ENTRY NUMBER:

Large house, circa 1835, by Ignatius Bonomi for Sir Robert Johnson Eden. Surrounded by gardens and parkland and a cluster of estate buildings, including stables. Roof repairs undertaken and further repair underway with an end use identified.

Contact: Martin Lowe 0191 4031653



© Historic England Archive

Harperley Working Camp, World War II Prisoner of War camp at Craigside, Wolsingham
Scheduled Monument
Very bad
Part occupied/part in use
A (A)
Private

1020730

A very rare surviving example of a World War II Prisoner of War camp. Used by both German and Italian prisoners of war. 85% of original buildings are in roofed condition and wall paintings and internal fittings have also survived. Following a series of investigative surveys, a programme of conservation works, funded by Historic England, commenced in 2011. A second phase of work to the canteen and theatre was completed in 2013. Discussions continue with the owner to agree a programme of work to maintain the site subject to agreeing details and securing funding.

Contact: Lee McFarlane 0191 4031659



© Historic England

SITE NAME:	Christ Church, Church Street, Consett
DESIGNATION:	Listed Place of Worship grade II
CONDITION:	Poor
PRIORITY CATEGORY:	B (B)
OWNER TYPE:	Religious organisation
LIST ENTRY NUMBER:	1242728

Christ Church was built in 1866 in a distinctive neo-Norman style. It has a squat west tower and semicircular chancel. The tower is in need of a comprehensive programme of repairs due to open cracks, voids and eroded pointing.

Contact: Maria Carballeira 0191 4031650



© Historic England

SITE NAME:	Church of St Ives, Leadgate, Consett
DESIGNATION:	Listed Place of Worship grade II
CONDITION:	Very bad
PRIORITY CATEGORY:	B (B)
OWNER TYPE:	Religious organisation
LIST ENTRY NILIMBER:	1240559

A large stone church of 1865-8 by the architect, Charles Hodgson Fowler. Roofing works were completed in 2017 with a Listed Places of Worship Roof Repairs Grant. There is structural movement at the east end of the building, together with open joints and deep pockets of stone erosion to other areas of external walling. Investigatory works have been undertaken and funding options are being explored for urgent repairs.

Contact: Maria Carballeira 0191 4031650

PRIORITY CATEGORIES

- A Immediate risk of further rapid deterioration or loss of fabric; no
- solution agreed.

 B Immediate risk of further rapid deterioration or loss of fabric; solution agreed but not yet implemented.
- C Slow decay; no solution agreed.
- Slow decay; solution agreed but F not yet implemented.

 F. Under repair on in fair to good.
- E Under repair or in fair to good repair, but no user identified; or under threat of vacancy with no obvious new user (applicable only to buildings capable of beneficial use).
- Repair scheme in progress and (where applicable) end use or user identified; or functionally redundant buildings with new use agreed but not yet implemented.

NOTE Last year's priority category is shown in brackets (otherwise, New Entry is noted).

ABBREVIATIONS CA Conservation Area LB Listed Building LPA Local Planning Authority NP National Park RPG Registered Park and Garden SM Scheduled Monument UA Unitary Authority WHS World Heritage Site



© Historic England

© Historic England

SITE NAME:	Church of St Anne, Market Place, Bishop Auckland
DESIGNATION:	Listed Place of Worship grade II, CA
CONDITION:	Poor
PRIORITY CATEGORY:	A (C)
OWNER TYPE:	Religious organisation

1292201

Church of 1846-8 by William Thompson, on the site of a medieval chapel. Tall aisled nave with clerestory windows, gabled south porch and distinctive west belfry. Chancel with organ chamber and vestry. A first phase of repairs to the north roof slopes was completed in 2015 with funding from the National Lottery Heritage Fund and Historic England. Urgent repairs are required to the south roof slopes and high-level masonry. An Energy Needs Assessment and Options Appraisal have been completed with grant funding from Durham County Council and Historic England.

Contact: Maria Carballeira 0191 4031650

	N.	RAI
1 1 3		

SITE NAME:	Church of St Mary, Town End, Middleton in Teesdale
DESIGNATION:	Listed Place of Worship grade II, CA
CONDITION:	Poor
PRIORITY CATEGORY:	C (C)
OWNER TYPE:	Religious organisation
LIST ENTRY NUMBER:	1322768

The present church was built in 1878 on the site of an earlier building. Repair works to defective gutters and downpipes, together with leaking gable coping stones and other roof details, were completed in 2018 to stop water ingress into the fabric. Internal lighting has been renewed but redecoration has not been completed due to the discovery of a major outbreak of dry rot to the floor. Discussions are underway to agree a repair and use strategy that will guarantee the long-term future of the building; funding options are being explored.

Contact: Maria Carballeira 0191 4031650

SITE NAME:	Derwentcote steel cementation furnace, iron finer	y forge and drift co	al mine
DESIGNATION:	Scheduled Monument, LB grade I	LIST ENTRY NUMBER:	1015522
CONDITION:	Generally unsatisfactory with major localised problems	TREND:	Stable
PRINCIPAL VULNERABILITY:	Collapse	NEW ENTRY?:	No
OWNER TYPE:	English Heritage	CONTACT:	Tom Gledhill 0191 4031623
SITE NAME:	Barnard Castle: ringwork, shell keep castle, chapel	and dovecote, Barr	nard Castle
DESIGNATION:	Scheduled Monument, 2 LBs, CA	LIST ENTRY NUMBER:	1007505
CONDITION:	Generally satisfactory but with significant localised problems	TREND:	Declining
PRINCIPAL VULNERABILITY:	Deterioration - in need of management	NEW ENTRY?:	No
OWNER TYPE:	Private, multiple owners	CONTACT:	Tom Gledhill 0191 4031623
SITE NAME:	Ring cairn 350 metres east of Haythwaite, Barningh	nam Moor, Barningl	nam
DESIGNATION:	Scheduled Monument	LIST ENTRY NUMBER:	1017424
CONDITION:	Generally unsatisfactory with major localised problems	TREND:	Declining
PRINCIPAL VULNERABILITY:	Bracken	NEW ENTRY?:	No
OWNER TYPE:	Private	CONTACT:	Tom Gledhill 0191 4031623
SITE NAME:	Grange and chapel, Bear Park, Bearpark		
DESIGNATION:	Scheduled Monument, LB grade II	LIST ENTRY NUMBER:	1002346
CONDITION:	Generally satisfactory but with significant localised problems	TREND:	Declining
PRINCIPAL VULNERABILITY:	Vandalism	NEW ENTRY?:	No
OWNER TYPE:	Local authority	CONTACT:	Tom Gledhill 0191 4031623

PRIORITY CATEGORIES

- Immediate risk of further rapid deterioration or loss of fabric; no
- solution agreed. Immediate risk of further rapid deterioration or loss of fabric; solution agreed but not yet implemented.
- C Slow decay; no solution agreed.
- Slow decay; solution agreed but F not yet implemented.
- Under repair or in fair to good repair, but no user identified; or under threat of vacancy with no obvious new user (applicable only to buildings capable of beneficial
- Repair scheme in progress and (where applicable) end use or user identified; or functionally redundant buildings with new use agreed but not yet implemented.

Last year's priority category is shown in brackets (otherwise, New Entry is noted).

ABBREVIATIONS

Conservation Area Listed Building Local Planning Authority National Park LPA ΝP RPG Registered Park and Garden Scheduled Monument Unitary Authority World Heritage Site

SITE NAME:	Stockton & Darlington Railway: Etherley Inclines, Su	ımmit And Upper	Sections, Etherley
DESIGNATION:	Scheduled Monument	LIST ENTRY NUMBER:	1480892
CONDITION:	Generally unsatisfactory with major localised problems	TREND:	Improving
PRINCIPAL VULNERABILITY:	Scrub/tree growth	NEW ENTRY?:	Yes
OWNER TYPE:	Mixed, multiple owners	CONTACT:	Lee McFarlane 0191 4031659
SITE NAME:	Stockton & Darlington Railway: Lower Section Of T	The Southern Ethe	rley Incline, Etherley
DESIGNATION:	Scheduled Monument	LIST ENTRY NUMBER:	1480894
CONDITION:	Extensive significant problems	TREND:	Improving
PRINCIPAL VULNERABILITY:	Collapse	NEW ENTRY?:	Yes
OWNER TYPE:	Mixed, multiple owners	CONTACT:	Lee McFarlane 0191 4031659
SITE NAME:	Stockton & Darlington Railway: Belts Gill embankm	ent, lower part of	the northern Etherley Incline, Etherle
DESIGNATION:	Scheduled Monument and Listed Buildings - 2 grade II, part in CA	LIST ENTRY NUMBER:	1002315 and 1159141; 1160402
CONDITION:	Generally satisfactory but with significant localised problems	TREND:	Improving
PRINCIPAL VULNERABILITY:	Scrub/tree growth	NEW ENTRY?:	No
OWNER TYPE:	Mixed, multiple owners	CONTACT:	Lee McFarlane 0191 4031659
SITE NAME:	Stockton & Darlington Railway: Route Alongside Th	ne River Gaunless,	Etherley / West Auckland
DESIGNATION:	Scheduled Monument	LIST ENTRY NUMBER:	1480897
CONDITION:	Extensive significant problems	TREND:	Improving
PRINCIPAL VULNERABILITY:	Collapse	NEW ENTRY?:	Yes
OWNER TYPE:	Mixed, multiple owners	CONTACT:	Lee McFarlane 0191 4031659
SITE NAME:	Enclosures and industrial workings on Cockfield Fe Cockfield	ll, Evenwood and B	Barony / Lynesack and Softley /
DESIGNATION:	Scheduled Monument, 2 CAs	LIST ENTRY NUMBER:	1002314
CONDITION:	Generally satisfactory but with significant localised problems	TREND:	Stable
PRINCIPAL VULNERABILITY:	Collapse	NEW ENTRY?:	No
OWNER TYPE:	Mixed, multiple owners	CONTACT:	Lee McFarlane 0191 4031659
SITE NAME:	Roman period native settlement at Calf Holm, imm	ediately west of D	ine Holm Scar, Forest and Frith
DESIGNATION:	Scheduled Monument	LIST ENTRY NUMBER:	1019162
CONDITION:	Generally satisfactory but with significant localised problems	TREND:	Declining
PRINCIPAL VULNERABILITY:	Scrub/tree growth	NEW ENTRY?:	No
OWNER TYPE:	Private	CONTACT:	Tom Gledhill 0191 4031623
SITE NAME:	Roman period native settlement and a bloomery 16	0 metres north we	est of Bleabeck Force, Holwick
DESIGNATION:	Scheduled Monument	LIST ENTRY NUMBER:	1017120
CONDITION:	Generally unsatisfactory with major localised problems	TREND:	Declining
PRINCIPAL VULNERABILITY:	Plant growth	NEW ENTRY?:	No
OWNER TYPE:	Private	CONTACT:	Tom Gledhill 0191 4031623

- C Slow decay; no solution agreed.
- Immediate risk of further rapid deterioration or loss of fabric; no solution agreed. Immediate risk of further rapid deterioration or loss of fabric; solution agreed but not yet implemented.

 D Slow decay; solution agreed but F not yet implemented. Under repair or in fair to good repair, but no user identified; or under threat of vacancy with no obvious new user (applicable only to buildings capable of beneficial list). use).

Repair scheme in progress and (where applicable) end use or user identified; or functionally redundant buildings with new use agreed but not yet implemented.

NOTE Last year's priority category is shown in brackets (otherwise, New Entry is noted).

ABBREVIATIONS

SITE NAME:	Two Romano-British hut circles and three shielings on Holwick Scars, 250 metres south of Hungry Hall, Holwick		
DESIGNATION:	Scheduled Monument	LIST ENTRY NUMBER:	1019455
CONDITION:	Generally satisfactory but with significant localised problems	TREND:	Declining
PRINCIPAL VULNERABILITY:	Bracken	NEW ENTRY?:	No
OWNER TYPE:	Private	CONTACT:	Tom Gledhill 0191 4031623
SITE NAME:	Lanchester Roman fort (Longovicium), Lanchester		
DESIGNATION:	Scheduled Monument	LIST ENTRY NUMBER:	1002361
CONDITION:	Generally satisfactory but with significant localised problems	TREND:	Unknown
PRINCIPAL VULNERABILITY:	Arable ploughing	NEW ENTRY?:	No
OWNER TYPE:	Mixed, multiple owners	CONTACT:	Tom Gledhill 0191 4031623
SITE NAME:	Area of carved bedrock, 120 metres south of The	Rigg, Lartington	
DESIGNATION:	Scheduled Monument	LIST ENTRY NUMBER:	1018253
CONDITION:	Generally unsatisfactory with major localised problems	TREND:	Declining
PRINCIPAL VULNERABILITY:	Natural erosion - extensive	NEW ENTRY?:	No
OWNER TYPE:	Private	CONTACT:	Tom Gledhill 0191 4031623
SITE NAME:	Carved bedrock with cups and grooves, 170 metre	es south east of The	e Rigg, Lartington
DESIGNATION:	Scheduled Monument	LIST ENTRY NUMBER:	1018251
CONDITION:	Generally unsatisfactory with major localised problems	TREND:	Declining
PRINCIPAL VULNERABILITY:	Natural erosion - extensive	NEW ENTRY?:	No
OWNER TYPE:	Private	CONTACT:	Tom Gledhill 0191 4031623
SITE NAME:	Cup, ring and groove-marked rock 170 metres sou	uth west of West L	oups's, Cotherstone Moor, Lartingtor
DESIGNATION:	Scheduled Monument	LIST ENTRY NUMBER:	1016595
CONDITION:	Generally satisfactory but with significant localised problems	TREND:	Stable
PRINCIPAL VULNERABILITY:	Natural erosion - moderate	NEW ENTRY?:	No
OWNER TYPE:	Private	CONTACT:	Tom Gledhill 0191 4031623
SITE NAME:	Four areas of carving on a rock outcrop 200 metres south west of The Rigg, Lartington		
DESIGNATION:	Scheduled Monument	LIST ENTRY NUMBER:	1018250
CONDITION:	Generally unsatisfactory with major localised problems	TREND:	Declining
PRINCIPAL VULNERABILITY:	Natural erosion - extensive	NEW ENTRY?:	No
OWNER TYPE:	Private	CONTACT:	Tom Gledhill 0191 4031623
SITE NAME:	Stockton & Darlington Railway: Brusselton Inclines	, Shildon	
DESIGNATION:	Scheduled Monument	LIST ENTRY NUMBER:	1480914
CONDITION:	Generally satisfactory but with significant localised problems	TREND:	Improving
PRINCIPAL VULNERABILITY:	Collapse	NEW ENTRY?:	Yes
OWNER TYPE:	Mixed, multiple owners	CONTACT:	Lee McFarlane 0191 4031659

- Immediate risk of further rapid deterioration or loss of fabric; no
- solution agreed. Immediate risk of further rapid deterioration or loss of fabric; solution agreed but not yet
- implemented.

 C Slow decay; no solution agreed.
- D Slow decay; solution agreed but not yet implemented.

 E Under repair or in fair to good repair, but no user identified; or under threat of vacancy with no obvious new user (applicable only to buildings capable of beneficial use) use).

Repair scheme in progress and (where applicable) end use or user identified; or functionally redundant buildings with new use agreed but not yet implemented.

NOTE Last year's priority category is shown in brackets (otherwise, New Entry is noted).

SITE NAME:	Park Level lead mine with ore works on Killhope Burn, Stanhope		
DESIGNATION:	Scheduled Monument, 5 LBs	LIST ENTRY NUMBER:	1015853
CONDITION:	Generally satisfactory but with significant localised problems	TREND:	Declining
PRINCIPAL VULNERABILITY:	Deterioration - in need of management	NEW ENTRY?:	No
OWNER TYPE:	Local authority	CONTACT:	Tom Gledhill 0191 4031623



© Historic England

SITE NAME:	Croxdale Hall, Croxdale and Hett / City of Durham
DESIGNATION:	Registered Park and Garden grade II*, 17 LBs, 2 SMs, part in CA
CONDITION:	Generally unsatisfactory with major localised problems
VULNERABILITY:	Medium
TREND:	Declining
NEW ENTRY?:	No
OWNER TYPE:	Private
LIST ENTRY NUMBER:	1001271

A late C18 walled garden accompanying a country house, set in parkland of early to mid-C18 origin. The walled garden and lakes were designed by Lewis Kennedy. Croxdale Hall has been the seat of the Salvin family since the CI5. Maintenance of the gardens has reduced in recent years and the water bodies are in poor and deteriorating condition. The notable 'cranked' walls flanking the orangery are in an advanced state of decay. Historic England has carried out recent research into the significance of the walled garden.

Contact: Tom Gledhill 0191 4031623

SITE NAME:	Annfield Plain, Stanley		
DESIGNATION:	Conservation Area, 2 LBs	NEW ENTRY?:	No
CONDITION:	Very bad	TREND:	No significant change
VULNERABILITY:	High	CONTACT:	David Sparkes (LPA) 03000 267125
SITE NAME:	Bishop Auckland		
DESIGNATION:	Conservation Area, 73 LBs, part in RPG grade II*, 2 SMs	NEW ENTRY?:	No
CONDITION:	Very bad	TREND:	Improving significantly
VULNERABILITY:	Medium	CONTACT:	David Sparkes (LPA) 03000 267125
SITE NAME:	Cockfield, Langleydale and Shotton / Lynesack and Softley / Cockfield / Evenwood and Barony		
DESIGNATION:	Conservation Area, 10 LBs, part in SM	NEW ENTRY?:	No
CONDITION:	Poor	TREND:	No significant change
VULNERABILITY:	High	CONTACT:	David Sparkes (LPA) 03000 267125
SITE NAME:	Seaham		
DESIGNATION:	Conservation Area, 9 LBs	NEW ENTRY?:	No
CONDITION:	Very bad	TREND:	Improving
VULNERABILITY:	Medium	CONTACT:	David Sparkes (LPA) 03000 267125
SITE NAME:	Windlestone Park, Spennymoor / Windlestone		
DESIGNATION:	Conservation Area, 17 LBs, part in RPG grade II	NEW ENTRY?:	No
CONDITION:	Very bad	TREND:	No significant change
VULNERABILITY:	High	CONTACT:	David Sparkes (LPA) 03000 267125

PRIORITY CATEGORIES

- Immediate risk of further rapid deterioration or loss of fabric; no
- solution agreed. Immediate risk of further rapid deterioration or loss of fabric; solution agreed but not yet implemented.
- C Slow decay; no solution agreed.
- Slow decay; solution agreed but F not yet implemented. D
 - Under repair or in fair to good repair, but no user identified; or under threat of vacancy with no obvious new user (applicable only to buildings capable of beneficial
- Repair scheme in progress and (where applicable) end use or user identified; or functionally redundant buildings with new use agreed but not yet implemented.

Last year's priority category is shown in brackets (otherwise, New Entry is noted).

ABBREVIATIONS

Conservation Area Listed Building Local Planning Authority National Park LPA NP RPG Registered Park and Garden Scheduled Monument UA Unitary Authority
WHS World Heritage Site

OWNER TYPE:

OWNER TYPE:

LIST ENTRY NUMBER:

NORTHUMBERLAND (UA)



© Historic England

<i>'</i>	
SITE NAME:	Adderstone Hall, Adderstone with Lucker
DESIGNATION:	Listed Building grade II*
CONDITION:	Poor
OCCUPANCY:	Vacant/not in use
PRIORITY CATEGORY:	C (C)

Private

1370965 LIST ENTRY NUMBER:

C19 classical style country house by William Burn. Main hall with five bays to main elevations, three bays to side. Lower service wing to north-west and adjoining service yard. At main house, failed roof coverings and rainwater disposal systems are causing widespread water ingress at wall-head level, leading to possible masonry instability. The service range roof has slipped slates and rainwater goods are missing. The service yard has a pronounced movement crack. There are overall issues of longstanding lack of regular maintenance and external joinery is in disrepair.

Contact: Martin Lowe 0191 4031653



© Historic England

SITE NAME:	Akeld Bastle and attached walling to south, Akeld
DESIGNATION:	Listed Building grade II*
CONDITION:	Poor
OCCUPANCY:	Unknown
PRIORITY CATEGORY:	C (C)
OWNER TYPE:	Commercial company
LIST ENTRY NUMBER:	1042370

metre thick and a tunnel vault on the first floor. The original doorway in the west wall has a chamfered surround with drawbar holes. The upper storey appears to have been rebuilt in the C16 or C17 and incorporates a dovecote with five stone alighting ledges in the north gable. The Welsh slate roof is in poor condition and has a hole caused by the adjacent ash tree.

Late-medieval bastle, with random rubble walls over one

Contact: Sara Rushton 0191 4031642



© Historic England

SITE NAME:	Holmslinn lead mine, 200 metres south east of Holmes, Sinderhope, Allendale
DESIGNATION:	Scheduled Monument and Listed Building grade II
CONDITION:	Very bad
OCCUPANCY:	N/A
PRIORITY CATEGORY:	C(C)

shafts in the East Allen valley. The shaft, 70 metres deep, was dug in 1855. The tower base enclosing the shaft, the engine bed and wheel pit (Listed grade II) are being damaged by tree roots. Parts of the wheel pit collapsed in 2011. A broad repair solution has been agreed, and a Management Plan prepared, with support from Natural England. Funding has yet to be identified for the necessary works.

A series of standing and buried remains of one of four mine

Private LIST ENTRY NUMBER: 1015848 and 1154939

Contact: Sara Rushton 0191 4031642



© Historic England

SITE NAME:	Bondgate Tower, Bondgate Within, Alnwick
DESIGNATION:	Scheduled Monument and Listed Building grade I, CA
CONDITION:	Very bad
OCCUPANCY:	Vacant/not in use
PRIORITY CATEGORY:	A (A)
OWNER TYPE:	Private

The east gate of the former town wall, built circa 1450 by the 2nd Earl of Northumberland. Consists of a recessed central portal between two projecting semi-octagonal towers. The main defects relate to damage from high-sided vehicles passing through the central portal. Further impact of a similar nature could cause a serious collapse. Discussions are ongoing with owner and Northumberland County Council regarding proposed traffic management.

1006597 and 1041513 Contact: Lee McFarlane 0191 4031659



© Historic England

SITE NAME:	General Lambert's House, 31 and 33, Narrowgate, Alnwick
DESIGNATION:	Listed Building grade II*, CA
CONDITION:	Poor
OCCUPANCY:	Vacant/not in use
PRIORITY CATEGORY:	D (F)
OWNER TYPE:	Private
LIST ENTRY NUMBER:	1041425

Early C19 re-fronting of two C18 townhouses. Much of the original interior detailing is still present. The owner has consent to convert the building to a new use. Urgent repair works were completed in 2021 with a grant from Historic England (structural underpinning; re-roofing and high-level masonry). External joinery is in poor condition, and there is masonry spalling and delamination.

Contact: Maria Carballeira 0191 4031650

PRIORITY CATEGORIES

- Immediate risk of further rapid deterioration or loss of fabric; no
- solution agreed. Immediate risk of further rapid deterioration or loss of fabric: solution agreed but not yet implemented.
- Slow decay; no solution agreed.
- Slow decay; solution agreed but F not yet implemented.
- Under repair or in fair to good repair, but no user identified; or under threat of vacancy with no obvious new user (applicable only to buildings capable of beneficial
- Repair scheme in progress and (where applicable) end use or user identified; or functionally redundant buildings with new use agreed but not yet implemented.

Last year's priority category is shown in brackets (otherwise, New Entry is noted).

ABBREVIATIONS Conservation Area Listed Building Local Planning Authority National Park I PA ΝP Registered Park and Garden Scheduled Monument RPG Unitary Authority World Heritage Site



© Historic England

SITE NAME:	Woodhorn Colliery, east & west shaft head gear and Walker fan house, Ashington
DESIGNATION:	Scheduled Monument, 2 LBs
CONDITION:	Poor

OCCUPANCY: Part occupied/part in use
PRIORITY CATEGORY: C (C)

OWNER TYPE: Local authority

LIST ENTRY NUMBER: 1016976

LIST ENTRY NUMBER:

LIST ENTRY NUMBER:

The first colliery shaft was sunk in 1894. Production stopped in 1981 and the site opened as a museum in 1989. Repairs were completed to the east shaft head gear and enclosing structure in 2014. Significant corrosion has reappeared and the enclosing structure is leaking. The roof to the adjoining Walker Fan House is also leaking and the steelwork to the west shaft head gear is corroding and in need of repair. Consent was granted in late 2022 for roof and internal repairs to Walker Motor Room, Walker Fan Room and Capell Fan House. Discussions about the head gear are on-going.

Contact: Lee McFarlane 0191 4031659



© Historic England

SITE NAME:	Little Swinburne Tower, Little Swinburne, Chollerton
DESIGNATION:	Scheduled Monument and Listed Building grade II
CONDITION:	Very bad
OCCUPANCY:	Vacant/not in use
PRIORITY CATEGORY:	B (B)
OWNER TYPE:	Private

1011412 and 1044908

Remote C15 tower house in a poor state of repair. Part of Little Swinburne shrunken medieval village. Surrounded by fallen masonry and in need of urgent attention to prevent further falls. A repair scheme has been identified but has yet to be implemented.

Contact: Sara Rushton 0191 4031642



© Historic England

SITE NAME:	Walker's Pottery, Corbridge
DESIGNATION:	Scheduled Monument and Listed Buildings - 2 grade II*, 2 LBs
CONDITION:	Poor
OCCUPANCY:	N/A
PRIORITY CATEGORY:	A (A)
OWNER TYPE:	Mixed, multiple owners

The site includes the standing and buried remains of a post-medieval pottery. The two bottle kilns were repaired through Historic England grant-aid in 2016. Following a change in ownership, there have been very positive steps taken to improve the management and condition of the site. A number of structures have been repaired or consolidated. Work is on-going to address other at-risk structures on the site.

1006441 and 1370576; 1155212 Contact: Sara Rushton 0191 4031642



© Historic England

SITE NAME:	Twizel medieval tower house and folly, Twizel, Duddo
DESIGNATION:	Scheduled Monument and Listed Building grade II*, part in RPG grade II*
CONDITION:	Very bad
OCCUPANCY:	N/A
PRIORITY CATEGORY:	C (C)

OWNER TYPE: Private

LIST ENTRY NUMBER: 1018445 and 1042168

The present building incorporates the remains of a medieval tower house which continued to be developed and added to into the C19. Much of the C19 structure was demolished and the building, which was once five storeys high, now stands to three storeys. The site has been subject to longstanding lack of regular maintenance. It shows signs of structural instability, including substantial vertical cracks around many of the arches and window openings. A measured survey has been completed.

Contact: Sara Rushton 0191 4031642



© Historic England

SITE NAME:	Twizel Bridge, Duddo / Cornhill-on-Tweed
DESIGNATION:	Scheduled Monument, LB grade II*, RPG grade II*
CONDITION:	Poor
OCCUPANCY:	N/A
PRIORITY CATEGORY:	A (A)
OWNER TYPE:	Local authority

1020743

Contact: Lee McFarlane 0191 4031659

Remains of a medieval single-span bridge of early C16 date, spanning the River Till near Twizel Castle. The bridge retains its medieval appearance and character and has been the subject of some repairs, probably in the C18, but no major strengthening works. It was by-passed by a modern road bridge to the south in the 1980s. The eastern abutment is leaning to the south and has structural issues. In 2017-18 conservation re-pointing was done to the arch, parapets and abutments. Works to repair the leaning eastern abutments has not yet progressed.

PRIORITY CATEGORIES

- A Immediate risk of further rapid deterioration or loss of fabric; no solution agreed.
- solution agreed.

 Immediate risk of further rapid deterioration or loss of fabric; solution agreed but not yet implemented.
- C Slow decay; no solution agreed.
- D Slow decay; solution agreed but not yet implemented.

LIST ENTRY NUMBER:

- Under repair or in fair to good repair, but no user identified; or under threat of vacancy with no obvious new user (applicable only to buildings capable of beneficial use).
- Repair scheme in progress and (where applicable) end use or user identified; or functionally redundant buildings with new use agreed but not yet implemented.

Last year's priority category is shown in brackets (otherwise, New Entry is noted).

ABBREVIATIONS CA Conservation Area LB Listed Building LPA Local Planning Authority NP National Park RPG Registered Park and Garden SM Scheduled Monument UA Unitary Authority WHS World Heritage Site

	fa. 1	200000
		日本の日に
		2000
1000		いる。はい
		The second

© Historic England

SITE NAME:	Ford Colliery, Ford
DESIGNATION:	Scheduled Monument and Listed Building grade II
CONDITION:	Poor
OCCUPANCY:	Vacant/not in use
PRIORITY CATEGORY:	D (D)
OWNER TYPE:	Charity (non-heritage)

1020746 and 1154125

Contact: Sara Rushton 0191 4031642

Contact: Maria Carballeira 0191 4031650

these structures.



© Historic England

SITE NAME:	Pair of bastles, north-west of the Green at Chesterwood, Haydon Bridge, Haydon
DESIGNATION:	Scheduled Monument and Listed Buildings - 3 grade II
CONDITION:	Very bad
OCCUPANCY:	N/A
PRIORITY CATEGORY:	A (A)
OWNER TYPE:	Private

LIST ENTRY NUMBER: 1006432 and 1042501; 1154494; 1154518

The site consists of the scheduled remains of four defended farmhouses dating from between 1575 and 1650. Those to the south and west of the Green have recently been repaired and converted to residential use. The pair to the far north-west of the Green are not actively used and are deteriorating. There are areas of loose, unstable and openjointed stone walling and a bulge on the west gable. The tin roof of the eastern bastle had to be dismantled due to health and safety concerns during periods of high winds.

Monument including above and below ground remains of Ford Colliery. The colliery worked from at least the mid-C17 through to 1919. The site includes the engine house chimney which was repaired in 2008-9. A condition survey has been prepared for the engine house and pit head. A programme of archaeological recording and borehole investigations has informed the preparation of a full repair scheme, funded by Historic England. The repair scheme now needs to be implemented to enable public access to

© Historic England

SITE NAME:	Stublick Colliery beam engine house, Haydon
DESIGNATION:	Listed Building grade II*, SM
CONDITION:	Poor
OCCUPANCY:	N/A
PRIORITY CATEGORY:	C (C)
OWNER TYPE:	Private
LIST ENTRY NUMBER:	1370425

The beam engine house is part of the Stublick Colliery site, the finest group of early C19 colliery buildings in the region. Although other grade II* buildings on the site are in fair condition, the engine house is in urgent need of repair. The ground around the colliery buildings was scheduled in November 2003.

© Historic England

SITE NAME:	Crawley Tower (with cottage inside), Crawley, Hedgeley
DESIGNATION:	Listed Building grade II*
CONDITION:	Poor
OCCUPANCY:	Vacant/not in use
PRIORITY CATEGORY:	C (C)
OWNER TYPE:	Private
LIST ENITRY NILIMBER:	1057698

Remains of an early C14 tower house, with a C18 cottage built inside when the ruins were altered to form an eye-catcher on the Shawdon Estate. Constructed of massive squared stone; the cottage has a slate roof. The interior is now gutted and contains structural propping. The tower is vacant with no identified use, although the adjacent buildings form part of a working farm. A budget for project development work has been identified.

Contact: Sara Rushton 0191 4031642

Contact: Sara Rushton 0191 4031642



© Historic England

SITE NAME:	Bastle, 100 metres south west of Ray Cottages, Kirkwhelpington
DESIGNATION:	Scheduled Monument
CONDITION:	Poor
OCCUPANCY:	N/A
PRIORITY CATEGORY:	C (C)
OWNER TYPE:	Private
LIST ENTRY NUMBER:	1011107

clearance of mature vegetation has reduced the risk of disturbance, although some areas of loose, displaced or unstable stones remain. Discussions are underway to help establish a planned maintenance and repair regime for the site.

Ruined medieval defended farmhouse, situated in the grounds of Ray Castle, with 1.4 metres thick stone walls standing to a maximum height of 2.2 metres. Recent

Contact: Tom Gledhill 0191 4031623

PRIORITY CATEGORIES

- A Immediate risk of further rapid deterioration or loss of fabric; no solution agreed.
- solution agreed.

 B Immediate risk of further rapid deterioration or loss of fabric; solution agreed but not yet implemented.
- C Slow decay; no solution agreed.
- Slow decay; solution agreed but F not yet implemented.

 Funder repair or in fair to good.
- Under repair or in fair to good repair, but no user identified; or under threat of vacancy with no obvious new user (applicable only to buildings capable of beneficial use).
- Repair scheme in progress and (where applicable) end use or user identified; or functionally redundant buildings with new use agreed but not yet implemented.

NOTE Last year's priority category is shown in brackets (otherwise, New Entry is noted).

ABBREVIATIONS CA Conservation Area LB Listed Building LPA Local Planning Authority NP National Park RPG Registered Park and Garden SM Scheduled Monument UA Unitary Authority WHS World Heritage Site



SITE NAME:	Capheaton tilery, Mirlaw House, Kirkwhelpington
DESIGNATION:	Scheduled Monument
CONDITION:	Poor
OCCUPANCY:	N/A
PRIORITY CATEGORY:	C (C)
OWNER TYPE:	Private

Tilery built for the Kirkharle Estate c1800. Masonry and the brick vaults are in a poor condition due to invasive vegetation and loss of fabric. Vegetation control would help secure its long-term future.

© Historic England

LIST ENTRY NUMBER: 1006418

Contact: Sara Rushton 0191 4031642



SITE NAME: Barmoor Castle, Barmoor, Lowick DESIGNATION: Listed Building grade II* CONDITION: Very bad OCCUPANCY: Vacant/not in use PRIORITY CATEGORY: B (B)

Country house of 1801 that incorporates earlier masonry. The building received grant-aid towards repairs in 1986 but further deterioration has occurred. A grant was offered by Historic England in 2011 towards a package of project development works. That work, which included the preparation of a conservation plan and condition survey, is helping to inform discussions about the site's future.

Historic England

OWNER TYPE: Private

LIST ENTRY NUMBER:

1156023

Contact: Martin Lowe 0191 4031653



SITE NAME: Pithead baths at Lynemouth Colliery, Lynemouth DESIGNATION: Listed Building grade II* CONDITION: Very bad OCCUPANCY: Vacant/not in use PRIORITY CATEGORY: A(A)OWNER TYPE: Commercial company

Pithead baths of 1938 by FG Frizzell in Modern Movement style. Vacant for over twenty years and previously subject to vandalism. Site around the building now used reducing the likelihood of vandalism but no plans for the re-use of the building at present.

© Northumberland Council

LIST ENTRY NUMBER: 1156081 Contact: Martin Lowe 0191 4031653



© Historic England

SITE NAME: Mitford Castle, Mitford Scheduled Monument and Listed DESIGNATION: Buildings - 5 grade I CONDITION: Poor OCCUPANCY: N/A PRIORITY CATEGORY: D (D) OWNER TYPE: Commercial company

1017318 and 1370755: LIST ENTRY NUMBER: 1042645; 1370756; 1042647; 1042646

Late C11 motte and bailey castle converted to a shell keep in the C12. The five-sided keep of the C13 includes a C12 curtain wall, curtain wall structures and mid-C12 chapel. It is now a roofless ruin but capable of consolidation. Grantaided photographic recording for the castle is now complete. Historic England offered grants towards three phases of the repair programme, the first two of which are now complete.

Contact: Sara Rushton 0191 4031642



© Historic England

SITE NAME: Church of St Mary, Woodhorn, Newbiggin by the Sea DESIGNATION: Listed Building grade I CONDITION: OCCUPANCY: Vacant/not in use PRIORITY CATEGORY: C (C)

> Local authority 1304471

Former parish church with surviving pre-Conquest elements. Significant rebuilding work took place throughout the C12 and C13 before a major rebuild was carried out in 1843-4 by B & J Green architects. The church closed as a place of worship in 1972 and was subsequently used as a museum and workspace for artists. Structural movement has been identified in some parts of the building and other repairs are required.

Contact: Maria Carballeira 0191 4031650

PRIORITY CATEGORIES

- Immediate risk of further rapid deterioration or loss of fabric; no
- solution agreed. Immediate risk of further rapid deterioration or loss of fabric: solution agreed but not yet implemented.
- Slow decay; no solution agreed.

OWNER TYPE:

LIST ENTRY NUMBER:

- Under repair or in fair to good repair, but no user identified; or under threat of vacancy with no obvious new user (applicable only to buildings capable of beneficial
- Repair scheme in progress and (where applicable) end use or user identified; or functionally redundant buildings with new use agreed but not yet implemented.

Last year's priority category is shown in brackets (otherwise.

New Entry is noted).

ABBREVIATIONS Conservation Area Listed Building Local Planning Authority National Park I PA ΝP RPG

Registered Park and Garden Scheduled Monument Unitary Authority World Heritage Site

LIST ENTRY NUMBER:

LIST ENTRY NUMBER:

			7
			ě Ř
	Mile.	张 思。	
	64		
10 30	736V		Į.
	7/0		

© Historic England

	` '
SITE NAME:	Hydraulic silo, 70 metres east of Cragend Farmhouse, Rothbury
DESIGNATION:	Listed Building grade II*
CONDITION:	Poor
OCCUPANCY:	N/A
PRIORITY CATEGORY:	C (D)
OWNER TYPE:	Private

1153196

Experimental hydraulic silo by Lord Armstrong. Linear plan comprising a rectangular silage bay on each side of a taller cross-gabled centre. The interior contains a hydraulic engine and turbine. Repairs were completed to the roof of the central section. A further phase of works in 2019 with funding from Historic Houses provided safe access to all levels within the tower, which led to the update of the Historic Building Recording in 2020. Repair and consolidation works are still needed to the machinery within the roof spaces above the silage bays and their supporting timber structure.

Contact: Maria Carballeira 0191 4031650



© Historic England

SITE NAME:	North west pillbox, Fort House, A193 (east side of), Hartley, Seaton Sluice, Seaton Valley
DESIGNATION:	Listed Building grade II*
CONDITION:	Poor
OCCUPANCY:	N/A
PRIORITY CATEGORY:	D (D)
OWNER TYPE	Private

1041329

Pillbox or defensible latrine, circa 1917. Rare survival as part of a World War I fort. Suffering from structural problems and lack of maintenance. A repair scheme has been drawn up with funding from Historic England which has informed an updated structural report in April 2019. Proposals for the repair and reuse of the pillbox are well advanced.

Contact: Maria Carballeira 0191 4031650

Contact: Maria Carballeira 0191 4031650



© Northumberland Council

SITE NAME:	Water tank, Fort House, A193 (east side), Hartley, Seaton Sluice, Seaton Valley
DESIGNATION:	Listed Building grade II*
CONDITION:	Poor
OCCUPANCY:	Part occupied/part in use
PRIORITY CATEGORY:	D (D)
OWNER TYPE:	Private

1303566

Water tank incorporating former ablutions building, built circa 1917 and a rare survival of part of a World War I fort. Suffering from structural problems and lack of maintenance. A repair scheme has been drawn up with funding from Historic England which has informed an updated structural report in April 2019. Proposals for the repair and reuse of the water tank are well advanced.

© Historic England

SITE NAME:	Mausoleum, east of Seaton Delaval Hall, Seaton Delaval, Seaton Valley
DESIGNATION:	Listed Building grade II*, RPG grade II*, CA
CONDITION:	Poor
OCCUPANCY:	N/A
PRIORITY CATEGORY:	C (C)

Charity (heritage)

Mausoleum of 1766; the focal point of a walk to the east of the Hall, overlooking parkland to the south. The Hall was built 1718-29 by Vanbrugh, with early C18 landscaping incorporating earlier and later features. The mausoleum is roofless and has been subjected to graffiti and vandalism in the past. Recent consolidation and repair work to both the building and surrounding ha-ha walls have reduced deterioration and anti-social behaviour significantly.

LIST ENTRY NUMBER: | | 154937

OWNER TYPE:

Contact: Maria Carballeira 0191 4031650



© Historic England

SITE NAME:	Simonburn Castle, Castle Lane, Simonburn
DESIGNATION:	Scheduled Monument and Listed Building grade II
CONDITION:	Very bad
OCCUPANCY:	Vacant/not in use
PRIORITY CATEGORY:	A (A)
OWNER TYPE:	Private

1012414 and 1302543

create a folly. The basement vault has suffered some collapse and there is damaging vegetation growth. The building is in need of urgent repair. A Management Agreement was established with the owner to clear some of the vegetation.

C13 tower house with C18 Gothick style additions to

Contact: Sara Rushton 0191 4031642

PRIORITY CATEGORIES

- A Immediate risk of further rapid deterioration or loss of fabric; no solution agreed.
- solution agreed.

 B Immediate risk of further rapid deterioration or loss of fabric; solution agreed but not yet implemented.
- C Slow decay; no solution agreed.
- Slow decay; solution agreed but F not yet implemented.

LIST ENTRY NUMBER:

- Under repair or in fair to good repair, but no user identified; or under threat of vacancy with no obvious new user (applicable only to buildings capable of beneficial use).
- Repair scheme in progress and (where applicable) end use or user identified; or functionally redundant buildings with new use agreed but not yet implemented.

NOTE Last year's priority category is shown in brackets (otherwise, New Entry is noted).

ABBREVIATIONS

CA Conservation Area
LB Listed Building
LPA Local Planning Authority
NP National Park
RPG Registered Park and Garden
SM Scheduled Monument
UA Unitary Authority
WHS World Heritage Site



© Historic England

SITE NAME:	Cocklaw Tower, East Cocklaw, Wall
DESIGNATION:	Scheduled Monument and Listed Building grade I, WHS
CONDITION:	Poor
OCCUPANCY:	Vacant/not in use
PRIORITY CATEGORY:	D (D)
OWNER TYPE:	Private

1006602 and 1156641

C14 tower containing wall paintings of probable C16 date. The tower is roofless, with self-seeded shrubs in the wall tops and over the first floor barrel-vaulting. Areas of the wall tops are vulnerable and there has been a partial collapse of the vaulting. The wall paintings show recent loss and are highly vulnerable, but have been subject to detailed archaeological recording.

Contact: Mike Collins 0191 4031632

	7
· · · · · · · · · · · · · · · · · · ·	
Amaum É	
	in the second

© Historic England Archive

SITE NAME:	Entrance gates to Hartford Hall, Hartford Bridge, West Bedlington
DESIGNATION:	Listed Building grade II*
CONDITION:	Very bad
OCCUPANCY:	N/A
PRIORITY CATEGORY:	C (C)
OWNER TYPE:	Unknown
LIST ENTRY NUMBER:	1041381

Gates made by the Coalbrookdale Company and exhibited at the Vienna Exhibition of 1873. Historic England offered grant-aid towards the repair of the gates, but that project later stalled when the then owners of the estate went into administration. The gates are now in safe temporary storage. Historic England funded an updated condition assessment in 2014, with cataloguing of all smaller elements in 2017. The second phase of conservation work is complete and all components of the gates are now catalogued and packaged to the highest curatorial standards awaiting conservation repairs.

Contact: Maria Carballeira 0191 4031650

Contact: Tom Gledhill 0191 4031623



© Historic England

SITE NAME:	Sharpe's Folly, Rothbury, Tosson, Whitton and Tosson
DESIGNATION:	Listed Building grade II*, CA
CONDITION:	Fair
OCCUPANCY:	Vacant/not in use
PRIORITY CATEGORY:	C (C)
OWNER TYPE:	Commercial company

Folly, probably 1720s, by Archdeacon Sharpe, Rector of Rothbury. Ashlar round tower c30 feet high. Probably the earliest folly in the county, said to have been built partly to alleviate local unemployment and partly to satisfy the Archdeacon's taste for astronomy. In 2017, Historic England funded a survey report, building work schedule and options appraisal.

1155472

Street, Haydon

Poor

DESIGNATION:

OWNER TYPE:

SITE NAME:

LIST ENTRY NUMBER:

Listed Place of Worship grade II*, CA

Church of St Cuthbert, Church

CONDITION: PRIORITY CATEGORY:

C (C) Religious organisation

LIST ENTRY NUMBER: 1154539

The church was erected in 1796 by the Greenwich Hospital Trustees, to whom the Derwentwater estates passed in the C18. It has an elegant west tower, narrower than the nave, which is topped by a pagoda-like roof. A north transept was added in 1869 to accommodate children from the Shaftoe Trust School. The chancel was enlarged, and other alterations made, in 1898. There is structural movement in the transept and rainwater ingress. A visual structural inspection has been undertaken, but further investigations are required (ground conditions and drainage).

Contact: Maria Carballeira 0191 4031650



© Historic England

· Ca	SI
	DI
	C
	PF
国 图	0
	LIS

© Historic England

SITE NAME:	Haydon Old Church, Old Haydon, Haydon
DESIGNATION:	Listed Place of Worship grade I
CONDITION:	Poor
PRIORITY CATEGORY:	C (C)
OWNER TYPE:	Religious organisation
LIST ENTRY NUMBER:	1042512

Former parish church, still used for occasional worship, with C12 chancel and C14 south chapel. With a grant from the Covid-19 Emergency Heritage at Risk Response Fund, gutters and rainwater pipes were replaced with appropriately sized cast iron sections; external ground levels were lowered at north and west sides; the drainage system was improved; timber fascia boards were replaced at eaves level; external walls were repointed and water tables re-laid. The stone slated roof is in poor condition and in need of replacement. Discussions are underway about enhancing the building's future use.

Contact: Maria Carballeira 0191 4031650

PRIORITY CATEGORIES

- Immediate risk of further rapid deterioration or loss of fabric; no
- solution agreed. Immediate risk of further rapid deterioration or loss of fabric: solution agreed but not yet implemented.
- Slow decay; no solution agreed.
- Under repair or in fair to good repair, but no user identified; or under threat of vacancy with no obvious new user (applicable only to buildings capable of beneficial
- Repair scheme in progress and (where applicable) end use or user identified; or functionally redundant buildings with new use agreed but not yet implemented.

Last year's priority category is shown in brackets (otherwise, New Entry is noted).

ABBREVIATIONS Conservation Area Listed Building Local Planning Authority National Park I PA ΝP Registered Park and Garden Scheduled Monument RPG Unitary Authority World Heritage Site



© Historic England

SITE NAME:	Church of Our Lady, Seaton Delaval, Seaton Valley
DESIGNATION:	Listed Place of Worship grade I RPG grade II*, CA
CONDITION:	Poor
PRIORITY CATEGORY:	C (C)
OWNER TYPE:	Religious organisation

1041317

Originally the private chapel of the Delaval family, the church has a short and tall nave, lower chancel and west porch. It dates from the early-C12 but may incorporate earlier fabric. Structural movement has been monitored since 1998. Some remedial work was completed in 2017 with funding from the National Lottery Heritage Fund Grants for Places of Worship scheme. With a grant from the Covid-19 Emergency Heritage at Risk Response Fund, drains were installed to south and west sides and the doorway repaired. External repointing, particularly to the north wall, is becoming increasingly urgent.

Contact: Maria Carballeira 0191 4031650

SITE NAME:	Defended settlement, 1.05 kilometres north west	of North Farm, Ado	derstone with Lucker
DESIGNATION:	Scheduled Monument	LIST ENTRY NUMBER:	1006478
CONDITION:	Generally satisfactory but with significant localised problems	TREND:	Declining
PRINCIPAL VULNERABILITY:	Scrub/tree growth	NEW ENTRY?:	No
OWNER TYPE:	Private	CONTACT:	Sara Rushton 0191 4031642
SITE NAME:	Iron Age defended settlement and cultivation terraces 600 metres north east of Brown's Law Cottage, Akeld		
DESIGNATION:	Scheduled Monument	LIST ENTRY NUMBER:	1019139
CONDITION:	Generally unsatisfactory with major localised problems	TREND:	Unknown
PRINCIPAL VULNERABILITY:	Plant growth	NEW ENTRY?:	No
OWNER TYPE:	Private	CONTACT:	Sara Rushton 0191 4031642
SITE NAME:	Haggerston dovecote, Ancroft		
DESIGNATION:	Scheduled Monument, LB grade II	LIST ENTRY NUMBER:	1006570
CONDITION:	Generally unsatisfactory with major localised problems	TREND:	Declining
PRINCIPAL VULNERABILITY:	Deterioration - in need of management	NEW ENTRY?:	No
OWNER TYPE:	Private	CONTACT:	Maria Carballeira 0191 4031650
SITE NAME:	Round barrow 520 metres WNW of Quarry Cott	age, Bamburgh	
DESIGNATION:	Scheduled Monument	LIST ENTRY NUMBER:	1014503
CONDITION:	Generally unsatisfactory with major localised problems	TREND:	Unknown
PRINCIPAL VULNERABILITY:	Animal burrowing - moderate	NEW ENTRY?:	No
OWNER TYPE:	Private	CONTACT:	Sara Rushton 0191 4031642
SITE NAME:	Defended settlement and Roman signal station 410) metres south of V	Vest Crindledikes, Bardon Mill
DESIGNATION:	Scheduled Monument, WHS	LIST ENTRY NUMBER:	1018536
CONDITION:	Generally satisfactory but with significant localised problems	TREND:	Improving
PRINCIPAL VULNERABILITY:	Bracken	NEW ENTRY?:	No
OWNER TYPE:	Private	CONTACT:	Mike Collins 0191 4031632
SITE NAME:	Benthall round cairn, Beadnell		
DESIGNATION:	Scheduled Monument	LIST ENTRY NUMBER:	1008430
CONDITION:	Generally unsatisfactory with major localised problems	TREND:	Declining
PRINCIPAL VULNERABILITY:	Animal burrowing - moderate	NEW ENTRY?:	No
OWNER TYPE:	Private	CONTACT:	Sara Rushton 0191 4031642

PRIORITY CATEGORIES

- A Immediate risk of further rapid deterioration or loss of fabric; no solution agreed.
- solution agreed.

 B Immediate risk of further rapid deterioration or loss of fabric; solution agreed but not yet implemented.
- C Slow decay; no solution agreed.
- Slow decay; solution agreed but F not yet implemented.

 F. Under repair on in fair to good.

 F. Under repair on in fair to good.
- Under repair or in fair to good repair, but no user identified; or under threat of vacancy with no obvious new user (applicable only to buildings capable of beneficial use).
- Repair scheme in progress and (where applicable) end use or user identified; or functionally redundant buildings with new use agreed but not yet implemented.

NOTE

Last year's priority category is shown in brackets (otherwise, New Entry is noted).

ABBREVIATIONS

CA Conservation Area
LB Listed Building
LPA Local Planning Authority
NP National Park
RPG Registered Park and Garden
SM Scheduled Monument
UA Unitary Authority
WHS World Heritage Site

SITE NAME:	St Ebba's chapel and monastic site, Beadnell		
DESIGNATION:	Scheduled Monument	LIST ENTRY NUMBER:	1008563
CONDITION:	Generally unsatisfactory with major localised problems	TREND:	Declining
PRINCIPAL VULNERABILITY:	Coastal erosion	NEW ENTRY?:	No
OWNER TYPE:	Local authority	CONTACT:	Tom Gledhill 0191 4031623
SITE NAME:	Chester's Hill camps, Belford		
DESIGNATION:	Scheduled Monument, part in CA	LIST ENTRY NUMBER:	1006513
CONDITION:	Generally unsatisfactory with major localised problems	TREND:	Declining
PRINCIPAL VULNERABILITY:	Scrub/tree growth	NEW ENTRY?:	No
OWNER TYPE:	Mixed, multiple owners	CONTACT:	Sara Rushton 0191 4031642
SITE NAME:	Halidon Hill settlement, Berwick-upon-Tweed		
DESIGNATION:	Scheduled Monument, RB	LIST ENTRY NUMBER:	1003657
CONDITION:	Generally unsatisfactory with major localised problems	TREND:	Unknown
PRINCIPAL VULNERABILITY:	Arable ploughing	NEW ENTRY?:	No
OWNER TYPE:	Private	CONTACT:	Sara Rushton 0191 4031642
SITE NAME:	Springhill Roman camp, Berwick-upon-Tweed		
DESIGNATION:	Scheduled Monument	LIST ENTRY NUMBER:	1003655
CONDITION:	Generally unsatisfactory with major localised problems	TREND:	Unknown
PRINCIPAL VULNERABILITY:	Arable ploughing	NEW ENTRY?:	No
OWNER TYPE:	Private	CONTACT:	Sara Rushton 0191 4031642
SITE NAME:	Bewick Hill camp, Bewick		
DESIGNATION:	Scheduled Monument	LIST ENTRY NUMBER:	1006580
CONDITION:	Generally satisfactory but with minor localised problems	TREND:	Declining
PRINCIPAL VULNERABILITY:	Bracken	NEW ENTRY?:	Yes
OWNER TYPE:	Private	CONTACT:	Sara Rushton 0191 4031642
SITE NAME:	Romano-British farmstead, 520 metres north eas	t of Birtley Shields, B	irtley
DESIGNATION:	Scheduled Monument	LIST ENTRY NUMBER:	1009676
CONDITION:	Generally unsatisfactory with major localised problems	TREND:	Declining
PRINCIPAL VULNERABILITY:	Forestry	NEW ENTRY?:	No
OWNER TYPE:	Private	CONTACT:	Sara Rushton 0191 4031642
SITE NAME:	Romano-British settlement, 300 metres north of	The Heugh, Birtley	
DESIGNATION:	Scheduled Monument	LIST ENTRY NUMBER:	1010045
CONDITION:	Generally unsatisfactory with major localised problems	TREND:	Declining
PRINCIPAL VULNERABILITY:	Forestry	NEW ENTRY?:	No
OWNER TYPE:	Private	CONTACT:	Sara Rushton 0191 4031642

- Immediate risk of further rapid deterioration or loss of fabric; no
- solution agreed. Immediate risk of further rapid deterioration or loss of fabric; solution agreed but not yet
- implemented.

 C Slow decay; no solution agreed.
- D Slow decay; solution agreed but not yet implemented.

 E Under repair or in fair to good repair, but no user identified; or under threat of vacancy with no obvious new user (applicable only to buildings capable of beneficial use) use).

Repair scheme in progress and (where applicable) end use or user identified; or functionally redundant buildings with new use agreed but not yet implemented.

NOTE Last year's priority category is shown in brackets (otherwise, New Entry is noted).

ABBREVIATIONS

SITE NAME:	Tinkler's Dene univallate hillfort, 400 metres no	orth east of Dancing H	all Farm, Callaly
Designation:	Scheduled Monument	LIST ENTRY NUMBER:	1011095
CONDITION:	Extensive significant problems	TREND:	Declining
PRINCIPAL VULNERABILITY:	Bracken	NEW ENTRY?:	No
OWNER TYPE:	Private	CONTACT:	Sara Rushton 0191 4031642
SITE NAME:	Defended settlement, 450 metres NNW of Fer	ney Chesters, Caphea	ton
DESIGNATION:	Scheduled Monument	LIST ENTRY NUMBER:	1011835
CONDITION:	Generally unsatisfactory with major localised problems	TREND:	Unknown
PRINCIPAL VULNERABILITY:	Plant growth	NEW ENTRY?:	No
OWNER TYPE:	Private	CONTACT:	Sara Rushton 0191 4031642
SITE NAME:	Romano-British settlement and Iron Age defend Capheaton / Wallington Demesne	led settlement, 550 me	etres north east of Shaftoe Grange,
DESIGNATION:	Scheduled Monument	LIST ENTRY NUMBER:	1013757
CONDITION:	Generally unsatisfactory with major localised problems	TREND:	Unknown
PRINCIPAL VULNERABILITY:	Plant growth	NEW ENTRY?:	No
OWNER TYPE:	Private	CONTACT:	Sara Rushton 0191 4031642
SITE NAME:	Buttony Wood camp, Horton Moor, Chatton		
DESIGNATION:	Scheduled Monument	LIST ENTRY NUMBER:	1006531
CONDITION:	Extensive significant problems	TREND:	Improving
PRINCIPAL VULNERABILITY:	Bracken	NEW ENTRY?:	No
OWNER TYPE:	Private	CONTACT:	Sara Rushton 0191 4031642
SITE NAME:	Iron Age defended settlement in Fox Covert, C	hatton	
DESIGNATION:	Scheduled Monument	LIST ENTRY NUMBER:	1016246
CONDITION:	Generally unsatisfactory with major localised problems	TREND:	Unknown
PRINCIPAL VULNERABILITY:	Forestry	NEW ENTRY?:	No
OWNER TYPE:	Private	CONTACT:	Sara Rushton 0191 4031642
SITE NAME:	Simonside camp, Chatton		
DESIGNATION:	Scheduled Monument	LIST ENTRY NUMBER:	1002907
CONDITION:	Generally satisfactory but with significant localise problems	d _{TREND:}	Unknown
PRINCIPAL VULNERABILITY:	Bracken	NEW ENTRY?:	No
OWNER TYPE:	Commercial company	CONTACT:	Sara Rushton 0191 4031642
SITE NAME:	Two cairn cemeteries west of Willie Law, Chat	ton / Chillingham	
DESIGNATION:	Scheduled Monument	LIST ENTRY NUMBER:	1006451
CONDITION:	Extensive significant problems	TREND:	Declining
PRINCIPAL VULNERABILITY:	Forestry	NEW ENTRY?:	No
OWNER TYPE:	Government or agency	CONTACT:	Sara Rushton 0191 4031642

- Immediate risk of further rapid deterioration or loss of fabric; no
- solution agreed. Immediate risk of further rapid deterioration or loss of fabric; solution agreed but not yet
- implemented.

 C Slow decay; no solution agreed.
- D Slow decay; solution agreed but not yet implemented.

 E Under repair or in fair to good repair, but no user identified; or under threat of vacancy with no obvious new user (applicable only to buildings capable of beneficial use) use).

Repair scheme in progress and (where applicable) end use or user identified; or functionally redundant buildings with new use agreed but not yet implemented.

NOTE Last year's priority category is shown in brackets (otherwise, New Entry is noted).

ABBREVIATIONS

SITE NAME:	Hepburn Crags camp, Chillingham		
designation:	Scheduled Monument	LIST ENTRY NUMBER:	1006547
CONDITION:	Generally unsatisfactory with major localised problems	TREND:	Unknown
PRINCIPAL VULNERABILITY:	Plant growth	NEW ENTRY?:	No
OWNER TYPE:	Private	CONTACT:	Sara Rushton 0191 4031642
SITE NAME:	Corbridge (Corstopitum) Roman station, Corbrid	ge / Sandhoe	
DESIGNATION:	Scheduled Monument, LB grade II, part in CA, WH	S LIST ENTRY NUMBER:	1006611
CONDITION:	Extensive significant problems	TREND:	Declining
PRINCIPAL VULNERABILITY:	Arable ploughing	NEW ENTRY?:	No
OWNER TYPE:	Mixed, multiple owners	CONTACT:	Mike Collins 0191 4031632
SITE NAME:	Hadrian's Wall and vallum between the track to Poin wall miles 22 and 23, Corbridge / Sandhoe / Wa	ortgate Cottage and II / Acomb	the field boundary east of milecastle 2
DESIGNATION:	Scheduled Monument, WHS	LIST ENTRY NUMBER:	1010626
CONDITION:	Generally unsatisfactory with major localised problems	TREND:	Stable
PRINCIPAL VULNERABILITY:	Plant growth	NEW ENTRY?:	No
OWNER TYPE:	Private, multiple owners	CONTACT:	Mike Collins 0191 4031632
ITE NAME:	Hadrian's Wall and vallum between the Fence Burn Corbridge / Whittington	n and the track to F	Portgate Cottage in wall miles 21 and 2
DESIGNATION:	Scheduled Monument, LB grade II, WHS	LIST ENTRY NUMBER:	1010625
CONDITION:	Generally unsatisfactory with major localised problems	TREND:	Stable
PRINCIPAL VULNERABILITY:	Arable ploughing	NEW ENTRY?:	No
OWNER TYPE:	Private, multiple owners	CONTACT:	Mike Collins 0191 4031632
SITE NAME:	Cornhill Castle, Cornhill-on-Tweed		
DESIGNATION:	Scheduled Monument	LIST ENTRY NUMBER:	1006508
CONDITION:	Generally unsatisfactory with major localised problems	TREND:	Declining
PRINCIPAL VULNERABILITY:	Scrub/tree growth	NEW ENTRY?:	No
OWNER TYPE:	Private	CONTACT:	Sara Rushton 0191 4031642
ITE NAME:	Enclosed settlement, 620 metres south east of Co	rnhill Castle, Cornh	nill-on-Tweed
DESIGNATION:	Scheduled Monument	LIST ENTRY NUMBER:	1006409
CONDITION:	Extensive significant problems	TREND:	Unknown
PRINCIPAL VULNERABILITY:	Arable ploughing	NEW ENTRY?:	No
OWNER TYPE:	Private	CONTACT:	Sara Rushton 0191 4031642
SITE NAME:	Heiferlaw defended settlement, 100 metres north	of Holywell, Denwi	ick
DESIGNATION:	Scheduled Monument	LIST ENTRY NUMBER:	1014080
CONDITION:	Generally unsatisfactory with major localised problems	TREND:	Declining
PRINCIPAL VULNERABILITY:	Forestry	NEW ENTRY?:	No
	Private	CONTACT:	Sara Rushton 0191 4031642

- Immediate risk of further rapid deterioration or loss of fabric; no
- solution agreed. Immediate risk of further rapid deterioration or loss of fabric; solution agreed but not yet
- implemented.

 C Slow decay; no solution agreed.
- D Slow decay; solution agreed but not yet implemented.

 E Under repair or in fair to good repair, but no user identified; or under threat of vacancy with no obvious new user (applicable only to buildings capable of beneficial use) use).

Repair scheme in progress and (where applicable) end use or user identified; or functionally redundant buildings with new use agreed but not yet implemented.

NOTE Last year's priority category is shown in brackets (otherwise, New Entry is noted).

ABBREVIATIONS

SITE NAME:	Incised rocks, 500 metres north west of Doddington Dean Wood, Doddington		
DESIGNATION:	Scheduled Monument	LIST ENTRY NUMBER:	1006555
CONDITION:	Generally satisfactory but with significant localised problems	TREND:	Declining
PRINCIPAL VULNERABILITY:	Natural erosion - extensive	NEW ENTRY?:	No
OWNER TYPE:	Private, multiple owners	CONTACT:	Sara Rushton 0191 4031642
SITE NAME:	Roughting Linn camp, Doddington		
DESIGNATION:	Scheduled Monument	LIST ENTRY NUMBER:	1006601
CONDITION:	Generally unsatisfactory with major localised problems	TREND:	Declining
PRINCIPAL VULNERABILITY:	Scrub/tree growth	NEW ENTRY?:	No
OWNER TYPE:	Private	CONTACT:	Sara Rushton 0191 4031642
SITE NAME:	The Ringses camp, Doddington Moor, 3/4 mile (120	00m) E of Dodding	ton, Doddington
DESIGNATION:	Scheduled Monument	LIST ENTRY NUMBER:	1006585
CONDITION:	Generally satisfactory but with significant localised problems	TREND:	Declining
PRINCIPAL VULNERABILITY:	Bracken	NEW ENTRY?:	No
OWNER TYPE:	Private	CONTACT:	Tom Gledhill 0191 4031623
SITE NAME:	Two camps and cup and ring marked rocks on Doc	Law, Doddington	
DESIGNATION:	Scheduled Monument	LIST ENTRY NUMBER:	1002946
CONDITION:	Generally unsatisfactory with major localised problems	TREND:	Unknown
PRINCIPAL VULNERABILITY:	Plant growth	NEW ENTRY?:	No
OWNER TYPE:	Private	CONTACT:	Sara Rushton 0191 4031642
SITE NAME:	Enclosure on Fadden Hill, Duddo		
DESIGNATION:	Scheduled Monument	LIST ENTRY NUMBER:	1006437
CONDITION:	Generally satisfactory but with significant localised problems	TREND:	Unknown
PRINCIPAL VULNERABILITY:	Arable ploughing	NEW ENTRY?:	No
OWNER TYPE:	Private	CONTACT:	Sara Rushton 0191 4031642
SITE NAME:	Iron Age defended settlement in Camp Plantation,	350 metres north v	west of North Charlton Mill, Eglinghan
DESIGNATION:	Scheduled Monument	LIST ENTRY NUMBER:	1017955
CONDITION:	Generally unsatisfactory with major localised problems	TREND:	Unknown
PRINCIPAL VULNERABILITY:	Plant growth	NEW ENTRY?:	No
OWNER TYPE:	Private	CONTACT:	Sara Rushton 0191 4031642
SITE NAME:	Circular enclosure west of Second Linthaugh, Ford		
DESIGNATION:	Scheduled Monument	LIST ENTRY NUMBER:	1006430
CONDITION:	Generally unsatisfactory with major localised problems	TREND:	Unknown
PRINCIPAL VULNERABILITY:	Arable ploughing	NEW ENTRY?:	No
OWNER TYPE:	Private	CONTACT:	Sara Rushton 0191 4031642

- C Slow decay; no solution agreed.
- Immediate risk of further rapid deterioration or loss of fabric; no solution agreed. Immediate risk of further rapid deterioration or loss of fabric; solution agreed but not yet implemented.

 D Slow decay; solution agreed but F not yet implemented. Under repair or in fair to good repair, but no user identified; or under threat of vacancy with no obvious new user (applicable only to buildings capable of beneficial list). use).

Repair scheme in progress and (where applicable) end use or user identified; or functionally redundant buildings with new use agreed but not yet implemented.

NOTE Last year's priority category is shown in brackets (otherwise, New Entry is noted).

ABBREVIATIONS

TERITAGE AT RISK 2023 / INO	KIN EAST AND TORKSHIRE / NOKTHOLIBERLAND (OA)		
SITE NAME:	Flodden camp, Ford		
DESIGNATION:	Scheduled Monument	LIST ENTRY NUMBER:	1006481
CONDITION:	Generally unsatisfactory with major localised problems	TREND:	Declining
PRINCIPAL VULNERABILITY:	Arable ploughing	NEW ENTRY?:	No
OWNER TYPE:	Private	CONTACT:	Sara Rushton 0191 4031642
SITE NAME:	Two incised rocks on Broom Ridge, Hunter's M	oor, Ford	
DESIGNATION:	Scheduled Monument	LIST ENTRY NUMBER:	1006554
CONDITION:	Generally unsatisfactory with major localised problems	TREND:	Declining
PRINCIPAL VULNERABILITY:	Natural erosion - extensive	NEW ENTRY?:	No
OWNER TYPE:	Private	CONTACT:	Sara Rushton 0191 4031642
SITE NAME:	Round cairn, 220m north of Tom's Crags, Grey	stead	
DESIGNATION:	Scheduled Monument	LIST ENTRY NUMBER:	1010040
CONDITION:	Generally unsatisfactory with major localised problems	TREND:	Unknown
PRINCIPAL VULNERABILITY:	Forestry	NEW ENTRY?:	No
OWNER TYPE:	Government or agency	CONTACT:	Sara Rushton 0191 4031642
SITE NAME:	Langley Barony lead mines, Haydon Bridge, Hay	don	
DESIGNATION:	Scheduled Monument	LIST ENTRY NUMBER:	1006413
CONDITION:	Extensive significant problems	TREND:	Declining
PRINCIPAL VULNERABILITY:	Deterioration - in need of management	NEW ENTRY?:	No
OWNER TYPE:	Mixed, multiple owners	CONTACT:	Sara Rushton 0191 4031642
SITE NAME:	Ancient settlement Hunterheugh Crags, Hedgel	еу	
DESIGNATION:	Scheduled Monument	LIST ENTRY NUMBER:	1006476
CONDITION:	Extensive significant problems	TREND:	Declining
PRINCIPAL VULNERABILITY:	Bracken	NEW ENTRY?:	Yes
OWNER TYPE:	Private	CONTACT:	Tom Gledhill 0191 4031623
SITE NAME:	Defended settlement, 400m west of Titlington N	10unt, Hedgeley	
DESIGNATION:	Scheduled Monument	LIST ENTRY NUMBER:	1007447
CONDITION:	Extensive significant problems	TREND:	Declining
PRINCIPAL VULNERABILITY:	Bracken	NEW ENTRY?:	Yes
OWNER TYPE:	Government or agency	CONTACT:	Tom Gledhill 0191 4031623
SITE NAME:	Defended settlement, Romano-British settlemer Lantern, Hedgeley	nt and field system, 10	0 metres south and east of Jenny's
DESIGNATION:	Scheduled Monument	LIST ENTRY NUMBER:	1008839
CONDITION:	Generally unsatisfactory with major localised problems	TREND:	Stable
PRINCIPAL VULNERABILITY:	Bracken	NEW ENTRY?:	No
OWNER TYPE:	Private	CONTACT:	Sara Rushton 0191 4031642

- Immediate risk of further rapid deterioration or loss of fabric; no
- solution agreed.
 Immediate risk of further rapid deterioration or loss of fabric; solution agreed but not yet
- implemented.

 C Slow decay; no solution agreed.
- D Slow decay; solution agreed but not yet implemented.

 E Under repair or in fair to good repair, but no user identified; or under threat of vacancy with no obvious new user (applicable only to buildings capable of beneficial use) use).
 - Repair scheme in progress and (where applicable) end use or user identified; or functionally redundant buildings with new use agreed but not yet implemented.

NOTE Last year's priority category is shown in brackets (otherwise, New Entry is noted).

ABBREVIATIONS

SITE NAME:	Medieval farmstead, 500m ENE of Titlington Moun	t, Hedgeley	
designation:	Scheduled Monument	LIST ENTRY NUMBER:	1007451
CONDITION:	Generally satisfactory but with significant localised problems	TREND:	Declining
PRINCIPAL VULNERABILITY:	Bracken	NEW ENTRY?:	Yes
OWNER TYPE:	Private	CONTACT:	Tom Gledhill 0191 4031623
SITE NAME:	Multivallate defended settlement, 350m north-east	of Wood House, H	Hedgeley
DESIGNATION:	Scheduled Monument	LIST ENTRY NUMBER:	1007453
CONDITION:	Extensive significant problems	TREND:	Declining
PRINCIPAL VULNERABILITY:	Bracken	NEW ENTRY?:	No
OWNER TYPE:	Private	CONTACT:	Sara Rushton 0191 4031642
SITE NAME:	Romano-British enclosed settlement on Beanley M	oor, 800m south ea	ast of Broomhouse, Hedgeley
DESIGNATION:	Scheduled Monument	LIST ENTRY NUMBER:	1011548
CONDITION:	Extensive significant problems	TREND:	Improving
PRINCIPAL VULNERABILITY:	Plant growth	NEW ENTRY?:	No
OWNER TYPE:	Private	CONTACT:	Sara Rushton 0191 4031642
SITE NAME:	Romano-British enclosed settlement, 800 metres north west of East Bolton, Hedgeley		
designation:	Scheduled Monument	LIST ENTRY NUMBER:	1007446
CONDITION:	Generally satisfactory but with significant localised problems	TREND:	Unknown
PRINCIPAL VULNERABILITY:	Bracken	NEW ENTRY?:	No
OWNER TYPE:	Private	CONTACT:	Sara Rushton 0191 4031642
SITE NAME:	Romano-British farmstead on Beanley Moor, 500m	SSE of Broom Hou	use, Hedgeley
DESIGNATION:	Scheduled Monument	LIST ENTRY NUMBER:	1007452
CONDITION:	Extensive significant problems	TREND:	Declining
PRINCIPAL VULNERABILITY:	Plant growth	NEW ENTRY?:	No
OWNER TYPE:	Private	CONTACT:	Sara Rushton 0191 4031642
SITE NAME:	The Ringses camp, group of burial mounds and two	cairns, Beanley Mo	oor, Hedgeley
DESIGNATION:	Scheduled Monument	LIST ENTRY NUMBER:	1006594
CONDITION:	Generally unsatisfactory with major localised problems	TREND:	Declining
PRINCIPAL VULNERABILITY:	Plant growth	NEW ENTRY?:	No
OWNER TYPE:	Private	CONTACT:	Sara Rushton 0191 4031642
SITE NAME:	Nafferton castle and tower house, 750 metres east	of Nafferton Farm	, Horsley
DESIGNATION:	Scheduled Monument	LIST ENTRY NUMBER:	1018369
CONDITION:	Generally unsatisfactory with major localised problems	TREND:	Declining
PRINCIPAL VULNERABILITY:	Forestry	NEW ENTRY?:	No

- Immediate risk of further rapid deterioration or loss of fabric; no
- solution agreed. Immediate risk of further rapid deterioration or loss of fabric; solution agreed but not yet
- implemented.

 C Slow decay; no solution agreed.
- D Slow decay; solution agreed but not yet implemented.

 E Under repair or in fair to good repair, but no user identified; or under threat of vacancy with no obvious new user (applicable only to buildings capable of beneficial use) use).

Repair scheme in progress and (where applicable) end use or user identified; or functionally redundant buildings with new use agreed but not yet implemented.

NOTE Last year's priority category is shown in brackets (otherwise, New Entry is noted).

ABBREVIATIONS

IMPRICATION: Scheduled Monument, WHS Extensive significant problems Private Round caim 790 metres west of Smithy Strip, Ilderton: Sara Rushton 0191 4031642 SITENAME: Round caim 790 metres west of Smithy Strip, Ilderton: Sara Rushton 0191 4031642 SITENAME: Round caim 790 metres west of Smithy Strip, Ilderton: Sara Rushton 0191 4031642 SITENAME: Round caim 790 metres west of Smithy Strip, Ilderton: UST ENTER NUMBER: IldeRound Index of Scheduled Monument CONDITION: Scheduled Monument CONTACT: Sara Rushton 0191 4031642 SITENAME: Private Old Fawdon Hill West camp, Ingram DESIGNATION: Scheduled Monument CONDITION: Scheduled Monument CONDITION: Scheduled Monument CONDITION: Scheduled Monument CONDITION: Private CONTACT: Sara Rushton 0191 4031642 SITENAME: Declining PRINCEPAL VULLIFIABLITY: Private CONTACT: Tom Gledhill 0191 4031623 SITENAME: Branks Walls Romano-British enclosed settlements, 400m SSE of Kielder LISH KINAME: Branks Walls Romano-British enclosed settlements, 400m SSE of Mielder LISH KINAME: Branks Walls Romano-British enclosed settlements, 400m SSE of Mielder LISH KINAME: Branks Walls Romano-British enclosed settlements, 400m SSE of Mielder LISH KINAME: Scheduled Monument Scheduled Monument Scheduled Monument Scheduled Monument Scheduled Monument LIST KINAME: Sara Rushton 0191 4031642 SITENAME: Scheduled Monument LIST KINAME: Declining PRINCEPAL VULLIFIABLITY: No CONNERT TYPE: Scheduled Monument Scheduled Monument LIST KINAME: Declining RINAME: Scheduled Monument Scheduled Monu	SITE NAME:	Remains of medieval bridge, Chollerford, Humshau	ıgh	
PRINCIPAL VOLUMENABULTY: Other Private CONTACT: Sara Rushton 0191 4031642 STENNAME: Round cairn 790 metres west of Smithy Strip, Ilderton- CEGISHATONE Scheduled Monument UST ENTRY NUMBER: 1016248 CONDITION Generally unsatisfactory with major localised problems FRINCIPAL VULNERABULTY: Forestry Note CONTACT: Sara Rushton 0191 4031642 SIEN MARIE: FORESTRY NOTE CONTACT: Sara Rushton 0191 4031642 SIEN MARIE: OLIG Fawdon Hill West camp, Ingram BERISHIPAN UNISHER: 1006546 CONDITION: Scheduled Monument UST ENTRY NUMBER: 1006546 CONDITION: Generally unsatisfactory with major localised problems FRINCIPAL VULNERABULTY: Bracken CONDITION: Private CONTACT: Tom Gledhill 0191 4031623 SIEN MARIE: Bran's Walls Romano-British enclosed settlements, 400m SSE of Kielder DESIGNATION: Scheduled Monument UST ENTRY NUMBER: 1009670 CONDITION: Extensive significant problems FRINCIPAL VULNERABULTY: No CONNER TIPE: No CONDITION: Extensive significant problems FRINCIPAL VULNERABULTY: No CONNER TIPE: Sara Rushton 0191 4031642 STE NAME: STE NAME: NO CONNER TIPE: Sara Rushton 0191 4031642 STE NAME: STE NAME: NO CONNER TIPE: Sara Rushton 0191 4031642 STE NAME: STE NAME: NO CONNER TIPE: Sara Rushton 0191 4031642 STE NAME: STE NAME: NO CONNER TIPE: Sara Rushton 0191 4031642 STE NAME: STE NAME: NO CONNER TIPE: Sara Rushton 0191 4031642 STE NAME: STE	DESIGNATION:	Scheduled Monument, WHS	LIST ENTRY NUMBER:	1006567
Designation Scheduled Monument UST ENTRY NUMBER 1016248 SITE NAME Round cairn 790 metres west of Smithy Strip, Ilderton DESIGNATION Scheduled Monument UST ENTRY NUMBER 1016248 CONDITION Generally unastifactory with major localised problems Private CONDITION New ENTRY: No DOWNER TYPE Private CONTACT: Sara Rushton 0191 4031642 SITE NAME Old Fawdon Hill West camp, Ingram DESIGNATION: Scheduled Monument UST ENTRY NUMBER 1006546 CONDITION: Problems Private CONDITION: Declining Private CONTACT: Tom Gledhill 0191 4031623 SITE NAME Private CONTACT: Tom Gledhill 0191 4031623 SITE NAME Bran's Walls Romano-British enclosed settlements, 400m SSE of Kielder Head, Kielder DEDIGNATION: Scheduled Monument UST ENTRY NUMBER 1009670 CONDITION: Extensive significant problems TREND: Declining PRINCIPAL VULNERABILITY: Bracken New ENTRY: No CONNER TYPE: Government or agency CONTACT: Sara Rushton 0191 4031642 SITE NAME RESIDENCE CONTACT: Tom Gledhill 0191 4031623 SITE NAME RESIDENCE CONTACT: Tom Gledhill 0191 4031623 SITE NAME RESIDENCE CONTACT: Tom Gledhill 0191 4031623 SITE NAME RESIDENCE CONTACT: Sara Rushton 0191 4031642 SITE NAME ROMANDERSHITT: Forestry CONNER TYPE: Government or agency CONTACT: Sara Rushton 0191 4031642 SITE NAME ROMANDERSHITT: Portestry CONTACT: Sara Rushton 0191 4031642 SITE NAME ROMANDERSHITT: Portestry CONTACT: Sara Rushton 0191 4031642 SITE NAME ROMANDERSHITT: Scheduled Monument LIST FINITY NUMBER 100669 CONTACT: Sara Rushton 0191 4031642 SITE NAME ROMANDERSHITT: Portestry CONTACT: Sara Rushton 0191 4031642 SITE NAME ROMANDERSHITT: Scheduled Monument LIST FINITY NUMBER 100669 CONTACT: Sara Rushton 0191 4031642 SITE NAME ROMANDERSHITT: Scheduled Monument LIST FINITY NUMBER 100669 CONTACT: Sara Ru	CONDITION:	Extensive significant problems	TREND:	Unknown
ROUND CAIR TO PAGE BERGARATIONE CONDITION: CONDITION: CONTACT: CONDITION: CONTACT: CONDITION: CONTACT: CONDITION: CONTACT: CONDITION: CONTACT:	PRINCIPAL VULNERABILITY:	Other	NEW ENTRY?:	No
DESIGNATION: Scheduled Monument LIST ENTRY NUMBER: 1016248 CONDITION: Generally unsatisfactory with major localised problems PRINCIPLY VULNERABILITY: Forestry New ENTRY: No OWNER TYPE: Private Old Fawdon Hill West camp, Ingram DESIGNATION: Scheduled Monument DESIGNATION: Scheduled Monument	OWNER TYPE:	Private	CONTACT:	Sara Rushton 0191 4031642
Generally unsatisfactory with major localised problems PRINCIPAL VULNEARABULY: Forestry New PRINCIPAL VULNEARABULY: Forestry OWNER TYPE: Private Old Fawdon Hill West camp, Ingram DESIGNATION: Scheduled Monument DESIGNATION: S	SITE NAME:	Round cairn 790 metres west of Smithy Strip, Ilder	rton	
problems Private Priv	DESIGNATION:	Scheduled Monument	LIST ENTRY NUMBER:	1016248
OWNER TYPE: Private CONTACT: Sara Rushton 0191 4031642 STE NAME: Old Fawdon Hill West camp, Ingram DESIGNATION: Scheduled Monument LET ENTRY NAMBER: 1006546 CONDITION: Generally unsatisfactory with major localised problems PRINCIPLA VULNERABILITY: Bracken NEW ENTRY): Yes OWNER TYPE: Private CONTACT: Tom Gledhill 0191 4031623 STE NAME: Bran's Walls Romano-British enclosed settlements, 400m SSE of Kielder Head, Kielder DESIGNATION: Scheduled Monument LET ENTRY NAMBER: 1009670 CONDITION: Extensive significant problems TREND: Declining PRINCIPLA VULNERABILITY: Bracken NEW ENTRY): No OWNER TYPE: Government or agency CONTACT: Sara Rushton 0191 4031642 STE NAME: Kershope Castle, Kielder DESIGNATION: Scheduled Monument LIST ENTRY NAMBER: 1018956 CONDITION: Extensive significant problems TREND: Declining PRINCIPLA VULNERABILITY: Forestry NEW ENTRY): No CONDITION: Extensive significant problems TREND: Declining PRINCIPLA VULNERABILITY: Forestry NEW ENTRY): No CONVERT TYPE: Government or agency CONTACT: Sara Rushton 0191 4031642 STE NAME: Remano-British enclosed settlement, 720m north east of Catcleugh, Kielder DESIGNATION: Scheduled Monument LIST ENTRY NAMBER: 1009669 CONDITION: Generally unsatisfactory with major localised problems PRINCIPLA VULNERABILITY: Roo CONDITION: Generally unsatisfactory with major localised problems PRINCIPLA VULNERABILITY: Bracken OWNER TYPE: Government or agency CONTACT: Sara Rushton 0191 4031642 STE NAME: Kyloe camp, Kyloe DESIGNATION: Scheduled Monument LIST ENTRY NAMBER: 1006479 CONDITION: Stable PRINCIPLA VULNERABILITY: Bracken NEW ENTRY): No Stable PRINCIPLA VULNERABILITY: Bracken	CONDITION:		TREND:	Unknown
Old Fawdon Hill West camp, Ingram Scheduled Monument Scheduled Monument Scheduled Monument Generally unsatisfactory with major localised problems RIRINGRAL VALINERABILITY: Bracken NEW ENTRYT: Private Bran's Walls Romano-British enclosed settlements, 400m SSE of Kielder BESIGNATION Scheduled Monument UST ENTRY NUMBER: Bran's Walls Romano-British enclosed settlements, 400m SSE of Kielder BESIGNATION Scheduled Monument UST ENTRY NUMBER: Bracken NEW ENTRY: No CONDITIONE Extensive significant problems TREND: Declining RIRINGRAL VALINERABILITY: Bracken Sovernment or agency CONTACT: Sara Rushton 0191 4031642 STE NAME: Kershope Castle, Kielder Designation Scheduled Monument UST ENTRY NUMBER: I018956 CONDITIONE Extensive significant problems TREND: Declining RIRINGRAL VALINERABILITY: Forestry CONTACT: Sara Rushton 0191 4031642 STE NAME: Romano-British enclosed settlement, 720m north east of Castcleugh, Kielder DESIGNATION Scheduled Monument UST ENTRY NUMBER: I009669 CONDITIONE Scheduled Monument LIST ENTRY NUMBER: I009669 CONDITIONE Scheduled Monument LIST ENTRY NUMBER: No CONDITIONE Scheduled Monument LIST ENTRY NUMBER: I009669 CONDITIONE CONDITIONE Scheduled Monument LIST ENTRY NUMBER: No CONDITIONE CONDITIONE Scheduled Monument LIST ENTRY NUMBER: No CONDITIONE Scheduled Monument LIST EN	PRINCIPAL VULNERABILITY:	Forestry	NEW ENTRY?:	No
Scheduled Monument LIST ENTRY NUMBER: 1006546 CONDITION: Generally unsatisfactory with major localised problems PRINCIPAL VULNERABILITY: Bracken Private CONTACT: Tom Gledhill 0191 4031623 STENAME: Bran's Walls Romano-British enclosed settlements, 40cm SSE of Kielder Head, Kielder Designation: Scheduled Monument LIST ENTRY NUMBER: 1009670 CONDITION: Extensive significant problems TREND: Declining PRINCIPAL VULNERABILITY: Bracken CONTACT: Sara Rushton 0191 4031642 STENAME: Kershope Castle, Kielder DESIGNATION: Scheduled Monument LIST ENTRY NUMBER: 1018956 CONTACT: Sara Rushton 0191 4031642 STENAME: Kershope Castle, Kielder CONDITION: Extensive significant problems TREND: Declining PRINCIPAL VULNERABILITY: Porestry CONTACT: Sara Rushton 0191 4031642 STENAME: Romano-British enclosed settlement, 720m north east of Catcleugh, Kielder DESIGNATION: Scheduled Monument LIST ENTRY NUMBER: 1009669 CONDITION: Generally unsatisfactory with major localised problems PRINCIPAL VULNERABILITY: Bracken CONDITION: Generally unsatisfactory with major localised problems PRINCIPAL VULNERABILITY: Scheduled Monument LIST ENTRY NUMBER: 1009669 CONDITION: Generally unsatisfactory with major localised problems PRINCIPAL VULNERABILITY: Sara Rushton 0191 4031642 STENAME: Kyloe camp, Kyloe CONDITION: Scheduled Monument LIST ENTRY NUMBER: 1009679 CONDITION: Scheduled Monument LIST ENTRY NUMBER: 1006479 CONDITION: Scheduled Monument LIST ENTRY NUMBER: 1006479 CONDITION: Scheduled Monument LIST ENTRY NUMBER: 1006479 CONDITION: Scheduled Monument LIST ENTRY NUMBER: 1006479 CONDITION: Scheduled Monument LIST ENTRY NUMBER: 1006479 CONDITION: Scheduled Monument LIST ENTRY NUMBER: 1006479 CONDITION: Scheduled Monument LIST ENTRY NUMBER: 1006479 TREND: Scheduled Monument LIST ENTRY NUMBER: 1006479 TREND: Scheduled Monument LIST ENTRY NUMBER: 1006479 TREND: NUMBER: NO.	OWNER TYPE:	Private	CONTACT:	Sara Rushton 0191 4031642
Generally unsatisfactory with major localised problems PRINCIPAL VULNERABILITY: Bracken NEW ENTRY: Yes OWNER TYPE Private Bran's Walls Romano-British enclosed settlements, 400m SSE of Kielder Head, Kielder DESIGNATION: Scheduled Monument UST ENTRY NUMBER: 1009670 Extensive significant problems TREND: Declining PRINCIPAL VULNERABILITY: Bracken NEW ENTRY: No OWNER TYPE: Government or agency CONTACT: Sara Rushton 0191 4031642 STENAME Kershope Castle, Kielder DESIGNATION: Scheduled Monument UST ENTRY NUMBER: 1018956 CONTACT: Sara Rushton 0191 4031642 STENAME Kershope Castle, Kielder DESIGNATION: Scheduled Monument UST ENTRY NUMBER: 1018956 CONTACT: Sara Rushton 0191 4031642 STENAME: No OWNER TYPE: Government or agency CONTACT: Sara Rushton 0191 4031642 STENAME: Romano-British enclosed settlement, 720m north east of Catcleugh, Kielder DESIGNATION: Scheduled Monument UST ENTRY NUMBER: 1009669 CONDITION: Generally unsatisfactory with major localised problems PRINCIPAL VULNERABILITY: No CONDITION: Generally unsatisfactory with major localised PRINCIPAL VULNERABILITY: No CONTACT: Sara Rushton 0191 4031642 STENAME: Romano-British enclosed settlement, 720m north east of Catcleugh, Kielder DESIGNATION: Scheduled Monument UST ENTRY NUMBER: 1009669 CONDITION: Generally unsatisfactory with major localised problems PRINCIPAL VULNERABILITY: No Generally satisfactory with significant localised TREND: Sara Rushton 0191 4031642 STENAME: Kyloe camp, Kyloe STENAME: Kyloe camp, Kyloe STENAME: Kyloe camp, Kyloe DESIGNATION: Scheduled Monument UST ENTRY NUMBER: 1006479 TREND: Stable TREND: Stable TREND: Stable	SITE NAME:	Old Fawdon Hill West camp, Ingram		
PRINCIPAL VULNERABLITY: Bracken	designation:	Scheduled Monument	LIST ENTRY NUMBER:	1006546
OWNER TYPE Bran's Walls Romano-British enclosed settlements, 400m SSE of Kielder Head, Kielder DESIGNATION: Scheduled Monument Extensive significant problems TREND: Declining PRINCIPAL VULNERABILITY: Bracken OWNER TYPE Government or agency CONTACT: Sara Rushton 0191 4031642 SITE NAME: Kershope Castle, Kielder DESIGNATION: Scheduled Monument LIST ENTRY NUMBER: 1018956 CONDITION: Extensive significant problems TREND: Declining PRINCIPAL VULNERABILITY: Forestry New ENTRY: No OWNER TYPE: Government or agency CONTACT: Sara Rushton 0191 4031642 SITE NAME: Kershope Castle, Kielder DESIGNATION: Scheduled Monument LIST ENTRY NUMBER: 1018956 CONDITION: Declining PRINCIPAL VULNERABILITY: Forestry No OWNER TYPE: Government or agency CONTACT: Sara Rushton 0191 4031642 SITE NAME: Romano-British enclosed settlement, 720m north east of Catcleugh, Kielder DESIGNATION: Scheduled Monument LIST ENTRY NUMBER: 1009669 CONDITION: Generally unsatisfactory with major localised problems PRINCIPAL VULNERABILITY: No OWNER TYPE: Government or agency CONTACT: Sara Rushton 0191 4031642 STEENAME: No OWNER TYPE: Government or agency CONTACT: Sara Rushton 0191 4031642 STEENAME: Kyloe camp, Kyloe DESIGNATION: Scheduled Monument LIST ENTRY NUMBER: 1006479 CONTACT: Sara Rushton 0191 4031642 STEENAME: Kyloe camp, Kyloe DESIGNATION: Scheduled Monument LIST ENTRY NUMBER: 1006479 CONTACT: Sara Rushton 0191 4031642 STEENAME: Kyloe camp, Kyloe DESIGNATION: Scheduled Monument LIST ENTRY NUMBER: 1006479 CONDITION: Scheduled Monument LIST ENTRY NUMBER: 1006479 CONTACT: Stable PRINCIPAL VULNERABILITY: No	CONDITION:		TREND:	Declining
Bran's Walls Romano-British enclosed settlements, 400m SSE of Kielder Head, Kielder DESIGNATION: Scheduled Monument LIST ENTRY NUMBER: 1009670 CONDITION: Extensive significant problems TREND: Declining PRINCIPAL VULNERABILITY: Bracken NEW ENTRY: No OWNER TYPE: Government or agency CONTACT: Sara Rushton 0191 4031642 SITE NAME: Kershope Castle, Kielder DESIGNATION: Scheduled Monument LIST ENTRY NUMBER: 1018956 CONDITION: Extensive significant problems TREND: Declining PRINCIPAL VULNERABILITY: Forestry New ENTRY: No OWNER TYPE: Government or agency CONTACT: Sara Rushton 0191 4031642 SITE NAME: Romano-British enclosed settlement, 720m north east of Catcleugh, Kielder DESIGNATION: Scheduled Monument LIST ENTRY NUMBER: 1009669 CONDITION: Scheduled Monument LIST ENTRY NUMBER: 1009669 CONDITION: Generally unsatisfactory with major localised problems PRINCIPAL VULNERABILITY: No OWNER TYPE: Government or agency CONTACT: Sara Rushton 0191 4031642 SITE NAME: Kyloe camp, Kyloe DESIGNATION: Scheduled Monument LIST ENTRY NUMBER: 1009669 CONDITION: Scheduled Monument LIST ENTRY NUMBER: 1009669 CONTACT: Sara Rushton 0191 4031642 SITE NAME: Kyloe camp, Kyloe DESIGNATION: Scheduled Monument LIST ENTRY NUMBER: 1006479 CONDITION: Stable PRINCIPAL VULNERABILITY: Bracken NEW ENTRY: No	PRINCIPAL VULNERABILITY:	Bracken	NEW ENTRY?:	Yes
DESIGNATION: Scheduled Monument LIST ENTRY NUMBER: 1009670 CONDITION: Extensive significant problems TREND: Declining PRINCIPAL VULNERABILITY: Bracken OWNER TYPE: Government or agency CONTACT: Sara Rushton 0191 4031642 STEENAME: Kershope Castle, Kielder SETENAME: Kershope Castle, Kielder DESIGNATION: Scheduled Monument LIST ENTRY NUMBER: 1018956 CONDITION: Extensive significant problems TREND: Declining PRINCIPAL VULNERABILITY: Forestry No OWNER TYPE: Government or agency CONTACT: Sara Rushton 0191 4031642 STEENAME: Romano-British enclosed settlement, 720m north east of Catcleugh, Kielder DESIGNATION: Scheduled Monument LIST ENTRY NUMBER: 1009669 CONDITION: Generally unsatisfactory with major localised problems PRINCIPAL VULNERABILITY: Bracken NEW ENTRY): No OWNER TYPE: Government or agency CONTACT: Sara Rushton 0191 4031642 STEENAME: Romano-British enclosed settlement, 720m north east of Catcleugh, Kielder DESIGNATION: Scheduled Monument LIST ENTRY NUMBER: 1009669 CONDITION: Generally unsatisfactory with major localised problems PRINCIPAL VULNERABILITY: Bracken NEW ENTRY): No CONTACT: Sara Rushton 0191 4031642 STEENAME: Kyloe camp, Kyloe DESIGNATION: Scheduled Monument LIST ENTRY NUMBER: 1006479 CONDITION: Scheduled Monument LIST ENTRY NUMBER: 1006479 CONDITION: Scheduled Monument LIST ENTRY NUMBER: 1006479 CONDITION: Scheduled Monument LIST ENTRY NUMBER: No	OWNER TYPE:	Private	CONTACT:	Tom Gledhill 0191 4031623
Extensive significant problems Extensive significant problems Remodificant problems Remo	SITE NAME:	Bran's Walls Romano-British enclosed settlements	, 400m SSE of Kield	er Head, Kielder
PRINCIPAL VULNERABILITY: Bracken NEW ENTRY: No CONTACT: Sara Rushton 0191 4031642 STE NAME: Kershope Castle, Kielder Scheduled Monument LIST ENTRY NUMBER: LIST ENTRY NUMBER: 1018956 CONDITION: Extensive significant problems TREND: Declining PRINCIPAL VULNERABILITY: Forestry New ENTRY: No CONTACT: Sara Rushton 0191 4031642 STE NAME: Romano-British enclosed settlement, 720m north east of Catcleugh, Kielder DESIGNATION: Scheduled Monument LIST ENTRY NUMBER: 1009669 CONDITION: Generally unsatisfactory with major localised problems PRINCIPAL VULNERABILITY: Bracken NEW ENTRY: No CONTACT: Sara Rushton 0191 4031642 STE NAME: ROMANO-British enclosed settlement, 720m north east of Catcleugh, Kielder DESIGNATION: Scheduled Monument LIST ENTRY NUMBER: No CONTACT: Sara Rushton 0191 4031642 STE NAME: Kyloe camp, Kyloe DESIGNATION: Scheduled Monument LIST ENTRY NUMBER: 1006479 CONTACT: Stable PRINCIPAL VULNERABILITY: Bracken NEW ENTRY: No DESIGNATION: Scheduled Monument LIST ENTRY NUMBER: 1006479 CONDITION: Generally satisfactory but with significant localised problems FRINCIPAL VULNERABILITY: Bracken NEW ENTRY: No	DESIGNATION:	Scheduled Monument	LIST ENTRY NUMBER:	1009670
OWNER TYPE: Government or agency CONTACT: Sara Rushton 0191 4031642 SITE NAME: Kershope Castle, Kielder DESIGNATION: Scheduled Monument UST ENTRY NUMBER: 1018956 CONDITION: Extensive significant problems TREND: Declining PRINCIPAL VULNERABILITY: Forestry New ENTRY: No OWNER TYPE: Government or agency CONTACT: Sara Rushton 0191 4031642 SITE NAME: Romano-British enclosed settlement, 720m north east of Catcleugh, Kielder DESIGNATION: Scheduled Monument UST ENTRY NUMBER: 1009669 CONDITION: Generally unsatisfactory with major localised problems PRINCIPAL VULNERABILITY: Bracken NEW ENTRY: No OWNER TYPE: Government or agency CONTACT: Sara Rushton 0191 4031642 SITE NAME: Kyloe camp, Kyloe DESIGNATION: Scheduled Monument UST ENTRY NUMBER: 1006479 CONDITION: Generally satisfactory but with significant localised problems RINCIPAL VULNERABILITY: Bracken NEW ENTRY: No CONTACT: Sara Rushton 0191 4031642 TREND: Stable PRINCIPAL VULNERABILITY: Bracken NEW ENTRY: No CONDITION: Generally satisfactory but with significant localised problems RINCIPAL VULNERABILITY: Bracken NEW ENTRY: No	CONDITION:	Extensive significant problems	TREND:	Declining
ISTE NAME: Kershope Castle, Kielder DESIGNATION: Scheduled Monument LIST ENTRY NUMBER: 1018956 CONDITION: Extensive significant problems TREND: Declining PRINCIPAL VULNERABILITY: Forestry NEW ENTRYP: No OWNER TYPE: Government or agency CONTACT: Sara Rushton 0191 4031642 SITE NAME: Romano-British enclosed settlement, 720m north east of Catcleugh, Kielder DESIGNATION: Scheduled Monument LIST ENTRY NUMBER: 1009669 CONDITION: Generally unsatisfactory with major localised problems PRINCIPAL VULNERABILITY: Bracken NEW ENTRYP: No OWNER TYPE: Government or agency CONTACT: Sara Rushton 0191 4031642 SITE NAME: Kyloe camp, Kyloe DESIGNATION: Scheduled Monument LIST ENTRY NUMBER: 1006479 CONDITION: Generally satisfactory but with significant localised problems REND: Stable PRINCIPAL VULNERABILITY: Bracken NEW ENTRYP: No CONDITION: Generally satisfactory but with significant localised problems REND: Stable PRINCIPAL VULNERABILITY: Bracken NEW ENTRYP: No	PRINCIPAL VULNERABILITY:	Bracken	NEW ENTRY?:	No
DESIGNATION: Scheduled Monument LIST ENTRY NUMBER: 1018956 CONDITION: Extensive significant problems TREND: Declining PRINCIPAL VULNERABILITY: Forestry New ENTRY: No OWNER TYPE: Government or agency CONTACT: Sara Rushton 0191 4031642 SITE NAME: Romano-British enclosed settlement, 720m north east of Catcleugh, Kielder DESIGNATION: Scheduled Monument LIST ENTRY NUMBER: 1009669 CONDITION: Generally unsatisfactory with major localised problems PRINCIPAL VULNERABILITY: Bracken NEW ENTRY: No OWNER TYPE: Government or agency CONTACT: Sara Rushton 0191 4031642 SITE NAME: Kyloe camp, Kyloe DESIGNATION: Scheduled Monument LIST ENTRY NUMBER: 1006479 CONDITION: Generally satisfactory but with significant localised problems FIREND: Stable PRINCIPAL VULNERABILITY: Bracken NEW ENTRY: No	OWNER TYPE:	Government or agency	CONTACT:	Sara Rushton 0191 4031642
Extensive significant problems TREND: Declining PRINCIPAL VULNERABILITY: Forestry New Entry?: No OWNER TYPE: Government or agency CONTACT: Sara Rushton 0191 4031642 SITE NAME: Romano-British enclosed settlement, 720m north east of Catcleugh, Kielder DESIGNATION: Scheduled Monument LIST ENTRY NUMBER: 1009669 CONDITION: Generally unsatisfactory with major localised problems PRINCIPAL VULNERABILITY: Bracken NEW ENTRY?: No OWNER TYPE: Government or agency CONTACT: Sara Rushton 0191 4031642 SITE NAME: Kyloe camp, Kyloe DESIGNATION: Scheduled Monument LIST ENTRY NUMBER: 1006479 CONDITION: Generally satisfactory but with significant localised problems PRINCIPAL VULNERABILITY: Bracken NEW ENTRY?: No Stable PRINCIPAL VULNERABILITY: Bracken NEW ENTRY?: No	SITE NAME:	Kershope Castle, Kielder		
PRINCIPAL VULNERABILITY: Forestry Government or agency Forestry Government or agency Government or agency Forestry Government or agency Forestry Government or agency Forestry Government or agency Forestry Romano-British enclosed settlement, 720m north east of Catcleugh, Kielder Designation: Scheduled Monument LIST ENTRY NUMBER: 1009669 TREND: Declining PRINCIPAL VULNERABILITY: Bracken Forestry Romano-British enclosed settlement, 720m north east of Catcleugh, Kielder TREND: Declining PRINCIPAL VULNERABILITY: Bracken New ENTRY?: No CONTACT: Sara Rushton 0191 4031642 FORESIGNATION: Scheduled Monument LIST ENTRY NUMBER: 1006479 TREND: Stable PRINCIPAL VULNERABILITY: Bracken New ENTRY?: No	DESIGNATION:	Scheduled Monument	LIST ENTRY NUMBER:	1018956
Government or agency CONTACT: Sara Rushton 0191 4031642 Romano-British enclosed settlement, 720m north east of Catcleugh, Kielder Designation: Scheduled Monument LIST ENTRY NUMBER: 1009669 CONDITION: Generally unsatisfactory with major localised problems PRINCIPAL VULNERABILITY: Bracken NEW ENTRY): No CONTACT: Sara Rushton 0191 4031642 SITE NAME: Kyloe camp, Kyloe DESIGNATION: Scheduled Monument LIST ENTRY NUMBER: 1006479 CONDITION: Generally satisfactory but with significant localised problems PRINCIPAL VULNERABILITY: Bracken NEW ENTRY): No	CONDITION:	Extensive significant problems	TREND:	Declining
Romano-British enclosed settlement, 720m north east of Catcleugh, Kielder DESIGNATION: Scheduled Monument LIST ENTRY NUMBER: 1009669 CONDITION: Generally unsatisfactory with major localised problems PRINCIPAL VULNERABILITY: Bracken NEW ENTRY?: No CONTACT: Sara Rushton 0191 4031642 Kyloe camp, Kyloe SITE NAME: Kyloe camp, Kyloe CONDITION: Scheduled Monument LIST ENTRY NUMBER: 1006479 CONDITION: Generally satisfactory but with significant localised problems Bracken NEW ENTRY?: No No NEW ENTRY: NUMBER: No	PRINCIPAL VULNERABILITY:	Forestry	NEW ENTRY?:	No
DESIGNATION: Scheduled Monument LIST ENTRY NUMBER: 1009669 CONDITION: Generally unsatisfactory with major localised problems PRINCIPAL VULNERABILITY: Bracken OWNER TYPE: Government or agency SITE NAME: Kyloe camp, Kyloe DESIGNATION: Scheduled Monument LIST ENTRY NUMBER: 1009669 Declining No CONTACT: Sara Rushton 0191 4031642 LIST ENTRY NUMBER: 1006479 CONDITION: Generally satisfactory but with significant localised problems PRINCIPAL VULNERABILITY: Bracken NEW ENTRY?: No	OWNER TYPE:	Government or agency	CONTACT:	Sara Rushton 0191 4031642
Generally unsatisfactory with major localised problems PRINCIPAL VULNERABILITY: Bracken OWNER TYPE: Government or agency Kyloe camp, Kyloe Designation: Scheduled Monument CONDITION: Generally satisfactory but with significant localised problems PRINCIPAL VULNERABILITY: Bracken Declining No CONTACT: Sara Rushton 0191 4031642 LIST ENTRY NUMBER: 1006479 TREND: Stable PRINCIPAL VULNERABILITY: Bracken NEW ENTRY?: No	SITE NAME:	Romano-British enclosed settlement, 720m north	east of Catcleugh, k	Kielder
problems pro	DESIGNATION:	Scheduled Monument	LIST ENTRY NUMBER:	1009669
OWNER TYPE: Government or agency CONTACT: Sara Rushton 0191 4031642 SITE NAME: Kyloe camp, Kyloe DESIGNATION: Scheduled Monument LIST ENTRY NUMBER: 1006479 CONDITION: Generally satisfactory but with significant localised problems PRINCIPAL VULNERABILITY: Bracken NEW ENTRY: No	CONDITION:		TREND:	Declining
Kyloe camp, Kyloe DESIGNATION: Scheduled Monument LIST ENTRY NUMBER: 1006479 CONDITION: Generally satisfactory but with significant localised problems PRINCIPAL VULNERABILITY: Bracken NEW ENTRY: No	PRINCIPAL VULNERABILITY:	Bracken	NEW ENTRY?:	No
DESIGNATION: Scheduled Monument LIST ENTRY NUMBER: 1006479 CONDITION: Generally satisfactory but with significant localised problems PRINCIPAL VULNERABILITY: Bracken LIST ENTRY NUMBER: 1006479 TREND: Stable New Entry?: No	OWNER TYPE:	Government or agency	CONTACT:	Sara Rushton 0191 4031642
Generally satisfactory but with significant localised problems PRINCIPAL VULNERABILITY: Bracken Generally satisfactory but with significant localised problems NEW ENTRY: No	SITE NAME:	Kyloe camp, Kyloe		
problems PRINCIPAL VULNERABILITY: Bracken NEW ENTRY?: No	DESIGNATION:	Scheduled Monument	LIST ENTRY NUMBER:	1006479
	CONDITION:		TREND:	Stable
OWNER TYPE: Private CONTACT: Sara Rushton 0191 4031642	PRINCIPAL VULNERABILITY:	Bracken	NEW ENTRY?:	No
	OWNER TYPE:	Private	CONTACT:	Sara Rushton 0191 4031642

- Immediate risk of further rapid deterioration or loss of fabric; no
- solution agreed.
 Immediate risk of further rapid deterioration or loss of fabric; solution agreed but not yet implemented.
- C Slow decay; no solution agreed.
- D Slow decay; solution agreed but not yet implemented.

 E Under repair or in fair to good repair, but no user identified; or under threat of vacancy with no obvious new user (applicable only to buildings capable of beneficial use) use).

Repair scheme in progress and (where applicable) end use or user identified; or functionally redundant buildings with new use agreed but not yet implemented.

NOTE Last year's priority category is shown in brackets (otherwise, New Entry is noted).

ABBREVIATIONS

SITE NAME:	Earthwork 370 yards (340 metres) east of Low Ste	ad, Lowick	
DESIGNATION:	Scheduled Monument	LIST ENTRY NUMBER:	1006529
CONDITION:	Generally unsatisfactory with major localised problems	TREND:	Declining
PRINCIPAL VULNERABILITY:	Scrub/tree growth	NEW ENTRY?:	No
OWNER TYPE:	Private	CONTACT:	Sara Rushton 0191 4031642
SITE NAME:	Newminster Abbey, Mitford Road, Morpeth		
DESIGNATION:	Scheduled Monument and Listed Building grade II	LIST ENTRY NUMBER:	1006563 and 1155952
CONDITION:	Generally unsatisfactory with major localised problems	TREND:	Declining
PRINCIPAL VULNERABILITY:	Scrub/tree growth	NEW ENTRY?:	No
OWNER TYPE:	Private	CONTACT:	Sara Rushton 0191 4031642
SITE NAME:	Camp in Oakwood, south east of Plenmeller village	e, Plenmeller with V	Vhitfield
DESIGNATION:	Scheduled Monument	LIST ENTRY NUMBER:	1006484
CONDITION:	Generally unsatisfactory with major localised problems	TREND:	Declining
PRINCIPAL VULNERABILITY:	Scrub/tree growth	NEW ENTRY?:	No
OWNER TYPE:	Private	CONTACT:	Tom Gledhill 0191 4031623
SITE NAME:	Ellsnook round barrow, 175 metres north east of Heiferlaw Bridge, Rennington		
DESIGNATION:	Scheduled Monument	LIST ENTRY NUMBER:	1006564
CONDITION:	Generally satisfactory but with significant localised problems	TREND:	Stable
PRINCIPAL VULNERABILITY:	Forestry	NEW ENTRY?:	No
OWNER TYPE:	Private	CONTACT:	Sara Rushton 0191 4031642
SITE NAME:	Cairn, 900 metres north east of Old Rothbury hillf	ort, Rothbury	
DESIGNATION:	Scheduled Monument	LIST ENTRY NUMBER:	1008757
CONDITION:	Generally unsatisfactory with major localised problems	TREND:	Unknown
PRINCIPAL VULNERABILITY:	Plant growth	NEW ENTRY?:	No
OWNER TYPE:	Private	CONTACT:	Sara Rushton 0191 4031642
SITE NAME:	Old Rothbury multivallate hillfort and cairnfield, Ro	othbury	
DESIGNATION:	Scheduled Monument	LIST ENTRY NUMBER:	1011616
CONDITION:	Extensive significant problems	TREND:	Improving
PRINCIPAL VULNERABILITY:	Plant growth	NEW ENTRY?:	No
OWNER TYPE:	Private	CONTACT:	Sara Rushton 0191 4031642
SITE NAME:	The vallum between Oatens Bank, Harlow Hill, and	d Whittle Dene Wa	atercourse in wall mile 16, Stamfordh
DESIGNATION:	Scheduled Monument, WHS	LIST ENTRY NUMBER:	1010621
CONDITION:	Extensive significant problems	TREND:	Unknown
PRINCIPAL VULNERABILITY:	Arable ploughing	NEW ENTRY?:	No
OWNER TYPE:	Private	CONTACT:	Mike Collins 0191 4031632

- Immediate risk of further rapid deterioration or loss of fabric; no
- solution agreed. Immediate risk of further rapid deterioration or loss of fabric; solution agreed but not yet
- implemented.

 C Slow decay; no solution agreed.
- D Slow decay; solution agreed but not yet implemented.

 E Under repair or in fair to good repair, but no user identified; or under threat of vacancy with no obvious new user (applicable only to buildings capable of beneficial use) use).
 - Repair scheme in progress and (where applicable) end use or user identified; or functionally redundant buildings with new use agreed but not yet implemented.

NOTE Last year's priority category is shown in brackets (otherwise, New Entry is noted).

ABBREVIATIONS

SITE NAME:	Hadrian's Wall ar miles 25, 26 and	nd vallum between St Oswald's Co 27 Wall	ttages, east of Brunton Gate and the North Tyne in wall		
DESIGNATION:	Scheduled Monur		LIST ENTRY NUMBER:	1018581	
CONDITION:	Generally satisfactory but with significant localised problems		TREND:	Improving	
PRINCIPAL VULNERABILITY:	Metal detecting -	unlicensed	NEW ENTRY?:	No	
OWNER TYPE:	Other		CONTACT:	Mike Collins 0191 4031632	
SITE NAME:	Medieval monast	ic sheep farm (bercaria), 550 metro	s north east of Whittondean Farm, Whitton and Tosson		
DESIGNATION:	Scheduled Monur	ment	LIST ENTRY NUMBER:	1011292	
CONDITION:	Extensive significa	nt problems	TREND:	Declining	
PRINCIPAL VULNERABILITY:	Bracken		NEW ENTRY?:	No	
OWNER TYPE:	Mixed, multiple o	wners	CONTACT:	Sara Rushton 0191 4031642	
SITE NAME:	Two round cairn	s, 590 metres and 610 metres east	of Burn Brae, Wh	nitton and Tosson	
DESIGNATION:	Scheduled Monur	ment	LIST ENTRY NUMBER:	1017197	
CONDITION:	Generally satisfac	tory but with significant localised	TREND:	Unknown	
PRINCIPAL VULNERABILITY:	Plant growth		NEW ENTRY?:	No	
OWNER TYPE:	Private, multiple	owners	CONTACT:	Sara Rushton 0191 4031642	
SITE NAME:	Low Chibburn medieval preceptory, C16 house and World War II pillbox, Widdrington Village			lbox, Widdrington Village	
DESIGNATION:	Scheduled Monur	ment	LIST ENTRY NUMBER:	1014679	
CONDITION:	Generally unsatist	factory with major localised	TREND:	Declining	
PRINCIPAL VULNERABILITY:	Deterioration - in	Deterioration - in need of management		No	
OWNER TYPE:	Private		CONTACT:	Sara Rushton 0191 4031642	
	SITE NAME:	Tillmouth Park, Duddo / Cornhill-on-Tweed	Early and late C19 pleasure grounds and formal gardens The picturesque walks alongside the River Till, along The Dean and to the 'eye-catcher' Twizel Castle, are masked natural woodland regeneration. Several other heritage assets situated within the park and garden are in poor condition, including ha-ha walls, garden walls, an ornate Gothick bridge and the Henlaw Tunnel.		
	DESIGNATION:	Registered Park and Garden grade II*, 11 LBs, 2 SMs			
	CONDITION:	Generally unsatisfactory with major localised problems			
D Historic England	VULNERABILITY:	High			
	TREND:	Declining			
	NEW ENTRY?:	No			
	OWNER TYPE:	Local authority, multiple owners			
	LIST ENTRY NUMBER:	1001053	Contact: Tom G	ledhill 0191 4031623	
	SITE NAME:	Seaton Delaval, Seaton Valley		arly C18 park and garden, partially restor	
	DESIGNATION:	Registered Park and Garden grade II*, 20 LBs, part in CA	in the 1950s-60s. The house and landscape designs are attributed to Sir John Vanbrugh in 1719. The approach avenue is deteriorating, and woodland regeneration is concealing key landscape features, including earthworks and the mausoleum. A Conservation Management Plan I been produced. The site was awarded a National Lotter Heritage Fund grant in 2016 and major conservation and		
	CONDITION:	Generally satisfactory but with significant localised problems			



© Historic England

SITE NAME:	Seaton Delaval, Seaton Valley
DESIGNATION:	Registered Park and Garden grade II*, 20 LBs, part in CA
CONDITION:	Generally satisfactory but with significant localised problems
VULNERABILITY:	Medium
TREND:	Improving
NEW ENTRY?:	No
OWNER TYPE:	Charity (heritage)
LIST ENTRY NUMBER:	1001052

Heritage Fund grant in 2016 and major conservation and repair works have now been completed. A Historic England Repair Grant has resulted in repairs to the ha-ha walls and corner bastion enclosing the churchyard.

Contact: Tom Gledhill 0191 4031623

PRIORITY CATEGORIES

- Immediate risk of further rapid deterioration or loss of fabric; no
- solution agreed. Immediate risk of further rapid deterioration or loss of fabric; solution agreed but not yet implemented.
- C Slow decay; no solution agreed.
- D
- Slow decay; solution agreed but F not yet implemented.
 Under repair or in fair to good repair, but no user identified; or under threat of vacancy with no obvious new user (applicable only to buildings capable of beneficial
- Repair scheme in progress and (where applicable) end use or user identified; or functionally redundant buildings with new use agreed but not yet implemented.

NOTE Last year's priority category is shown in brackets (otherwise, New Entry is noted).

ABBREVIATIONS

Conservation Area Listed Building Local Planning Authority National Park Registered Park and Garden Scheduled Monument LPA NP RPG SM UA Unitary Authority
WHS World Heritage Site

SITE NAME:	Berwick-upon-Tweed		
DESIGNATION:	Conservation Area, 265 LBs, 4 SMs	NEW ENTRY?:	No
CONDITION:	Very bad	TREND:	Improving significantly
VULNERABILITY:	Low	CONTACT:	Liz Williams (LPA) 01670 620305
SITE NAME:	Blyth Central, Blyth		
DESIGNATION:	Conservation Area, LB grade II	NEW ENTRY?:	No
CONDITION:	Poor	TREND:	Deteriorating
VULNERABILITY:	Medium	CONTACT:	Sara Rushton (LPA) 01670 620305
SITE NAME:	Hexham		
DESIGNATION:	Conservation Area, 182 LBs, RPG grade I, 2 SMs	NEW ENTRY?:	No
CONDITION:	Poor	TREND:	Deteriorating
VULNERABILITY:	Medium	CONTACT:	Sara Rushton (LPA) 01670 620305
SITE NAME:	Spittal, Berwick-upon-Tweed		
DESIGNATION:	Conservation Area, 7 LBs	NEW ENTRY?:	No
CONDITION:	Poor	TREND:	Deteriorating
VULNERABILITY:	Medium	CONTACT:	Liz Williams (LPA) 01670 620305
SITE NAME:	Tweedmouth, Berwick-upon-Tweed		
DESIGNATION:	Conservation Area, 18 LBs, part in SM	NEW ENTRY?:	No
CONDITION:	Very bad	TREND:	Deteriorating
VULNERABILITY:	Low	CONTACT:	Liz Williams (LPA) 01670 620305
NORTHUMBERLAND	(NP)		
SITE NAME:	Glead's Cleugh Iron Age promontory fort, Akeld, N	Northumberland (U	JA)
DESIGNATION:	Scheduled Monument	LIST ENTRY NUMBER:	1014930
CONDITION:	Generally satisfactory but with significant localised problems	TREND:	Declining
PRINCIPAL VULNERABILITY:	Bracken	NEW ENTRY?:	No
OWNER TYPE:	Private	CONTACT:	Tom Gledhill 0191 4031623
SITE NAME:	Romano-British farmstead 900 metres north east o Northumberland (UA)	of triangulation poir	nt on Gains Law, Akeld,
DESIGNATION:	Scheduled Monument, RB	LIST ENTRY NUMBER:	1017381
CONDITION:	Generally unsatisfactory with major localised problems	TREND:	Stable
PRINCIPAL VULNERABILITY:	Bracken	NEW ENTRY?:	No
OWNER TYPE:	Private	CONTACT:	Sara Rushton 0191 4031642
SITE NAME:	Two medieval shielings on Akeld Hill, 680m WNW	of Gleadscleugh, A	Akeld, Northumberland (UA)
DESIGNATION:	Scheduled Monument	LIST ENTRY NUMBER:	1018349
CONDITION:	Generally unsatisfactory with major localised problems	TREND:	Unknown
PRINCIPAL VULNERABILITY:	Bracken	NEW ENTRY?:	No
OWNER TYPE:	Private	CONTACT:	Tom Gledhill 0191 4031623

- C Slow decay; no solution agreed.
- Immediate risk of further rapid deterioration or loss of fabric; no solution agreed.
 Immediate risk of further rapid deterioration or loss of fabric; solution agreed but not yet implemented.

 Slow decay; solution agreed but F not yet implemented.

 Under repair or in fair to good repair, but no user identified; or under threat of vacancy with no obvious new user (applicable only to buildings capable of beneficial like). use).
 - Repair scheme in progress and (where applicable) end use or user identified; or functionally redundant buildings with new use agreed but not yet implemented.

NOTE Last year's priority category is shown in brackets (otherwise, New Entry is noted).

ABBREVIATIONS

SITE NAME:	Unenclosed scooped settlement on the east slope Cottages, Akeld, Northumberland (UA)	of Harehope Hill, 7	750 metres south east of High Akeld
DESIGNATION:	Scheduled Monument, RB	LIST ENTRY NUMBER:	1014932
CONDITION:	Generally unsatisfactory with major localised problems	TREND:	Improving
PRINCIPAL VULNERABILITY:	Plant growth	NEW ENTRY?:	No
OWNER TYPE:	Private	CONTACT:	Sara Rushton 0191 4031642
SITE NAME:	Enclosures on Meggrim's Knowe, Alnham, Northu	mberland (UA)	
DESIGNATION:	Scheduled Monument	LIST ENTRY NUMBER:	1006589
CONDITION:	Generally unsatisfactory with major localised problems	TREND:	Declining
PRINCIPAL VULNERABILITY:	Bracken	NEW ENTRY?:	No
OWNER TYPE:	Private	CONTACT:	Sara Rushton 0191 4031642
SITE NAME:	Ingram Farm: prehistoric to post-medieval settlem Northumberland (UA)	ent, agricultural and	funerary remains, Alnham / Ingram,
DESIGNATION:	Scheduled Monument	LIST ENTRY NUMBER:	1021382
CONDITION:	Extensive significant problems	TREND:	Improving
PRINCIPAL VULNERABILITY:	Plant growth	NEW ENTRY?:	No
OWNER TYPE:	Private	CONTACT:	Tom Gledhill 0191 4031623
SITE NAME:	Three cross dykes on Middle Hill, Alwinton, North	numberland (UA)	
DESIGNATION:	Scheduled Monument	LIST ENTRY NUMBER:	1007525
CONDITION:	Generally unsatisfactory with major localised problems	TREND:	Stable
PRINCIPAL VULNERABILITY:	Forestry	NEW ENTRY?:	No
OWNER TYPE:	Mixed, multiple owners	CONTACT:	Sara Rushton 0191 4031642
SITE NAME:	Haltwhistle Burn Roman temporary camps 2 and 3 Northumberland (UA)	and area of cord r	ig cultivation, Haltwhistle,
DESIGNATION:	Scheduled Monument, WHS	LIST ENTRY NUMBER:	1010946
CONDITION:	Generally satisfactory but with significant localised problems	TREND:	Stable
PRINCIPAL VULNERABILITY:	Stock erosion - moderate	NEW ENTRY?:	No
OWNER TYPE:	Charity (heritage)	CONTACT:	Mike Collins 0191 4031632
SITE NAME:	Cross dyke, south of Campville, Harbottle, North	umberland (UA)	
DESIGNATION:	Scheduled Monument	LIST ENTRY NUMBER:	1011396
CONDITION:	Generally unsatisfactory with major localised problems	TREND:	Declining
PRINCIPAL VULNERABILITY:	Plant growth	NEW ENTRY?:	No
OWNER TYPE:	Government or agency	CONTACT:	Sara Rushton 0191 4031642
SITE NAME:	Hadrian's Wall and associated features between the of milecastle 36 in wall miles 34, 35 and 36, Haydo	ne boundary east of n / Simonburn / Ban	turret 34a and the field boundary west rdon Mill, Northumberland (UA)
DESIGNATION:	Scheduled Monument, WHS	LIST ENTRY NUMBER:	1010964
CONDITION:	Generally satisfactory but with significant localised problems	TREND:	Stable
PRINCIPAL VULNERABILITY:	Animal burrowing - moderate	NEW ENTRY?:	No
OWNER TYPE:	Mixed, multiple owners	CONTACT:	Mike Collins 0191 4031632

- Immediate risk of further rapid deterioration or loss of fabric; no
- solution agreed. Immediate risk of further rapid deterioration or loss of fabric; solution agreed but not yet implemented.
- C Slow decay; no solution agreed.
- D Slow decay; solution agreed but not yet implemented.

 E Under repair or in fair to good repair, but no user identified; or under threat of vacancy with no obvious new user (applicable only to buildings capable of beneficial use) use).

Repair scheme in progress and (where applicable) end use or user identified; or functionally redundant buildings with new use agreed but not yet implemented.

NOTE Last year's priority category is shown in brackets (otherwise, New Entry is noted).

ABBREVIATIONS

SITE NAME:	Shieling, 500 metres south west of Spy Crags, Hen	shaw, Northumber	land (UA)
DESIGNATION:	Scheduled Monument	LIST ENTRY NUMBER:	1011839
CONDITION:	Generally unsatisfactory with major localised problems	TREND:	Declining
PRINCIPAL VULNERABILITY:	Plant growth	NEW ENTRY?:	No
OWNER TYPE:	Private	CONTACT:	Sara Rushton 0191 4031642
SITE NAME:	Seatsides 1 Roman temporary camp and section of from Once Brewed to the south side of the B6318 (UA)	the Stanegate Rom , Henshaw / Melkri	nan road from the west side of the road dge / Haltwhistle, Northumberland
DESIGNATION:	Scheduled Monument, WHS	LIST ENTRY NUMBER:	1010940
CONDITION:	Generally satisfactory but with significant localised problems	TREND:	Stable
PRINCIPAL VULNERABILITY:	Stock erosion - moderate	NEW ENTRY?:	No
OWNER TYPE:	Private	CONTACT:	Mike Collins 0191 4031632
SITE NAME:	C18 water mill at Grasslees, Hepple, Northumber	and (UA)	
DESIGNATION:	Scheduled Monument	LIST ENTRY NUMBER:	1006404
CONDITION:	Generally unsatisfactory with major localised problems	TREND:	Declining
PRINCIPAL VULNERABILITY:	Natural erosion - moderate	NEW ENTRY?:	No
OWNER TYPE:	Mixed, multiple owners	CONTACT:	Sara Rushton 0191 4031642
SITE NAME:	Bastle 150 metres south west of Morrelhirst, Holli	nghill, Northumber	land (UA)
DESIGNATION:	Scheduled Monument	LIST ENTRY NUMBER:	1018994
CONDITION:	Generally unsatisfactory with major localised problems	TREND:	Declining
PRINCIPAL VULNERABILITY:	Natural erosion - moderate	NEW ENTRY?:	No
OWNER TYPE:	Private	CONTACT:	Sara Rushton 0191 4031642
SITE NAME:	Lordenshaw multivallate hillfort, Romano-British se cemetery, rock art and medieval park pale, Holling (UA)	ettlements, field sys hill / Whitton and 1	tem, cairnfield, cross dyke, round cairr Tosson / Hesleyhurst, Northumberland
DESIGNATION:	Scheduled Monument	LIST ENTRY NUMBER:	1017196
CONDITION:	Generally unsatisfactory with major localised problems	TREND:	Declining
PRINCIPAL VULNERABILITY:	Bracken	NEW ENTRY?:	No
OWNER TYPE:	Private	CONTACT:	Tom Gledhill 0191 4031623
SITE NAME:	Hut circle 320 metres west of Threestoneburn Ho	ouse, Ilderton, Nort	humberland (UA)
DESIGNATION:	Scheduled Monument	LIST ENTRY NUMBER:	1019924
CONDITION:	Generally unsatisfactory with major localised problems	TREND:	Unknown
PRINCIPAL VULNERABILITY:	Bracken	NEW ENTRY?:	No
OWNER TYPE:	Government or agency	CONTACT:	Sara Rushton 0191 4031642
SITE NAME:	Ancient settlements on Hartside Hill, Ingram, Nort		
DESIGNATION:	Scheduled Monument	LIST ENTRY NUMBER:	1006539
CONDITION:	Generally satisfactory but with significant localised problems	TREND:	Unknown
PRINCIPAL VULNERABILITY:	Bracken	NEW ENTRY?:	No
OWNER TYPE:	Private	CONTACT:	Tom Gledhill 0191 4031623

- Immediate risk of further rapid deterioration or loss of fabric; no
- solution agreed. Immediate risk of further rapid deterioration or loss of fabric; solution agreed but not yet
- implemented.

 C Slow decay; no solution agreed.
- D Slow decay; solution agreed but F not yet implemented.

 E Under repair or in fair to good repair, but no user identified; or under threat of vacancy with no obvious new user (applicable only to buildings capable of beneficial use) use).
 - Repair scheme in progress and (where applicable) end use or user identified; or functionally redundant buildings with new use agreed but not yet implemented.

NOTE Last year's priority category is shown in brackets (otherwise, New Entry is noted).

	(THEAST AND TORNSHIRE / NORTHUMBERLAND (NP)		
SITE NAME:	Greaves Ash camp, Ingram, Northumberland (UA)		
DESIGNATION:	Scheduled Monument	LIST ENTRY NUMBER:	1006588
CONDITION:	Generally satisfactory but with significant localised problems	TREND:	Unknown
PRINCIPAL VULNERABILITY:	Animal burrowing - moderate	NEW ENTRY?:	No
OWNER TYPE:	Private	CONTACT:	Sara Rushton 0191 4031642
SITE NAME:	Settlement on south east slope of Ewe Hill, Ingram	, Northumberland	(UA)
DESIGNATION:	Scheduled Monument	LIST ENTRY NUMBER:	1002916
CONDITION:	Extensive significant problems	TREND:	Declining
PRINCIPAL VULNERABILITY:	Forestry	NEW ENTRY?:	No
OWNER TYPE:	Private	CONTACT:	Sara Rushton 0191 4031642
SITE NAME:	Unenclosed hut circle settlement, field system, cair Linhope Spout, Ingram, Northumberland (UA)	rnfield and cord rig	cultivation immediately north west of
DESIGNATION:	Scheduled Monument	LIST ENTRY NUMBER:	1020247
CONDITION:	Generally unsatisfactory with major localised problems	TREND:	Declining
PRINCIPAL VULNERABILITY:	Plant growth	NEW ENTRY?:	No
OWNER TYPE:	Private	CONTACT:	Sara Rushton 0191 4031642
SITE NAME:	Roman period native enclosed farmstead 320 metr Northumberland (UA)	res north west of So	outhernknowe, Kirknewton,
DESIGNATION:	Scheduled Monument	LIST ENTRY NUMBER:	1014488
CONDITION:	Generally satisfactory but with minor localised problems	TREND:	Stable
PRINCIPAL VULNERABILITY:	Bracken	NEW ENTRY?:	No
OWNER TYPE:	Private	CONTACT:	Tom Gledhill 0191 4031623
SITE NAME:	Roman period native enclosed farmstead 370 metr Northumberland (UA)	es WNW of South	ernknowe, Kirknewton,
DESIGNATION:	Scheduled Monument	LIST ENTRY NUMBER:	1014491
CONDITION:	Extensive significant problems	TREND:	Declining
PRINCIPAL VULNERABILITY:	Bracken	NEW ENTRY?:	No
OWNER TYPE:	Private	CONTACT:	Tom Gledhill 0191 4031623
SITE NAME:	Roman period native enclosed settlement 270 met	res ESE of Fleehope	e, Kirknewton, Northumberland (UA)
DESIGNATION:	Scheduled Monument	LIST ENTRY NUMBER:	1014501
CONDITION:	Generally unsatisfactory with major localised problems	TREND:	Declining
PRINCIPAL VULNERABILITY:	Forestry	NEW ENTRY?:	No
OWNER TYPE:	Private	CONTACT:	Tom Gledhill 0191 4031623
SITE NAME:	Roman period native enclosed settlement and med Kirknewton, Northumberland (UA)	lieval sheiling 165 m	netres north east of Dunsdale,
designation:	Scheduled Monument	LIST ENTRY NUMBER:	1014680
CONDITION:	Generally satisfactory but with significant localised problems	TREND:	Declining
PRINCIPAL VULNERABILITY:	Natural erosion - moderate	NEW ENTRY?:	No
OWNER TYPE:	Private	CONTACT:	Tom Gledhill 0191 4031623

- Immediate risk of further rapid deterioration or loss of fabric; no
- solution agreed. Immediate risk of further rapid deterioration or loss of fabric; solution agreed but not yet
- implemented.

 C Slow decay; no solution agreed.
- D Slow decay; solution agreed but F not yet implemented.

 E Under repair or in fair to good repair, but no user identified; or under threat of vacancy with no obvious new user (applicable only to buildings capable of beneficial use) use).

Repair scheme in progress and (where applicable) end use or user identified; or functionally redundant buildings with new use agreed but not yet implemented.

NOTE Last year's priority category is shown in brackets (otherwise, New Entry is noted).

ABBREVIATIONS

SITE NAME:	Settlement north of White Law, Kirknewton, Nort	humberland (UA)	
designation:	Scheduled Monument	LIST ENTRY NUMBER:	1006456
CONDITION:	Generally satisfactory but with significant localised problems	TREND:	Unknown
PRINCIPAL VULNERABILITY:	Bracken	NEW ENTRY?:	No
OWNER TYPE:	Private	CONTACT:	Tom Gledhill 0191 4031623
ITE NAME:	Settlement on the east slope of The Bell, Kirknewton, Northumberland (UA)		
DESIGNATION:	Scheduled Monument	LIST ENTRY NUMBER:	1006465
CONDITION:	Generally satisfactory but with significant localised problems	TREND:	Declining
PRINCIPAL VULNERABILITY:	Plant growth	NEW ENTRY?:	No
OWNER TYPE:	Private	CONTACT:	Sara Rushton 0191 4031642
ITE NAME:	Settlement, field systems and terraces on the south east slope of Yeavering Bell, Kirknewton, Northumberland (UA)		
DESIGNATION:	Scheduled Monument	LIST ENTRY NUMBER:	1006460
CONDITION:	Extensive significant problems	TREND:	Improving
PRINCIPAL VULNERABILITY:	Bracken	NEW ENTRY?:	No
OWNER TYPE:	Private	CONTACT:	Sara Rushton 0191 4031642
SITE NAME:	Three Roman period native settlements and later of Northumberland (UA)	droveway 750m sou	uth west of Torleehouse, Kirknewton
DESIGNATION:	Scheduled Monument	LIST ENTRY NUMBER:	1016138
CONDITION:	Generally satisfactory but with significant localised problems	TREND:	Declining
PRINCIPAL VULNERABILITY:	Bracken	NEW ENTRY?:	No
OWNER TYPE:	Private	CONTACT:	Tom Gledhill 0191 4031623
SITE NAME:	Romano-British farmstead 850 metres south of Tro	oughend, Otterbur	n, Northumberland (UA)
DESIGNATION:	Scheduled Monument	LIST ENTRY NUMBER:	1009380
CONDITION:	Extensive significant problems	TREND:	Declining
PRINCIPAL VULNERABILITY:	Bracken	NEW ENTRY?:	No
OWNER TYPE:	Mixed, multiple owners	CONTACT:	Sara Rushton 0191 4031642
SITE NAME:	Fishponds, 450 metres north east of Sewingshields,	Simonburn, North	numberland (UA)
DESIGNATION:	Scheduled Monument	LIST ENTRY NUMBER:	1011081
CONDITION:	Generally unsatisfactory with major localised problems	TREND:	Stable
PRINCIPAL VULNERABILITY:	Stock erosion - moderate	NEW ENTRY?:	No
OWNER TYPE:	Private	CONTACT:	Mike Collins 0191 4031632
SITE NAME:	Walwick Fell Roman temporary camp, Warden, No	orthumberland (UA	A)
DESIGNATION:	Scheduled Monument, WHS	LIST ENTRY NUMBER:	1010935
CONDITION:	Extensive significant problems	TREND:	Stable
PRINCIPAL VULNERABILITY:	Scrub/tree growth	NEW ENTRY?:	No
OWNER TYPE:	Private	CONTACT:	Mike Collins 0191 4031632

- Immediate risk of further rapid deterioration or loss of fabric; no
- solution agreed.
 Immediate risk of further rapid deterioration or loss of fabric; solution agreed but not yet implemented.
- C Slow decay; no solution agreed.
- D Slow decay; solution agreed but F not yet implemented.

 E Under repair or in fair to good repair, but no user identified; or under threat of vacancy with no obvious new user (applicable only to buildings capable of beneficial use) use).


Repair scheme in progress and (where applicable) end use or user identified; or functionally redundant buildings with new use agreed but not yet implemented.

NOTE Last year's priority category is shown in brackets (otherwise, New Entry is noted).

SITE NAME:	Romano-British farmstead, 175 metres south of C	ockpit Well, Whitte	on and Tosson, Northumberland (UA)
DESIGNATION:	Scheduled Monument	LIST ENTRY NUMBER:	1009582
CONDITION:	Extensive significant problems	TREND:	Declining
PRINCIPAL VULNERABILITY:	Bracken	NEW ENTRY?:	No
OWNER TYPE:	Commercial company	CONTACT:	Sara Rushton 0191 4031642

TEES VALLEY

DARLINGTON (UA)



SITE NAME: Goods Shed at North Road Station, Darlington DESIGNATION: Listed Building grade II*, CA CONDITION: OCCUPANCY: Occupied/in use PRIORITY CATEGORY: F (D) OWNER TYPE: Local authority

Built in 1833, the goods shed is an early component of the Stockton & Darlington Railway, the world's first modern railway. Extended in 1839-40, it was the main goods handling facility for the railway. Of a single storey, it consists of two parallel ranges of sandstone with classical detailing. There is some structural movement, particularly to the clock tower. The building is under repair as part of the Railway Heritage Quarter. Fabric repairs to the goods shed are due to be complete in September 2023, although fit-out will continue for some time after.

LIST ENTRY NUMBER: 1121262 Contact: Giles Proctor 01904 601981 © Historic England



SITE NAME: Dovecote, 45 metres east of Manor House, Houghton Bank Lane, Houghton Le Side DESIGNATION: Listed Building grade II* CONDITION: Poor OCCUPANCY: N/A PRIORITY CATEGORY: D(D)OWNER TYPE: Commercial company

Dovecote, probably medieval. Disused and requires roof repairs, repointing and removal of vegetation from walls. These works, alongside internal clearance of debris and lime washing of the external stonework, were granted Listed Building Consent in May 2019, as part of a wider scheme for the residential conversion of the farmstead.

© Historic England

LIST ENTRY NUMBER: 1121194

Contact: Maria Carballeira 0191 4031650



© Historic England

SITE NAME: Church of St Cuthbert, Market Place, Darlington Listed Place of Worship grade I, DESIGNATION: CA CONDITION: Fair PRIORITY CATEGORY: E (D) OWNER TYPE: Religious organisation LIST ENTRY NUMBER: 1121280

St Cuthbert's is one of the most important churches in the Early English style of Gothic architecture in the north of England. The nave, transepts and chancel are housed beneath steeply pitched roofs, with covering affected by significant problems. A first phase of roof repairs was undertaken in 2016, followed by a second phase in 2018. Both phases were made possible with funding from the National Lottery Heritage Fund Grants for Places of Worship scheme. A grant from the Church of England's Strategic Development Fund will allow remaining repair works to be undertaken.

Contact: Maria Carballeira 0191 4031650

SITE NAME:	Northgate		
DESIGNATION:	Conservation Area, 15 LBs, part in SM	NEW ENTRY?:	No
CONDITION:	Very bad	TREND:	Deteriorating
VULNERABILITY:	Low	CONTACT:	Gaby Rose (LPA) 07824 474 904
SITE NAME:	West End		
SITE NAME: DESIGNATION:	West End Conservation Area, 39 LBs, part in RPG grade II	NEW ENTRY?:	No
		NEW ENTRY?: TREND:	No Deteriorating

PRIORITY CATEGORIES


- Immediate risk of further rapid deterioration or loss of fabric; no
- solution agreed. Immediate risk of further rapid deterioration or loss of fabric: solution agreed but not yet implemented.
- C Slow decay; no solution agreed.
- Under repair or in fair to good repair, but no user identified; or under threat of vacancy with no obvious new user (applicable only to buildings capable of beneficial
- Repair scheme in progress and (where applicable) end use or user identified; or functionally redundant buildings with new use agreed but not yet implemented.

Last year's priority category is shown in brackets (otherwise. New Entry is noted).

ABBREVIATIONS

LIST ENTRY NUMBER:

HARTLEPOOL (UA)



© Historic England

© Historic England

SITE NAME: Church of St Mary, Durham Street, Hartlepool, Headland Listed Place of Worship grade II, DESIGNATION: CONDITION: Poor PRIORITY CATEGORY: C (C) OWNER TYPE: Religious organisation

1250263

Designed in 1850 by the architect JA Hansom, St Mary's church has a west tower (from which a spire was removed c1945) and a bowed apsidal chancel. The external limestone walls are displaying numerous problems, including multiple vertical fractures at the west end of the building, some pockets of deep erosion, open joints, internal powdering and inappropriate cement repairs which are failing. Funding is being pursued as part of a site-wide strategy that includes the repair of the adjoining Presbytery.

Contact: Maria Carballeira 0191 4031650

	SITE NAME:	Church of St Hilda, High Street, Hartlepool Headland, Headland
1	DESIGNATION:	Listed Place of Worship grade I, CA
ì	CONDITION:	Poor
	PRIORITY CATEGORY:	A (A)
1	OWNER TYPE:	Religious organisation
*	LIST ENTRY NUMBER:	1263355

Built on an exposed site near the sea c1200, on the site of a C7 monastery, incorporating the remains of an early C12 church. The church includes Saxon and medieval architectural fragments and has undergone several redesigns, being fully restored between 1925 and 1932. Continued structural movement of the tower; missing roof flashings causing dampness in walls and timber roofs. Masonry decay and clerestory ferramenta severely corroded. The building has been the subject of heritage crime. Funding is being explored after an unsuccessful bid in 2017 to the National Lottery Heritage Fund.

Contact: Maria Carballeira 0191 4031650

		Contact. I faila	San San Cir (100 100 0
SITE NAME:	Low Throston deserted medieval village		
DESIGNATION:	Scheduled Monument	LIST ENTRY NUMBER:	1006765
CONDITION:	Generally satisfactory but with significant localised problems	TREND:	Stable
PRINCIPAL VULNERABILITY:	Deterioration - in need of management	NEW ENTRY?:	No
OWNER TYPE:	Private	CONTACT:	Lee McFarlane 0191 4031659
SITE NAME:	Heugh coastal artillery battery immediately north v	west of Heugh Light	thouse, Headland
DESIGNATION:	Scheduled Monument, CA	LIST ENTRY NUMBER:	1020801
CONDITION:	Generally satisfactory but with significant localised problems	TREND:	Declining
PRINCIPAL VULNERABILITY:	Deterioration - in need of management	NEW ENTRY?:	Yes
OWNER TYPE:	Local authority	CONTACT:	Tom Gledhill 0191 4031623
SITE NAME:	Church Street, Hartlepool		
DESIGNATION:	Conservation Area, 18 LBs	NEW ENTRY?:	No
CONDITION:	Very bad	TREND:	Improving
VULNERABILITY:	Medium	CONTACT:	Sarah Scarr (LPA) 01429 523275
SITE NAME:	Headland, Hartlepool, Headland		
DESIGNATION:	Conservation Area, 35 LBs, 2 SMs	NEW ENTRY?:	No
CONDITION:	Very bad	TREND:	Deteriorating
VULNERABILITY:	High	CONTACT:	Sarah Scarr (LPA) 01429 523275
SITE NAME:	Park, Hartlepool		
DESIGNATION:	Conservation Area, 10 LBs, RPG grade II	NEW ENTRY?:	No
CONDITION:	Fair	TREND:	Deteriorating significantly
VULNERABILITY:	High	CONTACT:	Sarah Scarr (LPA) 01429 523275

PRIORITY CATEGORIES

- Immediate risk of further rapid deterioration or loss of fabric; no
- solution agreed. Immediate risk of further rapid deterioration or loss of fabric; solution agreed but not yet implemented.
- Slow decay; no solution agreed.
- Slow decay; solution agreed but F not yet implemented.
- Under repair or in fair to good repair, but no user identified; or under threat of vacancy with no obvious new user (applicable only to buildings capable of beneficial
- Repair scheme in progress and (where applicable) end use or user identified; or functionally redundant buildings with new use agreed but not yet implemented.

Last year's priority category is shown in brackets (otherwise, New Entry is noted).

ABBREVIATIONS

SITE NAME:	Seaton Carew, Hartlepool		
DESIGNATION:	Conservation Area, 17 LBs	NEW ENTRY?:	No
CONDITION:	Very bad	TREND:	Deteriorating
VULNERABILITY:	High	CONTACT:	Sarah Scarr (LPA) 01429 523275

MIDDLESBROUGH (UA)

SITE NAME:	Acklam Hall, Acklam		
DESIGNATION:	Conservation Area, LB grade I	NEW ENTRY?:	No
CONDITION:	Fair	TREND:	Deteriorating
VULNERABILITY:	Medium	CONTACT:	Heather Nelson (LPA) 01642 729116
SITE NAME:	Middlesbrough Historic Quarter		
SITE NAME: DESIGNATION:	Middlesbrough Historic Quarter Conservation Area, 20 LBs	NEW ENTRY?:	No
	5 -	NEW ENTRY?: TREND:	No Improving
DESIGNATION:	Conservation Area, 20 LBs		

NORTH YORK MOORS (NP)

SITE NAME:	Pinchinthorpe Hall moated site and post medieval g	gardens, Guisborou	gh, Redcar and Cleveland (UA)
DESIGNATION:	Scheduled Monument, 2 LBs	LIST ENTRY NUMBER:	1013215
CONDITION:	Generally unsatisfactory with major localised problems	TREND:	Stable
PRINCIPAL VULNERABILITY:	Gardening	NEW ENTRY?:	No
OWNER TYPE:	Private	CONTACT:	Tom Gledhill 0191 4031623

REDCAR AND CLEVELAND (UA)



Bastion and ha-ha wall, north of SITE NAME Kirkleatham Hall Stables, Kirkleatham, Redcar DESIGNATION: Listed Building grade II*, CA CONDITION: Very bad OCCUPANCY: N/A PRIORITY CATEGORY: A(A)OWNER TYPE: Local authority

Early to mid-C18 bastion and adjoining ha-ha. The bastion is badly vandalised and robbed of much stonework. A conservation plan for structures on the Kirkleatham Hall estate was completed in 2008. Some consolidation work, part-funded by Historic England, was carried out on the bastion during 2011-12 but further repairs are required and the ha-ha remains in a very poor condition.

© Historic England LIST ENTRY NUMBER: Contact: Martin Lowe 0191 4031653 1329608

© Redcar and Cleveland Borough Council

SITE NAME:	Bastion, north west of Kirkleatham Hall Stables, Kirkleatham, Redcar
DESIGNATION:	Listed Building grade II*, CA
CONDITION:	Poor
OCCUPANCY:	N/A
PRIORITY CATEGORY:	C (C)
OWNER TYPE:	Local authority
LIST ENTRY NUMBER:	1160124

Mid-C18 bastion. Badly vandalised and robbed of much stonework. A conservation plan for structures on the Kirkleatham Hall estate was completed in 2008. Some urgent repairs, part-funded by Historic England, were carried out during 2011-12 but further works are required to complete the consolidation of the structure.

Contact: Martin Lowe 0191 4031653

PRIORITY CATEGORIES

- Immediate risk of further rapid deterioration or loss of fabric; no
- solution agreed. Immediate risk of further rapid deterioration or loss of fabric; solution agreed but not yet implemented.
- C Slow decay; no solution agreed.
- Slow decay; solution agreed but F not yet implemented. D
- Under repair or in fair to good repair, but no user identified; or under threat of vacancy with no obvious new user (applicable only to buildings capable of beneficial
- Repair scheme in progress and (where applicable) end use or user identified; or functionally redundant buildings with new use agreed but not yet implemented.

Last year's priority category is shown in brackets (otherwise, New Entry is noted).

ABBREVIATIONS

LIST ENTRY NUMBER:



© Historic England Archive

SITE NAME:	Kirkleatham Hall Stables, Kirkleatham, Redcar
DESIGNATION:	Listed Building grade II*, CA
CONDITION:	Good
OCCUPANCY:	Vacant/not in use
PRIORITY CATEGORY:	E (E)
OWNER TYPE:	Local authority

1160085

Early-C18 stable block. A conservation plan for structures on the Kirkleatham Hall estate was completed in 2008. The stable block was repaired, part-funded by Historic England grant-aid, during 2011-12 and is now in good condition. The Local Planning Authority has commissioned a detailed feasibility study which will look at potential new uses.

C12-C13 castle ruin occupying a rocky outcrop. The building is in a very bad condition, with vertical cracks in its walls and there is some regeneration of vegetation. There

Contact: Martin Lowe 0191 4031653

is only limited management by the Estate.

THE RESERVE OF THE PARTY OF THE
THE RESERVE OF THE PARTY OF THE
THE RESERVE THE PROPERTY OF THE PERSON NAMED IN THE PERSON NAMED IN
THE REPORT OF THE PARTY OF THE
CONTRACTOR OF THE PROPERTY OF THE PROPERTY AND A PARTY OF THE PROPERTY AND A PARTY OF THE PARTY
(2) 日本の日本の日本の日本の日本の日本の日本の日本の日本の日本の日本の日本の日本の日
20 10 10 10 10 10 10 10 10 10 10 10 10 10
的现在分词,但是是一个人的人的人的人的人的人的人的人的人的人的人的人的人的人的人的人的人的人的人的
AND THE RESERVE OF THE PARTY OF
THE RESERVE OF THE PARTY OF THE
AND THE PARTY OF T
国际中央公司的
THE RESERVE OF THE PARTY OF THE

© Historic England

Remains of Kilton Castle, Kilton Thorpe Lane, Kilton, Lockwood
Scheduled Monument and Listed Building grade I
Very bad
Vacant/not in use
A (A)

OWNER TYPE: Private

Contact: Tom Gledhill 0191 4031623 LIST ENTRY NUMBER: 1018946 and 1136489



ര	Historic	England	4
9	I III	Lingiani	-

SITE NAME:	Christ Church, Coatham Road, Redcar
DESIGNATION:	Listed Place of Worship grade II, CA
CONDITION:	Poor
PRIORITY CATEGORY:	C (C)
OWNER TYPE:	Religious organisation
LIST ENTRY NUMBER:	1159776

Christ Church was built in 1854 and its soaring spire of sandstone with limestone dressings is a local landmark. The external stonework is subject to advanced weathering and decay; but essential repairs to the spire and the tower were completed in 2020 through the National Lottery Heritage Fund Grants for Places of Worship scheme. The slated roof coverings are reaching the end of their serviceable life, and so far only the roofs to either side of the chancel valley and the north porch roof have been reroofed. Windows are in disrepair and upper clerestory windows are particularly vulnerable.

Contact: Maria Carballeira 0191 4031650

SITE NAME:	Bowl barrow 1.1km north-west of High Court Gree	en, Guisborough	
DESIGNATION:	Scheduled Monument	LIST ENTRY NUMBER:	1011268
CONDITION:	Generally satisfactory but with minor localised problems	TREND:	Declining
PRINCIPAL VULNERABILITY:	Arable clipping	NEW ENTRY?:	Yes
OWNER TYPE:	Private	CONTACT:	Tom Gledhill 0191 4031623
SITE NAME:	Bowl barrow, I kilometre north west of High Court	Green, Guisboro	ıgh
DESIGNATION:	Scheduled Monument	LIST ENTRY NUMBER:	1011285
CONDITION:	Generally satisfactory but with significant localised problems	TREND:	Declining
PRINCIPAL VULNERABILITY:	Arable clipping	NEW ENTRY?:	No
OWNER TYPE:	Private	CONTACT:	Tom Gledhill 0191 4031623
SITE NAME:	Eston Nab hill fort, palisaded settlement and beacon	, Guisborough	
DESIGNATION:	Scheduled Monument	LIST ENTRY NUMBER:	1011273
CONDITION:	Generally satisfactory but with significant localised problems	TREND:	Declining
PRINCIPAL VULNERABILITY:	Vandalism	NEW ENTRY?:	No
OWNER TYPE:	Local authority	CONTACT:	Lee McFarlane 0191 4031659

PRIORITY CATEGORIES

- Immediate risk of further rapid deterioration or loss of fabric; no
- solution agreed. Immediate risk of further rapid deterioration or loss of fabric; solution agreed but not yet implemented.
- C Slow decay; no solution agreed.
- Slow decay; solution agreed but F not yet implemented.
- Under repair or in fair to good repair, but no user identified; or under threat of vacancy with no obvious new user (applicable only to buildings capable of beneficial
- Repair scheme in progress and (where applicable) end use or user identified; or functionally redundant buildings with new use agreed but not yet implemented.

Last year's priority category is shown in brackets (otherwise. New Entry is noted).

ABBREVIATIONS Conservation Area Listed Building Local Planning Authority National Park I PA ΝP RPG Registered Park and Garden Scheduled Monument

Unitary Authority World Heritage Site

SITE NAME:	H EAST AND YORKSHIRE / REDCAR AND CLEVELAND (UA) / STOCKTON-ON-TEES (UA) Manorial settlement, dovecote and fragment of field system, immediately north of Marske Inn Farm, Saltburn, Marske and New Marske			
DESIGNATION:	Scheduled Monu	Scheduled Monument		1018948
CONDITION:	Generally satisfactory but with significant localised problems		TREND:	Stable
PRINCIPAL VULNERABILITY:	Stock erosion - moderate		NEW ENTRY?:	No
OWNER TYPE:	Local authority		CONTACT:	Tom Gledhill 0191 4031623
	SITE NAME:	Valley Gardens, Saltburn, Skelton and Brotton / Saltburn, Marske and New Marske	principally by Jos subsided and tre	rounds developed from 1861 to designs eph Newton. Paths and steps have e and shrub growth has been allowed to
	DESIGNATION:	Registered Park and Garden grade II, 2 LBs, CA	develop unchecked, mainly due to the steeply sloping nature of the site. The Albert Memorial and other structures around the site have suffered from yandali:	
	CONDITION:	Generally satisfactory but with significant localised problems		epair. Development of a private residenc wnership of the site. An active 'friends



© Historic England

SITE NAME:	Valley Gardens, Saltburn, Skelton and Brotton / Saltburn, Marske and New Marske
DESIGNATION:	Registered Park and Garden grade II, 2 LBs, CA
CONDITION:	Generally satisfactory but with significant localised problems
VULNERABILITY:	Medium
TREND:	Improving
NEW ENTRY?:	No
OWNER TYPE:	Local authority, multiple owners
LIST ENTRY NUMBER:	1001429

group' has been established and a Conservation Management Plan has been produced. Coastal Communities Revival Fund money has been awarded for further works.

Contact: Tom Gledhill 0191 4031623

SITE NAME:	Coatham (formerly Redcar)		
DESIGNATION:	Conservation Area, 5 LBs	NEW ENTRY?:	No
CONDITION:	Very bad	TREND:	No significant change
VULNERABILITY:	Medium	CONTACT:	Tim Brown (LPA) 01287 612616
SITE NAME:	Loftus		
SITE NAME: DESIGNATION:	Loftus Conservation Area, 31 LBs	NEW ENTRY?:	No
		NEW ENTRY?: TREND:	No Deteriorating
DESIGNATION:	Conservation Area, 31 LBs		

STOCKTON-ON-TEES (UA)



© Historic England Archive

SITE NAME:	Phosphate rock silo (No. 15), Haverton Hill, Former ICI., Billingham
DESIGNATION:	Listed Building grade II*
CONDITION:	Poor
OCCUPANCY:	Vacant/not in use
PRIORITY CATEGORY:	C (C)
OWNER TYPE:	Commercial company

Reinforced concrete silo of 1928-9. Parabolic cross-section with reinforced concrete arches, with ribs at the ends. Designed by Monnoyer British Construction Ltd, for the storage of phosphate rock imported for the production of fertilizer. This is the earliest surviving example of this type of silo in England.

1115821 SITE NAME: Ruins of Church of St Thomas a

Ruins of late C12 church that was altered significantly in 1789. Now a roofless, part-collapsed, ruin and consolidation of the remains is required.

Contact: Martin Lowe 0191 4031653



© Historic England Archive

Becket, Durham Road, Grindon and Thorpe Thewles Scheduled Monument and Listed DESIGNATION: Building grade I CONDITION: Very bad OCCUPANCY: Vacant/not in use PRIORITY CATEGORY: A (A) OWNER TYPE: Private

LIST ENTRY NUMBER: Contact: Tom Gledhill 0191 4031623 1017321 and 1329821

PRIORITY CATEGORIES

- Immediate risk of further rapid deterioration or loss of fabric; no
- solution agreed. Immediate risk of further rapid deterioration or loss of fabric; solution agreed but not yet implemented.
- C Slow decay; no solution agreed.
- Slow decay; solution agreed but F not yet implemented.

LIST ENTRY NUMBER:

- Under repair or in fair to good repair, but no user identified; or under threat of vacancy with no obvious new user (applicable only to buildings capable of beneficial
- Repair scheme in progress and (where applicable) end use or user identified; or functionally redundant buildings with new use agreed but not yet implemented.

Last year's priority category is shown in brackets (otherwise, New Entry is noted).

LIST ENTRY NUMBER:

SITE NAME:

LIST ENTRY NUMBER:

TYNE AND WEAR

GATESHEAD



© Historic England

SITE NAME:	Dunston Staiths
DESIGNATION:	Scheduled Monument and Listed Building grade II
CONDITION:	Poor
OCCUPANCY:	N/A
PRIORITY CATEGORY:	D (D)
OWNER TYPE:	Charity (heritage)

1005898 and 1248994

Gibside Hall, B6314, Gibside

Built by North Eastern Railway Company, opened 1893. Closed in 1970s after being the last working staiths on the Tyne. Fire damage in 2003, 2010 and 2020. A conservation plan, condition survey and feasibility study have been produced. Repairs in 2016 funded by National Lottery Heritage Fund and Historic England, also funder of further project development work 2018. Current multipartnership collaboration to find a long-term solution. . Cultural Recovery Fund grant to install temporary access scaffold and other improvements. Community Renewal Fund (2022) enabling further project development.

Contact: Sara Rushton 0191 4031642



© Historic England

51.2.1.4.12.	Estate, Rowlands Gill, Whickham
DESIGNATION:	Scheduled Monument and Listed Building grade II*, RPG grade I, CA
CONDITION:	Very bad
OCCUPANCY:	Vacant/not in use
PRIORITY CATEGORY:	B (B)
OWNER TYPE:	Charity (heritage)

Large house/hall of 1603-20, enlarged in the C18 and altered in the early C19. Fell into disrepair in the early C20 and now a roofless shell in poor condition. Set in an early to mid-C18 park. Some stabilisation works undertaken but comprehensive approach to consolidation and potential for re-use required.

LIST ENTRY NUMBER: 1017224 and 1299730

© Historic England

SITE NAME:	Ravensworth Castle (Nash House), Lamesley
DESIGNATION:	Listed Building grade II*, CA
CONDITION:	Very bad
OCCUPANCY:	N/A
PRIORITY CATEGORY:	B (B)
OWNER TYPE:	Private
LIST ENTRY NUMBER:	1025151

Nash house of 1808 for Sir Thomas Liddell, completed by 1846 but now a ruin following extensive demolition in the 1950s. Urgent repairs were completed by the owners in 2015 following a condition survey commissioned by the Local Authority using Historic England grant-aid. An outline scope of works and costings for repair have also been produced. In-principle agreement with the owner to repair all of the designated heritage assets within the castle complex as ruins on a phased basis, beginning with the scheduled medieval remains, a process which began in 2018.

Contact: Mike Collins 0191 4031632

Contact: Martin Lowe 0191 4031653



© Historic England

	Lane, Lamesley
designation:	Scheduled Monument and Listed Building grade II*, LB grade II, CA
CONDITION:	Very bad
OCCUPANCY:	N/A
PRIORITY CATEGORY:	E (D)
OWNER TYPE:	Private

1016975 and 1025190

Ravensworth Castle, Cross

Medieval castle of which two C14 corner towers and part of its curtain wall survive in poor condition, as well as associated archaeological deposits. A detailed repair scheme for the medieval castle remains began in 2018, with the aim for the repair as a ruin to be undertaken over approximately 5 years.

Contact: Mike Collins 0191 4031632

PRIORITY CATEGORIES

- Immediate risk of further rapid deterioration or loss of fabric; no
- solution agreed. Immediate risk of further rapid deterioration or loss of fabric; solution agreed but not yet implemented.
- Slow decay; no solution agreed.
- Under repair or in fair to good repair, but no user identified; or under threat of vacancy with no obvious new user (applicable only to buildings capable of beneficial
- Repair scheme in progress and (where applicable) end use or user identified; or functionally redundant buildings with new use agreed but not yet implemented.

Last year's priority category is shown in brackets (otherwise, New Entry is noted).

ABBREVIATIONS Conservation Area Listed Building I PA

Local Planning Authority National Park ΝP Registered Park and Garden Scheduled Monument RPG Unitary Authority World Heritage Site



© Historic England	

SITE NAME:	Church of St Chad, Rawling Road, Gateshead
DESIGNATION:	Listed Place of Worship grade II*
CONDITION:	Poor
PRIORITY CATEGORY:	E (D)
OWNER TYPE:	Religious organisation
LIST ENTRY NI IMBER:	1277941

St Chad's is cruciform in plan with a large octagonal tower at its centre. Designed by the architect William Searle Hicks, it was consecrated in 1903. The slated roof coverings are approaching the end of their serviceable life and there is some water ingress internally. The roofs of the nave and tower were replaced in 2016 through funding from a Listed Places of Worship Roof Repairs Grant, and funding in 2021 from the National Churches Trust allowed further re-roofing works. Funding options are currently being explored for the repair of the remaining roofs.

Contact: Maria Carballeira 0191 4031650

SITE NAME:	Coal mining remains at Dunston Hill		
DESIGNATION:	Scheduled Monument, part in CA	LIST ENTRY NUMBER:	1018227
CONDITION:	Generally satisfactory but with significant localised problems	TREND:	Declining
PRINCIPAL VULNERABILITY:	Road construction	NEW ENTRY?:	No
OWNER TYPE:	Private	CONTACT:	Sara Rushton 0191 4031642
SITE NAME:	Washingwells Roman fort, Whickham		
DESIGNATION:	Scheduled Monument	LIST ENTRY NUMBER:	1018645
CONDITION:	Extensive significant problems	TREND:	Declining
PRINCIPAL VULNERABILITY:	Arable ploughing	NEW ENTRY?:	No
OWNER TYPE:	Local authority	CONTACT:	Sara Rushton 0191 4031642
SITE NAME:	Site of Ravensworth coalmill, 600 metres north eas	st of Ravensworth	Castle, Lamesley
DESIGNATION:	Scheduled Monument, part in CA	LIST ENTRY NUMBER:	1015922
CONDITION:	Generally satisfactory but with significant localised problems	TREND:	Unknown
PRINCIPAL VULNERABILITY:	Scrub/tree growth	NEW ENTRY?:	No
OWNER TYPE:	Private	CONTACT:	Sara Rushton 0191 4031642
SITE NAME:	Ravensworth, Lamesley		
DESIGNATION:	Conservation Area, 11 LBs, 2 SMs	NEW ENTRY?:	No
CONDITION:	Poor	TREND:	Deteriorating
VULNERABILITY:	Low	CONTACT:	Clare Richardson (LPA) 0191 433 3510

NEWCASTLE UPON TYNE



SITE NAME:	32, Close (The Cooperage)
DESIGNATION:	Listed Building grade II*, CA
CONDITION:	Poor
OCCUPANCY:	Vacant/not in use
PRIORITY CATEGORY:	C (C)
OWNER TYPE:	Commercial company
LIST ENTRY NUMBER:	1024916

One of a group of late-medieval buildings on the Newcastle upon Tyne waterfront. Sandstone ground floor, supporting timber-framed upper floors. Gabled front of one bay and three storeys, with jettied first and second floors. Originally a merchant house and more recently a public house and restaurant. The building is vacant and deteriorating.

Contact: Maria Carballeira 0191 4031650

PRIORITY CATEGORIES

© Historic England

- Immediate risk of further rapid deterioration or loss of fabric; no
- solution agreed. Immediate risk of further rapid deterioration or loss of fabric; solution agreed but not yet implemented.
- C Slow decay; no solution agreed.
- Slow decay; solution agreed but F not yet implemented. D
- Under repair or in fair to good repair, but no user identified; or under threat of vacancy with no obvious new user (applicable only to buildings capable of beneficial
- Repair scheme in progress and (where applicable) end use or user identified; or functionally redundant buildings with new use agreed but not yet implemented.

Last year's priority category is shown in brackets (otherwise, New Entry is noted).

ABBREVIATIONS LPA

OWNER TYPE:

LIST ENTRY NUMBER:

LIST ENTRY NUMBER:

LIST ENTRY NUMBER:



© Historic England

SITE NAME:	The Keelmen's Hospital, City Road, Newcastle upon Tyne
DESIGNATION:	Listed Building grade II*
CONDITION:	Fair
OCCUPANCY:	Vacant/not in use
PRIORITY CATEGORY:	C (C)

Local authority

1024902

Almshouses constructed in 1701 for keelmen and keelmen's widows. The building was last used as student accommodation but is now vacant and disused. It was a target for vandalism but the owner has improved security. Options for re-use are being actively explored.

Contact: Martin Lowe 0191 4031653

F

© Historic England

SITE NAME:	5-13, Grey Street, Newcastle upon Tyne
DESIGNATION:	Listed Building grade II*, CA
CONDITION:	Poor
OCCUPANCY:	Part occupied/part in use
PRIORITY CATEGORY:	D (C)
OWNER TYPE:	Private

1139021

Four-storey shops and houses built circa 1835, probably by John Wardle for Richard Grainger. The property is now largely vacant and roof and rainwater goods in a poor condition with spalling and delamination shown on elevations. Treatment for dry rot currently being considered and plans for re-use formulated but not implimented.

Contact: Martin Lowe 0191 4031653



© Historic England

SITE NAME:	Presbytery attached to St Michael's church, Westmorland Road, Newcastle upon Tyne
DESIGNATION:	Listed Place of Worship grade II*
CONDITION:	Poor
OCCUPANCY:	Vacant/not in use
PRIORITY CATEGORY:	C (C)
OWNER TYPE:	Religious organisation

A three-storey presbytery, attached to the south-east corner of St Michael's church, with a gabled front, stone walls and slated roofs. The building has not been actively used for some time. Gutters are choked with vegetation, there is some water ingress, and internal cracks adjacent to the end gable wall. Many of the external building elements are deteriorating and in need of a comprehensive programme of repairs. Discussions are underway to agree a repair strategy and long-term sustainable use of the building.

Contact: Maria Carballeira 0191 4031650



© Historic England

SITE NAME:	Woolsington Hall, Woolsington
DESIGNATION:	Listed Building grade II*, RPG grade II
CONDITION:	Very bad
OCCUPANCY:	Vacant/not in use
PRIORITY CATEGORY:	F (F)
OWNER TYPE:	Commercial company

1024743

PRIORITY CATEGORY: F (F)

OWNER TYPE: Commercial company

LIST ENTRY NUMBER: | 123737 Contact: Martin Lowe 0191 4031653

A compact late C17 country house, with later additions. It has service buildings, all set in gardens and parkland. A planning application to convert the building to a five-star hotel and spa was approved by the Local Authority in 2015. The Hall was gutted by a fire in December 2015 and the owners are now carrying out stabilisation and repair works to make the structure wind and weather tight.



© Minnie Fraser

SITE NAME:	St Lawrence Church, Byker Crescent
DESIGNATION:	Listed Place of Worship grade II
CONDITION:	Poor
PRIORITY CATEGORY:	C (New entry)
OWNER TYPE:	Religious organisation
LIST ENTRY NUMBER:	1392166

Built on New Bridge Street in 1847 as a Presbyterian church in Early English Gothic Revival style, from designs by John Dobson. It was rebuilt for Catholic use in Felton Street in 1897, architect W. Lister Newcombe. Only one of the two spires was rebuilt and since the 1970s is part of the Byker Wall Estate. The west gable has a significant bulge externally and the south-west corner of the sanctuary offshoot has subsided causing wall cracks. The site has been secured with heras fencing and monitoring is in place while funding options are explored to deliver a comprehensive programme of repairs.

Contact: Maria Carballeira 0191 4031650

PRIORITY CATEGORIES

- A Immediate risk of further rapid deterioration or loss of fabric; no solution agreed.
- solution agreed.

 B Immediate risk of further rapid deterioration or loss of fabric; solution agreed but not yet implemented.
- C Slow decay; no solution agreed.
- Slow decay; solution agreed but F not yet implemented.

 F. Under repair or in fair to good.
- E Under repair or in fair to good repair, but no user identified; or under threat of vacancy with no obvious new user (applicable only to buildings capable of beneficial use).
- Repair scheme in progress and (where applicable) end use or user identified; or functionally redundant buildings with new use agreed but not yet implemented.

Last year's priority category is shown in brackets (otherwise, New Entry is noted).

ABBREVIATIONS

CA Conservation Area
LB Listed Building
LPA Local Planning Authority
NP National Park
RPG Registered Park and Garden
SM Scheduled Monument
UA Unitary Authority
WHS World Heritage Site

OWNER TYPE

LIST ENTRY NUMBER:



© Historic England

SITE NAME:	Christ Church (and hall attached), Shieldfield Green, Newcastle upon Tyne
DESIGNATION:	Listed Place of Worship grade I
CONDITION:	Fair
PRIORITY CATEGORY:	C (C)

1024748

Religious organisation

Parish church of 1859-61, by AB Higham, constructed of squared sandstone with ashlar dressings and Welsh slate roofs. Funding, through the National Lottery Heritage Fund and Historic England Repair Grants for Places of Worship scheme, allowed a first phase of roof repairs above the nave and the aisles to be completed in 2015. The roofs above the chancel, the Lady Chapel and the organ chamber are coming to the end of their life and the valley gutter between the nave and the south aisle is not discharging satisfactorily; water ingress is damaging internal plaster work and ceilings.

Contact: Maria Carballeira 0191 4031650



© Historic England

SITE NAME:	Church of St Michael with St Lawrence, Avondale Road, Byker
DESIGNATION:	Listed Place of Worship grade II
CONDITION:	Fair
PRIORITY CATEGORY:	D (D)
OWNER TYPE:	Religious organisation
LIST ENTRY NUMBER:	1024948

1024948

Parish church built in 1862-3 to the design of WL Moffat. A north aisle and vestry were added in 1936. The building has suffered from roof leaks, general dampness and heritage crime. Urgent repairs were completed in 2013. Further funding was awarded in 2017, through the National Lottery Heritage Fund Grants for Places of Worship scheme, for a supplementary phase of repairs to enable the building to dry out. Those repairs were completed and work continues towards developing a project to use the building as a multi-functional community hub.

Contact: Maria Carballeira 0191 4031650



© Historic England

SITE NAME:	Life Transformation Church (former Church of St Paul), Havelock Place, High Elswick
DESIGNATION:	Listed Place of Worship grade II
CONDITION:	Poor
PRIORITY CATEGORY:	C (C)
OWNER TYPE:	Religious organisation
LIST ENTRY NUMBER:	1024846

Former parish church of 1856-9 designed by John Dobson. Closed in 2006, the church lay vacant and subject to heritage crime. It was taken over by the Life Transformation Ministry in 2009. Funding through the National Lottery Heritage Fund and Historic England Repair Grants for Places of Worship scheme enabled a first phase of urgent repairs to be completed in 2014. Further funding from the National Lottery Heritage Fund Grants for Places of Worship scheme facilitated a second phase of urgent repairs, completed in 2017. Further works are required to secure the site's long-term use.

Contact: Maria Carballeira 0191 4031650



© Historic England

SITE NAME:	Church of St Luke, Claremont Road, Newcastle upon Tyne
DESIGNATION:	Listed Place of Worship grade II, CA
CONDITION:	Fair
PRIORITY CATEGORY:	F (F)
OWNER TYPE:	Religious organisation
LIST ENTRY NUMBER:	1355224

Completed in 1890 to designs by Oliver & Leeson, St Luke's has a short nave with south porch, paired transepts and a chancel with north vestry and south chapel. It is constructed of red brick with steeply pitched roofs of Welsh slate, stone window surrounds and a west belfry. A scheme of external repairs was completed in 2014 but a recent survey identified a number of areas at roof level that need attention to stop water ingress. Internal repairs are underway to bring the main body of the church back into use. Whilst works are undertaken, the adjoining parish hall is being used for worship.

Contact: Maria Carballeira 0191 4031650



© Historic England

SITE NAME:	Church of St Matthew, Summerhill Street, Newcastle upon Tyne
DESIGNATION:	Listed Place of Worship grade II*, CA
CONDITION:	Fair
PRIORITY CATEGORY:	C (C)
OWNER TYPE:	Religious organisation

1024757

either side of the nave. Funding, through the National Lottery Heritage Fund and Historic England Repair Grants for Places of Worship scheme, enabled the completion of repairs to the nave and chancel roofs, and rainwater pipes, in 2014. Investigative work is required to assess issues affecting high level masonry.

Built in 1877 by the local architect RJ Johnson, with a striking west tower added in 1895 by Hicks & Charlewood. The church has sandstone walls and a roof of plain clay tiles. The interior is tall and spacious with double aisles on

Contact: Maria Carballeira 0191 4031650

PRIORITY CATEGORIES

- Immediate risk of further rapid deterioration or loss of fabric; no
- solution agreed. Immediate risk of further rapid deterioration or loss of fabric: solution agreed but not yet implemented.
- Slow decay; no solution agreed.

LIST ENTRY NUMBER:

- Under repair or in fair to good repair, but no user identified; or under threat of vacancy with no obvious new user (applicable only to buildings capable of beneficial
- Repair scheme in progress and (where applicable) end use or user identified; or functionally redundant buildings with new use agreed but not yet implemented.

Last year's priority category is shown in brackets (otherwise, New Entry is noted).

SITE NAME:	Dewley Hill ro	und barrow and associated features,	, 350 metres north	west of Dewley Farm
DESIGNATION:	Scheduled Mor	ument	LIST ENTRY NUMBER:	1018678
CONDITION:	Extensive signif	cant problems	TREND:	Declining
PRINCIPAL VULNERABILITY:	Animal burrow	ing - extensive	NEW ENTRY?:	No
OWNER TYPE:	Private		CONTACT:	Sara Rushton 0191 4031642
SITE NAME:	Hadrian's Wall	and vallum in wall mile 9, Blucher to	o Dene House	
DESIGNATION:	Scheduled Mor	ument, WHS	LIST ENTRY NUMBER:	1003790
CONDITION:	Generally unsat problems	isfactory with major localised	TREND:	Declining
PRINCIPAL VULNERABILITY:	Arable ploughir	ng	NEW ENTRY?:	No
OWNER TYPE:	Private, multiple	e owners	CONTACT:	Mike Collins 0191 4031632
1	SITE NAME:	St John's Cemetery, Newcastle upon Tyne	entrance lodges	netery of 1857. The twinned northern and ornate joining arch (grade II) are
A	DESIGNATION:	Registered Park and Garden grade II, 4 LBs	derelict and subsiding, the latter permanently propp chapels (grade II) are unused and fenced off although condition. Boundary walls are subsiding. Many mon	



© Historic England

SITE NAME:	St John's Cemetery, Newcastle upon Tyne
DESIGNATION:	Registered Park and Garden grade II, 4 LBs
CONDITION:	Generally satisfactory but with significant localised problems
VULNERABILITY:	Medium
TREND:	Declining
NEW ENTRY?:	No
OWNER TYPE:	Local authority

1000761

condition. Boundary walls are subsiding. Many monuments are in poor condition, including the Mather Tomb (grade II), Terraces and steps on Miser Hill are in poor condition and overgrown. A 2023 project joint funded by Historic England & Newcastle City Council aims to increase engagement and accessibility and develop proposals for a larger repair project.

Contact: Sara Rushton 0191 4031642



© Historic England

SITE NAME:	Newcastle upon Tyne
DESIGNATION:	Registered Park and Garden grade II, 4 LBs, part in CA, WHS
CONDITION:	Generally unsatisfactory with major localised problems
VULNERABILITY:	Medium
TREND:	Declining
NEW ENTRY?:	No
OWNER TYPE:	Local authority

1001680

Opened 1829, Westgate Hill is one of the earliest garden cemeteries in England and the earliest in the North East. Despite having lost its chapel, and the original layout being obscured by vegetation, the character of the site remains legible. Current problems include invasive weeds and scrub, vandalism, anti-social behaviour and minimal management. A Conservation Management Plan is now in place for the site and a 12 month project co-funded by Historic England and Newcastle City Council will engage with local communities to create a safe, accessible and used green space.

Contact: Sara Rushton 0191 4031642

NORTHUMBERLAND (UA) / NEWCASTLE UPON TYNE

LIST ENTRY NUMBER:

LIST ENTRY NUMBER:

SITE NAME:	Hadrian's Wall and vallum from Throckley to East Heddon-on-the-Wall	Town House, Hed	don-on-the-Wall in wall mile 11,
DESIGNATION:	Scheduled Monument, WHS	LIST ENTRY NUMBER:	1010616
CONDITION:	Generally satisfactory but with significant localised problems	TREND:	Improving
PRINCIPAL VULNERABILITY:	Arable ploughing	NEW ENTRY?:	No
OWNER TYPE:	Mixed, multiple owners	CONTACT:	Mike Collins 0191 4031632

PRIORITY CATEGORIES

- Immediate risk of further rapid deterioration or loss of fabric; no
- solution agreed. Immediate risk of further rapid deterioration or loss of fabric; solution agreed but not yet implemented.
- C Slow decay; no solution agreed.
- Slow decay; solution agreed but F not yet implemented. D
- Under repair or in fair to good repair, but no user identified; or under threat of vacancy with no obvious new user (applicable only to buildings capable of beneficial
- Repair scheme in progress and (where applicable) end use or user identified; or functionally redundant buildings with new use agreed but not yet implemented.

Last year's priority category is shown in brackets (otherwise, New Entry is noted).

ABBREVIATIONS

NEWCASTLE UPON TYNE / GATESHEAD



© Historic England

SITE NAME:	Battle of Newburn Ford
DESIGNATION:	Registered Battlefield, 6 LBs, 2 CAs
CONDITION:	Generally satisfactory but with significant localised problems
VULNERABILITY:	High
TREND:	Stable
PRIORITY CATEGORY:	B (B)
OWNER TYPE:	Private, multiple owners
LIST ENTRY NUMBER:	1000025

The Battle of Newburn Ford (1640) was the only battle of the Second Bishops' War. The Scottish Army took Newcastle by defeating the English at this river crossing. The Scottish campaign forced Charles I to raise an army against them and, after the loss of Newcastle, to pay them off. This expense meant Charles had to recall Parliament, which proved to be a critical step towards the English Civil War. The battlefield has been subject to piecemeal, peripheral development. A report on the significance of the battlefield is now being used to inform planning decisions. The impact is being monitored.

Contact: Tom Gledhill 0191 4031623

NORTH TYNESIDE



SITE NAME:	Church of Our Lady and St Columba, Wallsend
DESIGNATION:	Listed Place of Worship grade II
CONDITION:	Poor
PRIORITY CATEGORY:	C (New entry)
OWNER TYPE:	Religious organisation
LIST ENTRY NUMBER:	1431024

Church built in 1957 from designs by Vincente Stienlet in Modern Perpendicular Gothic style, with Scandinavian and Art Deco elements. Reordering by Vincente Stienlet (the younger) in 1968 and 1990. A detailed structural survey has identified widespread failure of the copper covered roofs and parapet gutter linings. These defects are allowing high level water ingress which has caused corrosion of the steel frame and cracks along the narrow square brick pilasters. Funding options are being explored to deliver a comprehensive programme of repairs.

Contact: Maria Carballeira 0191 4031650

© Historic England

SITE NAME:	St Mary's Island, Seaton Valley		
DESIGNATION:	Conservation Area, 2 LBs	NEW ENTRY?:	No
CONDITION:	Poor	TREND:	Deteriorating
VULNERABILITY:	High	CONTACT:	Planning Policy (LPA) 0191 6432310
SITE NAME:	St Peter's, Wallsend		
SITE NAME: DESIGNATION:	St Peter's, Wallsend Conservation Area, 3 LBs	NEW ENTRY?:	No
	•	NEW ENTRY?: TREND:	No Deteriorating
DESIGNATION:	Conservation Area, 3 LBs		

SOUTH TYNESIDE



© Historic England

SITE NAME:	Detached chimney at Cleadon Pumping Station, off Sunniside Lane
DESIGNATION:	Listed Building grade II*, CA
CONDITION:	Poor
OCCUPANCY:	N/A
PRIORITY CATEGORY:	C (C)
OWNER TYPE:	Commercial company
LIST ENTRY NUMBER:	1416041

Large square chimney, detached from boiler house. Built in 1860-2 in Italianate style by Thomas Hawksley. A prominent local landmark and one of a series of pumping stations along the north east coast. A condition survey and schedule of repairs have been prepared with funding from Historic England. Discussions are underway about a first phase of work.

Contact: Maria Carballeira 0191 4031650

PRIORITY CATEGORIES

- A Immediate risk of further rapid deterioration or loss of fabric; no
- solution agreed.

 B Immediate risk of further rapid deterioration or loss of fabric; solution agreed but not yet implemented.
- C Slow decay; no solution agreed.
- D Slow decay; solution agreed but F not yet implemented.
- Under repair or in fair to good repair, but no user identified; or under threat of vacancy with no obvious new user (applicable only to buildings capable of beneficial use).
- Repair scheme in progress and (where applicable) end use or user identified; or functionally redundant buildings with new use agreed but not yet implemented.

NOTE Last year's priority category is shown in brackets (otherwise.

New Entry is noted).

tegory is L herwise, L P

ABBREVIATIONS

CA Conservation Area
LB Listed Building
LPA Local Planning Authority
NP National Park
RPG Registered Park and Garden
SM Scheduled Monument

LIST ENTRY NUMBER



© Historic England

SITE NAME:	Church of St Paul, Church Bank, Jarrow
DESIGNATION:	Listed Place of Worship grade I, CA
CONDITION:	Poor
PRIORITY CATEGORY:	C (C)
OWNER TYPE:	Religious organisation

1355091

C7 foundation, part of the monastery of St Paul. Formerly two separate churches: eastern Saxon church (now chancel); central tower C9 to C12; western former basilica (now nave), rebuilt in 1782. 1866 alterations and additions of large north aisle and north porch by George Gilbert Scott. Restored in 1972 and roofs repaired in summer 2008. A 2021 structural assessment identified structural defects on the tower. Halting repairs have been undertaken, and netting installed on the SW corner. Discussions are on-going regarding a long-term solution.

Contact: Maria Carballeira 0191 4031650

3000

SITE NAME:

Christ Church, Grange Road West, Jarrow

DESIGNATION:

Listed Place of Worship grade II

CONDITION:

POOR

PRIORITY CATEGORY:

C (C)

OWNER TYPE:

Religious organisation

LIST ENTRY NUMBER:

1025 199

Parish church of 1868 by Johnson and Hicks in the Early English style. It has an aisled nave with steeply pitched slated roofs, a south porch and tall spire. Remedial works have been completed to the tip of the spire: however concerns remain about the deteriorating condition of the tower stonework and the abutment gutter between the tower and chancel roof. Discussions have taken place to identify potential sources of funding for repairs.

Contact: Maria Carballeira 0191 4031650

© Historic	England
------------	---------

SITE NAME:	Cleadon, South Tyneside		
DESIGNATION:	Conservation Area, 15 LBs	NEW ENTRY?:	No
CONDITION:	Poor	TREND:	Deteriorating
VULNERABILITY:	Low	CONTACT:	Lucy Routledge (LPA) 0191 424 7592
SITE NAME:	East Boldon, South Tyneside		
DESIGNATION:	Conservation Area, 8 LBs	NEW ENTRY?:	No
CONDITION:	Poor	TREND:	Deteriorating
VULNERABILITY:	Low	CONTACT:	Lucy Routledge (LPA) 0191 424 7592
SITE NAME:	Whitburn, South Tyneside		
DESIGNATION:	Conservation Area, 23 LBs	NEW ENTRY?:	No
CONDITION:	Poor	TREND:	Deteriorating
VULNERABILITY:	Low	CONTACT:	Lucy Routledge (LPA) 0191 424 7592

SUNDERLAND



© Historic England

SITE NAME:	'F' Pit Museum - colliery engine house, Albany Way (East side)
DESIGNATION:	Scheduled Monument and Listed Building grade II
CONDITION:	Poor
OCCUPANCY:	Part occupied/part in use
PRIORITY CATEGORY:	C (C)
OWNER TYPE:	Local authority
LIST ENTRY NUMBER:	1018224 and 1025422

'F' Pit was sunk in 1777 with the engine house built in 1926. The pit closed in 1968 and the site was cleared, apart from the engine house and head gear. Representing an example of the winding technology used in the north east coalfield, the building re-opened as a museum in 1976 and continues to open with limited, seasonal, hours. Scheduled Monument Consent was granted in late 2020 for repairs to ensure the building is weatherproof and were mostly completed in 2022. Discussions are on-going regarding further works required.

Contact: Lee McFarlane 0191 4031659

PRIORITY CATEGORIES

- A Immediate risk of further rapid deterioration or loss of fabric; no
- solution agreed.

 B Immediate risk of further rapid deterioration or loss of fabric; solution agreed but not yet implemented.
- C Slow decay; no solution agreed.
- Slow decay; solution agreed but F not yet implemented.
- E Under repair or in fair to good repair, but no user identified; or under threat of vacancy with no obvious new user (applicable only to buildings capable of beneficial use).
- Repair scheme in progress and (where applicable) end use or user identified; or functionally redundant buildings with new use agreed but not yet implemented.

NOTE
Last year's priority category is shown in brackets (otherwise, New Entry is noted).

ABBREVIATIONS CA Conservation Area LB Listed Building LPA Local Planning Auth

LPA Local Planning Authority
NP National Park
RPG Registered Park and Garden
SM Scheduled Monument
UA Unitary Authority
WHS World Heritage Site



© Historic England

SITE NAME: Monkwearmouth Station Museum, with screen walls, footbridge and waiting room, Sunderland DESIGNATION:

Listed Building grade II*

CONDITION:

OCCUPANCY: Part occupied/part in use

PRIORITY CATEGORY: C(C)

OWNER TYPE: Mixed, multiple owners

LIST ENTRY NUMBER: 1209029

Former railway station, built in 1848 with additions of 1879, now a football museum. The site includes the main station building with pedimented portico and screen walls, an attached cast iron footbridge to the rear, and a waiting room and long screen wall to the west platform. There is a maintenance backlog, resulting in decay and some water ingress. A package of urgent repairs has recently been completed, and initial discussions have taken place to try and establish a maintenance regime for the site as a whole.

Contact: Maria Carballeira 0191 4031650

A large red brick church of 1888-90 by the prolific

in style, it contains a complete scheme of interior

ecclesiastical architect Charles Hodgson Fowler. Italianate

decoration by the artist lames Eadie-Reid, including a series

defective rainwater gutters and pipes and by the absence of an efficient internal heating system. A strategy for the

of wall paintings. The paintings are deteriorating due to water penetration and dampness caused, in part, by



© Historic England

SITE NAME: Chapel of Light, the former Church of St Columba, Cornhill Road, Sunderland DESIGNATION: Listed Place of Worship grade II CONDITION: Poor PRIORITY CATEGORY: D (D) OWNER TYPE: Religious organisation

1208179

building's future is being developed. Contact: Maria Carballeira 0191 4031650



© Historic England

SITE NAME:	Church of Holy Trinity, Usworth
DESIGNATION:	Listed Place of Worship grade II
CONDITION:	Poor
PRIORITY CATEGORY:	D (D)
OWNER TYPE:	Religious organisation
LIST ENTRY NUMBER:	1025382

Designed by John and Benjamin Green of Newcastle, Holy Trinity church was built in 1831-2. It consists of a wide aisleless nave with bellcote over the west gable and chancel with a south lean-to vestry. The slated roofs of the nave are showing significant signs of reaching the end of their serviceable life (many areas of slipped and patched slating and water leakage internally). The Hall has been re-roofed, but the abutment with the tower is not weathertight. An unsuccessful funding bid for repairs was submitted in 2017 to the National Lottery Heritage Fund Grants for Places of Worship scheme.

Contact: Maria Carballeira 0191 4031650



© Historic England

SITE NAME:	Guru Gobind Singh Gurdwara Sikh Centre (Formerly Christ Church), Ryhope Road, Sunderland
DESIGNATION:	Listed Place of Worship grade II, CA
CONDITION:	Poor
PRIORITY CATEGORY:	C (C)
OWNER TYPE:	Religious organisation

1209657

Formerly a parish church, built in 1862-4 by James Murray of Coventry. Closed by the Church of England, the building has been acquired by the Sikh community and continues as a place of worship. It contains high quality stained glass. A first phase of urgent repairs, including works to rainwater pipes and gutters, was completed in 2014 with funding from the National Lottery Heritage Fund and Historic England Repair Grants for Places of Worship scheme. The spire is in need of urgent repair and rainwater goods are in need of attention and some repairs.

Contact: Maria Carballeira 0191 4031650

SITE NAME:	Hasting Hill cursus and causewayed enclosure, 600m south of Hasting Hill Farm		
DESIGNATION:	Scheduled Monument	LIST ENTRY NUMBER:	1016977
CONDITION:	Extensive significant problems	TREND:	Unknown
PRINCIPAL VULNERABILITY:	Arable ploughing	NEW ENTRY?:	No
OWNER TYPE:	Private	CONTACT:	Sara Rushton 0191 4031642
SITE NAME:	Old Sunderland		
DESIGNATION:	Conservation Area, 10 LBs	NEW ENTRY?:	No
CONDITION:	Very bad	TREND:	Improving
VULNERABILITY:	Medium	CONTACT:	Mark Taylor (LPA) 0191 5611515

PRIORITY CATEGORIES

- Immediate risk of further rapid deterioration or loss of fabric; no
- solution agreed. Immediate risk of further rapid deterioration or loss of fabric: solution agreed but not yet implemented.
- Slow decay; no solution agreed.
- Slow decay; solution agreed but F not yet implemented.

LIST ENTRY NUMBER

- Under repair or in fair to good repair, but no user identified; or under threat of vacancy with no obvious new user (applicable only to buildings capable of beneficial
- Repair scheme in progress and (where applicable) end use or user identified; or functionally redundant buildings with new use agreed but not yet implemented.

Last year's priority category is shown in brackets (otherwise, New Entry is noted).

SITE NAME:	Old Sunderland Riverside		
DESIGNATION:	Conservation Area, 11 LBs	NEW ENTRY?:	No
CONDITION:	Very bad	TREND:	Improving
VULNERABILITY:	Low	CONTACT:	Mark Taylor (LPA) 0191 5611515
SITE NAME:	Sunniside		
SITE NAME: DESIGNATION:	Sunniside Conservation Area, 45 LBs, part in RPG grade II	NEW ENTRY?:	No
		NEW ENTRY?: TREND:	No Improving
DESIGNATION:	Conservation Area, 45 LBs, part in RPG grade II		

SUNDERLAND / GATESHEAD



© Gateshead Metropolitan Borough Council

SITE NAME:	Bowes Railway, track, wagon shop, hauler houses and associated sheds, structures and incline, Bowes Railway, Lamesley
DESIGNATION:	Scheduled Monument
CONDITION:	Very bad
OCCUPANCY:	Part occupied/part in use
PRIORITY CATEGORY:	B (B)
OWNER TYPE:	Charity (heritage)
LIST ENTRY NUMBER:	1003723

Track and inclined track bed, sheds, hauler houses and associated workshops comprising part of the Bowes Railway, one of the earliest and best preserved examples of a rope haulage system. The site is vulnerable to vandalism and heritage crime. Since 2003, several repair schemes have been undertaken, all part-funded by Historic England. These include repairs to the stone walling of the engineering shop at Springwell, completed in 2017. A condition survey of the track bed and related structures between Blackfell and Blackham Hill hauler houses has been prepared with Historic England funding.

Contact: Sara Rushton 0191 4031642

EAST RIDING OF YORKSHIRE (UA)



© Historic England

SITE NAME:	Boat hoist on south side of south dock, Bridge Street, Goole
DESIGNATION:	Listed Building grade II*, CA
CONDITION:	Poor
OCCUPANCY:	Vacant/not in use
PRIORITY CATEGORY:	C (C)
OWNER TYPE:	Commercial company
LIST ENTRY NUMBER:	1083214

Boat hoist of c1862 invented by WH Bartholomew to transfer coal from canal compartment boats, known as 'Tom Puddings', into seagoing vessels. The compartment boats were raised hydraulically and tipped to empty their contents down a chute and into the hold of the waiting vessel. There were originally five of these hoists, which were peculiar to Goole; this is the last remaining example. Structural timber and cladding repairs were carried out with funding from Historic England and the owner in 2016. Further phases of work are required to put all timbers and steelwork into good repair.

Contact: Bryan Davies 01904 601867



Historic England

Battery, coastal tery and Submarine blishment, Paull
1onument, LB grade
in use

A gun battery was established in 1542 and rebuilt in 1807. The present large complex was built in 1861-4 and remodelled in 1894. It was designed to defend Hull and the Humber. Earthen banks enclose a vast irregular pentagon parallel with the Humber with long brick-built, single-storey barrack blocks on the north side. The buildings are deteriorating, with significant water ingress through the flat roofs and the earthen ramparts are overgrown. The site has recently changed hands.

Contact: Giles Proctor 01904 601981

PRIORITY CATEGORIES

- Immediate risk of further rapid deterioration or loss of fabric; no
- solution agreed. Immediate risk of further rapid deterioration or loss of fabric; solution agreed but not yet implemented.
- C Slow decay; no solution agreed.
- Slow decay; solution agreed but F not yet implemented.
- Under repair or in fair to good repair, but no user identified; or under threat of vacancy with no obvious new user (applicable only to buildings capable of beneficial
- Repair scheme in progress and (where applicable) end use or user identified; or functionally redundant buildings with new use agreed but not yet implemented.

Last year's priority category is shown in brackets (otherwise. New Entry is noted).

ABBREVIATIONS

LIST ENTRY NUMBER:

CITE NIAME.



© Historic England

SITE NAME:	Paull Holme Tower, Thorngumbald Road, Paull
DESIGNATION:	Scheduled Monument and Listed Building grade I
CONDITION:	Fair
OCCUPANCY:	Vacant/not in use
PRIORITY CATEGORY:	D (D)
OWNER TYPE:	Private

1007875 and 1366242

Haltomarica Priory Farmhausa

Mid-C15 three storey brick tower house in a scheduled moated site, originally part of a larger manorial complex. A unique survival for this region. Restored and reroofed in 1871, but it subsequently became ruinous again. Historic England grant has supported the reinstatement of the roof and the rebuilding of the crenellations. Some further repairs are required to low level brickwork and the ground floor vault.

Contact: Giles Proctor 01904 601981

© Historic England

SITE NAME:	Abbey Lane, Willerby
DESIGNATION:	Scheduled Monument and Listed Building grade II*
CONDITION:	Fair
OCCUPANCY:	Part occupied/part in use
PRIORITY CATEGORY:	F (B)
OWNER TYPE:	Private
LIST ENTRY NUMBER:	1019825 and 1103364

A farmhouse dating largely from the C17 to C19, incorporating sections of reused medieval and C16 fabric. Following extensive vandalism, it has now been successfully repaired and restored to its original form. Although work is still ongoing to return the building to use as a dwelling, the owners live on site.

4 Contact: Nicky Brown 01904 601985



SITE NAME:	Church of St Mary, Cowlam Lane, Cowlam, Cottam
DESIGNATION:	Listed Place of Worship grade II
CONDITION:	Poor
PRIORITY CATEGORY:	C (C)
OWNER TYPE:	Religious organisation
LIST ENTRY NUMBER:	1083789

A small church, incorporating medieval fabric, but restored and rebuilt in 1853, apparently by Miss Sykes of Sledmere House. It has an outstanding Norman font. The church is unusually located in a farmyard. The roofs are in poor condition and the stonework is deteriorating.

Contact: Giles Proctor 01904 601981

Contact: Giles Proctor 01904 601981



SITE NAME:

Church of All Saints, Main Street, Aughton, Ellerton

DESIGNATION:

Listed Place of Worship grade I

CONDITION:

POOR

PRIORITY CATEGORY:

D (D)

OWNER TYPE:

Religious organisation

LIST ENTRY NUMBER:

1346742

Medieval village church, associated with the Pilgrimage of Grace (1536). Generally in good condition, but with some structural movement to the top of the tower and the chancel arch. Repairs are proposed.

© Historic England

© Historic England

7

© Historic England

SITE NAME:	Church of St Mary, The Green, Full Sutton
DESIGNATION:	Listed Place of Worship grade II
CONDITION:	Poor
PRIORITY CATEGORY:	D (D)
OWNER TYPE:	Religious organisation
LICT ENITDY NILIMBED.	1003034

A small medieval church extensively rebuilt in 1845 by GT Andrews. The calcareous sandstone of the walls is eroding and the roof is in poor condition. Some repairs have been carried out, but further work is required.

Contact: Giles Proctor 01904 601981

PRIORITY CATEGORIES

- A Immediate risk of further rapid deterioration or loss of fabric; no solution agreed.
- solution agreed.

 B Immediate risk of further rapid deterioration or loss of fabric; solution agreed but not yet implemented.
- C Slow decay; no solution agreed.
- D Slow decay; solution agreed but F not yet implemented.
- E Under repair or in fair to good repair, but no user identified; or under threat of vacancy with no obvious new user (applicable only to buildings capable of beneficial use).
- Repair scheme in progress and (where applicable) end use or user identified; or functionally redundant buildings with new use agreed but not yet implemented.

NOTE
Last year's priority category is shown in brackets (otherwise, New Entry is noted).

ABBREVIATIONS

CA Conservation Area
LB Listed Building
LPA Local Planning Authority
NP National Park
RPG Registered Park and Garden
SM Scheduled Monument
UA Unitary Authority
WHS World Heritage Site

LIST ENTRY NUMBER:

LIST ENTRY NUMBER:



© Historic England

© Historic England

SITE NAME:	Church of St John, Church Street, Goole
DESIGNATION:	Listed Place of Worship grade II, CA
CONDITION:	Fair
PRIORITY CATEGORY:	D (F)
OWNER TYPE:	Religious organisation

1083215

An early Victorian church, dominating the skyline of Goole. The stonework to the upper part of the central tower is eroding. The chancel roof has been re-covered with a grant from the Covid-19 Emergency Heritage at Risk Response Fund and is now in good condition. The south slope of the nave roof has been re-covered and other repairs have been undertaken. Further reroofing and repairs to the spire are planned. Work has been carried out to increase use of the church by the community.

Contact: Giles Proctor 01904 601981

LINES. I
A STATE OF THE STA
0 1 1
1 2 3 3 3
A STATE OF THE REAL PROPERTY OF THE PERSON O
17 一尺 18 21 1

SITE NAME:	Church of St Augustine, Church Lane, Hedon
DESIGNATION:	Listed Place of Worship grade I, CA
CONDITION:	Poor
PRIORITY CATEGORY:	C (C)
OWNER TYPE:	Religious organisation

1346568

Large and important medieval church, C13 to C15. The central tower dominates the town. A programme of repairs over the years has addressed many issues, but parts of the building are still in poor repair, including the chancel and south transept roofs and the north transept and nave aisle stonework.

Contact: Giles Proctor 01904 601981

Contact: Giles Proctor 01904 601981



SITE NAME: Church of St Mary, Church Lane, Hook DESIGNATION: Listed Place of Worship grade II* CONDITION: Poor PRIORITY CATEGORY: D (D) OWNER TYPE: Religious organisation LIST ENTRY NUMBER: 1160360

Small medieval church. The roof coverings are in poor condition and there is some deterioration of the stonework. A scheme to widen the use of the church has been developed.

© Historic England

		1
	1	
- CON-		

有编	[
	C
	F
The second second	

LIST ENTRY NUMBER:

Private

SITE NAME: Church of St Lawrence, High Street, Snaith and Cowick Listed Place of Worship grade I, DESIGNATION: CONDITION: Fair PRIORITY CATEGORY: C (C) OWNER TYPE: Religious organisation

1161899

Large parish church incorporating fabric dating to C12 and a C13 tower. A National Lottery Heritage Fund Grants for Places of Worship Repair Grant was accepted in 2018 and repair works to the roofs and high level masonry have been completed. A further phase of work to repair low level masonry is still required.

Nicky Brown 01904 601985

Contact: Giles Proctor 01904 601981

© Historic England	

OWNER TYPE:

SITE NAME:	Bewick Hall moated site, Aldbrough		
DESIGNATION:	Scheduled Monument	LIST ENTRY NUMBER:	1007848
CONDITION:	Generally satisfactory but with significant localised problems	TREND:	Declining
PRINCIPAL VULNERABILITY:	Scrub/tree growth	NEW ENTRY?:	No

			,
SITE NAME:	Four round barrows 780 metres north ea	sst of Littlewood Lodge, Bish	op Burton
DESIGNATION:	Scheduled Monument	LIST ENTRY NUMBER:	1007563
CONDITION:	Extensive significant problems	TREND:	Declining
PRINCIPAL VULNERABILITY:	Arable ploughing	NEW ENTRY?:	No
OWNER TYPE:	Private	CONTACT:	Richard Butterfield 01904 601995

CONTACT:

PRIORITY CATEGORIES

- Immediate risk of further rapid deterioration or loss of fabric; no
- solution agreed. Immediate risk of further rapid deterioration or loss of fabric; solution agreed but not yet implemented.
- C Slow decay; no solution agreed.
- Slow decay; solution agreed but F not yet implemented.
- Under repair or in fair to good repair, but no user identified; or under threat of vacancy with no obvious new user (applicable only to buildings capable of beneficial
- Repair scheme in progress and (where applicable) end use or user identified; or functionally redundant buildings with new use agreed but not yet implemented.

Last year's priority category is shown in brackets (otherwise. New Entry is noted).

SITE NAME:	Round barrow 900 metres north east of Littlewoo	d Lodge, Bishop Bu	rton
DESIGNATION:	Scheduled Monument	LIST ENTRY NUMBER:	1007440
CONDITION:	Extensive significant problems	TREND:	Declining
PRINCIPAL VULNERABILITY:	Arable ploughing	NEW ENTRY?:	No
OWNER TYPE:	Private	CONTACT:	Richard Butterfield 01904 601995
SITE NAME:	Three round barrows 800 metres north east of Lit	tlewood Lodge, Bis	shop Burton
DESIGNATION:	Scheduled Monument	LIST ENTRY NUMBER:	1007573
CONDITION:	Extensive significant problems	TREND:	Declining
PRINCIPAL VULNERABILITY:	Arable ploughing	NEW ENTRY?:	No
OWNER TYPE:	Private	CONTACT:	Richard Butterfield 01904 601995
SITE NAME:	Five round barrows 700 metres north east of Little	ewood Lodge, Bisho	pp Burton / Newbald
DESIGNATION:	Scheduled Monument	LIST ENTRY NUMBER:	1007401
CONDITION:	Extensive significant problems	TREND:	Declining
PRINCIPAL VULNERABILITY:	Arable ploughing	NEW ENTRY?:	No
OWNER TYPE:	Private	CONTACT:	Richard Butterfield 01904 601995
SITE NAME:	Round barrow 300 metres south west of Cot Nab	Farm, Bishop Wilto	on
DESIGNATION:	Scheduled Monument	LIST ENTRY NUMBER:	1008319
CONDITION:	Generally unsatisfactory with major localised problems	TREND:	Unknown
PRINCIPAL VULNERABILITY:	Arable ploughing	NEW ENTRY?:	No
OWNER TYPE:	Private	CONTACT:	Richard Butterfield 01904 601995
SITE NAME:	Round barrow south east of Cot Nab Farm, Bishop	o Wilton	
DESIGNATION:	Scheduled Monument	LIST ENTRY NUMBER:	1009386
CONDITION:	Extensive significant problems	TREND:	Declining
PRINCIPAL VULNERABILITY:	Arable ploughing	NEW ENTRY?:	No
OWNER TYPE:	Private	CONTACT:	Richard Butterfield 01904 601995
SITE NAME:	Site of Archbishop's moated palace and fishponds,	Hall Garth, Bishop	Wilton
DESIGNATION:	Scheduled Monument, part in CA	LIST ENTRY NUMBER:	1009383
CONDITION:	Generally satisfactory but with significant localised problems	TREND:	Declining
PRINCIPAL VULNERABILITY:	Drainage/dewatering	NEW ENTRY?:	No
OWNER TYPE:	Private	CONTACT:	Nicky Brown 01904 601985
NITE NIAME.	Romano-British villa at Cockle Pits, near Brantingh	am, Brantingham	
DITE INAME:			
	Scheduled Monument	LIST ENTRY NUMBER:	1014736
DESIGNATION:		LIST ENTRY NUMBER:	1014736 Declining
designation: Condition:	Scheduled Monument		
DESIGNATION: CONDITION: PRINCIPAL VULNERABILITY:	Scheduled Monument Extensive significant problems	TREND:	Declining
DESIGNATION: CONDITION: PRINCIPAL VULNERABILITY: OWNER TYPE:	Scheduled Monument Extensive significant problems Arable ploughing	TREND: NEW ENTRY?: CONTACT:	Declining No
DESIGNATION: CONDITION: PRINCIPAL VULNERABILITY: OWNER TYPE: SITE NAME:	Scheduled Monument Extensive significant problems Arable ploughing Private	TREND: NEW ENTRY?: CONTACT:	Declining No
DESIGNATION: CONDITION: PRINCIPAL VULNERABILITY: OWNER TYPE: SITE NAME: DESIGNATION:	Scheduled Monument Extensive significant problems Arable ploughing Private Bowl barrow, 500 metres south of Buckton Barn, E	TREND: NEW ENTRY?: CONTACT: Bridlington	Declining No Richard Butterfield 01904 601995
SITE NAME: DESIGNATION: CONDITION: PRINCIPAL VULNERABILITY: OWNER TYPE: SITE NAME: DESIGNATION: CONDITION: PRINCIPAL VULNERABILITY:	Scheduled Monument Extensive significant problems Arable ploughing Private Bowl barrow, 500 metres south of Buckton Barn, E	TREND: NEW ENTRY?: CONTACT: Bridlington LIST ENTRY NUMBER:	Declining No Richard Butterfield 01904 601995
DESIGNATION: CONDITION: PRINCIPAL VULNERABILITY: DWNER TYPE: SITE NAME: DESIGNATION: CONDITION:	Scheduled Monument Extensive significant problems Arable ploughing Private Bowl barrow, 500 metres south of Buckton Barn, E Scheduled Monument Extensive significant problems	TREND: NEW ENTRY?: CONTACT: Bridlington LIST ENTRY NUMBER: TREND:	Declining No Richard Butterfield 01904 601995 1013624 Declining

- Immediate risk of further rapid deterioration or loss of fabric; no
- solution agreed.
 Immediate risk of further rapid deterioration or loss of fabric; solution agreed but not yet implemented.
- C Slow decay; no solution agreed.
- D Slow decay; solution agreed but not yet implemented.

 E Under repair or in fair to good repair, but no user identified; or under threat of vacancy with no obvious new user (applicable only to buildings capable of beneficial use) use).
 - Repair scheme in progress and (where applicable) end use or user identified; or functionally redundant buildings with new use agreed but not yet implemented.

NOTE Last year's priority category is shown in brackets (otherwise, New Entry is noted).

ABBREVIATIONS

SITE NAME:	Bowl barrow, 500 metres SSW of Buckton Barn, B	ridlington	
DESIGNATION:	Scheduled Monument	LIST ENTRY NUMBER:	1013623
CONDITION:	Generally unsatisfactory with major localised problems	TREND:	Declining
PRINCIPAL VULNERABILITY:	Arable ploughing	NEW ENTRY?:	No
OWNER TYPE:	Private	CONTACT:	Nicky Brown 01904 601985
SITE NAME:	Moated site at North Park Farm, Burstwick		
DESIGNATION:	Scheduled Monument	LIST ENTRY NUMBER:	1008047
CONDITION:	Generally satisfactory but with significant localised problems	TREND:	Declining
PRINCIPAL VULNERABILITY:	Scrub/tree growth	NEW ENTRY?:	No
OWNER TYPE:	Private	CONTACT:	Nicky Brown 01904 601985
SITE NAME:	Bowl barrow 200 metres west of Crest Cottages,	Carnaby	
DESIGNATION:	Scheduled Monument	LIST ENTRY NUMBER:	1007733
CONDITION:	Extensive significant problems	TREND:	Declining
PRINCIPAL VULNERABILITY:	Arable ploughing	NEW ENTRY?:	No
OWNER TYPE:	Private	CONTACT:	Nicky Brown 01904 601985
ITE NAME:	Moated site and two fishponds 80 metres south w	est of Parkhouse Fa	ırm, Cherry Burton
DESIGNATION:	Scheduled Monument	LIST ENTRY NUMBER:	1007842
CONDITION:	Generally satisfactory but with significant localised problems	TREND:	Declining
PRINCIPAL VULNERABILITY:	Scrub/tree growth	NEW ENTRY?:	No
OWNER TYPE:	Private	CONTACT:	Nicky Brown 01904 601985
SITE NAME:	Round barrow 700 metres north east of Collingwo	ood Farm, Cottam	
DESIGNATION:	Scheduled Monument	LIST ENTRY NUMBER:	1007861
CONDITION:	Extensive significant problems	TREND:	Declining
PRINCIPAL VULNERABILITY:	Arable ploughing	NEW ENTRY?:	No
OWNER TYPE:	Private	CONTACT:	Richard Butterfield 01904 601995
SITE NAME:	Baynard Castle, Cottingham		
DESIGNATION:	Scheduled Monument, LB grade II, CA	LIST ENTRY NUMBER:	1019823
CONDITION:	Generally satisfactory but with significant localised problems	TREND:	Declining
PRINCIPAL VULNERABILITY:	Drainage/dewatering	NEW ENTRY?:	No
OWNER TYPE:	Private	CONTACT:	Richard Butterfield 01904 601995
ITE NAME:	Money Hill round barrow, Dalton Holme		
DESIGNATION:	Scheduled Monument	LIST ENTRY NUMBER:	1007923
CONDITION:	Generally satisfactory but with significant localised problems	TREND:	Declining
PRINCIPAL VULNERABILITY:	Arable ploughing	NEW ENTRY?:	No
OWNER TYPE:	Private	CONTACT:	Richard Butterfield 01904 601995

- Immediate risk of further rapid deterioration or loss of fabric; no
- solution agreed. Immediate risk of further rapid deterioration or loss of fabric; solution agreed but not yet
- implemented.

 C Slow decay; no solution agreed.
- D Slow decay; solution agreed but F not yet implemented.

 E Under repair or in fair to good repair, but no user identified; or under threat of vacancy with no obvious new user (applicable only to buildings capable of beneficial use) use).

Repair scheme in progress and (where applicable) end use or user identified; or functionally redundant buildings with new use agreed but not yet implemented.

NOTE Last year's priority category is shown in brackets (otherwise, New Entry is noted).

ABBREVIATIONS

SITE NAME:	Site of deserted village of Grimston, East Garton	1	
DESIGNATION:	Scheduled Monument	LIST ENTRY NUMBER:	1021241
CONDITION:	Generally unsatisfactory with major localised problems	TREND:	Declining
PRINCIPAL VULNERABILITY:	Coastal erosion	NEW ENTRY?:	No
OWNER TYPE:	Utility	CONTACT:	Richard Butterfield 01904 601995
SITE NAME:	Motte and bailey castle, fishpond and moated sit	e north and east of A	ughton church, Ellerton
DESIGNATION:	Scheduled Monument	LIST ENTRY NUMBER:	1007973
CONDITION:	Generally satisfactory but with minor localised problems	TREND:	Improving
PRINCIPAL VULNERABILITY:	Scrub/tree growth	NEW ENTRY?:	No
OWNER TYPE:	Private	CONTACT:	Richard Butterfield 01904 601995
SITE NAME:	Bowl barrow 150 metres NNE of Towthorpe H	igh Barn, Fimber	
DESIGNATION:	Scheduled Monument	LIST ENTRY NUMBER:	1013702
CONDITION:	Extensive significant problems	TREND:	Declining
PRINCIPAL VULNERABILITY:	Arable ploughing	NEW ENTRY?:	No
OWNER TYPE:	Private	CONTACT:	Richard Butterfield 01904 601995
SITE NAME:	Settlement at Blealands Nook, Fimber / Sledmer	e / Wetwang	
DESIGNATION:	Scheduled Monument	LIST ENTRY NUMBER:	1005205
CONDITION:	Extensive significant problems	TREND:	Declining
PRINCIPAL VULNERABILITY:	Arable ploughing	NEW ENTRY?:	No
OWNER TYPE:	Private	CONTACT:	Richard Butterfield 01904 601995
SITE NAME:	Round barrow 350 metres south east of Low Fa	rm, Garton	
DESIGNATION:	Scheduled Monument	LIST ENTRY NUMBER:	1007852
CONDITION:	Extensive significant problems	TREND:	Declining
PRINCIPAL VULNERABILITY:	Arable ploughing	NEW ENTRY?:	No
OWNER TYPE:	Private	CONTACT:	Richard Butterfield 01904 601995
SITE NAME:	Round barrow 400 metres south west of Low F	arm, Garton	
DESIGNATION:	Scheduled Monument	LIST ENTRY NUMBER:	1007856
CONDITION:	Extensive significant problems	TREND:	Declining
PRINCIPAL VULNERABILITY:	Arable ploughing	NEW ENTRY?:	No
OWNER TYPE:	Private	CONTACT:	Richard Butterfield 01904 601995
SITE NAME:	Round barrow 420 metres south west of Low F	arm, Garton	
DESIGNATION:	Scheduled Monument	LIST ENTRY NUMBER:	1007857
CONDITION:	Extensive significant problems	TREND:	Declining
PRINCIPAL VULNERABILITY:	Arable ploughing	NEW ENTRY?:	No
OWNER TYPE:	Private	CONTACT:	Richard Butterfield 01904 601995
SITE NAME:	Round barrow 440 metres south west of Low F	arm, Garton	
DESIGNATION:	Scheduled Monument	LIST ENTRY NUMBER:	1007854
CONDITION:	Extensive significant problems	TREND:	Declining
CONDITION.	· · · · · · · · · · · · · · · · · · ·		
PRINCIPAL VULNERABILITY:	Arable ploughing	NEW ENTRY?:	No
		NEW ENTRY?: CONTACT:	No Richard Butterfield 01904 601995

- Immediate risk of further rapid deterioration or loss of fabric; no
- solution agreed. Immediate risk of further rapid deterioration or loss of fabric; solution agreed but not yet
- implemented.

 C Slow decay; no solution agreed.
- D Slow decay; solution agreed but F not yet implemented.

 E Under repair or in fair to good repair, but no user identified; or under threat of vacancy with no obvious new user (applicable only to buildings capable of beneficial use) use).
 - Repair scheme in progress and (where applicable) end use or user identified; or functionally redundant buildings with new use agreed but not yet implemented.

NOTE Last year's priority category is shown in brackets (otherwise, New Entry is noted).

ABBREVIATIONS

SITE NAME:	Round barrow 450 metres south west of Low Fa	arm, Garton	
DESIGNATION:	Scheduled Monument	LIST ENTRY NUMBER:	1007853
CONDITION:	Extensive significant problems	TREND:	Declining
PRINCIPAL VULNERABILITY:	Arable ploughing	NEW ENTRY?:	No
OWNER TYPE:	Private	CONTACT:	Richard Butterfield 01904 601995
SITE NAME:	Round barrow 500 metres south east of Low Fa	rm, Garton	
Designation:	Scheduled Monument	LIST ENTRY NUMBER:	1008810
CONDITION:	Extensive significant problems	TREND:	Declining
PRINCIPAL VULNERABILITY:	Arable ploughing	NEW ENTRY?:	No
OWNER TYPE:	Private	CONTACT:	Richard Butterfield 01904 601995
SITE NAME:	Round barrow 500 metres south of Low Farm, 0	Garton	
DESIGNATION:	Scheduled Monument	LIST ENTRY NUMBER:	1009394
CONDITION:	Extensive significant problems	TREND:	Declining
PRINCIPAL VULNERABILITY:	Arable ploughing	NEW ENTRY?:	No
OWNER TYPE:	Private	CONTACT:	Richard Butterfield 01904 601995
SITE NAME:	Round barrow 700 metres south of Low Farm, 0	Garton	
DESIGNATION:	Scheduled Monument	LIST ENTRY NUMBER:	1007850
CONDITION:	Extensive significant problems	TREND:	Declining
PRINCIPAL VULNERABILITY:	Arable ploughing	NEW ENTRY?:	No
OWNER TYPE:	Private	CONTACT:	Richard Butterfield 01904 601995
SITE NAME:	Round barrow 700 metres south of Low Farm, 0	Garton	
DESIGNATION:	Scheduled Monument	LIST ENTRY NUMBER:	1007855
CONDITION:	Extensive significant problems	TREND:	Declining
PRINCIPAL VULNERABILITY:	Arable ploughing	NEW ENTRY?:	No
OWNER TYPE:	Private	CONTACT:	Richard Butterfield 01904 601995
SITE NAME:	Round barrow 750 metres south of Low Farm, 0	Garton	
DESIGNATION:	Scheduled Monument	LIST ENTRY NUMBER:	1007851
CONDITION:	Extensive significant problems	TREND:	Declining
PRINCIPAL VULNERABILITY:	Arable ploughing	NEW ENTRY?:	No
OWNER TYPE:	Private	CONTACT:	Richard Butterfield 01904 601995
SITE NAME:	Bowl barrow 550 metres north east of Goodma	nham Wold Farm, Go	oodmanham
DESIGNATION:	Scheduled Monument	LIST ENTRY NUMBER:	1008933
CONDITION:	Generally unsatisfactory with major localised problems	TREND:	Unknown
PRINCIPAL VULNERABILITY:	Arable ploughing	NEW ENTRY?:	No
OWNER TYPE:	Private	CONTACT:	Nicky Brown 01904 601985
SITE NAME:	Bowl barrow 550 metres south west of Enthorp	e House, Goodmanha	ım
DESIGNATION:	Scheduled Monument	LIST ENTRY NUMBER:	1008923
CONDITION:	Extensive significant problems	TREND:	Declining
PRINCIPAL VULNERABILITY:	Arable ploughing	NEW ENTRY?:	No
OVA/NIED TWDE	Private	CONTACT:	Nicky Brown 01904 601985
OWNER TYPE:	rrivate	continer.	Micky Brown 01 704 601 763

- Immediate risk of further rapid deterioration or loss of fabric; no
- solution agreed. Immediate risk of further rapid deterioration or loss of fabric; solution agreed but not yet
- implemented.

 C Slow decay; no solution agreed.
- D Slow decay; solution agreed but F not yet implemented.

 E Under repair or in fair to good repair, but no user identified; or under threat of vacancy with no obvious new user (applicable only to buildings capable of beneficial use) use).
 - Repair scheme in progress and (where applicable) end use or user identified; or functionally redundant buildings with new use agreed but not yet implemented.

NOTE Last year's priority category is shown in brackets (otherwise, New Entry is noted).

ABBREVIATIONS

SITE NAME:	Bowl barrow 1000 metres north east of G	oodmanham Wold Farm, G	ioodmanham
DESIGNATION:	Scheduled Monument	LIST ENTRY NUMBER:	1008934
CONDITION:	Extensive significant problems	TREND:	Declining
PRINCIPAL VULNERABILITY:	Arable ploughing	NEW ENTRY?:	No
OWNER TYPE:	Private	CONTACT:	Nicky Brown 01904 601985
SITE NAME:	Twelve bowl barrows 800 metres north of	f Goodmanham Wold Farm	, Goodmanham
DESIGNATION:	Scheduled Monument	LIST ENTRY NUMBER:	1007642
CONDITION:	Extensive significant problems	TREND:	Declining
PRINCIPAL VULNERABILITY:	Arable ploughing	NEW ENTRY?:	No
OWNER TYPE:	Private	CONTACT:	Nicky Brown 01904 601985
SITE NAME:	Site revealed by aerial photography north	west of Argam Cottages, G	rindale / Burton Fleming
DESIGNATION:	Scheduled Monument	LIST ENTRY NUMBER:	1005211
CONDITION:	Extensive significant problems	TREND:	Declining
PRINCIPAL VULNERABILITY:	Arable ploughing	NEW ENTRY?:	No
OWNER TYPE:	Private	CONTACT:	Richard Butterfield 01904 601995
SITE NAME:	Bowl barrow 400 metres NNW of East G	reenwick Farm, Huggate	
DESIGNATION:	Scheduled Monument	LIST ENTRY NUMBER:	1014727
CONDITION:	Extensive significant problems	TREND:	Stable
PRINCIPAL VULNERABILITY:	Arable ploughing	NEW ENTRY?:	No
OWNER TYPE:	Private	CONTACT:	Richard Butterfield 01904 601995
SITE NAME:	Bowl barrow on Huggate Wold, 840 metro	es ENE of Watermanhole R	eservoir, Huggate
designation:	Scheduled Monument	LIST ENTRY NUMBER:	1013860
CONDITION:	Extensive significant problems	TREND:	Declining
PRINCIPAL VULNERABILITY:	Arable ploughing	NEW ENTRY?:	No
OWNER TYPE:	Private	CONTACT:	Richard Butterfield 01904 601995
SITE NAME:	Round barrow 320 metres south west of h	High Barn Farm, Huggate	
designation:	Scheduled Monument	LIST ENTRY NUMBER:	1012479
CONDITION:	Extensive significant problems	TREND:	Declining
PRINCIPAL VULNERABILITY:	Arable ploughing	NEW ENTRY?:	No
OWNER TYPE:	Private	CONTACT:	Nicky Brown 01904 601985
SITE NAME:	Round barrow 390 metres south west of F	High Barn Farm, Huggate	
DESIGNATION:	Scheduled Monument	LIST ENTRY NUMBER:	1012489
CONDITION:	Extensive significant problems	TREND:	Declining
PRINCIPAL VULNERABILITY:	Arable ploughing	NEW ENTRY?:	No
OWNER TYPE:	Private	CONTACT:	Nicky Brown 01904 601985
	Sections of linear boundary dyke in Cow E	Dale Plantation, Rabbit Dale	and Oxland Plantation, Huggate
SITE NAME:			
	Scheduled Monument	LIST ENTRY NUMBER:	1015570
SITE NAME: DESIGNATION: CONDITION:		LIST ENTRY NUMBER: TREND:	1015570 Declining
DESIGNATION:	Scheduled Monument		
DESIGNATION: CONDITION:	Scheduled Monument Extensive significant problems	TREND:	Declining

- Immediate risk of further rapid deterioration or loss of fabric; no
- solution agreed. Immediate risk of further rapid deterioration or loss of fabric; solution agreed but not yet implemented.
- C Slow decay; no solution agreed.
- D Slow decay; solution agreed but not yet implemented.

 E Under repair or in fair to good repair, but no user identified; or under threat of vacancy with no obvious new user (applicable only to buildings capable of beneficial use) use).

Repair scheme in progress and (where applicable) end use or user identified; or functionally redundant buildings with new use agreed but not yet implemented.

NOTE Last year's priority category is shown in brackets (otherwise, New Entry is noted).

SITE NAME:	Two bowl barrows on Huggate Wold, 600 metres	north west of Hor	sedale Plantation, Huggate
DESIGNATION:	Scheduled Monument	LIST ENTRY NUMBER:	1013855
CONDITION:	Extensive significant problems	TREND:	Declining
PRINCIPAL VULNERABILITY:	Arable ploughing	NEW ENTRY?:	No
OWNER TYPE:	Private	CONTACT:	Richard Butterfield 01904 601995
SITE NAME:	Shaw Fosse moated site, Humbleton		
designation:	Scheduled Monument	LIST ENTRY NUMBER:	1007847
CONDITION:	Generally satisfactory but with significant localised problems	TREND:	Stable
PRINCIPAL VULNERABILITY:	Scrub/tree growth	NEW ENTRY?:	No
OWNER TYPE:	Private	CONTACT:	Nicky Brown 01904 601985
SITE NAME:	Nunnery Hill and adjacent earthworks, Little Kelk,	Kelk	
DESIGNATION:	Scheduled Monument	LIST ENTRY NUMBER:	1005202
CONDITION:	Extensive significant problems	TREND:	Declining
PRINCIPAL VULNERABILITY:	Arable ploughing	NEW ENTRY?:	No
OWNER TYPE:	Private	CONTACT:	Nicky Brown 01904 601985
SITE NAME:	Gallows Hill round barrow, Kilham		
DESIGNATION:	Scheduled Monument	LIST ENTRY NUMBER:	1016737
CONDITION:	Extensive significant problems	TREND:	Declining
PRINCIPAL VULNERABILITY:	Arable ploughing	NEW ENTRY?:	No
OWNER TYPE:	Private	CONTACT:	Richard Butterfield 01904 601995
SITE NAME:	Round barrow 350 metres south east of Fordham	Farm, Kirby Under	dale
DESIGNATION:	Scheduled Monument	LIST ENTRY NUMBER:	1013165
CONDITION:	Extensive significant problems	TREND:	Stable
PRINCIPAL VULNERABILITY:	Arable ploughing	NEW ENTRY?:	No
OWNER TYPE:	Private	CONTACT:	Richard Butterfield 01904 601995
SITE NAME:	Round barrow 850 metres north east of Wayrham	Farm, Kirby Unde	rdale
DESIGNATION:	Scheduled Monument	LIST ENTRY NUMBER:	1008351
CONDITION:	Extensive significant problems	TREND:	Declining
PRINCIPAL VULNERABILITY:	Arable ploughing	NEW ENTRY?:	No
OWNER TYPE:	Private	CONTACT:	Richard Butterfield 01904 601995
SITE NAME:	Round barrow 900 metres north east of Wayrham	Farm, Kirby Unde	rdale
DESIGNATION:	Scheduled Monument	LIST ENTRY NUMBER:	1008362
CONDITION:	Extensive significant problems	TREND:	Declining
PRINCIPAL VULNERABILITY:	Arable ploughing	NEW ENTRY?:	No
OWNER TYPE:	Private	CONTACT:	Richard Butterfield 01904 601995
SITE NAME:	Round barrow south east of South Wold Farm, Kir	rby Underdale	
DESIGNATION:	Scheduled Monument	LIST ENTRY NUMBER:	1009384
CONDITION:	Generally satisfactory but with significant localised problems	TREND:	Declining
PRINCIPAL VULNERABILITY:	Arable clipping	NEW ENTRY?:	No

- Immediate risk of further rapid deterioration or loss of fabric; no
- solution agreed. Immediate risk of further rapid deterioration or loss of fabric; solution agreed but not yet
- implemented.

 C Slow decay; no solution agreed.
- D Slow decay; solution agreed but F not yet implemented.

 E Under repair or in fair to good repair, but no user identified; or under threat of vacancy with no obvious new user (applicable only to buildings capable of beneficial use) use).
 - Repair scheme in progress and (where applicable) end use or user identified; or functionally redundant buildings with new use agreed but not yet implemented.

NOTE Last year's priority category is shown in brackets (otherwise, New Entry is noted).

ABBREVIATIONS

SITE NAME:	Section of linear boundary dyke 390 metres west of	of South Wold Farn	n, Kirby Underdale
DESIGNATION:	Scheduled Monument	LIST ENTRY NUMBER:	1015610
CONDITION:	Generally unsatisfactory with major localised problems	TREND:	Declining
PRINCIPAL VULNERABILITY:	Arable ploughing	NEW ENTRY?:	No
OWNER TYPE:	Private	CONTACT:	Richard Butterfield 01904 601995
SITE NAME:	Moated site at Metham Hall Farm, Laxton		
DESIGNATION:	Scheduled Monument	LIST ENTRY NUMBER:	1007972
CONDITION:	Generally unsatisfactory with major localised problems	TREND:	Declining
PRINCIPAL VULNERABILITY:	Scrub/tree growth	NEW ENTRY?:	No
OWNER TYPE:	Private	CONTACT:	Nicky Brown 01904 601985
SITE NAME:	Moated site 100 metres north of Parkhouse Farm,	Leconfield	
DESIGNATION:	Scheduled Monument	LIST ENTRY NUMBER:	1008292
CONDITION:	Generally satisfactory but with significant localised problems	TREND:	Declining
PRINCIPAL VULNERABILITY:	Scrub/tree growth	NEW ENTRY?:	No
OWNER TYPE:	Private	CONTACT:	Nicky Brown 01904 601985
SITE NAME:	Moated site 550 metres south east of Scorborough	Hall, Leconfield	
DESIGNATION:	Scheduled Monument	LIST ENTRY NUMBER:	1016250
CONDITION:	Generally unsatisfactory with major localised problems	TREND:	Unknown
PRINCIPAL VULNERABILITY:	Scrub/tree growth	NEW ENTRY?:	No
OWNER TYPE:	Private	CONTACT:	Nicky Brown 01904 601985
SITE NAME:	Moated site of Leconfield Castle, Leconfield		
DESIGNATION:	Scheduled Monument	LIST ENTRY NUMBER:	1007949
CONDITION:	Generally satisfactory but with significant localised problems	TREND:	Declining
PRINCIPAL VULNERABILITY:	Drainage/dewatering	NEW ENTRY?:	No
OWNER TYPE:	Private	CONTACT:	Nicky Brown 01904 601985
SITE NAME:	Hayholme moated site, Leven		
DESIGNATION:	Scheduled Monument	LIST ENTRY NUMBER:	1008043
CONDITION:	Generally unsatisfactory with major localised problems	TREND:	Declining
PRINCIPAL VULNERABILITY:	Scrub/tree growth	NEW ENTRY?:	No
OWNER TYPE:	Private	CONTACT:	Nicky Brown 01904 601985
SITE NAME:	Hall Garth motte and bailey, Lockington		
DESIGNATION:	Scheduled Monument, part in CA	LIST ENTRY NUMBER:	1021289
CONDITION:	Generally satisfactory but with significant localised problems	TREND:	Unknown
PRINCIPAL VULNERABILITY:	Dewatering	NEW ENTRY?:	No
OWNER TYPE:	Private	CONTACT:	Richard Butterfield 01904 601995

- Immediate risk of further rapid deterioration or loss of fabric; no
- solution agreed.
 Immediate risk of further rapid deterioration or loss of fabric; solution agreed but not yet implemented.
- C Slow decay; no solution agreed.
- D Slow decay; solution agreed but F not yet implemented.

 E Under repair or in fair to good repair, but no user identified; or under threat of vacancy with no obvious new user (applicable only to buildings capable of beneficial use) use).

Repair scheme in progress and (where applicable) end use or user identified; or functionally redundant buildings with new use agreed but not yet implemented.

NOTE Last year's priority category is shown in brackets (otherwise, New Entry is noted).

TENTINGE / CT TOSK 2025 / TVO	THE STAND TORRESTINE (C		
SITE NAME:	Cleaving Hall moated site, Londesborough		
DESIGNATION:	Scheduled Monument	LIST ENTRY NUMBER:	1007817
CONDITION:	Extensive significant problems	TREND:	Declining
PRINCIPAL VULNERABILITY:	Arable ploughing	NEW ENTRY?:	No
OWNER TYPE:	Private	CONTACT:	Nicky Brown 01904 601985
SITE NAME:	Bowl barrow 100 metres north east of High V	Vold Farm, Market Wei	ghton
DESIGNATION:	Scheduled Monument	LIST ENTRY NUMBER:	1013672
CONDITION:	Extensive significant problems	TREND:	Declining
PRINCIPAL VULNERABILITY:	Arable ploughing	NEW ENTRY?:	No
OWNER TYPE:	Private	CONTACT:	Richard Butterfield 01904 601995
SITE NAME:	Bowl barrow 110 metres east of High Wold Fa	arm, Market Weighton	
DESIGNATION:	Scheduled Monument	LIST ENTRY NUMBER:	1012091
CONDITION:	Extensive significant problems	TREND:	Declining
PRINCIPAL VULNERABILITY:	Arable ploughing	NEW ENTRY?:	No
OWNER TYPE:	Private	CONTACT:	Richard Butterfield 01904 601995
SITE NAME:	Bowl barrow 200 metres south east of High V	Vold Farm, Market Wei	ghton
DESIGNATION:	Scheduled Monument	LIST ENTRY NUMBER:	1012092
CONDITION:	Extensive significant problems	TREND:	Declining
PRINCIPAL VULNERABILITY:	Arable ploughing	NEW ENTRY?:	No
OWNER TYPE:	Private	CONTACT:	Richard Butterfield 01904 601995
SITE NAME:	Bowl barrow 320 metres north east of High V	Vold Farm, Market Wei	ghton
DESIGNATION:	Scheduled Monument	LIST ENTRY NUMBER:	1012090
CONDITION:	Extensive significant problems	TREND:	Declining
PRINCIPAL VULNERABILITY:	Arable ploughing	NEW ENTRY?:	No
OWNER TYPE:	Private	CONTACT:	Richard Butterfield 01904 601995
SITE NAME:	Bowl barrow 400 metres south of High Wold	Farm, Market Weighton	n
DESIGNATION:	Scheduled Monument	LIST ENTRY NUMBER:	1012100
CONDITION:	Extensive significant problems	TREND:	Declining
PRINCIPAL VULNERABILITY:	Arable ploughing	NEW ENTRY?:	No
OWNER TYPE:	Private	CONTACT:	Richard Butterfield 01904 601995
SITE NAME:	Bowl barrow 450 metres north east of High V	Vold Farm, Market Wei	ghton
DESIGNATION:	Scheduled Monument	LIST ENTRY NUMBER:	1014256
CONDITION:	Extensive significant problems	TREND:	Declining
PRINCIPAL VULNERABILITY:	Arable ploughing	NEW ENTRY?:	No
OWNER TYPE:	Private	CONTACT:	Richard Butterfield 01904 601995
SITE NAME:	Bowl barrow 450 metres north of High Wold	Farm, Market Weighton	n
DESIGNATION:	Scheduled Monument	LIST ENTRY NUMBER:	1012089
CONDITION:	Extensive significant problems	TREND:	Declining
PRINCIPAL VULNERABILITY:	Arable ploughing	NEW ENTRY?:	No
OWNER TYPE:	Private	CONTACT:	Richard Butterfield 01904 601995

- Immediate risk of further rapid deterioration or loss of fabric; no
- solution agreed. Immediate risk of further rapid deterioration or loss of fabric; solution agreed but not yet
- implemented.

 C Slow decay; no solution agreed.
- D Slow decay; solution agreed but F not yet implemented.

 E Under repair or in fair to good repair, but no user identified; or under threat of vacancy with no obvious new user (applicable only to buildings capable of beneficial use) use).
 - Repair scheme in progress and (where applicable) end use or user identified; or functionally redundant buildings with new use agreed but not yet implemented.

NOTE Last year's priority category is shown in brackets (otherwise, New Entry is noted).

ABBREVIATIONS

Extensive significant problems INFAD. Declining PRESCRIPT ACTUAL STREAM PROCESS AND THE PRIVATE Private CONTACT: Richard Butterfield 01904 601995 SIX bowl barrows 300 metres north east of High Wold Farm, Market Weighton Six bowl barrows 300 metres north east of High Wold Farm, Market Weighton Sociation Six bowl barrows 300 metres north east of High Wold Farm, Market Weighton Sociation Contract: Richard Butterfield 01904 601995 Private CONTACT: Richard Butterfield 01904 601995 Six bowl barrows 450 metres south east of High Wold Farm, Market Weighton / Sancton PRESCRIPT AUGUSTALITY Private Book Private Weighton / Sancton PRESCRIPT AUGUSTALITY Private Book Pri	SITE NAME:	Bowl barrow 550 metres north of High Wold Fa	rm, Market Weighto	n
PRIVATE Arable ploughing New NINTE No Richard Butterfield 01904 601995 Size Now Name Private CONTACT: Richard Butterfield 01904 601995 Size Now Name Size devided Monument Itel NINTE Name Declining Private Deciding New COTTERS CONTROL Deciding New COTTERS No Richard Butterfield 01904 601995 STENANC Four bowl barrows 450 metres south east of High Wold Farm, Market Weighton / Sancton Beschall Vollage Monument CONTROL Richard Butterfield 01904 601995 STENANC Four bowl barrows 450 metres south east of High Wold Farm, Market Weighton / Sancton Beschall Vollage Monument Island Name Deciding Private CONTROL Richard Butterfield 01904 601995 STENANC Four bowl barrows 450 metres south east of High Wold Farm, Market Weighton / Sancton Beschall Vollage Monument Island Name Deciding Private CONTROL Richard Butterfield 01904 601995 STENANC Four Bowl barrows 450 metres south east of Watermanhole Reservoir, Millington CONTROL Private CONTROL Richard Butterfield 01904 601995 STENANC Scheduled Monument Island Name Control Richard Butterfield 01904 601995 STENANC Private CONTROL Richard Scheduled Monument CONTROL Richard Butterfield 01904 601985 STENANC Scheduled Monument CONTROL Richard Butterfield 01904 601995 STENANC Scheduled Monument Scheduled Monum	DESIGNATION:	Scheduled Monument	LIST ENTRY NUMBER:	1012088
Private Six bowl barrows 300 metres north east of High Wold Farm, Market Weighton DESCRIPTION Scheduled Monument UST DESCRIPTION Scheduled Monument UST DESCRIPTION DESCRIPTION DESCRIPTION DESCRIPTION DESCRIPTION DESCRIPTION Private CONTACT: Richard Butterfield 01904 601995 DETERMINE DESCRIPTION DESCRIPTIO	CONDITION:	Extensive significant problems	TREND:	Declining
Six bowl barrows 300 metres north east of High Wold Farm, Market Weighton PRESCRAFICINE Scheduled Monument Extensive significant problems Arable ploughing NEW DITTIVE Fruitze Four bowles frire Four bowl barrows 450 metres south east of High Wold Farm, Market Weighton / Sancton Scheduled Monument EXTENSIVE Scheduled Monument EXTENSIVE Scheduled Monument EXTENSIVE NUMBERS Fruitze Fruit	PRINCIPAL VULNERABILITY:	Arable ploughing	NEW ENTRY?:	No
Scheduled Monument UST ENTRY NUMBER: 100750	OWNER TYPE:	Private	CONTACT:	Richard Butterfield 01904 601995
Extensive significant problems TRING: Declining NEW STRY: No CONTACT: Richard Butterfield 01904 601995 SITE NAME Four bowl barrows 450 metres south east of High Wold Farm, Market Weighton / Sancton COSGIONATION: Scheduled Monument UST DITTY NAMED: Declining COSGIONATION: Scheduled Monument UST DITTY NAMED: 1012103 COSGIONATION: Scheduled Monument UST DITTY NAMED: 1012103 COSGIONATION: Arable ploughing NEW DITTY: No CONTACT: Richard Butterfield 01904 601995 SITE NAME Bowl barrow 340 metres south east of Watermanhole Reservoir, Millington COSGIONATION: Scheduled Monument UST DITTY NAMED: 1013865 COSGIONATION: Scheduled Monument UST DITTY NAMED: 1013865 COSGIONATION: Scheduled Monument UST DITTY NAMED: 1013865 COSGIONATION: Scheduled Monument UST DITTY NAMED: No CONNECTIFY: NO	SITE NAME:	Six bowl barrows 300 metres north east of High	Wold Farm, Market	Weighton
REPRICIPAL VILLEMANDELLTY: Arable ploughing Private CONTACT: Richard Butterfield 01904 601995 SITE NAME: Four bowl barrows 450 metres south east of High Wold Farm, Market Scheduled Monument LIST DRIVEN AURIENAMELY: Scheduled Monument Extensive significant problems Private CONTACT: Richard Butterfield 01904 601995 SITE NAME: Bowl barrow 340 metres south east of Watermanhole Reservoir, Millington DESIGNATION: Scheduled Monument LIST DRIVEN AURIENAMELY: Private Bowl barrow 340 metres south east of Watermanhole Reservoir, Millington DESIGNATION: Scheduled Monument LIST DRIVEN AURIENAMELY: Arable ploughing New ENTERY: Private CONTACT: Richard Butterfield 01904 601995 STE NAME: Bowl barrow 340 metres south east of Watermanhole Reservoir, Millington DESIGNATION: Scheduled Monument LIST DRIVEN AURIENCE: Private CONTACT: Nicky Brown 01904 601985 STE NAME: Dane's Graves, Nafferton / Kilham DESIGNATION: Scheduled Monument LIST DRIVEN AURIENCE: No Declining PRIVATE: No DOWNEX TYPE: No DOWNEX TYPE: Private CONTACT: Richard Butterfield 01904 601995 STE NAME: Private CONTACT: Richard Butterfield 01904 601995 STE NAME: Five round barrows 750 metres south east of Newbald Lodge, Newbald DESIGNATION: Scheduled Monument LIST DRIVEN AURIENCE: Private CONTACT: Richard Butterfield 01904 601995 STE NAME: Five round barrows 750 metres south east of Newbald Lodge, Newbald DESIGNATION: Scheduled Monument LIST DRIVEN AURIENCE: No DOWNEX TYPE: Private CONTACT: Richard Butterfield 01904 601995 STE NAME: Round barrow 400 metres south west of Newbald Lodge, Newbald DESIGNATION: Scheduled Monument LIST DRIVEN AURIENCE: No DOWNEX TYPE: Private CONTACT: Richard Butterfield 01904 601995 STE NAME: ROUND BARROWS AURIENCE: No DOWNEX TYPE: Private CONTACT: Richard Butterfield 01904 601995 STE NAME: ROUND BARROWS AURIENCE: No DEClining REMICIPAL VALUENAMENT: No DECLINED: DECLINED: ROUND BARROWS AURIENCE: ROUND BARROWS AURIENCE: ROUND BARROWS AURIENCE:	DESIGNATION:	Scheduled Monument	LIST ENTRY NUMBER:	1007501
Devine Titre: Private Four bowl barrows 450 metres south east of High Wold Farm, Market Weighton / Sancton DESIGNATION: Scheduled Monument UST ENTRY NUMBER: 1012103 Declining PRENCIPAL VOLNEMBULTY: Arable ploughing New BRITKY: No DOWNER TITRE: Private Bowl barrow 340 metres south east of Watermanhole Reservoir, Millington DESIGNATION: Scheduled Monument UST ENTRY NUMBER: DISSIGNATION: DESIGNATION: DESIGNATIO	CONDITION:	Extensive significant problems	TREND:	Declining
Four bowl barrows 450 metres south east of High Wold Farm, Market Weighton / Sancton Scheduled Monument Extensive significant problems Extensive significan	PRINCIPAL VULNERABILITY:	Arable ploughing	NEW ENTRY?:	No
ESTENANTION: Scheduled Monument LET INTRY NUMBER: 1012103 PREMICINAL VULNERABILITY: Arable ploughing NEW ENTRY: No OWNER TYPE: Private CONTACT: Richard Butterfield 01904 601995 STENAME: Bowl barrow 340 metres south east of Watermanhole Reservoir, Millington DESIGNATION: Scheduled Monument LET ENTRY NUMBER: 1013865 CONDITION: Extensive significant problems TIBLE: Declining PRINCIPLE VULNERABILITY: Arable ploughing NEW ENTRY: No OWNER TYPE: Private CONTACT: Nicky Brown 01904 601985 STENAME: Dane's Graves, Nafferton / Kilham DESIGNATION: Scheduled Monument LET ENTRY NUMBER: 1005230 CONDITION: Generally unsatisfactory with major localised problems PREMICIPLE VULNERABILITY: Dumping DENINGER TYPE: Private CONTACT: Richard Butterfield 01904 601995 STENAME: Private CONTACT: Richard Butterfield 01904 601995 STENAME: Five round barrows 750 metres south east of Newbald Lodge, Newbald DESIGNATION: Scheduled Monument LET ENTRY NUMBER: 1007325 STENAME: Five round barrows 750 metres south east of Newbald Lodge, Newbald DESIGNATION: Scheduled Monument LET ENTRY NUMBER: 1007325 STENAME: Five round barrows 750 metres south east of Newbald Lodge, Newbald DESIGNATION: Scheduled Monument LET ENTRY NUMBER: 1007325 STENAME: RICHARD VALUERRABILITY: Arable ploughing NEW ENTRY: No DOWNER TYPE: Private CONTACT: Richard Butterfield 01904 601995 STENAME: Round barrow 400 metres south west of Newbald Lodge, Newbald DESIGNATION: Scheduled Monument LET ENTRY NUMBER: 1011654 DESIGNATION: Scheduled Monument LET ENTRY NUMBER: 1007323 DESIGNATION: Scheduled M	OWNER TYPE:	Private	CONTACT:	Richard Butterfield 01904 601995
Extensive significant problems TREND: Declining RERNOLPAL VULNERABILITY: Arable ploughing NEW ENTRY: No DOWNER TYPE: Private CONTACT: Richard Butterfield 01904 601995 BITE NAME: Bowl barrow 340 metres south east of Watermanhole Reservoir, Millington DESIGNATION: Scheduled Monument UST ENTRY NUMBER: 1013865 CONDITION: Extensive significant problems TREND: Declining PRENCIPAL VULNERABILITY: Arable ploughing NEW ENTRY: No DENOMBER TYPE: Private CONTACT: Nicky Brown 01904 601985 STE NAME: Dane's Graves, Nafferton / Kilham DESIGNATION: Scheduled Monument UST ENTRY NUMBER: 1005230 Generally unsatisfactory with major localised problems PRENCIPAL VULNERABILITY: Dumping NEW ENTRY: No DOWNER TYPE: Private CONTACT: Richard Butterfield 01904 601995 BITE NAME: Five round barrows 750 metres south east of Newbald Lodge, Newbald DESIGNATION: Scheduled Monument UST ENTRY NUMBER: 1007325 DECIDION: Extensive significant problems TREND: Declining PRENCIPAL VULNERABILITY: Arable ploughing NEW ENTRY: No DOWNER TYPE: Private CONTACT: Richard Butterfield 01904 601995 DESIGNATION: Scheduled Monument UST ENTRY NUMBER: 1011654 DESIGNATION: Scheduled Monument UST ENTR	SITE NAME:	Four bowl barrows 450 metres south east of Hig	gh Wold Farm, Marke	et Weighton / Sancton
NEW ENTRY: No OWNER TYPE: Private 2001 Acade ploughing NEW ENTRY: No STERMANE: Bowl barrow 340 metres south east of Watermanhole Reservoir, Millington DESIGNATION: Scheduled Monument UST ENTRY NUMBER: 1013865 CONDITION: Extensive significant problems TEBND: Declining Private CONTACT: Nicky Brown 01904 601985 STERMANE: Private CONTACT: Nicky Brown 01904 601985 STERMANE: Dane's Graves, Nafferton / Kilham DESIGNATION: Scheduled Monument UST ENTRY NUMBER: 1005230 CONNEIT TYPE: Dane's Graves, Nafferton / Kilham DESIGNATION: Scheduled Monument UST ENTRY NUMBER: 1005230 CONDITION: Generally unsatisfactory with major localised problems PRIVATE CONTACT: Richard Butterfield 01904 601995 STERMANE: Dumping NEW ENTRY: NUMBER: 1007325 STERMANE: Five round barrows 750 metres south east of Newbald Lodge, Newbald DESIGNATION: Scheduled Monument UST ENTRY NUMBER: 1007325 STERMANE: Five round barrows 750 metres south east of New Entry NUMBER: 1007325 STERMANE: Five round barrows 750 metres south east of New Entry NUMBER: 1007325 STERMANE: Five round barrows 750 metres south east of New Entry: No DESIGNATION: Scheduled Monument UST ENTRY NUMBER: 1007325 STERMANE: Arable ploughing NEW ENTRY: NO DESIGNATION: Scheduled Monument UST ENTRY NUMBER: 1011654 STERMANE: Round barrow 400 metres south west of Newbald Lodge, Newbald CONDITION: Extensive significant problems TERMIC: Declining PRIVATE: NO DESIGNATION: Scheduled Monument UST ENTRY NUMBER: 1011654 STERMANE: Round barrow 400 metres south east of Newbald Lodge, Newbald DESIGNATION: Scheduled Monument UST ENTRY NUMBER: 1011654 STERMANE: Round barrow 620 metres south east of Newbald Lodge, Newbald DESIGNATION: Scheduled Monument UST ENTRY NUMBER: 1011654 STERMANE: Round barrow 620 metres south east of Newbald Lodge, Newbald DESIGNATION: Scheduled Monument UST ENTRY NUMBER: 1011654 STERMANE: Round barrow 620 metres south east of Newbald Lodge, Newbald DESIGNATION: Scheduled Monument UST ENTRY NUMBER: 1011654 STERMANE: ROUND BARROWS NUMBER: 10107323 ST	DESIGNATION:	Scheduled Monument	LIST ENTRY NUMBER:	1012103
Deviner TYPE Bowl barrow 340 metres south east of Watermanhole Reservoir, Millington Scheduled Monument LIST ENTRY NUMBER: 1013865 CONDITION: Extensive significant problems TREND: Declining RRINGIPAL VULNERABUITY: Arable ploughing NEW ENTRY!: No CONTACT: Nicky Brown 01904 601985 STEINAME Dane's Graves, Nafferton / Kilham DESIGNATION: Scheduled Monument LIST ENTRY NUMBER: LIOS230 CONDITION: Generally unsatisfactory with major localised problems PRINCIPAL VULNERABUITY: Dumping NEW ENTRY!: No CONTACT: Richard Butterfield 01904 601995 STEINAME Five round barrows 750 metres south east of Newbald Lodge, Newbald Declining PRINCIPAL VULNERABUITY: CONTACT: Richard Butterfield 01904 601995 STEINAME Five round barrows 750 metres south east of Newbald Lodge, Newbald Declining PRINCIPAL VULNERABUITY: CONTACT: Richard Butterfield 01904 601995 STEINAME Five round barrows 750 metres south east of Newbald Lodge, Newbald Declining PRINCIPAL VULNERABUITY: Arable ploughing NEW ENTRY: No CONTACT: Richard Butterfield 01904 601995 STEINAME Round barrow 400 metres south west of Newbald Lodge, Newbald DESIGNATION: Scheduled Monument LIST ENTRY NUMBER: 1011654 Round barrow 400 metres south west of Newbald Lodge, Newbald DESIGNATION: Scheduled Monument LIST ENTRY NUMBER: 1011654 Round barrow 400 metres south west of Newbald Lodge, Newbald DESIGNATION: Scheduled Monument LIST ENTRY NUMBER: 1011654 Round barrow 400 metres south west of Newbald Lodge, Newbald DESIGNATION: Scheduled Monument LIST ENTRY NUMBER: 1007323 STEINAME Round barrow 620 metres south east of Newbald Lodge, Newbald DESIGNATION: Scheduled Monument LIST ENTRY NUMBER: 1007323 Declining RENDD: Decl	CONDITION:	Extensive significant problems	TREND:	Declining
Bowl barrow 340 metres south east of Watermanhole Reservoir, Millington Designation Scheduled Monument LIST ENTRY NUMBER 1013865 CONDITION: Extensive significant problems TREND: Declining PRINCIPLA VALNERABILITY: Arable ploughing NIWLINITRY: No Nicky Brown 01904 601985 SITE NAME: Dane's Graves, Nafferton / Kilham DISSIGNATION: Scheduled Monument CONDITION: Generally unsatisfactory with major localised problems PRINCIPLA VALNERABILITY: Dumping NEW ENTRY: No DUMPING Private DISSIGNATION: CONTACT: Richard Butterfield 01904 601995 SITE NAME: Five round barrows 750 metres south east of Newbald Lodge, Newbald DESIGNATION: Scheduled Monument LIST ENTRY NUMBER: 1007325 CONDITION: Extensive significant problems RRINCIPLA VALNERABILITY: Arable ploughing NEW ENTRY: No Declining RRINCIPLA VALNERABILITY: Arable ploughing NEW ENTRY: No DESIGNATION: Scheduled Monument LIST ENTRY NUMBER: 1011654 CONTACT: Richard Butterfield 01904 601995 SITE NAME: Round barrow 400 metres south west of Newbald Lodge, Newbald DESIGNATION: Scheduled Monument LIST ENTRY NUMBER: 1011654 CONTACT: Richard Butterfield 01904 601995 SITE NAME: Round barrow 400 metres south west of Newbald Lodge, Newbald DESIGNATION: Scheduled Monument LIST ENTRY NUMBER: 1011654 CONDITION: Extensive significant problems RRINCIPLA VALNERABILITY: No DESIGNATION: Scheduled Monument LIST ENTRY NUMBER: 101654 CONDITION: Extensive significant problems RRINCIPLA VALNERABILITY: No DESIGNATION: Scheduled Monument LIST ENTRY NUMBER: 1007323 STENAME: ROUND BARROW 620 metres south east of Newbald Lodge, Newbald DESIGNATION: Scheduled Monument LIST ENTRY NUMBER: 1007323 DECINITION: Extensive significant problems RRINCIPLA VALINIERABILITY: Arable ploughing NEW ENTRY: NO Declining RRINCIPLA VALINIERABILITY: Arable ploughing NEW ENTRY: NO Declining RRINCIPLA VALINIERABILITY: Arable ploughing NEW ENTRY: NO Declining	PRINCIPAL VULNERABILITY:	Arable ploughing	NEW ENTRY?:	No
DESIGNATION: Scheduled Monument UST ENTRY NUMBER: Declining RRINGIPAL VULNERABILITY: Arable ploughing NEW ENTRY: No DOWNER TYPE: Private CONTACT: Nicky Brown 01904 601985 SITE NAME: Dane's Graves, Nafferton / Kilham DESIGNATION: Scheduled Monument UST ENTRY NUMBER: 1005230 CONDITION: Generally unsatisfactory with major localised problems PRINCIPAL VULNERABILITY: Dumping NEW ENTRY: No OWNER TYPE: Private CONTACT: Richard Butterfield 01904 601995 SITE NAME: Five round barrows 750 metres south east of Newbald Lodge, Newbald DESIGNATION: Scheduled Monument UST ENTRY NUMBER: 1007325 SITE NAME: Five round barrows 750 metres south east of Newbald Lodge, Newbald DESIGNATION: Scheduled Monument UST ENTRY NUMBER: 1007325 SITE NAME: Five round barrows 750 metres south east of Newbald Lodge, Newbald DESIGNATION: Scheduled Monument UST ENTRY NUMBER: 1007325 SITE NAME: Private CONTACT: Richard Butterfield 01904 601995 SITE NAME: Round barrow 400 metres south west of Newbald Lodge, Newbald DESIGNATION: Scheduled Monument UST ENTRY NUMBER: 1011654 DESIGNATION: Scheduled Monument UST ENTRY NUMBER: 1011654 DESIGNATION: Scheduled Monument UST ENTRY NUMBER: 1011654 DESIGNATION: Scheduled Monument UST ENTRY NUMBER: No DOWNER TYPE: Private CONTACT: Richard Butterfield 01904 601995 SITE NAME: Round barrow 400 metres south west of Newbald Lodge, Newbald DESIGNATION: Scheduled Monument UST ENTRY NUMBER: 1011654 DESIGNATION: Scheduled Monument UST ENTRY NUMBER: 1007323 SITE NAME: Round barrow 620 metres south east of Newbald Lodge, Newbald DESIGNATION: Scheduled Monument UST ENTRY NUMBER: 1007323	OWNER TYPE:	Private	CONTACT:	Richard Butterfield 01904 601995
Extensive significant problems Private Private	SITE NAME:	Bowl barrow 340 metres south east of Waterma	nhole Reservoir, Mill	lington
PRINCIPAL VULNERABILITY: Arable ploughing NEW ENTRYP: No OWNER TYPE: Private CONTACT: Nicky Brown 01904 601985 SETE NAME: Dane's Graves, Nafferton / Kilham DESIGNATION: Scheduled Monument LIST ENTRY NUMBER: 1005230 Generally unsatisfactory with major localised problems PRINCIPAL VULNERABILITY: Dumping NEW ENTRYP: No OWNER TYPE: Private CONTACT: Richard Butterfield 01904 601995 SETE NAME: Five round barrows 750 metres south east of Newbald Lodge, Newbald DESIGNATION: Scheduled Monument LIST ENTRY NUMBER: 1007325 CONDITION: Extensive significant problems TREND: Declining PRINCIPAL VULNERABILITY: Arable ploughing NEW ENTRYP: No OWNER TYPE: Round barrow 400 metres south west of Newbald Lodge, Newbald DESIGNATION: Scheduled Monument LIST ENTRY NUMBER: 1011654 EXTENAME: Round barrow 400 metres south west of Newbald Lodge, Newbald DESIGNATION: Scheduled Monument LIST ENTRY NUMBER: 1011654 Extensive significant problems TREND: Declining PRINCIPAL VULNERABILITY: No OWNER TYPE: Private CONTACT: Richard Butterfield 01904 601995 SETE NAME: Round barrow 400 metres south west of Newbald Lodge, Newbald CONDITION: Extensive significant problems TREND: Declining PRINCIPAL VULNERABILITY: No OWNER TYPE: Private CONTACT: Richard Butterfield 01904 601995 SETE NAME: Round barrow 620 metres south east of Newbald Lodge, Newbald DESIGNATION: Scheduled Monument LIST ENTRY NUMBER: 1007323 CONDITION: Extensive significant problems TREND: Declining PRINCIPAL VULNERABILITY: Arable ploughing NEW ENTRYP: No	DESIGNATION:	Scheduled Monument	LIST ENTRY NUMBER:	1013865
OWNER TYPE: Private Dane's Graves, Nafferton / Kilham DESIGNATION: Scheduled Monument DESIGNATION: Scheduled Monument DESIGNATION: Generally unsatisfactory with major localised problems PRINCIPAL VULNERABILITY: Dumping NEW ENTRY: Private Designation: Scheduled Monument DESIGNATION: DESIGNATION: DESIGNATION: Scheduled Monument DESIGNATION: Scheduled Monument DESIGNATION: DESIGNATION: DESIGNATION: Scheduled Monument DESIGNATION: DESIGNATION	CONDITION:	Extensive significant problems	TREND:	Declining
Dane's Graves, Nafferton / Kilham DESIGNATION: Scheduled Monument LIST ENTRY NUMBER: 1005230 CONDITION: Generally unsatisfactory with major localised problems PRINCIPAL VULNERABILITY: Dumping NEW ENTRYP: No OWNER TYPE: Private CONTACT: Richard Butterfield 01904 601995 SITE NAME: Five round barrows 750 metres south east of Newbald Lodge, Newbald DESIGNATION: Scheduled Monument LIST ENTRY NUMBER: 1007325 CONDITION: Extensive significant problems TREND: Declining PRINCIPAL VULNERABILITY: No OWNER TYPE: Private CONTACT: Richard Butterfield 01904 601995 SITE NAME: Round barrow 400 metres south west of Newbald Lodge, Newbald DESIGNATION: Scheduled Monument LIST ENTRY NUMBER: 1011654 CONTACT: Richard Butterfield 01904 601995 SITE NAME: Round barrow 400 metres south west of Newbald Lodge, Newbald DESIGNATION: Scheduled Monument LIST ENTRY NUMBER: 1011654 CONDITION: Extensive significant problems TREND: Declining PRINCIPAL VULNERABILITY: No OWNER TYPE: Private CONTACT: Richard Butterfield 01904 601995 SITE NAME: Round barrow 620 metres south east of Newbald Lodge, Newbald DESIGNATION: Scheduled Monument LIST ENTRY NUMBER: 1007323 SITE NAME: Round barrow 620 metres south east of Newbald Lodge, Newbald DESIGNATION: Scheduled Monument LIST ENTRY NUMBER: 1007323 CONDITION: Extensive significant problems TREND: Declining PRINCIPAL VULNERABILITY: No DECLINING REMENTERY: No Declining PRINCIPAL VULNERABILITY: Arable ploughing NEW ENTRYP: No Declining PRINCIPAL VULNERABILITY: Arable ploughing NEW ENTRYP: No Declining	PRINCIPAL VULNERABILITY:	Arable ploughing	NEW ENTRY?:	No
DESIGNATION: Scheduled Monument LIST ENTRY NUMBER: 1005230 CONDITION: Generally unsatisfactory with major localised problems PRINCIPAL VULNERABILITY: Dumping NEW ENTRYP: No OWNER TYPE: Private CONTACT: Richard Butterfield 01904 601995 SETE NAME: Five round barrows 750 metres south east of Newbald Lodge, Newbald DESIGNATION: Scheduled Monument LIST ENTRY NUMBER: 1007325 CONDITION: Extensive significant problems REND: Declining PRINCIPAL VULNERABILITY: Arable ploughing Private Round barrow 400 metres south west of Newbald Lodge, Newbald DESIGNATION: Scheduled Monument LIST ENTRY NUMBER: 1011654 CONTACT: Richard Butterfield 01904 601995 SETE NAME: Round barrow 400 metres south west of Newbald Lodge, Newbald DESIGNATION: Scheduled Monument LIST ENTRY NUMBER: 1011654 CONDITION: Extensive significant problems TREND: Declining PRINCIPAL VULNERABILITY: Arable ploughing NEW ENTRYP: No OWNER TYPE: Private Round barrow 620 metres south east of Newbald Lodge, Newbald DESIGNATION: Scheduled Monument LIST ENTRY NUMBER: 1007323 EXTE NAME: Round barrow 620 metres south east of Newbald Lodge, Newbald DESIGNATION: Scheduled Monument LIST ENTRY NUMBER: 1007323 EXTENDED: Declining REND: Declining PRINCIPAL VULNERABILITY: Arable ploughing REND: Declining	OWNER TYPE:	Private	CONTACT:	Nicky Brown 01904 601985
Generally unsatisfactory with major localised problems REND: Declining REND: No Declining Declining REND: No Declining Declining REND: Richard Butterfield 01904 601995 RETE NAME: Five round barrows 750 metres south east of Newbald Lodge, Newbald DESIGNATION: Scheduled Monument LIST ENTRY NUMBER: 1007325 CONDITION: Extensive significant problems REND: Declining REND: Declining REND: No OWNER TYPE: No OWNER TYPE: Private CONTACT: Richard Butterfield 01904 601995 RETE NAME: Round barrow 400 metres south west of Newbald Lodge, Newbald DESIGNATION: Scheduled Monument LIST ENTRY NUMBER: 1011654 CONDITION: Extensive significant problems REND: Declining REND: Declining REND: No OWNER TYPE: No OWNER TYPE: No OWNER TYPE: Private CONTACT: Richard Butterfield 01904 601995 SETE NAME: Round barrow 620 metres south east of Newbald Lodge, Newbald DESIGNATION: Scheduled Monument LIST ENTRY: No OWNER TYPE: Private Round barrow 620 metres south east of Newbald Lodge, Newbald DESIGNATION: Scheduled Monument LIST ENTRY NUMBER: 1007323 CONDITION: Extensive significant problems REND: Declining	SITE NAME:	Dane's Graves, Nafferton / Kilham		
PRINCIPAL VULNERABILITY: Dumping NEW ENTRYY: No OWNER TYPE: Private CONTACT: Richard Butterfield 01904 601995 SITE NAME: Five round barrows 750 metres south east of Newbald Lodge, Newbald DESIGNATION: Scheduled Monument LIST ENTRY NUMBER: 1007325 CONDITION: Extensive significant problems TREND: Declining PRINCIPAL VULNERABILITY: Arable ploughing NEW ENTRYY: No OWNER TYPE: Private CONTACT: Richard Butterfield 01904 601995 SITE NAME: Round barrow 400 metres south west of Newbald Lodge, Newbald DESIGNATION: Scheduled Monument LIST ENTRY NUMBER: 1011654 CONDITION: Extensive significant problems TREND: Declining PRINCIPAL VULNERABILITY: Arable ploughing NEW ENTRYY: No OWNER TYPE: Private CONTACT: Richard Butterfield 01904 601995 SITE NAME: Round barrow 620 metres south east of Newbald Lodge, Newbald DESIGNATION: Scheduled Monument LIST ENTRY NUMBER: 1007323 SITE NAME: Round barrow 620 metres south east of Newbald Lodge, Newbald DESIGNATION: Scheduled Monument LIST ENTRY NUMBER: 1007323 CONDITION: Extensive significant problems TREND: Declining PRINCIPAL VULNERABILITY: Arable ploughing NEW ENTRYY: No PRINCIPAL VULNERABILITY: Arable ploughing NEW ENTRYY: NO Declining PRINCIPAL VULNERABILITY: Arable ploughing NEW ENTRYY: NO	DESIGNATION:	Scheduled Monument	LIST ENTRY NUMBER:	1005230
OWNER TYPE: Private CONTACT: Richard Butterfield 01904 601995 SITE NAME: Five round barrows 750 metres south east of Newbald Lodge, Newbald DESIGNATION: Scheduled Monument LIST ENTRY NUMBER: 1007325 CONDITION: Extensive significant problems TREND: Declining PRINCIPAL VULNERABILITY: Arable ploughing NEW ENTRY?: No OWNER TYPE: Private CONTACT: Richard Butterfield 01904 601995 SITE NAME: Round barrow 400 metres south west of Newbald Lodge, Newbald DESIGNATION: Scheduled Monument LIST ENTRY NUMBER: 1011654 CONDITION: Extensive significant problems TREND: Declining PRINCIPAL VULNERABILITY: Arable ploughing NEW ENTRY?: No OWNER TYPE: Private CONTACT: Richard Butterfield 01904 601995 SITE NAME: Round barrow 620 metres south east of Newbald Lodge, Newbald DESIGNATION: Scheduled Monument LIST ENTRY NUMBER: 1007323 CONDITION: Extensive significant problems TREND: Declining PRINCIPAL VULNERABILITY: Arable ploughing NEW ENTRY?: No DESIGNATION: Scheduled Monument LIST ENTRY NUMBER: 1007323 CONDITION: Extensive significant problems TREND: Declining PRINCIPAL VULNERABILITY: Arable ploughing NEW ENTRY?: No	CONDITION:		TREND:	Declining
Five round barrows 750 metres south east of Newbald Lodge, Newbald DESIGNATION: Scheduled Monument LIST ENTRY NUMBER: 1007325 CONDITION: Extensive significant problems TREND: Declining PRINCIPAL VULNERABILITY: Arable ploughing NEW ENTRY): No OWNER TYPE: Round barrow 400 metres south west of Newbald Lodge, Newbald DESIGNATION: Scheduled Monument LIST ENTRY NUMBER: 1011654 CONDITION: Extensive significant problems TREND: Declining PRINCIPAL VULNERABILITY: Arable ploughing NEW ENTRY): No OWNER TYPE: Private CONTACT: Richard Butterfield 01904 601995 SITE NAME: Round barrow 620 metres south west of Newbald Lodge, Newbald DESIGNATION: Scheduled Monument LIST ENTRY NUMBER: 1017654 CONTACT: Richard Butterfield 01904 601995 SITE NAME: Round barrow 620 metres south east of Newbald Lodge, Newbald DESIGNATION: Scheduled Monument LIST ENTRY NUMBER: 1007323 CONDITION: Extensive significant problems TREND: Declining PRINCIPAL VULNERABILITY: Arable ploughing NEW ENTRY): No	PRINCIPAL VULNERABILITY:	Dumping	NEW ENTRY?:	No
DESIGNATION: Scheduled Monument LIST ENTRY NUMBER: 1007325 CONDITION: Extensive significant problems TREND: Declining PRINCIPAL VULNERABILITY: Arable ploughing NEW ENTRY?: No OWNER TYPE: Private CONTACT: Richard Butterfield 01904 601995 SITE NAME: Round barrow 400 metres south west of Newbald Lodge, Newbald DESIGNATION: Scheduled Monument LIST ENTRY NUMBER: 1011654 CONDITION: Extensive significant problems TREND: Declining PRINCIPAL VULNERABILITY: Arable ploughing NEW ENTRY?: No OWNER TYPE: Private CONTACT: Richard Butterfield 01904 601995 SITE NAME: Round barrow 620 metres south east of Newbald Lodge, Newbald DESIGNATION: Scheduled Monument LIST ENTRY NUMBER: 1007323 CONDITION: Extensive significant problems TREND: Declining PRINCIPAL VULNERABILITY: Arable ploughing NEW ENTRY?: No CONDITION: Scheduled Monument LIST ENTRY NUMBER: 1007323 CONDITION: Extensive significant problems TREND: Declining PRINCIPAL VULNERABILITY: Arable ploughing NEW ENTRY?: No	OWNER TYPE:	Private	CONTACT:	Richard Butterfield 01904 601995
Extensive significant problems TREND: Declining PRINCIPAL VULNERABILITY: Arable ploughing NEW ENTRY?: No CONTACT: Richard Butterfield 01904 601995 SITE NAME: Round barrow 400 metres south west of Newbald Lodge, Newbald DESIGNATION: Scheduled Monument LIST ENTRY NUMBER: 1011654 CONDITION: Extensive significant problems TREND: Declining PRINCIPAL VULNERABILITY: Arable ploughing NEW ENTRY?: No CONTACT: Richard Butterfield 01904 601995 SITE NAME: Round barrow 620 metres south east of Newbald Lodge, Newbald DESIGNATION: Scheduled Monument LIST ENTRY NUMBER: 1007323 CONDITION: Scheduled Monument LIST ENTRY NUMBER: 1007323 CONDITION: Extensive significant problems TREND: Declining PRINCIPAL VULNERABILITY: Arable ploughing NEW ENTRY?: No	SITE NAME:	Five round barrows 750 metres south east of Ne	ewbald Lodge, Newba	ald
PRINCIPAL VULNERABILITY: Arable ploughing NEW ENTRY?: No OWNER TYPE: Private CONTACT: Richard Butterfield 01904 601995 SITE NAME: Round barrow 400 metres south west of Newbald Lodge, Newbald DESIGNATION: Scheduled Monument LIST ENTRY NUMBER: 1011654 CONDITION: Extensive significant problems TREND: Declining PRINCIPAL VULNERABILITY: Arable ploughing NEW ENTRY?: No OWNER TYPE: Private CONTACT: Richard Butterfield 01904 601995 SITE NAME: Round barrow 620 metres south east of Newbald Lodge, Newbald DESIGNATION: Scheduled Monument LIST ENTRY NUMBER: 1007323 CONDITION: Extensive significant problems TREND: Declining PRINCIPAL VULNERABILITY: Arable ploughing NEW ENTRY?: No	DESIGNATION:	Scheduled Monument	LIST ENTRY NUMBER:	1007325
OWNER TYPE: Private CONTACT: Richard Butterfield 01904 601995 SITE NAME: Round barrow 400 metres south west of Newbald Lodge, Newbald DESIGNATION: Scheduled Monument LIST ENTRY NUMBER: 1011654 CONDITION: Extensive significant problems TREND: Declining PRINCIPAL VULNERABILITY: Arable ploughing NEW ENTRY?: No OWNER TYPE: Private CONTACT: Richard Butterfield 01904 601995 SITE NAME: Round barrow 620 metres south east of Newbald Lodge, Newbald DESIGNATION: Scheduled Monument LIST ENTRY NUMBER: 1007323 CONDITION: Extensive significant problems TREND: Declining PRINCIPAL VULNERABILITY: Arable ploughing NEW ENTRY?: No	CONDITION:	Extensive significant problems	TREND:	Declining
Round barrow 400 metres south west of Newbald Lodge, Newbald DESIGNATION: Scheduled Monument LIST ENTRY NUMBER: 1011654 CONDITION: Extensive significant problems TREND: Declining PRINCIPAL VULNERABILITY: Arable ploughing NEW ENTRY?: No OWNER TYPE: Private CONTACT: Richard Butterfield 01904 601995 SITE NAME: Round barrow 620 metres south east of Newbald Lodge, Newbald DESIGNATION: Scheduled Monument LIST ENTRY NUMBER: 1007323 CONDITION: Extensive significant problems TREND: Declining PRINCIPAL VULNERABILITY: Arable ploughing NEW ENTRY?: No	PRINCIPAL VULNERABILITY:	Arable ploughing	NEW ENTRY?:	No
DESIGNATION: Scheduled Monument LIST ENTRY NUMBER: 1011654 CONDITION: Extensive significant problems TREND: Declining NEW ENTRY?: No OWNER TYPE: Private CONTACT: Richard Butterfield 01904 601995 SITE NAME: Round barrow 620 metres south east of Newbald Lodge, Newbald DESIGNATION: Scheduled Monument LIST ENTRY NUMBER: 1007323 CONDITION: Extensive significant problems TREND: Declining PRINCIPAL VULNERABILITY: Arable ploughing NEW ENTRY?: No	OWNER TYPE:	Private	CONTACT:	Richard Butterfield 01904 601995
Extensive significant problems TREND: Declining NEW ENTRY?: No OWNER TYPE: Private Round barrow 620 metres south east of Newbald Lodge, Newbald DESIGNATION: Scheduled Monument Extensive significant problems TREND: Declining No Richard Butterfield 01904 601995 LIST ENTRY NUMBER: 1007323 CONDITION: Extensive significant problems TREND: Declining No	SITE NAME:	Round barrow 400 metres south west of Newba	ld Lodge, Newbald	
PRINCIPAL VULNERABILITY: Arable ploughing NEW ENTRY?: No OWNER TYPE: Private CONTACT: Richard Butterfield 01904 601995 SITE NAME: Round barrow 620 metres south east of Newbald Lodge, Newbald DESIGNATION: Scheduled Monument LIST ENTRY NUMBER: 1007323 CONDITION: Extensive significant problems TREND: Declining PRINCIPAL VULNERABILITY: Arable ploughing NEW ENTRY?: No	DESIGNATION:	Scheduled Monument	LIST ENTRY NUMBER:	1011654
Private CONTACT: Richard Butterfield 01904 601995 Round barrow 620 metres south east of Newbald Lodge, Newbald DESIGNATION: Scheduled Monument LIST ENTRY NUMBER: 1007323 CONDITION: Extensive significant problems TREND: Declining PRINCIPAL VULNERABILITY: Arable ploughing NEW ENTRY?: No	CONDITION:	Extensive significant problems	TREND:	Declining
Round barrow 620 metres south east of Newbald Lodge, Newbald DESIGNATION: Scheduled Monument LIST ENTRY NUMBER: 1007323 CONDITION: Extensive significant problems TREND: Declining PRINCIPAL VULNERABILITY: Arable ploughing NEW ENTRY?: No	PRINCIPAL VULNERABILITY:	Arable ploughing	NEW ENTRY?:	No
DESIGNATION: Scheduled Monument LIST ENTRY NUMBER: 1007323 CONDITION: Extensive significant problems TREND: Declining PRINCIPAL VULNERABILITY: Arable ploughing NEW ENTRY?: No	OWNER TYPE:	Private	CONTACT:	Richard Butterfield 01904 601995
CONDITION: Extensive significant problems TREND: Declining PRINCIPAL VULNERABILITY: Arable ploughing NEW ENTRY?: No	SITE NAME:	Round barrow 620 metres south east of Newbal	d Lodge, Newbald	
PRINCIPAL VULNERABILITY: Arable ploughing NEW ENTRY?: No	DESIGNATION:	Scheduled Monument	LIST ENTRY NUMBER:	1007323
1 5 5	CONDITION:	Extensive significant problems	TREND:	Declining
OWNER TYPE: Private CONTACT: Richard Butterfield 01904 601995	PRINCIPAL VULNERABILITY:	Arable ploughing	NEW ENTRY?:	No
	OWNER TYPE:	Private	CONTACT:	Richard Butterfield 01904 601995

- Immediate risk of further rapid deterioration or loss of fabric; no
- solution agreed. Immediate risk of further rapid deterioration or loss of fabric; solution agreed but not yet
- implemented.

 C Slow decay; no solution agreed.
- D Slow decay; solution agreed but F not yet implemented.

 E Under repair or in fair to good repair, but no user identified; or under threat of vacancy with no obvious new user (applicable only to buildings capable of beneficial use) use).
 - Repair scheme in progress and (where applicable) end use or user identified; or functionally redundant buildings with new use agreed but not yet implemented.

NOTE Last year's priority category is shown in brackets (otherwise, New Entry is noted).

ABBREVIATIONS

	KITTE OF AND TORKSTINE (DA)		
SITE NAME:	Round barrow 700 metres north east of Littlewoo	d Lodge, Newbald	
DESIGNATION:	Scheduled Monument	LIST ENTRY NUMBER:	1007353
CONDITION:	Extensive significant problems	TREND:	Declining
PRINCIPAL VULNERABILITY:	Arable ploughing	NEW ENTRY?:	No
OWNER TYPE:	Private	CONTACT:	Richard Butterfield 01904 601995
SITE NAME:	Paull Point Battery, coastal artillery battery and Sul	omarine Mining Esta	ablishment, Paull
DESIGNATION:	Scheduled Monument, LB grade II, part in CA	LIST ENTRY NUMBER:	1020425
CONDITION:	Generally unsatisfactory with major localised problems	TREND:	Declining
PRINCIPAL VULNERABILITY:	Coastal erosion	NEW ENTRY?:	No
OWNER TYPE:	Private	CONTACT:	Giles Proctor 01904 601981
SITE NAME:	Roman villa site, Rudston		
DESIGNATION:	Scheduled Monument	LIST ENTRY NUMBER:	1005222
CONDITION:	Extensive significant problems	TREND:	Declining
PRINCIPAL VULNERABILITY:	Arable ploughing	NEW ENTRY?:	No
OWNER TYPE:	Private	CONTACT:	Richard Butterfield 01904 601995
SITE NAME:	Rudston Beacon and round barrows to east, Rudst	con	
DESIGNATION:	Scheduled Monument	LIST ENTRY NUMBER:	1005231
CONDITION:	Extensive significant problems	TREND:	Declining
PRINCIPAL VULNERABILITY:	Arable ploughing	NEW ENTRY?:	No
OWNER TYPE:	Private	CONTACT:	Richard Butterfield 01904 601995
SITE NAME:	Round barrow 550 metres south west of Hesslesk	ew, Sancton	
DESIGNATION:	Scheduled Monument	LIST ENTRY NUMBER:	1007725
CONDITION:	Extensive significant problems	TREND:	Declining
PRINCIPAL VULNERABILITY:	Arable ploughing	NEW ENTRY?:	No
OWNER TYPE:	Private	CONTACT:	Richard Butterfield 01904 601995
SITE NAME:	Skipsea Castle: 11th century motte and bailey cast	e and inland harbo	ur, Skipsea
DESIGNATION:	Scheduled Monument	LIST ENTRY NUMBER:	1011212
CONDITION:	Generally satisfactory but with significant localised problems	TREND:	Declining
PRINCIPAL VULNERABILITY:	Drainage/dewatering	NEW ENTRY?:	No
OWNER TYPE:	Private	CONTACT:	Nicky Brown 01904 601985
SITE NAME:	Moated site, fishponds and associated earthworks	at Manor House, Sl	kirpenbeck
DESIGNATION:	Scheduled Monument	LIST ENTRY NUMBER:	1015614
CONDITION:	Generally satisfactory but with significant localised problems	TREND:	Declining
PRINCIPAL VULNERABILITY:	Drainage/dewatering	NEW ENTRY?:	No
OWNER TYPE:	Private	CONTACT:	Nicky Brown 01904 601985
SITE NAME:	Round barrow 1300 metres east of Life Hill, Sledm	iere	
DESIGNATION:	Scheduled Monument	LIST ENTRY NUMBER:	1007858
CONDITION:	Extensive significant problems	TREND:	Declining
PRINCIPAL VULNERABILITY:	Arable ploughing	NEW ENTRY?:	No
OWNER TYPE:	Private	CONTACT:	Richard Butterfield 01904 601995

- Immediate risk of further rapid deterioration or loss of fabric; no
- solution agreed.
 Immediate risk of further rapid deterioration or loss of fabric; solution agreed but not yet implemented.
- C Slow decay; no solution agreed.
- D Slow decay; solution agreed but not yet implemented.

 E Under repair or in fair to good repair, but no user identified; or under threat of vacancy with no obvious new user (applicable only to buildings capable of beneficial use) use).
 - Repair scheme in progress and (where applicable) end use or user identified; or functionally redundant buildings with new use agreed but not yet implemented.

NOTE Last year's priority category is shown in brackets (otherwise, New Entry is noted).

ABBREVIATIONS

SITE NAME:	Round barrow 1400 metres east of Life Hill, Sledm	ere	
DESIGNATION:	Scheduled Monument	LIST ENTRY NUMBER:	1007859
CONDITION:	Extensive significant problems	TREND:	Declining
PRINCIPAL VULNERABILITY:	Arable ploughing	NEW ENTRY?:	No
OWNER TYPE:	Private	CONTACT:	Richard Butterfield 01904 601995
SITE NAME:	Round barrow 1650 metres east of Life Hill, Sledm	ere	
designation:	Scheduled Monument	LIST ENTRY NUMBER:	1007860
CONDITION:	Extensive significant problems	TREND:	Declining
PRINCIPAL VULNERABILITY:	Arable ploughing	NEW ENTRY?:	No
OWNER TYPE:	Private	CONTACT:	Richard Butterfield 01904 601995
SITE NAME:	Linear earthwork running from the head of Warren settlement site, Sledmere / Wetwang / Garton	n Dale towards Sle	dmere Field Farm and associated
DESIGNATION:	Scheduled Monument	LIST ENTRY NUMBER:	1007736
CONDITION:	Extensive significant problems	TREND:	Declining
PRINCIPAL VULNERABILITY:	Arable ploughing	NEW ENTRY?:	No
OWNER TYPE:	Private, multiple owners	CONTACT:	Richard Butterfield 01904 601995
SITE NAME:	Moated site at St Lois Farm, Sutton upon Derwent		
designation:	Scheduled Monument	LIST ENTRY NUMBER:	1007818
CONDITION:	Generally satisfactory but with significant localised problems	TREND:	Declining
PRINCIPAL VULNERABILITY:	Drainage/dewatering	NEW ENTRY?:	No
OWNER TYPE:	Private	CONTACT:	Nicky Brown 01904 601985
SITE NAME:	Bowl barrow 210 metres south east of Blanch Farn	n, Warter	
designation:	Scheduled Monument	LIST ENTRY NUMBER:	1013456
CONDITION:	Extensive significant problems	TREND:	Declining
PRINCIPAL VULNERABILITY:	Arable ploughing	NEW ENTRY?:	No
OWNER TYPE:	Private	CONTACT:	Nicky Brown 01904 601985
SITE NAME:	Section of linear boundary dyke between Sylvan Dale and Warren Farm, north west of Coldwold Farm, Warter		
designation:	Scheduled Monument	LIST ENTRY NUMBER:	1016191
CONDITION:	Generally satisfactory but with significant localised problems	TREND:	Declining
PRINCIPAL VULNERABILITY:	Arable clipping	NEW ENTRY?:	No
OWNER TYPE:	Private	CONTACT:	Nicky Brown 01904 601985
SITE NAME:	Two bowl barrows 300 metres south east of Blanc	h Farm, Warter	
DESIGNATION:	Scheduled Monument	LIST ENTRY NUMBER:	1013458
CONDITION:	Extensive significant problems	TREND:	Declining
PRINCIPAL VULNERABILITY:	Arable ploughing	NEW ENTRY?:	No

- Immediate risk of further rapid deterioration or loss of fabric; no
- solution agreed.
 Immediate risk of further rapid deterioration or loss of fabric; solution agreed but not yet
- implemented.

 C Slow decay; no solution agreed.
- D Slow decay; solution agreed but F not yet implemented.

 E Under repair or in fair to good repair, but no user identified; or under threat of vacancy with no obvious new user (applicable only to buildings capable of beneficial use) use).

Repair scheme in progress and (where applicable) end use or user identified; or functionally redundant buildings with new use agreed but not yet implemented.

NOTE Last year's priority category is shown in brackets (otherwise, New Entry is noted).

ABBREVIATIONS

SITE NAME:	Haltemprice Augustinian priory, Willerby		
DESIGNATION:	Scheduled Monument and Listed Building grade II*	LIST ENTRY NUMBER:	1019825 and 1103364
CONDITION:	Generally unsatisfactory with major localised problems	TREND:	Declining
PRINCIPAL VULNERABILITY:	Arable ploughing	NEW ENTRY?:	No
OWNER TYPE:	Private	CONTACT:	Nicky Brown 01904 601985
SITE NAME:	Bowl barrow 580 metres west of High Fordon Fare	m, Wold Newton	
DESIGNATION:	Scheduled Monument	LIST ENTRY NUMBER:	1007743
CONDITION:	Extensive significant problems	TREND:	Declining
PRINCIPAL VULNERABILITY:	Arable ploughing	NEW ENTRY?:	No
OWNER TYPE:	Private	CONTACT:	Richard Butterfield 01904 601995
SITE NAME:	Bowl barrow 600 metres west of High Fordon Fare	m, Wold Newton	
DESIGNATION:	Scheduled Monument	LIST ENTRY NUMBER:	1007742
CONDITION:	Extensive significant problems	TREND:	Declining
PRINCIPAL VULNERABILITY:	Arable ploughing	NEW ENTRY?:	No
OWNER TYPE:	Private	CONTACT:	Richard Butterfield 01904 601995
	SITE NAME: Thwaite Hall, Cottingham	Grounds of a vill	a developed mainly in the 1870s-80s, I



© Historic England

SITE NAME:	Thwaite Hall, Cottingham
DESIGNATION:	Registered Park and Garden grade II, CA
CONDITION:	Generally satisfactory but with significant localised problems
VULNERABILITY:	High
TREND:	Declining
NEW ENTRY?:	No
OWNER TYPE:	Private
LIST ENTRY NUMBER:	1000137

modified in the mid-C20 to provide accommodation for the University College of Hull. Well-wooded grounds, the adjacent botanical garden still well maintained. Problems with flood damage in 2007 and drainage problems are affecting mature planting and lawns around the lake. Buildings on site are currently occupied. Development proposals for conversion and additional housing have been submitted to the local planning authority.

Contact: Giles Proctor 01904 601981



© Historic England

SITE NAME:	Londesborough Park, Londesborough
DESIGNATION:	Registered Park and Garden grade II*, 5 LBs, part in CA
CONDITION:	Generally satisfactory but with significant localised problems
VULNERABILITY:	High
TREND:	Improving
NEW ENTRY?:	No
OWNER TYPE:	Private, multiple owners
LIST ENTRY NUMBER:	1000924

Gardens laid out in the late C17 wholly or partly by Robert Hooke for the first Lord Burlington, with alterations and additions by the third Lord Burlington in the early to mid-C18. Park with avenues of early C18 date, park has earlier origins. Kitchen garden of 1730-5 with cascades and entrances aligned with parkland avenues. Extensive parkland requiring more detailed study of historic development of the planting design, key avenues and vistas. Structures in walled garden in state of deterioration. The west gates have been repaired and some management of the avenue has been carried out.

Contact: Giles Proctor 01904 601981

SITE NAME:	Bridlington Quay, Bridlington, Bridlington		
DESIGNATION:	Conservation Area, 19 LBs	NEW ENTRY?:	No
CONDITION:	Very bad	TREND:	Improving
VULNERABILITY:	Low	CONTACT:	Stephen Devey (LPA) 01482 393710

PRIORITY CATEGORIES

- Immediate risk of further rapid deterioration or loss of fabric; no
- solution agreed. Immediate risk of further rapid deterioration or loss of fabric; solution agreed but not yet implemented.
- C Slow decay; no solution agreed.
- Slow decay; solution agreed but F not yet implemented.
- Under repair or in fair to good repair, but no user identified; or under threat of vacancy with no obvious new user (applicable only to buildings capable of beneficial
- Repair scheme in progress and (where applicable) end use or user identified; or functionally redundant buildings with new use agreed but not yet implemented.

Last year's priority category is shown in brackets (otherwise, New Entry is noted).

ABBREVIATIONS

SITE NAME:	Goole, East Riding of Yorkshire, Goole		
DESIGNATION:	Conservation Area, 12 LBs	NEW ENTRY?:	No
CONDITION:	Very bad	TREND:	Deteriorating significantly
VULNERABILITY:	Low	CONTACT:	Stephen Devey (LPA) 01482 393710

KINGSTON UPON HULL, CITY OF (UA	
	1
	41

SITE NAME:	Beverley Road, Hull		
DESIGNATION:	Conservation Area, 12 LBs	NEW ENTRY?:	No
CONDITION:	Very bad	TREND:	Improving
VULNERABILITY:	Low	CONTACT:	Stephen Walker (LPA) 01482 612124
SITE NAME:	St Andrew's Dock, Hull		
SITE NAME: DESIGNATION:	St Andrew's Dock, Hull Conservation Area, LB grade II	NEW ENTRY?:	No
	•	NEW ENTRY?: TREND:	No No significant change
DESIGNATION:	Conservation Area, LB grade II		

NORTH YORKSHIRE COUNCIL (UA)



Church of St Mary, Harlow Terrace, Harrogate

DESIGNATION: Listed Building grade II*, CA

CONDITION: Very bad

OCCUPANCY: Vacant/not in use

PRIORITY CATEGORY: C (C)

OWNER TYPE: Commercial company

1149482

Former church built c1916 by Sir Walter Tapper in C14 style. Deterioration of the stone has occurred from an early date. The mineral felt to the aisle roofs is leaking. Proposals to convert the church to a new use are being developed and Historic England has given advice.

© Historic England

LIST ENTRY NUMBER:

Contact: Giles Proctor 01904 601981



SITE NAME: Lime Kilns, A I 70, Allerston

DESIGNATION: Scheduled Monument and Listed Building grade II

CONDITION: Fair

OCCUPANCY: N/A

PRIORITY CATEGORY: C (C)

OWNER TYPE: Private

Bank of four lime kilns c1800. For Sir George Osbaldeston. Situated in woodland. These are in a poor state of repair. Some parts are starting to collapse. Section 17 Management Agreement works to remove damaging trees completed.

© Historic England

LIST ENTRY NUMBER: 1021084 and 1206153

Contact: Richard Butterfield 01904 601995



SITE NAME:

DESIGNATION:

CONDITION:

OCCUPANCY:

PRIORITY CATEGORY:

C (C)

OWNER TYPE:

Private

LIST ENTRY NUMBER:

Designation:

Scheduled Monument, LB grade

II

CONDITION:

Poor

C (C)

OWNER TYPE:

Private

Ruined church adjacent to country house. C12 chancel arch, C14 arcade, 1601 datestone on tower probably resited, C18 window inserted on west front. Some repair work has recently been carried out to the tower. Further work is needed to the south arcade and impost moulding on Norman chancel arch.

© Historic England LIST ENTRY NUMBER: 1004881 Contact: Giles Proctor 01904 601981

PRIORITY CATEGORIES

- A Immediate risk of further rapid deterioration or loss of fabric; no
- solution agreed.

 B Immediate risk of further rapid deterioration or loss of fabric; solution agreed but not yet implemented.
- C Slow decay; no solution agreed.
- D Slow decay; solution agreed but F not yet implemented.
- E Under repair or in fair to good repair, but no user identified; or under threat of vacancy with no obvious new user (applicable only to buildings capable of beneficial use).
- Repair scheme in progress and (where applicable) end use or user identified; or functionally redundant buildings with new use agreed but not yet implemented.

NOTE Last year's priority category is shown in brackets (otherwise, New Entry is noted).

ABBREVIATIONS CA Conservation Area LB Listed Building LPA Local Planning Authority NP National Park RPG Registered Park and Garden SM Scheduled Monument UA Unitary Authority WHS World Heritage Site



© Historic England Archive

SITE NAME:	The Old Gatehouse (occupied part), Jervaulx Park, East Witton
DESIGNATION:	Listed Building grade I, SM
CONDITION:	Very bad
OCCUPANCY:	Part occupied/part in use
PRIORITY CATEGORY:	C (C)
OWNER TYPE:	Private
LIST ENTRY NUMBER:	1318555

The house, known as the Old Gatehouse, was probably constructed from reused medieval masonry in the C19, on medieval foundations. Part of the building is occupied and being repaired but the western end is ruinous and in need of repair. This entry relates to the occupied part of the Gatehouse.

Contact: Nicky Brown 01904 601985



© Historic England Archive

SITE NAME:	The Old Gatehouse (unoccupied part), Jervaulx Park, East Witton
DESIGNATION:	Scheduled Monument and Listed Buildings - I grade I; I grade II, LB grade I
CONDITION:	Very bad
OCCUPANCY:	Part occupied/part in use
PRIORITY CATEGORY:	C (C)
OWNER TYPE:	Private
LIST ENTRY NUMBER:	1020493 and 1130961; 1130962

The house, known as the Old Gatehouse, was probably constructed from re-used medieval masonry in the C19, on medieval foundations and it is occupied and in fair repair. The western end of the house is built into in situ medieval fabric, which is ruinous and in need of repair. This entry relates to the non-occupied ruins of the Gatehouse.



© Historic England

SITE NAME:	Wall of cascade approximately 100 metres north of Ebberston Hall, A170, Ebberston and Yedingham
DESIGNATION:	Listed Building grade II*, RPG grade II*
CONDITION:	Poor
OCCUPANCY:	N/A
PRIORITY CATEGORY:	C (C)

Rubble stone cascade within a water garden of c1718, situated in the narrow valley of Kirk Dale approximately 100 metres to the north of the Hall by Colen Campbell. Forms the middle cascade of the three in the water garden. The cascade leaks severely and the pond does not hold water.

PRIORITY CATEGORY: C (C)

OWNER TYPE: Private

LIST ENTRY NUMBER: 1315781

SITE NAME:

Contact: Giles Proctor 01904 601981

Contact: Nicky Brown 01904 601985



© Historic England

	Hall, A170, Ebberston and Yedingham
DESIGNATION:	Listed Building grade II*, RPG grade II*
CONDITION:	Fair
OCCUPANCY:	N/A
PRIORITY CATEGORY:	C (C)
OWNER TYPE:	Private
LIST ENTRY NUMBER:	1206196

Wall of cascade approximately

Stepped cascade within a water garden of c1718, situated in the narrow valley of Kirk Dale circa 50 metres to the north of the Hall by Colen Campbell. Forms the lower cascade of the three in the water garden. Although the pond holds water, the cascade is very mossy, concealing its condition.

Contact: Giles Proctor 01904 601981

PRIORITY CATEGORIES

- A Immediate risk of further rapid deterioration or loss of fabric; no solution agreed.
- solution agreed.

 B Immediate risk of further rapid deterioration or loss of fabric; solution agreed but not yet implemented.
- C Slow decay; no solution agreed.
- Slow decay; solution agreed but F not yet implemented.

 F. Under repair or in fair to good.
- E Under repair or in fair to good repair, but no user identified; or under threat of vacancy with no obvious new user (applicable only to buildings capable of beneficial use).
- Repair scheme in progress and (where applicable) end use or user identified; or functionally redundant buildings with new use agreed but not yet implemented.

NOTE
Last year's priority category is shown in brackets (otherwise, New Entry is noted).

ABBREVIATIONS CA Conservation Area LB Listed Building LPA Local Planning Auth

LPA Local Planning Authority
NP National Park
RPG Registered Park and Garden
Scheduled Monument
UA Unitary Authority
WHS World Heritage Site

LIST ENTRY NUMBER:

LIST ENTRY NUMBER:

n 3 ≥

0	Historic	England

SITE NAME:	Grotto and Icehouse, Forcett
DESIGNATION:	Listed Building grade II*, RPG grade II
CONDITION:	Poor
OCCUPANCY:	N/A
PRIORITY CATEGORY:	C (C)
OWNER TYPE:	Private

1157748

A late C18 Grotto and Icehouse, constructed of cyclopean dry-stone masonry forming three roundish arches. It stands at the head of the lake in Forcett Park. The stonework is eroding and stones are becoming loose. The estate has recently changed hands.

Contact: Giles Proctor 01904 601981



© Historic England

SITE NAME:	Walled garden gate piers to Central North South Lane, Henderskelfe
DESIGNATION:	Listed Building grade II*, RPG grade I
CONDITION:	Poor
OCCUPANCY:	N/A
PRIORITY CATEGORY:	C (C)
OWNER TYPE:	Private

1173032

Pairs of monumental gate piers crossing the walled garden at Castle Howard, probably by Vanbrugh. The stonework is suffering from the effects of rusting iron cramps and frost damage. A strategy for the estate's buildings is under development.

Contact: Giles Proctor 01904 601981



© Historic England Archive

SITE NAME:	The Mausoleum and bastion wall with gates and railings, Kirk Hill, Castle Howard Estate, Henderskelfe
DESIGNATION:	Listed Building grade I, RPG grade I
CONDITION:	Poor
OCCUPANCY:	N/A
PRIORITY CATEGORY:	C (C)
OWNER TYPE:	Private
LIST ENTRY NUMBER:	1149010

Mausoleum by Hawksmoor, from 1729 to 1742, modelled on the tomb of Metella. Situated on a bluff circa 1.2 kilometres east of the mansion and visible from the Temple Terrace and the Temple of the Four Winds, both south east of the mansion. The columns were repaired with a grant in the 1980s. The entablature and bastions continue to decay; much of the damage is due to rusting cramps. The staircase balustrade is collapsing. A condition survey has been completed and the repair of the Mausoleum is under discussion.

Contact: Giles Proctor 01904 601981



© Historic England

SITE NAME:	Walls to walled garden with gates and corner piers, Castle Howard Estate, Henderskelfe
DESIGNATION:	Listed Building grade I, RPG grade I
CONDITION:	Poor
OCCUPANCY:	N/A
PRIORITY CATEGORY:	C (C)
OWNER TYPE:	Private
LIST ENTRY NUMBER:	1296425

Walls to the walled garden, early C18 by Sir John Vanbrugh. The brick walls are in fair condition, but the calcareous sandstone piers are decaying, largely due to corrosion of iron cramps. They need extensive repair. A strategy for the estate's buildings is under development. One pier has recently been repaired following vehicle damage and will be a model for the rest.

Contact: Giles Proctor 01904 601981

PRIORITY CATEGORIES

- Immediate risk of further rapid deterioration or loss of fabric; no
- solution agreed. Immediate risk of further rapid deterioration or loss of fabric; solution agreed but not yet implemented.
- Slow decay; no solution agreed.
- Slow decay; solution agreed but F not yet implemented.
- Under repair or in fair to good repair, but no user identified; or under threat of vacancy with no obvious new user (applicable only to buildings capable of beneficial
- Repair scheme in progress and (where applicable) end use or user identified; or functionally redundant buildings with new use agreed but not yet implemented.

Last year's priority category is shown in brackets (otherwise, New Entry is noted).

ABBREVIATIONS



© Historic England

SITE NAME: Chapel to Huddleston Hall (now barn), west of house, Laith Staid Lane, Huddleston

with Newthorpe

DESIGNATION: Listed Building grade II*

CONDITION: Fair

OCCUPANCY: Vacant/not in use

PRIORITY CATEGORY: C (C)

OWNER TYPE: Private

LIST ENTRY NUMBER: 1167970

Former chapel with C15 origins, with C16 rebuilding to the east and later alterations. The building is disused and the roof coverings are in need of repair, resulting in water ingress to the interior.

Contact: Giles Proctor 01904 601981



© Historic England

Huddleston Hall, Laith Staid SITE NAME: Lane, Huddleston with Newthorpe

DESIGNATION: Listed Building grade II*

CONDITION:

OCCUPANCY: Part occupied/part in use

PRIORITY CATEGORY: C (C) OWNER TYPE: Private

LIST ENTRY NUMBER: 1167923

Late C16 manor house, now used as a farmhouse. The roofs are in poor condition resulting in water ingress to the interior, and there is some decaying stonework. Some urgently required repairs have been carried out to the

Contact: Giles Proctor 01904 601981



© Historic England

SITE NAME: Stables to Huddleston Hall. south east of house. Laith Staid Lane, Huddleston with Newthorpe

DESIGNATION: Listed Building grade II*

CONDITION: Fair

OCCUPANCY: Part occupied/part in use

PRIORITY CATEGORY: C(C)

OWNER TYPE: Private

LIST ENTRY NUMBER: 1167953 Stables of the late C16 with C19 additions and alterations. The roof coverings have some missing tiles.



© Historic England Archive

SITE NAME: Dale End Mill, Lothersdale Listed Building grade II*, part in

Part occupied/part in use

CONDITION: Poor

DESIGNATION:

OCCUPANCY:

PRIORITY CATEGORY: C (C)

OWNER TYPE: Private

LIST ENTRY NUMBER:

1132272

Mill dating from 1795 with later extensions and alterations. The waterwheel of 1861, which is in very poor condition, is considered to be the largest internal wheel in England. The roofs of the mill are deteriorating and the base of the mill chimney is in poor condition. Grant-aid for drawings and specifications has been awarded to repair the roof and stabilise the wheel. This work is currently underway.

Courtyard wall c1604, part of the screen wall to the outer

forecourt of the former mansion of Lord Eure, the remains

of which are now known as Malton Lodge. Very heavily

decayed and potentially unstable. Historic England has

surveyed the wall and is assessing its stability.

Contact: Bryan Davies 01904 601867

Contact: Giles Proctor 01904 601981



© Historic England

SITE NAME: Screen wall, north west of Malton Lodge, Old Maltongate, Malton DESIGNATION: Listed Building grade II*, SM, CA CONDITION: Very bad OCCUPANCY: N/A PRIORITY CATEGORY: A(A)

OWNER TYPE: Private LIST ENTRY NUMBER: 1219922 Contact: Giles Proctor 01904 601981

PRIORITY CATEGORIES

- Immediate risk of further rapid deterioration or loss of fabric; no
- solution agreed. Immediate risk of further rapid deterioration or loss of fabric: solution agreed but not yet implemented.
- Slow decay; no solution agreed.
- Slow decay; solution agreed but not yet implemented.
- Under repair or in fair to good repair, but no user identified; or under threat of vacancy with no obvious new user (applicable only to buildings capable of beneficial
- Repair scheme in progress and (where applicable) end use or user identified; or functionally redundant buildings with new use agreed but not yet implemented.

Last year's priority category is shown in brackets (otherwise. New Entry is noted).

ABBREVIATIONS



© Historic England

SITE NAME:	West Lodge, Thornton Stud, Newsham Road, Newsham with Breckenbrough
DESIGNATION:	Listed Building grade II*

CONDITION: Poor

OCCUPANCY: Vacant/not in use

PRIORITY CATEGORY: C (C)

OWNER TYPE: Private

LIST ENTRY NUMBER: 1150821

OWNER TYPE:

Late C18 lodge and entrance gateway. Some roof repairs were undertaken in spring 2014. Further work is needed in order to return the lodge to use.

Contact: Giles Proctor 01904 601981



© Historic England Archive

SITE NAME:	Ravensworth Castle and park wall, The Green, Ravensworth
DESIGNATION:	Scheduled Monument and Listed Building grade I, part in CA
CONDITION:	Poor
OCCUPANCY:	N/A
PRIORITY CATEGORY:	B (A)

LIST ENTRY NUMBER: 1013087 and 1166522

Private

Late C14, small roofless keep/gate tower and ruins of ancillary buildings, together with impressive water defences later adapted to form water gardens. Much repointing and consolidation is needed to all the surviving structures. Significant parts of the standing remains, including the gate tower, are now at risk. Project Development for a Repair scheme is complete and tenders have been obtained.

Contact: Nicky Brown 01904 601985



SITE NAME:	Old Grandstand, Richmond
DESIGNATION:	Listed Building grade II*, CA
CONDITION:	Poor
OCCUPANCY:	N/A
PRIORITY CATEGORY:	C (C)
OWNER TYPE:	Commercial company
LIST ENTRY NUMBER:	1131277

A rare example of a C18 racecourse grandstand, built in 1776, probably to the design of Carr of York. The racecourse was closed in 1891. The Grandstand became derelict after WWII. It was partially demolished in 1970. Ruins cleared and stonework sorted 1989. The Racecourse is now a conservation area. A feasibility study has recently been produced for the owners.

Contact: Giles Proctor 01904 601981



© Selby District Council

SITE NAME:	Abbot's Staith Buildings, Water Lane, Selby
DESIGNATION:	Scheduled Monument and Listed Building grade II*, CA
CONDITION:	Poor
OCCUPANCY:	Vacant/not in use
PRIORITY CATEGORY:	C (C)
OWNER TYPE:	Private

1004181 and 1167663

Part occupied/part in use

C15 or early C16, two storey 'H' shaped plan warehouse built for Selby Abbey. Mainly of magnesian limestone ashlar with some brick, under a modern roof. The building is in poor condition, Historic England supported the cost of some repairs to the roof in 2019. The building is currently for sale.



© Historic England

SITE NAME:	Sheriff Hutton Castle, Main Street, Sheriff Hutton
DESIGNATION:	Scheduled Monument and Listed Building grade II*, part in CA
CONDITION:	Fair

PRIORITY CATEGORY: C (C) OWNER TYPE: Other not for profit group LIST ENTRY NUMBER: 1019593 and 1149592

Ruinous castle begun in 1382 by John, Lord Neville, with C15 gatehouse inserted. Vulnerable to weathering. The north east tower has been repaired with the support of Historic England, which has also funded emergency works to south west tower. The castle is in a relatively stable condition and the site is currently used for weddings and other functions.

Contact: Giles Proctor 01904 601981

Contact: Jane Jackson 01904 601880

PRIORITY CATEGORIES

- Immediate risk of further rapid deterioration or loss of fabric; no
- solution agreed. Immediate risk of further rapid deterioration or loss of fabric: solution agreed but not yet implemented.
- Slow decay; no solution agreed.
- Slow decay; solution agreed but F not yet implemented.

LIST ENTRY NUMBER:

OCCUPANCY:

- Under repair or in fair to good repair, but no user identified; or under threat of vacancy with no obvious new user (applicable only to buildings capable of beneficial
- Repair scheme in progress and (where applicable) end use or user identified; or functionally redundant buildings with new use agreed but not yet implemented.

Last year's priority category is shown in brackets (otherwise.

New Entry is noted).

I PA ΝP RPG

ABBREVIATIONS Conservation Area Listed Building Local Planning Authority National Park Registered Park and Garden Scheduled Monument Unitary Authority World Heritage Site

LIST ENTRY NUMBER:

HERITAGE AT RISK 2023 / NORTH
© Historic England
AG

SITE NAME:	Slingsby Castle, Slingsby
DESIGNATION:	Scheduled Monument and Listed Building grade II, part in CA
CONDITION:	Very bad
OCCUPANCY:	N/A
PRIORITY CATEGORY:	C (C)
OWNER TYPE:	Private
LICT ENITOVALLIMADED	1004170 11140771

C16 Great House built on the site of a medieval castle. Ruinous, but surviving up to the eaves in height. In need of urgent consolidation; the site is deteriorating as a result of natural erosion and some vandalism.

LIST ENTRY NUMBER: 1004178 and 1149761 Contact: Nicky Brown 01904 601985



© Historic England

SITE NAME:	Snape Castle, Snape with Thorp
DESIGNATION:	Scheduled Monument and Listed Building grade I, RPG grade II, part in CA
CONDITION:	Very bad
OCCUPANCY:	Part occupied/part in use
PRIORITY CATEGORY:	A (A)
OWNER TYPE:	Private

1004908 and 1190147

C16 and C18. It is comprised of extensive ruins, including some vaulted rooms and two towers. The rear ranges are in a poor condition. The upper parts of the towers are particularly unstable. Much repointing is required elsewhere. The front range is divided into two dwellings.

Castle dated to c1430, with additions and alterations in the

Contact: Nicky Brown 01904 601985



© Historic England

SITE NAME:	St Martins Priory Ruins, A6136, St. Martin's
DESIGNATION:	Scheduled Monument and Listed Building grade I, CA
CONDITION:	Poor
OCCUPANCY:	N/A
PRIORITY CATEGORY:	A (A)
OWNER TYPE:	Private

The ruins of a small medieval monastic house, of C12 (possibly earlier) and C15. Part of a church, small gate tower and the ruined walls of other buildings also remain. Extensive consolidation and repointing work is required.



© Historic England

SITE NAME:	Keld Heads lead smeltmill and
LIST EINTRT NUMBER:	1012995 and 1131548
LIST ENTRY NUMBER:	1012005 4 1121540
OWNER TYPE:	Private
PRIORITY CATEGORY:	A (A)
OCCUPANCY:	N/A
CONDITION:	Poor

Contact: Nicky Brown 01904 601985

Contact: Giles Proctor 01904 601981

The mine complex displays a wide range of features Keld Heads lead smeltmill and associated with lead exploitation and processing. The site mine complex, Preston-under-Scar, Wensley / Preston-underhas been mined since the C12 but the present complex dates from C18 and C19. Invasive vegetation is being Scar removed by the owners and some repairs have been Scheduled Monument and Listed carried out to the structures. Further work is necessary. DESIGNATION: Buildings - 2 grade II CONDITION: Very bad N/A OCCUPANCY:



© Historic England

SITE NAME: Dob Park Lodge, Dob Park Lane, Weston DESIGNATION: Scheduled Monument CONDITION: Poor OCCUPANCY: Vacant/not in use PRIORITY CATEGORY: D (D) OWNER TYPE: Private

D (D)

Private

1014763 and 1179229; 1130869

OWNER TYPE:

LIST ENTRY NUMBER:

LIST ENTRY NUMBER:

Ruins of a C17 park lodge, now a roofless structure three storeys high. Historic England has grant-aided emergency works. Proposals to restore and convert it into a dwelling were approved by Harrogate Borough Council on 8th January 2019. The scheme would consolidate the existing fabric and new additions would partially reconstruct the original design. Plans are currently on hold.

1015630 Contact: Giles Proctor 01904 601981

PRIORITY CATEGORIES

- Immediate risk of further rapid deterioration or loss of fabric; no
- solution agreed. Immediate risk of further rapid deterioration or loss of fabric: solution agreed but not yet implemented.
- Slow decay; no solution agreed.
- Slow decay; solution agreed but F not yet implemented.
- Under repair or in fair to good repair, but no user identified; or under threat of vacancy with no obvious new user (applicable only to buildings capable of beneficial
- Repair scheme in progress and (where applicable) end use or user identified; or functionally redundant buildings with new use agreed but not yet implemented.

Last year's priority category is shown in brackets (otherwise. New Entry is noted).

ABBREVIATIONS Conservation Area Listed Building Local Planning Authority National Park I PA ΝP Registered Park and Garden Scheduled Monument RPG Unitary Authority World Heritage Site

LIST ENTRY NUMBER

LIST ENTRY NUMBER:



© Historic England

© Historic England

SITE NAME:	15 St Hildas Terrace, Whitby	
DESIGNATION:	Listed Building grade II*, CA	
CONDITION:	Very bad	
OCCUPANCY:	Part occupied/part in use	
PRIORITY CATEGORY:	A (A)	
OWNER TYPE:	Private, multiple owners	

1253878

Pair of late C18 houses, three storeys, designed to look like a single mansion with a central pediment and columned porch. Brick with stone dressings and Adamish details. Part of a fine terrace of houses. Number 15 has been declining for some years and is now in very poor condition. The local authority has been in contact with the owner. It should be noted that although the listing covers numbers 15 and 16, number 16 is not at risk.

Contact: Giles Proctor 01904 601981

5	

SITE NAME:	Church of St Helen, Church Lane, Amotherby
DESIGNATION:	Listed Place of Worship grade II
CONDITION:	Poor
PRIORITY CATEGORY:	D (F)
OWNER TYPE:	Religious organisation
LIST ENTRY NUMBER:	1149153

Partly medieval church, extensively restored by George Fowler Jones between 1870 and 1872. Decay to medieval west tower, west end of north aisle and east end. Repairs have been undertaken to the lower masonry, roof and windows. Fundraising is underway for repairs to the east end.

Contact: Giles Proctor 01904 601981

10	
TI TILL	


© Historic England

SITE NAME:	Church of St Michael, Main Street, Barton-le-Street
DESIGNATION:	Listed Place of Worship grade I, CA
CONDITION:	Poor
PRIORITY CATEGORY:	C (C)
OWNER TYPE:	Religious organisation

1148993

Church dating to 1871, but incorporating C12 fabric. Constructed from sandstone ashlar with a slate roof. The church is well maintained and in a good condition internally. However, externally the roof ridges are loose, a number of slates are missing and some of the stonework is severely eroded. The rainwater goods need attention.

Contact: Giles Proctor 01904 601981



SITE NAME:	Church of St Edward, Church Street, Brotherton
DESIGNATION:	Listed Place of Worship grade II
CONDITION:	Poor
PRIORITY CATEGORY:	C (C)
OWNER TYPE:	Religious organisation
LIST ENTRY NUMBER:	1132452

Church of 1842 by Pritchett of York, of sandstone with cast iron windows. Some of the stonework is suffering from extensive erosion, particularly to the tower and the south elevation. A first phase of work to repair the tower, funded by the National Lottery Heritage Fund Grants for Places of Worship scheme, was completed in 2018. A further phase of work is required to repair the parapets.

Contact: Bryan Davies 01904 601867



© Historic England

© Historic England

SITE NAME:	Church of St John the Evangelist, Main Street, Dalton
DESIGNATION:	Listed Place of Worship grade II*
CONDITION:	Poor
PRIORITY CATEGORY:	C (C)
OWNER TYPE:	Religious organisation
LIST ENTRY NUMBER:	1150818

Church by William Butterfield, 1868. Exterior of stone and slate, but elaborate interior of coloured brick and tile. Morris glass. The rainwater goods are in poor repair and some of the stonework is in need of repointing.

Contact: Giles Proctor 01904 601981

PRIORITY CATEGORIES

- A Immediate risk of further rapid deterioration or loss of fabric; no solution agreed.
- solution agreed.

 B Immediate risk of further rapid deterioration or loss of fabric; solution agreed but not yet implemented.
- C Slow decay; no solution agreed.
- Slow decay; solution agreed but F not yet implemented.

 F. Under repair or in fair to good.
- E Under repair or in fair to good repair, but no user identified; or under threat of vacancy with no obvious new user (applicable only to buildings capable of beneficial use).
- Repair scheme in progress and (where applicable) end use or user identified; or functionally redundant buildings with new use agreed but not yet implemented.

NOTE
Last year's priority category is shown in brackets (otherwise, New Entry is noted).

ABBREVIATIONS

CA Conservation Area
LB Listed Building
LPA Local Planning Authority
NP National Park
RPG Registered Park and Garden
SM Scheduled Monument
UA Unitary Authority
WHS World Heritage Site



SITE NAME:	Church of St Wilfrid, Great Langton
DESIGNATION:	Listed Place of Worship grade II
CONDITION:	Very bad
PRIORITY CATEGORY:	C (C)
OWNER TYPE:	Religious organisation
LIST ENTRY NUMBER:	1315473

Small medieval country church of roughcast cobble under a slate roof. The roof is in poor condition and the roughcast is deteriorating.

© Historic England

© Historic England



SITE NAME:	Church of the Holy Trinity, Main Street, Rathmell
DESIGNATION:	Listed Place of Worship grade II
CONDITION:	Fair
PRIORITY CATEGORY:	C (C)
OWNER TYPE:	Religious organisation
LIST ENTRY NUMBER:	1317050

Mid-C19 church with chancel and vestry added in 1883. Constructed from slobbered rubble with squared dressings and slate roof. Located in small, isolated village, but maintained in regular use. A National Lottery Heritage Fund Grant for Places of Worship has supported the first phase of repair to the lower roofs, but further works to the tower are required.

Contact: Giles Proctor 01904 601981

Contact: Giles Proctor 01904 601981

Contact: Giles Proctor 01904 601981



Church of St Martin, Town SITE NAME: Street, Scampston DESIGNATION: Listed Place of Worship grade II CONDITION: Fair PRIORITY CATEGORY: F (C) OWNER TYPE: Religious organisation LIST ENTRY NUMBER: 1315719

Small village church from 1845 to 1846 by GT Andrews, with fittings from 1906 to 1914 by Temple Moore. The bellcote has been recently repaired. There is some deterioration of the slating to the south roof slopes.

© Historic England



SITE NAME:	Glaisdale Head Methodist Church and walls, Glaisdale, North Yorkshire Council (UA)
DESIGNATION:	Listed Place of Worship grade II
CONDITION:	Poor
PRIORITY CATEGORY:	C (C)
OWNER TYPE:	Religious organisation

1148582

Small Georgian Methodist chapel in a moorland setting. Gothic sash windows and original benches. The roof covering is deteriorating and the interior is damp - the $% \left(1\right) =\left(1\right) \left(1\right) \left($ chapel is built into the hillside. A condition survey has recently been completed and it is hoped that this will lead onto repair.

Contact: Giles Proctor 01904 601981



SITE NAME:	Church of St Giles, Village Street, Lockton, North Yorkshire Council (UA)
DESIGNATION:	Listed Place of Worship grade II*, CA
CONDITION:	Poor
PRIORITY CATEGORY:	C (C)
OWNER TYPE	Religious organisation

Medieval church at the centre of a moorland village. Generally well maintained, but significant repair needed to the tower. The drainage needs to be overhauled.

© Historic England

© Historic England

	Forkshire Council (UA)
DESIGNATION:	Listed Place of Worship grade II*, CA
CONDITION:	Poor
PRIORITY CATEGORY:	C (C)
OWNER TYPE:	Religious organisation
LIST ENTRY NUMBER:	1260741

Contact: Giles Proctor 01904 601981

PRIORITY CATEGORIES

- Immediate risk of further rapid deterioration or loss of fabric; no
- solution agreed. Immediate risk of further rapid deterioration or loss of fabric; solution agreed but not yet implemented.
- Slow decay; no solution agreed.
- Slow decay; solution agreed but F not yet implemented.

LIST ENTRY NUMBER:

- Under repair or in fair to good repair, but no user identified; or under threat of vacancy with no obvious new user (applicable only to buildings capable of beneficial
- Repair scheme in progress and (where applicable) end use or user identified; or functionally redundant buildings with new use agreed but not yet implemented.

Last year's priority category is shown in brackets (otherwise, New Entry is noted).

ABBREVIATIONS Conservation Area Listed Building Local Planning Authority National Park I PA ΝP Registered Park and Garden Scheduled Monument RPG Unitary Authority World Heritage Site

SITE NAME:	Round barrow 460 metres south of Oliver's Moun	t Farm	
DESIGNATION:	Scheduled Monument	LIST ENTRY NUMBER:	1021233
CONDITION:	Extensive significant problems	TREND:	Declining
PRINCIPAL VULNERABILITY:	Arable ploughing	NEW ENTRY?:	No
OWNER TYPE:	Private	CONTACT:	Richard Butterfield 01904 601995
SITE NAME:	Three barrows at Seamer Beacon and the ruins of	Baron Albert's Tov	ver
DESIGNATION:	Scheduled Monument	LIST ENTRY NUMBER:	1008486
CONDITION:	Generally satisfactory but with significant localised problems	TREND:	Declining
PRINCIPAL VULNERABILITY:	Plant growth	NEW ENTRY?:	No
OWNER TYPE:	Local authority	CONTACT:	Richard Butterfield 01904 601995
SITE NAME:	St Andrew's College and moat, 440 metres north east of College Farm, Acaster Selby		
DESIGNATION:	Scheduled Monument	LIST ENTRY NUMBER:	1017457
CONDITION:	Generally satisfactory but with minor localised problems	TREND:	Stable
PRINCIPAL VULNERABILITY:	Animal burrowing - moderate	NEW ENTRY?:	No
OWNER TYPE:	Private	CONTACT:	Nicky Brown 01904 601985
SITE NAME:	Round barrow 250 metres NNE of Easthorpe Cot	tages, Amotherby	
designation:	Scheduled Monument	LIST ENTRY NUMBER:	1014566
CONDITION:	Extensive significant problems	TREND:	Declining
PRINCIPAL VULNERABILITY:	Arable ploughing	NEW ENTRY?:	No
OWNER TYPE:	Private	CONTACT:	Richard Butterfield 01904 601995
SITE NAME:	Round barrow 310 metres NNE of Easthorpe Lodg	ge, Amotherby	
DESIGNATION:	Scheduled Monument	LIST ENTRY NUMBER:	1014565
CONDITION:	Extensive significant problems	TREND:	Declining
PRINCIPAL VULNERABILITY:	Arable ploughing	NEW ENTRY?:	No
OWNER TYPE:	Private	CONTACT:	Richard Butterfield 01904 601995
SITE NAME:	Mote Hill: a moated site, two fishponds and part of Appleton Hall, Appleton Roebuck	f an adjacent field sy	ystem 500 metres west of Nun
DESIGNATION:	Scheduled Monument	LIST ENTRY NUMBER:	1008229
CONDITION:	Generally satisfactory but with significant localised problems	TREND:	Unknown
PRINCIPAL VULNERABILITY:	Drainage/dewatering	NEW ENTRY?:	No
OWNER TYPE:	Private	CONTACT:	Nicky Brown 01904 601985
SITE NAME:	Section of Scots Dyke linear boundary 150 metres	ENE of Olliver, As	ke
DESIGNATION:	Scheduled Monument	LIST ENTRY NUMBER:	1013780
CONDITION:	Generally unsatisfactory with major localised problems	TREND:	Declining
PRINCIPAL VULNERABILITY:	Arable clipping	NEW ENTRY?:	No
OWNER TYPE:	Private	CONTACT:	Nicky Brown 01904 601985

- Immediate risk of further rapid deterioration or loss of fabric; no
- solution agreed. Immediate risk of further rapid deterioration or loss of fabric; solution agreed but not yet
- implemented.

 C Slow decay; no solution agreed.
- D Slow decay; solution agreed but F not yet implemented.

 E Under repair or in fair to good repair, but no user identified; or under threat of vacancy with no obvious new user (applicable only to buildings capable of beneficial use) use).

Repair scheme in progress and (where applicable) end use or user identified; or functionally redundant buildings with new use agreed but not yet implemented.

NOTE Last year's priority category is shown in brackets (otherwise, New Entry is noted).

ABBREVIATIONS

SITE NAME:	Cairnfield, enclosures, boulder walling, hollow way at 370 metres south east of Crag House, Askwith	and carved rocks t	owards edge of Snowden Carr centr
DESIGNATION:	Scheduled Monument	LIST ENTRY NUMBER:	1014304
CONDITION:	Generally satisfactory but with significant localised problems	TREND:	Declining
PRINCIPAL VULNERABILITY:	Bracken	NEW ENTRY?:	No
OWNER TYPE:	Private	CONTACT:	Richard Butterfield 01904 601995
SITE NAME:	Medieval moated grange 160 metres south east of	The Grange, Balk	
DESIGNATION:	Scheduled Monument	LIST ENTRY NUMBER:	1015920
CONDITION:	Generally satisfactory but with significant localised problems	TREND:	Declining
PRINCIPAL VULNERABILITY:	Drainage/dewatering	NEW ENTRY?:	No
OWNER TYPE:	Private	CONTACT:	Nicky Brown 01904 601985
ITE NAME:	Iron Age settlement, Barton-le-Street		
DESIGNATION:	Scheduled Monument	LIST ENTRY NUMBER:	1003666
CONDITION:	Extensive significant problems	TREND:	Declining
PRINCIPAL VULNERABILITY:	Arable ploughing	NEW ENTRY?:	No
OWNER TYPE:	Private	CONTACT:	Nicky Brown 01904 601985
ITE NAME:	Pockley Gates round barrow 600 metres west of E	Beadlam Grange, Be	eadlam
DESIGNATION:	Scheduled Monument	LIST ENTRY NUMBER:	1019341
CONDITION:	Extensive significant problems	TREND:	Declining
PRINCIPAL VULNERABILITY:	Arable ploughing	NEW ENTRY?:	No
OWNER TYPE:	Private	CONTACT:	Richard Butterfield 01904 601995
ITE NAME:	Lime kilns 400 metres south west of Furlands, Born	rowby / Kepwick	
DESIGNATION:	Scheduled Monument	LIST ENTRY NUMBER:	1021190
CONDITION:	Generally satisfactory but with significant localised problems	TREND:	Improving
PRINCIPAL VULNERABILITY:	Deterioration - in need of management	NEW ENTRY?:	No
OWNER TYPE:	Private	CONTACT:	Richard Butterfield 01904 601995
SITE NAME:	Round barrow 300 metres west of Quarry House,	Brandsby-cum-Stea	arsby
DESIGNATION:	Scheduled Monument	LIST ENTRY NUMBER:	1013602
CONDITION:	Extensive significant problems	TREND:	Improving
PRINCIPAL VULNERABILITY:	Bracken	NEW ENTRY?:	No
OWNER TYPE:	Private	CONTACT:	Richard Butterfield 01904 601995
ITE NAME:	St Giles medieval hospital, post-medieval farmstead Giles Farm, Brough with St. Giles	l and Iron Age occu	upation site immediately north of St
DESIGNATION:	Scheduled Monument	LIST ENTRY NUMBER:	1021210
CONDITION:	Generally satisfactory but with significant localised problems	TREND:	Declining
PRINCIPAL VULNERABILITY:	Natural erosion - extensive	NEW ENTRY?:	No
OWNER TYPE:	Private	CONTACT:	Richard Butterfield 01904 601995

- Immediate risk of further rapid deterioration or loss of fabric; no
- solution agreed. Immediate risk of further rapid deterioration or loss of fabric; solution agreed but not yet
- implemented.

 C Slow decay; no solution agreed.
- D Slow decay; solution agreed but F not yet implemented.

 E Under repair or in fair to good repair, but no user identified; or under threat of vacancy with no obvious new user (applicable only to buildings capable of beneficial use) use).

Repair scheme in progress and (where applicable) end use or user identified; or functionally redundant buildings with new use agreed but not yet implemented.

NOTE Last year's priority category is shown in brackets (otherwise, New Entry is noted).

ABBREVIATIONS

SITE NAME:	Cataractonium Roman forts and town, Brough with	St. Giles / Catteri	ck / Brompton-on-Swale
DESIGNATION:	Scheduled Monument, LB grade II	LIST ENTRY NUMBER:	1021181
CONDITION:	Generally satisfactory but with significant localised problems	TREND:	Declining
PRINCIPAL VULNERABILITY:	Vehicle damage/erosion - extensive	NEW ENTRY?:	No
OWNER TYPE:	Private	CONTACT:	Richard Butterfield 01904 601995
SITE NAME:	Hedon Howe tumulus, Burythorpe		
DESIGNATION:	Scheduled Monument	LIST ENTRY NUMBER:	1005487
CONDITION:	Generally unsatisfactory with major localised problems	TREND:	Declining
PRINCIPAL VULNERABILITY:	Arable ploughing	NEW ENTRY?:	No
OWNER TYPE:	Private	CONTACT:	Richard Butterfield 01904 601995
ITE NAME:	Bossall Hall: a quadrangular castle, Buttercrambe w	ith Bossall	
DESIGNATION:	Scheduled Monument, LB grade II	LIST ENTRY NUMBER:	1008016
CONDITION:	Generally satisfactory but with minor localised problems	TREND:	Declining
PRINCIPAL VULNERABILITY:	Drainage/dewatering	NEW ENTRY?:	No
OWNER TYPE:	Private	CONTACT:	Nicky Brown 01904 601985
SITE NAME:	Catterton Hall moated site and adjacent building pl	atform, Catterton	
DESIGNATION:	Scheduled Monument	LIST ENTRY NUMBER:	1017456
CONDITION:	Generally satisfactory but with significant localised problems	TREND:	Declining
PRINCIPAL VULNERABILITY:	Drainage/dewatering	NEW ENTRY?:	No
OWNER TYPE:	Private	CONTACT:	Nicky Brown 01904 601985
ITE NAME:	Cawthorne medieval settlement remains 150 metre	es north east of W	est Cawthorne, Cropton
DESIGNATION:	Scheduled Monument	LIST ENTRY NUMBER:	1018951
CONDITION:	Generally satisfactory but with minor localised problems	TREND:	Stable
PRINCIPAL VULNERABILITY:	Stock erosion - localised/limited	NEW ENTRY?:	No
OWNER TYPE:	Private	CONTACT:	Nicky Brown 01904 601985
ITE NAME:	Round barrow 350 metres north west of Hen Flatt	s, Cropton	
DESIGNATION:	Scheduled Monument	LIST ENTRY NUMBER:	1018408
CONDITION:	Extensive significant problems	TREND:	Declining
PRINCIPAL VULNERABILITY:	Arable ploughing	NEW ENTRY?:	No
OWNER TYPE:	Private	CONTACT:	Richard Butterfield 01904 601995
	Round barrow 550 metres north of High Nova Far	m, Cropton	
SITE NAME:			
SITE NAME: DESIGNATION:	Scheduled Monument	LIST ENTRY NUMBER:	1015440
		LIST ENTRY NUMBER: TREND:	1015440 Stable
DESIGNATION:	Scheduled Monument		

- Immediate risk of further rapid deterioration or loss of fabric; no
- solution agreed. Immediate risk of further rapid deterioration or loss of fabric; solution agreed but not yet
- implemented.

 C Slow decay; no solution agreed.
- D Slow decay; solution agreed but F not yet implemented.

 E Under repair or in fair to good repair, but no user identified; or under threat of vacancy with no obvious new user (applicable only to buildings capable of beneficial use) use).

Repair scheme in progress and (where applicable) end use or user identified; or functionally redundant buildings with new use agreed but not yet implemented.

NOTE Last year's priority category is shown in brackets (otherwise, New Entry is noted).

SITE NAME:	Medieval settlement of Dalton upon Tees and asso	ciated field system,	Dalton-on-Tees
DESIGNATION:	Scheduled Monument	LIST ENTRY NUMBER:	1019724
CONDITION:	Generally satisfactory but with significant localised problems	TREND:	Stable
PRINCIPAL VULNERABILITY:	Permitted development	NEW ENTRY?:	No
OWNER TYPE:	Private	CONTACT:	Richard Butterfield 01904 601995
ITE NAME:	Moated site immediately south of Danby Wiske ch	urch, Danby Wiske	with Lazenby
DESIGNATION:	Scheduled Monument	LIST ENTRY NUMBER:	1020346
CONDITION:	Generally satisfactory but with minor localised problems	TREND:	Stable
PRINCIPAL VULNERABILITY:	Gardening	NEW ENTRY?:	No
OWNER TYPE:	Private	CONTACT:	Richard Butterfield 01904 601995
SITE NAME:	Deighton moated site, Deighton		
DESIGNATION:	Scheduled Monument	LIST ENTRY NUMBER:	1004099
CONDITION:	Generally satisfactory but with minor localised problems	TREND:	Unknown
PRINCIPAL VULNERABILITY:	Drainage/dewatering	NEW ENTRY?:	No
OWNER TYPE:	Private	CONTACT:	Nicky Brown 01904 601985
ITE NAME:	Castle Hill moated site, 350 metres south of St Pet	er and St Paul's Ch	urch, Drax
PESIGNATION:	Scheduled Monument	LIST ENTRY NUMBER:	1017455
CONDITION:	Generally satisfactory but with significant localised problems	TREND:	Stable
PRINCIPAL VULNERABILITY:	Drainage/dewatering	NEW ENTRY?:	No
OWNER TYPE:	Private	CONTACT:	Nicky Brown 01904 601985
SITE NAME:	Bowl barrow 920 metres north of Betton Farm, Ea	st Ayton	
DESIGNATION:	Scheduled Monument	LIST ENTRY NUMBER:	1008129
CONDITION:	Extensive significant problems	TREND:	Declining
PRINCIPAL VULNERABILITY:	Arable ploughing	NEW ENTRY?:	No
OWNER TYPE:	Private	CONTACT:	Richard Butterfield 01904 601995
SITE NAME:	Two moated sites, the site of a dovecote and furth metres north of The Old Hall, East Layton / Carkir		res 120 metres north west and 180
DESIGNATION:	Scheduled Monument, part in CA	LIST ENTRY NUMBER:	1021039
CONDITION:	Generally satisfactory but with significant localised problems	TREND:	Stable
PRINCIPAL VULNERABILITY:	Drainage/dewatering	NEW ENTRY?:	No
OWNER TYPE:	Private	CONTACT:	Nicky Brown 01904 601985
ITE NAME:	Long barrow 630 metres north west of Scamridge	Farm, Ebberston ar	nd Yedingham / Allerston
DESIGNATION:	Scheduled Monument	LIST ENTRY NUMBER:	1020832
CONDITION:	Generally satisfactory but with significant localised problems	TREND:	Declining
PRINCIPAL VULNERABILITY:	Arable clipping	NEW ENTRY?:	No
OWNER TYPE:	Private	CONTACT:	Nicky Brown 01904 601985

- Immediate risk of further rapid deterioration or loss of fabric; no
- solution agreed.
 Immediate risk of further rapid deterioration or loss of fabric; solution agreed but not yet
- implemented.

 C Slow decay; no solution agreed.
- D Slow decay; solution agreed but F not yet implemented.

 E Under repair or in fair to good repair, but no user identified; or under threat of vacancy with no obvious new user (applicable only to buildings capable of beneficial use) use).

Repair scheme in progress and (where applicable) end use or user identified; or functionally redundant buildings with new use agreed but not yet implemented.

NOTE Last year's priority category is shown in brackets (otherwise, New Entry is noted).

ABBREVIATIONS

	TORISHINE CONTROL (CA)		
SITE NAME:	Roman signal station, Carr Naze, Filey		
DESIGNATION:	Scheduled Monument	LIST ENTRY NUMBER:	1004187
CONDITION:	Extensive significant problems	TREND:	Declining
PRINCIPAL VULNERABILITY:	Coastal erosion	NEW ENTRY?:	No
OWNER TYPE:	Local authority	CONTACT:	Nicky Brown 01904 601985
SITE NAME:	Round barrow on Flixton Wold, Folkton		
DESIGNATION:	Scheduled Monument	LIST ENTRY NUMBER:	1004113
CONDITION:	Extensive significant problems	TREND:	Declining
PRINCIPAL VULNERABILITY:	Arable ploughing	NEW ENTRY?:	No
OWNER TYPE:	Private	CONTACT:	Nicky Brown 01904 601985
ITE NAME:	Round barrow on Flotmanby Brow, Folkton		
DESIGNATION:	Scheduled Monument	LIST ENTRY NUMBER:	1004096
CONDITION:	Unknown	TREND:	Unknown
PRINCIPAL VULNERABILITY:	Arable ploughing	NEW ENTRY?:	No
OWNER TYPE:	Private	CONTACT:	Nicky Brown 01904 601985
ITE NAME:	Round barrow south of Long Plantation, Folkton		
DESIGNATION:	Scheduled Monument	LIST ENTRY NUMBER:	1004539
CONDITION:	Extensive significant problems	TREND:	Declining
PRINCIPAL VULNERABILITY:	Arable ploughing	NEW ENTRY?:	No
OWNER TYPE:	Private	CONTACT:	Nicky Brown 01904 601985
SITE NAME:	Boythorpe settlement site, Foxholes		
DESIGNATION:	Scheduled Monument	LIST ENTRY NUMBER:	1004059
CONDITION:	Extensive significant problems	TREND:	Declining
PRINCIPAL VULNERABILITY:	Arable ploughing	NEW ENTRY?:	No
OWNER TYPE:	Private	CONTACT:	Nicky Brown 01904 601985
ITE NAME:	Settlement site at Butterwick, Foxholes		
DESIGNATION:	Scheduled Monument	LIST ENTRY NUMBER:	1004047
CONDITION:	Extensive significant problems	TREND:	Declining
PRINCIPAL VULNERABILITY:	Arable ploughing	NEW ENTRY?:	No
OWNER TYPE:	Private	CONTACT:	Nicky Brown 01904 601985
ITE NAME:	Round barrow 350 metres NNE of High Baxtonho	we, Fryton	
DESIGNATION:	Scheduled Monument	LIST ENTRY NUMBER:	1013681
CONDITION:	Extensive significant problems	TREND:	Declining
PRINCIPAL VULNERABILITY:	Arable ploughing	NEW ENTRY?:	No
OWNER TYPE:	Private	CONTACT:	Richard Butterfield 01904 601995
SITE NAME:	Round barrow 350 metres north east of Hollin Hil	I, Fryton	
	Round barrow 350 metres north east of Hollin Hil Scheduled Monument	I, Fryton LIST ENTRY NUMBER:	1013690
SITE NAME: DESIGNATION: CONDITION:	Scheduled Monument Generally satisfactory but with significant localised		1013690 Improving
DESIGNATION:	Scheduled Monument	LIST ENTRY NUMBER:	

- Immediate risk of further rapid deterioration or loss of fabric; no
- solution agreed.
 Immediate risk of further rapid deterioration or loss of fabric; solution agreed but not yet implemented.
- C Slow decay; no solution agreed.
- D Slow decay; solution agreed but F not yet implemented.

 E Under repair or in fair to good repair, but no user identified; or under threat of vacancy with no obvious new user (applicable only to buildings capable of beneficial use) use).

Repair scheme in progress and (where applicable) end use or user identified; or functionally redundant buildings with new use agreed but not yet implemented.

NOTE Last year's priority category is shown in brackets (otherwise, New Entry is noted).

ABBREVIATIONS

SITE NAME:	Round barrow 400 metres north east of Hollin	Hill, Fryton	
DESIGNATION:	Scheduled Monument	LIST ENTRY NUMBER:	1013691
CONDITION:	Generally unsatisfactory with major localised problems	TREND:	Improving
PRINCIPAL VULNERABILITY:	Forestry	NEW ENTRY?:	No
OWNER TYPE:	Private	CONTACT:	Richard Butterfield 01904 601995
SITE NAME:	Round barrow 800 metres north east of High B	axtonhowe, Fryton	
DESIGNATION:	Scheduled Monument	LIST ENTRY NUMBER:	1013688
CONDITION:	Generally unsatisfactory with major localised problems	TREND:	Improving
PRINCIPAL VULNERABILITY:	Forestry	NEW ENTRY?:	No
OWNER TYPE:	Private	CONTACT:	Richard Butterfield 01904 601995
SITE NAME:	Round barrow 450 metres south west of Coney	Hill Farm, Gilling Eas	t
DESIGNATION:	Scheduled Monument	LIST ENTRY NUMBER:	1014082
CONDITION:	Extensive significant problems	TREND:	Declining
PRINCIPAL VULNERABILITY:	Arable ploughing	NEW ENTRY?:	No
OWNER TYPE:	Private	CONTACT:	Richard Butterfield 01904 601995
SITE NAME:	Round barrow 500 metres SSW of Coney Hill F	arm, Gilling East	
DESIGNATION:	Scheduled Monument	LIST ENTRY NUMBER:	1014083
CONDITION:	Extensive significant problems	TREND:	Unknown
PRINCIPAL VULNERABILITY:	Arable clipping	NEW ENTRY?:	No
OWNER TYPE:	Private	CONTACT:	Richard Butterfield 01904 601995
SITE NAME:	Round barrow 530 metres NNW of Maidenswo	orth Farm, Grimstone	
DESIGNATION:	Scheduled Monument	LIST ENTRY NUMBER:	1013599
CONDITION:	Generally unsatisfactory with major localised problems	TREND:	Improving
PRINCIPAL VULNERABILITY:	Bracken	NEW ENTRY?:	No
OWNER TYPE:	Private	CONTACT:	Richard Butterfield 01904 601995
SITE NAME:	Round barrow 400 metres SSW of Low Gaterle	y Cottages, Hendersk	celfe
DESIGNATION:	Scheduled Monument, RPG grade I	LIST ENTRY NUMBER:	1013694
CONDITION:	Generally unsatisfactory with major localised problems	TREND:	Improving
PRINCIPAL VULNERABILITY:	Forestry	NEW ENTRY?:	No
OWNER TYPE:	Private	CONTACT:	Richard Butterfield 01904 601995
SITE NAME:	East Heslerton Brow barrow group: a bowl barr	ow 1,300 metres east	t of Manor Wold Farm, Heslerton
DESIGNATION:	Scheduled Monument	LIST ENTRY NUMBER:	1011579
CONDITION:	Extensive significant problems	TREND:	Declining
PRINCIPAL VULNERABILITY:	Arable ploughing	NEW ENTRY?:	No
THINGIP TO ELECT OF THE	1 0 0		
OWNER TYPE:	Private	CONTACT:	Richard Butterfield 01904 601995

- Immediate risk of further rapid deterioration or loss of fabric; no
- solution agreed. Immediate risk of further rapid deterioration or loss of fabric; solution agreed but not yet
- implemented.

 C Slow decay; no solution agreed.
- D Slow decay; solution agreed but F not yet implemented.

 E Under repair or in fair to good repair, but no user identified; or under threat of vacancy with no obvious new user (applicable only to buildings capable of beneficial use) use).

Repair scheme in progress and (where applicable) end use or user identified; or functionally redundant buildings with new use agreed but not yet implemented.

NOTE Last year's priority category is shown in brackets (otherwise, New Entry is noted).

ABBREVIATIONS

HERITAGE AT RISK 2023 / NOI	RTH EAST AND YORKSHIRE / NORTH YORKSHIRE COUNCIL (UA)		
SITE NAME:	New Bield round barrow and ringwork, Heslerton		
DESIGNATION:	Scheduled Monument	LIST ENTRY NUMBER:	1004105
CONDITION:	Extensive significant problems	TREND:	Declining
PRINCIPAL VULNERABILITY:	Arable ploughing	NEW ENTRY?:	No
OWNER TYPE:	Private	CONTACT:	Nicky Brown 01904 601985
SITE NAME:	Round barrow 250 metres ENE of High Baxtonho	we, Hovingham / Fr	yton
DESIGNATION:	Scheduled Monument	LIST ENTRY NUMBER:	1013682
CONDITION:	Generally satisfactory but with significant localised problems	TREND:	Improving
PRINCIPAL VULNERABILITY:	Animal burrowing - Rabbit - localised/limited	NEW ENTRY?:	No
OWNER TYPE:	Private	CONTACT:	Richard Butterfield 01904 601995
SITE NAME:	Round barrow south of Grange Farm, Hunmanby		
DESIGNATION:	Scheduled Monument	LIST ENTRY NUMBER:	1004093
CONDITION:	Extensive significant problems	TREND:	Declining
PRINCIPAL VULNERABILITY:	Arable ploughing	NEW ENTRY?:	No
OWNER TYPE:	Private	CONTACT:	Nicky Brown 01904 601985
SITE NAME:	Medieval village of Hunton and field system, Hunto	n	
DESIGNATION:	Scheduled Monument	LIST ENTRY NUMBER:	1018380
CONDITION:	Generally satisfactory but with significant localised problems	TREND:	Declining
PRINCIPAL VULNERABILITY:	Permitted development	NEW ENTRY?:	No
OWNER TYPE:	Private	CONTACT:	Richard Butterfield 01904 601995
SITE NAME:	Henge monument 300 metres north of Nunwick, I	Hutton Conyers	
DESIGNATION:	Scheduled Monument	LIST ENTRY NUMBER:	1012724
CONDITION:	Extensive significant problems	TREND:	Declining
PRINCIPAL VULNERABILITY:	Arable ploughing	NEW ENTRY?:	No
OWNER TYPE:	Private	CONTACT:	Nicky Brown 01904 601985
SITE NAME:	Hutton Hall (site of), Hutton Conyers		
DESIGNATION:	Scheduled Monument	LIST ENTRY NUMBER:	1004074
CONDITION:	Generally satisfactory but with significant localised problems	TREND:	Stable
PRINCIPAL VULNERABILITY:	Drainage/dewatering	NEW ENTRY?:	No
OWNER TYPE:	Private	CONTACT:	Nicky Brown 01904 601985
SITE NAME:	Round barrow in Harland's Plantation, Hutton Cor	nyers	
DESIGNATION:	Scheduled Monument	LIST ENTRY NUMBER:	1009785
CONDITION:	Generally unsatisfactory with major localised problems	TREND:	Declining
PRINCIPAL VULNERABILITY:	Forestry	NEW ENTRY?:	No
OWNER TYPE:	Private	CONTACT:	Nicky Brown 01904 601985

- Immediate risk of further rapid deterioration or loss of fabric; no
- solution agreed.
 Immediate risk of further rapid deterioration or loss of fabric; solution agreed but not yet
- implemented.

 C Slow decay; no solution agreed.
- D Slow decay; solution agreed but F not yet implemented.

 E Under repair or in fair to good repair, but no user identified; or under threat of vacancy with no obvious new user (applicable only to buildings capable of beneficial use) use).

Repair scheme in progress and (where applicable) end use or user identified; or functionally redundant buildings with new use agreed but not yet implemented.

NOTE Last year's priority category is shown in brackets (otherwise, New Entry is noted).

ABBREVIATIONS

SITE NAME:	Moated site known as Vivers Hill Castle, 300 metro	es north east of the	parish church, Kirkbymoorside	
DESIGNATION:	Scheduled Monument	LIST ENTRY NUMBER:	1015811	
CONDITION:	Generally satisfactory but with significant localised problems	TREND:	Declining	
PRINCIPAL VULNERABILITY:	Scrub/tree growth	NEW ENTRY?:	No	
OWNER TYPE:	Private	CONTACT:	Richard Butterfield 01904 601995	
SITE NAME:	Starfits round barrow, 450 metres north east of St	arfits House, Kirkb	ymoorside	
DESIGNATION:	Scheduled Monument	LIST ENTRY NUMBER:	1015810	
CONDITION:	Extensive significant problems	TREND:	Declining	
PRINCIPAL VULNERABILITY:	Arable ploughing	NEW ENTRY?:	No	
OWNER TYPE:	Private	CONTACT:	Nicky Brown 01904 601985	
SITE NAME:	Three bowl barrows 200 metres west of Belle Vue	Farm, Luttons		
DESIGNATION:	Scheduled Monument	LIST ENTRY NUMBER:	1011514	
CONDITION:	Extensive significant problems	TREND:	Declining	
PRINCIPAL VULNERABILITY:	Arable ploughing	NEW ENTRY?:	No	
OWNER TYPE:	Private	CONTACT:	Richard Butterfield 01904 601995	
SITE NAME:	Medieval monastic fishponds immediately east of Park House, Markington with Wallerthwaite			
DESIGNATION:	Scheduled Monument, WHS	LIST ENTRY NUMBER:	1018691	
CONDITION:	Generally unsatisfactory with major localised problems	TREND:	Declining	
PRINCIPAL VULNERABILITY:	Vehicle damage/erosion - extensive	NEW ENTRY?:	No	
OWNER TYPE:	Private	CONTACT:	Nicky Brown 01904 601985	
SITE NAME:	Section of Scots Dyke linear boundary east of Lang	dale Rush, Melsont	ру	
DESIGNATION:	Scheduled Monument	LIST ENTRY NUMBER:	1014240	
CONDITION:	Generally satisfactory but with significant localised problems	TREND:	Stable	
PRINCIPAL VULNERABILITY:	Scrub/tree growth	NEW ENTRY?:	No	
OWNER TYPE:	Private	CONTACT:	Richard Butterfield 01904 601995	
SITE NAME:	William's Hill, Middleham			
DESIGNATION:	Scheduled Monument, part in CA	LIST ENTRY NUMBER:	1004907	
CONDITION:	Generally satisfactory but with significant localised problems	TREND:	Declining	
PRINCIPAL VULNERABILITY:	Stock erosion - extensive	NEW ENTRY?:	No	
OWNER TYPE:	Private	CONTACT:	Richard Butterfield 01904 601995	
SITE NAME:	Middleton Heights round barrow, Middleton			
DESIGNATION:	Scheduled Monument	LIST ENTRY NUMBER:	1003258	
CONDITION:	Extensive significant problems	TREND:	Declining	
PRINCIPAL VULNERABILITY:	Arable ploughing	NEW ENTRY?:	No	
OWNER TYPE:	Private	CONTACT:	Nicky Brown 01904 601985	

- Immediate risk of further rapid deterioration or loss of fabric; no
- B Immediate risk of further rapid deterioration or loss of fabric; solution agreed but not yet implemented.

 C Slow decay; no solution agreed.

- D Slow decay; solution agreed but not yet implemented.

 E Under repair or in fair to good repair, but no user identified; or under threat of vacancy with no obvious new user (applicable only to buildings capable of beneficial use) use).

Repair scheme in progress and (where applicable) end use or user identified; or functionally redundant buildings with new use agreed but not yet implemented.

NOTE Last year's priority category is shown in brackets (otherwise, New Entry is noted).

ABBREVIATIONS

SITE NAME:	Scurff Hall moated site, Newland		
DESIGNATION:	Scheduled Monument	LIST ENTRY NUMBER:	1017485
CONDITION:	Generally satisfactory but with significant localised problems	TREND:	Unknown
PRINCIPAL VULNERABILITY:	Drainage/dewatering	NEW ENTRY?:	No
OWNER TYPE:	Private	CONTACT:	Nicky Brown 01904 601985
SITE NAME:	Black Howe round barrow, Newton		
DESIGNATION:	Scheduled Monument	LIST ENTRY NUMBER:	1019777
CONDITION:	Generally satisfactory but with significant localised problems	TREND:	Improving
PRINCIPAL VULNERABILITY:	Bracken	NEW ENTRY?:	No
OWNER TYPE:	Private	CONTACT:	Richard Butterfield 01904 601995
SITE NAME:	Toulston medieval village, manor house site and ea	rly garden earthwo	rks, Newton Kyme cum Toulston
DESIGNATION:	Scheduled Monument	LIST ENTRY NUMBER:	1017922
CONDITION:	Generally satisfactory but with minor localised problems	TREND:	Stable
PRINCIPAL VULNERABILITY:	Permitted development	NEW ENTRY?:	No
OWNER TYPE:	Private	CONTACT:	Nicky Brown 01904 601985
SITE NAME:	Two Roman forts, two Roman camps, vicus, Iron Amonument west of Newton Kyme, Newton Kyme	Age enclosure, Bror cum Toulston	nze Age barrows and Neolithic heng
DESIGNATION:	Scheduled Monument	LIST ENTRY NUMBER:	1017693
CONDITION:	Extensive significant problems	TREND:	Declining
PRINCIPAL VULNERABILITY:	Arable ploughing	NEW ENTRY?:	No
OWNER TYPE:	Private	CONTACT:	Nicky Brown 01904 601985
SITE NAME:	Howe Hill motte and bailey castle, North Deightor	ı	
DESIGNATION:	Scheduled Monument	LIST ENTRY NUMBER:	1015541
CONDITION:	Generally unsatisfactory with major localised problems	TREND:	Declining
PRINCIPAL VULNERABILITY:	Animal burrowing - Badger - extensive	NEW ENTRY?:	No
OWNER TYPE:	Private	CONTACT:	Nicky Brown 01904 601985
SITE NAME:	Section of cross ridge dyke and earthworks in Rom	nan Plantation, Oul	ston Moor, Oulston
DESIGNATION:	Scheduled Monument, part in RPG grade II	LIST ENTRY NUMBER:	1013438
CONDITION:	Generally unsatisfactory with major localised problems	TREND:	Improving
PRINCIPAL VULNERABILITY:	Bracken	NEW ENTRY?:	No
OWNER TYPE:	Private	CONTACT:	Richard Butterfield 01904 601995
SITE NAME:	Round barrow 400 metres north east of Haugh Rig	gg, Pickering	
DESIGNATION:	Scheduled Monument	LIST ENTRY NUMBER:	1019778
CONDITION:	Extensive significant problems	TREND:	Declining
PRINCIPAL VULNERABILITY:	Arable ploughing	NEW ENTRY?:	No
OWNER TYPE:	Private	CONTACT:	Richard Butterfield 01904 601995

- Immediate risk of further rapid deterioration or loss of fabric; no
- solution agreed. Immediate risk of further rapid deterioration or loss of fabric; solution agreed but not yet implemented.
- C Slow decay; no solution agreed.
- D Slow decay; solution agreed but not yet implemented.

 E Under repair or in fair to good repair, but no user identified; or under threat of vacancy with no obvious new user (applicable only to buildings capable of beneficial use). use).

Repair scheme in progress and (where applicable) end use or user identified; or functionally redundant buildings with new use agreed but not yet implemented.

NOTE Last year's priority category is shown in brackets (otherwise, New Entry is noted).

ABBREVIATIONS

SITE NAME:	Round barrow 570 metres south of Saintoft Grang	e, Pickering	
DESIGNATION:	Scheduled Monument	LIST ENTRY NUMBER:	1020115
CONDITION:	Extensive significant problems	TREND:	Stable
PRINCIPAL VULNERABILITY:	Arable ploughing	NEW ENTRY?:	No
OWNER TYPE:	Private	CONTACT:	Richard Butterfield 01904 601995
SITE NAME:	Round barrow 600 metres SSW of Saintoft Grange	e, Pickering	
DESIGNATION:	Scheduled Monument	LIST ENTRY NUMBER:	1020114
CONDITION:	Extensive significant problems	TREND:	Stable
PRINCIPAL VULNERABILITY:	Arable ploughing	NEW ENTRY?:	No
OWNER TYPE:	Private	CONTACT:	Richard Butterfield 01904 601995
SITE NAME:	Danes Hills square barrow cemetery, 300 metres s	south of Adamson F	arm, Riccall / Skipwith
DESIGNATION:	Scheduled Monument	LIST ENTRY NUMBER:	1018603
CONDITION:	Generally unsatisfactory with major localised problems	TREND:	Stable
PRINCIPAL VULNERABILITY:	Plant growth	NEW ENTRY?:	No
OWNER TYPE:	Private	CONTACT:	Nicky Brown 01904 601985
SITE NAME:	Section of Scots Dyke linear boundary and portion Richmond / Easby	of field system 100	metres east of Whitefields Farm,
DESIGNATION:	Scheduled Monument	LIST ENTRY NUMBER:	1013777
CONDITION:	Generally satisfactory but with significant localised problems	TREND:	Declining
PRINCIPAL VULNERABILITY:	Permitted development	NEW ENTRY?:	No
OWNER TYPE:	Private	CONTACT:	Richard Butterfield 01904 601995
SITE NAME:	Iron Age barrow cemetery, East Field, Rillington		
DESIGNATION:	Scheduled Monument	LIST ENTRY NUMBER:	1004072
CONDITION:	Generally unsatisfactory with major localised problems	TREND:	Declining
PRINCIPAL VULNERABILITY:	Metal detecting - unlicensed	NEW ENTRY?:	No
OWNER TYPE:	Private	CONTACT:	Nicky Brown 01904 601985
SITE NAME:	Paradise Lodge moated site and grange of the Prior	r of Bolton, Ryther	cum Ossendyke
DESIGNATION:	Scheduled Monument	LIST ENTRY NUMBER:	1008225
CONDITION:	Generally satisfactory but with significant localised problems	TREND:	Declining
PRINCIPAL VULNERABILITY:	Drainage/dewatering	NEW ENTRY?:	No
OWNER TYPE:	Local authority	CONTACT:	Nicky Brown 01904 601985
SITE NAME:	Moated site and ridge and furrow cultivation 230 n	netres south east o	f Manor Farm, Scackleton
Designation:	Scheduled Monument	LIST ENTRY NUMBER:	1015491
	Generally satisfactory but with significant localised	TREND:	Unknown
CONDITION:	problems		
CONDITION: PRINCIPAL VULNERABILITY:		NEW ENTRY?:	No
	problems	NEW ENTRY?: CONTACT:	

- Immediate risk of further rapid deterioration or loss of fabric; no
- solution agreed. Immediate risk of further rapid deterioration or loss of fabric; solution agreed but not yet
- implemented.

 C Slow decay; no solution agreed.
- D Slow decay; solution agreed but F not yet implemented.

 E Under repair or in fair to good repair, but no user identified; or under threat of vacancy with no obvious new user (applicable only to buildings capable of beneficial use) use).

Repair scheme in progress and (where applicable) end use or user identified; or functionally redundant buildings with new use agreed but not yet implemented.

NOTE Last year's priority category is shown in brackets (otherwise, New Entry is noted).

ABBREVIATIONS

SITE NAME:	Round barrow on Knapton Brow, Scampston		
DESIGNATION:	Scheduled Monument	LIST ENTRY NUMBER:	1004109
CONDITION:	Extensive significant problems	TREND:	Declining
PRINCIPAL VULNERABILITY:	Arable ploughing	NEW ENTRY?:	No
OWNER TYPE:	Private	CONTACT:	Nicky Brown 01904 601985
SITE NAME:	Part of Leppington medieval village, a moated site a Scrayingham	and site of the form	er parish church of St Helen,
DESIGNATION:	Scheduled Monument	LIST ENTRY NUMBER:	1011515
CONDITION:	Generally satisfactory but with significant localised problems	TREND:	Unknown
PRINCIPAL VULNERABILITY:	Vehicle damage/erosion - moderate	NEW ENTRY?:	No
OWNER TYPE:	Private	CONTACT:	Nicky Brown 01904 601985
SITE NAME:	Section of linear earthwork on Seamer Moor Hill, S	Seamer	
DESIGNATION:	Scheduled Monument	LIST ENTRY NUMBER:	1008135
CONDITION:	Generally satisfactory but with significant localised problems	TREND:	Stable
PRINCIPAL VULNERABILITY:	Bracken	NEW ENTRY?:	No
OWNER TYPE:	Government or agency	CONTACT:	Richard Butterfield 01904 601995
SITE NAME:	Star Carr Early Mesolithic settlement site, 960 met	res NNW of Woo	dhouse Farm, Seamer
DESIGNATION:	Scheduled Monument	LIST ENTRY NUMBER:	1401425
CONDITION:	Extensive significant problems	TREND:	Declining
PRINCIPAL VULNERABILITY:	Drainage/dewatering	NEW ENTRY?:	No
OWNER TYPE:	Private	CONTACT:	Nicky Brown 01904 601985
SITE NAME:	Thorpe Hall moated monastic grange, Selby		
DESIGNATION:	Scheduled Monument, LB grade II	LIST ENTRY NUMBER:	1017460
CONDITION:	Generally satisfactory but with minor localised problems	TREND:	Unknown
PRINCIPAL VULNERABILITY:	Drainage/dewatering	NEW ENTRY?:	No
OWNER TYPE:	Private	CONTACT:	Nicky Brown 01904 601985
SITE NAME:	Round barrow north east of Lawson's Wold Barn,	Sherburn	
DESIGNATION:	Scheduled Monument	LIST ENTRY NUMBER:	1003140
CONDITION:	Extensive significant problems	TREND:	Declining
PRINCIPAL VULNERABILITY:	Arable ploughing	NEW ENTRY?:	No
OWNER TYPE:	Private	CONTACT:	Nicky Brown 01904 601985
SITE NAME:	Danes Hills square barrow cemetery on Crook Mc	oor, Skipwith	
	Scheduled Monument	LIST ENTRY NUMBER:	1016619
DESIGNATION:	Scheduled Monument		
DESIGNATION: CONDITION:	Generally satisfactory but with significant localised problems	TREND:	Declining
CONDITION:	Generally satisfactory but with significant localised	TREND: NEW ENTRY?:	Declining No
	Generally satisfactory but with significant localised problems		-

- Immediate risk of further rapid deterioration or loss of fabric; no
- solution agreed. Immediate risk of further rapid deterioration or loss of fabric; solution agreed but not yet
- implemented.

 C Slow decay; no solution agreed.
- D Slow decay; solution agreed but F not yet implemented.

 E Under repair or in fair to good repair, but no user identified; or under threat of vacancy with no obvious new user (applicable only to buildings capable of beneficial use) use).

Repair scheme in progress and (where applicable) end use or user identified; or functionally redundant buildings with new use agreed but not yet implemented.

NOTE Last year's priority category is shown in brackets (otherwise, New Entry is noted).

ABBREVIATIONS

SITE NAME:	Moated site and fishpond 140 metres south of St H	lelen's Church, Skip	owith
DESIGNATION:	Scheduled Monument	LIST ENTRY NUMBER:	1015543
CONDITION:	Generally satisfactory but with significant localised problems	TREND:	Improving
PRINCIPAL VULNERABILITY:	Drainage/dewatering	NEW ENTRY?:	No
OWNER TYPE:	Private	CONTACT:	Nicky Brown 01904 601985
SITE NAME:	Round barrow on Skipwith Common, 800 metres	south east of Adam	son Farm, Skipwith
DESIGNATION:	Scheduled Monument	LIST ENTRY NUMBER:	1018604
CONDITION:	Generally unsatisfactory with major localised problems	TREND:	Declining
PRINCIPAL VULNERABILITY:	Plant growth	NEW ENTRY?:	No
OWNER TYPE:	Private	CONTACT:	Nicky Brown 01904 601985
SITE NAME:	Round barrow on Skipwith Common, 810 metres	south of Skipwith C	Church, Skipwith
DESIGNATION:	Scheduled Monument	LIST ENTRY NUMBER:	1018601
CONDITION:	Generally unsatisfactory with major localised problems	TREND:	Declining
PRINCIPAL VULNERABILITY:	Plant growth	NEW ENTRY?:	No
OWNER TYPE:	Private	CONTACT:	Nicky Brown 01904 601985
SITE NAME:	Round barrow on Skipwith Common, 830 metres	south east of Adam	·
DESIGNATION:	Scheduled Monument	LIST ENTRY NUMBER:	1018605
CONDITION:	Generally unsatisfactory with major localised problems	TREND:	Declining
PRINCIPAL VULNERABILITY:	Plant growth	NEW ENTRY?:	No
OWNER TYPE:	Private	CONTACT:	Nicky Brown 01904 601985
SITE NAME:	Iron Age barrow cemetery, Slingsby		
DESIGNATION:	Scheduled Monument	LIST ENTRY NUMBER:	1004067
CONDITION:	Extensive significant problems	TREND:	Unknown
PRINCIPAL VULNERABILITY:	Arable ploughing	NEW ENTRY?:	No
OWNER TYPE:	Private	CONTACT:	Richard Butterfield 01904 601995
SITE NAME:	Steeton Hall medieval magnate's residence and mar	norial centre, South	Milford
DESIGNATION:	Scheduled Monument, 3 LBs	LIST ENTRY NUMBER:	1015504
CONDITION:	Generally satisfactory but with significant localised problems	TREND:	Declining
PRINCIPAL VULNERABILITY:	Permitted development	NEW ENTRY?:	No
OWNER TYPE:	Private	CONTACT:	Nicky Brown 01904 601985
SITE NAME:	Section of the Scots Dyke linear boundary 225 met	tres south of St Ma	rtin's Priory, St. Martin's
DESIGNATION:	Scheduled Monument	LIST ENTRY NUMBER:	1018143
CONDITION:	Generally satisfactory but with significant localised problems	TREND:	Declining
PRINCIPAL VULNERABILITY:	Dumping	NEW ENTRY?:	No
OWNER TYPE:	Local authority	CONTACT:	Richard Butterfield 01904 601995

- Immediate risk of further rapid deterioration or loss of fabric; no
- solution agreed. Immediate risk of further rapid deterioration or loss of fabric; solution agreed but not yet implemented.
- C Slow decay; no solution agreed.
- D Slow decay; solution agreed but F not yet implemented.

 E Under repair or in fair to good repair, but no user identified; or under threat of vacancy with no obvious new user (applicable only to buildings capable of beneficial use) use).

Repair scheme in progress and (where applicable) end use or user identified; or functionally redundant buildings with new use agreed but not yet implemented.

NOTE Last year's priority category is shown in brackets (otherwise, New Entry is noted).

ABBREVIATIONS

SITE NAME:	A moated site 100 metres east of St Mary Magd	alene's Church, Thirsk	
DESIGNATION:	Scheduled Monument, CA	LIST ENTRY NUMBER:	1008179
CONDITION:	Generally unsatisfactory with major localised problems	TREND:	Declining
PRINCIPAL VULNERABILITY:	Drainage/dewatering	NEW ENTRY?:	No
OWNER TYPE:	Private	CONTACT:	Nicky Brown 01904 601985
SITE NAME:	Barrow west of Bradeham Farm, Thixendale		
DESIGNATION:	Scheduled Monument	LIST ENTRY NUMBER:	1004170
CONDITION:	Extensive significant problems	TREND:	Improving
PRINCIPAL VULNERABILITY:	Arable ploughing	NEW ENTRY?:	No
OWNER TYPE:	Private	CONTACT:	Nicky Brown 01904 601985
SITE NAME:	Hanging Grimston barrow group: a bowl barrow	v 300 metres east of S	tone Sleights Farm, Thixendale
DESIGNATION:	Scheduled Monument	LIST ENTRY NUMBER:	1007906
CONDITION:	Extensive significant problems	TREND:	Declining
PRINCIPAL VULNERABILITY:	Arable ploughing	NEW ENTRY?:	No
OWNER TYPE:	Private	CONTACT:	Richard Butterfield 01904 601995
SITE NAME:	Hanging Grimston barrow group: a bowl barrow	v 650 metres south w	est of Thixendale Grange, Thixendale
DESIGNATION:	Scheduled Monument	LIST ENTRY NUMBER:	1008481
CONDITION:	Extensive significant problems	TREND:	Declining
PRINCIPAL VULNERABILITY:	Arable ploughing	NEW ENTRY?:	No
OWNER TYPE:	Private	CONTACT:	Richard Butterfield 01904 601995
SITE NAME:	Hanging Grimston barrow group: a long barrow prehistoric linear boundary, Thixendale	400 metres east of V	Vold Farm, incorporating part of a
DESIGNATION:	Scheduled Monument	LIST ENTRY NUMBER:	1007922
CONDITION:	Extensive significant problems	TREND:	Declining
PRINCIPAL VULNERABILITY:	Arable ploughing	NEW ENTRY?:	No
OWNER TYPE:	Private	CONTACT:	Richard Butterfield 01904 601995
SITE NAME:	Hanging Grimston barrow group: four bowl bar Grange, Thixendale	rows and part of a cro	oss dyke 600 metres SSW of Thixendale
DESIGNATION:	Scheduled Monument	LIST ENTRY NUMBER:	1008484
CONDITION:	Extensive significant problems	TREND:	Declining
PRINCIPAL VULNERABILITY:	Arable ploughing	NEW ENTRY?:	No
OWNER TYPE:	Private	CONTACT:	Richard Butterfield 01904 601995
SITE NAME:	Hanging Grimston barrow group: four bowl bar	rows on Uncleby Stoc	pp, Thixendale
DESIGNATION:	Scheduled Monument	LIST ENTRY NUMBER:	1008474
CONDITION:	Generally unsatisfactory with major localised problems	TREND:	Declining
PRINCIPAL VULNERABILITY:	Arable ploughing	NEW ENTRY?:	No
OWNER TYPE:	Private	CONTACT:	Richard Butterfield 01904 601995

- Immediate risk of further rapid deterioration or loss of fabric; no
- solution agreed. Immediate risk of further rapid deterioration or loss of fabric; solution agreed but not yet
- implemented.

 C Slow decay; no solution agreed.
- D Slow decay; solution agreed but F not yet implemented.

 E Under repair or in fair to good repair, but no user identified; or under threat of vacancy with no obvious new user (applicable only to buildings capable of beneficial use) use).

Repair scheme in progress and (where applicable) end use or user identified; or functionally redundant buildings with new use agreed but not yet implemented.

NOTE Last year's priority category is shown in brackets (otherwise, New Entry is noted).

ABBREVIATIONS

SITE NAME:	Hanging Grimston barrow group: three bowl barrows 600 metres south west of Thixendale Grange, Thixendale			
DESIGNATION:	Scheduled Monument	LIST ENTRY NUMBER:	1008483	
CONDITION:	Extensive significant problems	TREND:	Declining	
PRINCIPAL VULNERABILITY:	Arable ploughing	NEW ENTRY?:	No	
OWNER TYPE:	Private	CONTACT:	Richard Butterfield 01904 601995	
ITE NAME:	Round barrow south east of Gill's Farm, Thixendal	e		
DESIGNATION:	Scheduled Monument	LIST ENTRY NUMBER:	1004537	
CONDITION:	Extensive significant problems	TREND:	Declining	
RINCIPAL VULNERABILITY:	Arable ploughing	NEW ENTRY?:	No	
OWNER TYPE:	Private	CONTACT:	Richard Butterfield 01904 601995	
TE NAME:	Round barrows south of Gill's Farm, Thixendale			
DESIGNATION:	Scheduled Monument	LIST ENTRY NUMBER:	1004149	
CONDITION:	Extensive significant problems	TREND:	Declining	
RINCIPAL VULNERABILITY:	Arable ploughing	NEW ENTRY?:	No	
OWNER TYPE:	Private	CONTACT:	Richard Butterfield 01904 601995	
ITE NAME:	Round barrows south west of Riggs Farm, Thixendale			
esignation:	Scheduled Monument	LIST ENTRY NUMBER:	1004554	
ONDITION:	Extensive significant problems	TREND:	Declining	
RINCIPAL VULNERABILITY:	Arable ploughing	NEW ENTRY?:	No	
OWNER TYPE:	Private	CONTACT:	Richard Butterfield 01904 601995	
ITE NAME:	Round barrow known as Gospel Hill, 80 metres so	uth west of Pasture	e House, Thornton Watlass	
DESIGNATION:	Scheduled Monument	LIST ENTRY NUMBER:	1018922	
CONDITION:	Generally satisfactory but with significant localised problems	TREND:	Unknown	
RINCIPAL VULNERABILITY:	Arable clipping	NEW ENTRY?:	No	
OWNER TYPE:	Private	CONTACT:	Richard Butterfield 01904 601995	
SITE NAME:	Maiden Bower and Cock Lodge: a motte and bailey outwork, Topcliffe	castle, moated site	e, windmill mound and associated line	
DESIGNATION:	Scheduled Monument	LIST ENTRY NUMBER:	1011612	
CONDITION:	Generally satisfactory but with minor localised problems	TREND:	Stable	
PRINCIPAL VULNERABILITY:	Vehicle damage/erosion - moderate	NEW ENTRY?:	No	
OWNER TYPE:	Private	CONTACT:	Richard Butterfield 01904 601995	
ITE NAME:	Round barrow east of Weaverthorpe Ling, Weave	rthorpe		
DESIGNATION:	Scheduled Monument	LIST ENTRY NUMBER:	1004098	
CONDITION:	Extensive significant problems	TREND:	Declining	
RINCIPAL VULNERABILITY:	Arable ploughing	NEW ENTRY?:	No	

- Immediate risk of further rapid deterioration or loss of fabric; no
- solution agreed. Immediate risk of further rapid deterioration or loss of fabric; solution agreed but not yet
- implemented.

 C Slow decay; no solution agreed.
- D Slow decay; solution agreed but F not yet implemented.

 E Under repair or in fair to good repair, but no user identified; or under threat of vacancy with no obvious new user (applicable only to buildings capable of beneficial use) use).

Repair scheme in progress and (where applicable) end use or user identified; or functionally redundant buildings with new use agreed but not yet implemented.

NOTE Last year's priority category is shown in brackets (otherwise, New Entry is noted).

ABBREVIATIONS

SITE NAME:	Section of linear earthwork in Pasture Plantation, \	Veaverthorpe	
DESIGNATION:	Scheduled Monument	LIST ENTRY NUMBER:	1007864
CONDITION:	Generally unsatisfactory with major localised problems	TREND:	Declining
PRINCIPAL VULNERABILITY:	Dumping	NEW ENTRY?:	No
OWNER TYPE:	Private	CONTACT:	Richard Butterfield 01904 601995
SITE NAME:	Round barrows on Wharram Percy Wold, Wharra	ım	
DESIGNATION:	Scheduled Monument	LIST ENTRY NUMBER:	1004127
CONDITION:	Generally satisfactory but with significant localised problems	TREND:	Declining
PRINCIPAL VULNERABILITY:	Arable ploughing	NEW ENTRY?:	No
OWNER TYPE:	Private	CONTACT:	Richard Butterfield 01904 601995
SITE NAME:	Bowl barrow 800 metres west of High Fordon Far	m, Willerby	
DESIGNATION:	Scheduled Monument	LIST ENTRY NUMBER:	1007744
CONDITION:	Extensive significant problems	TREND:	Declining
PRINCIPAL VULNERABILITY:	Arable ploughing	NEW ENTRY?:	No
OWNER TYPE:	Private	CONTACT:	Nicky Brown 01904 601985
SITE NAME:	Bowl barrow 1100 metres west of High Fordon Fa	rm, Willerby	
DESIGNATION:	Scheduled Monument	LIST ENTRY NUMBER:	1007745
CONDITION:	Extensive significant problems	TREND:	Declining
PRINCIPAL VULNERABILITY:	Arable ploughing	NEW ENTRY?:	No
OWNER TYPE:	Private	CONTACT:	Nicky Brown 01904 601985
SITE NAME:	Prior Moor round barrow, Willerby		
DESIGNATION:	Scheduled Monument	LIST ENTRY NUMBER:	1004106
CONDITION:	Extensive significant problems	TREND:	Declining
PRINCIPAL VULNERABILITY:	Arable ploughing	NEW ENTRY?:	No
OWNER TYPE:	Private	CONTACT:	Nicky Brown 01904 601985
SITE NAME:	Round barrow south east of Willerby Wold House	e, Willerby	
DESIGNATION:	Scheduled Monument	LIST ENTRY NUMBER:	1004112
CONDITION:	Extensive significant problems	TREND:	Declining
PRINCIPAL VULNERABILITY:	Arable ploughing	NEW ENTRY?:	No
OWNER TYPE:	Private	CONTACT:	Nicky Brown 01904 601985
SITE NAME:	Round barrow west of Willerby Wold House, Wil	lerby	
DESIGNATION:	Scheduled Monument	LIST ENTRY NUMBER:	1004107
CONDITION:	Extensive significant problems	TREND:	Declining
PRINCIPAL VULNERABILITY:	Arable ploughing	NEW ENTRY?:	No
OWNER TYPE:	Private	CONTACT:	Nicky Brown 01904 601985
SITE NAME:	Wilton Hall moated site 250 metres south of Mano	or Farm, Wilton	
DESIGNATION:	Scheduled Monument	LIST ENTRY NUMBER:	1021269
CONDITION:	Generally satisfactory but with minor localised problems	TREND:	Stable
PRINCIPAL VULNERABILITY:	Drainage/dewatering	NEW ENTRY?:	No
OWNER TYPE:	Private	CONTACT:	Nicky Brown 01904 601985

- Immediate risk of further rapid deterioration or loss of fabric; no
- solution agreed. Immediate risk of further rapid deterioration or loss of fabric; solution agreed but not yet
- implemented.

 C Slow decay; no solution agreed.
- D Slow decay; solution agreed but F not yet implemented.

 E Under repair or in fair to good repair, but no user identified; or under threat of vacancy with no obvious new user (applicable only to buildings capable of beneficial use) use).
 - Repair scheme in progress and (where applicable) end use or user identified; or functionally redundant buildings with new use agreed but not yet implemented.

NOTE Last year's priority category is shown in brackets (otherwise, New Entry is noted).

SITE NAME:	Round barrow on Rabbit Hill, 120 metres north of High Park House, Winton, Stank and Hallikeld			
DESIGNATION:	Scheduled Monument		LIST ENTRY NUMBER:	1020353
CONDITION:	Unknown		TREND:	Unknown
PRINCIPAL VULNERABILITY:	Arable clipping		NEW ENTRY?:	No
OWNER TYPE:	Private		CONTACT:	Richard Butterfield 01904 601995
SITE NAME:	Round barrow 3	30yds (300 metres) NNW of Lady	hills, Wintringham	
DESIGNATION:	Scheduled Monu	ment	LIST ENTRY NUMBER:	1003135
CONDITION:	Extensive significa	ant problems	TREND:	Declining
PRINCIPAL VULNERABILITY:	Arable ploughing		NEW ENTRY?:	No
OWNER TYPE:	Private		CONTACT:	Nicky Brown 01904 601985
SITE NAME:	Two round barro	ows on Yearsley Moor 550 metres	south west of Hig	h Lions' Lodge, Yearsley
DESIGNATION:	Scheduled Monu	ment, RPG grade II	LIST ENTRY NUMBER:	1013449
CONDITION:	Generally satisfac	ctory but with significant localised	TREND:	Stable
PRINCIPAL VULNERABILITY:	Forestry		NEW ENTRY?:	No
OWNER TYPE:	Private		CONTACT:	Richard Butterfield 01904 601995
	SITE NAME:	Allerton Park, Allerton Mauleverer with Hopperton / Flaxby	Mid-C19 terraced gardens which provide the setting f country house, surrounded by parkland which was enlarged in the 1720s and reworked in the 1770s. C21 woodland planting has significantly changed the characthe historic landscape. The parkland buildings and folli have recently been repaired and management of the	
J	DESIGNATION:	Registered Park and Garden grade II, 19 LBs		
No. 25	CONDITION:	Generally satisfactory but with minor localised problems		roved. Some further work is required to the decoy pond and to the iron park
	VULNERABILITY:	Medium	renemg.	
Historic England	TREND:	Improving		
· · · · · · · · · · · · · · · · · · ·	NEW ENTRY?:	No		
	OWNER TYPE:	Mixed, multiple owners		
	LIST ENTRY NUMBER:	1000402	Contact: Giles P	roctor 01904 601981
	SITE NAME:	Ebberston Hall, Ebberston and Yedingham	of Ebberston Ha	ater features (c1718) integral to the design
STATE OF THE STATE	DESIGNATION:	Registered Park and Garden grade II*, 5 LBs, 2 SMs	Stepped cascade water features (Listed grade II*) are need of consolidation and repair.	
	CONDITION:	Generally satisfactory but with significant localised problems		
	VULNERABILITY:	Medium		



© Historic England

SITE NAME:	Ebberston Hall, Ebberston and Yedingham
DESIGNATION:	Registered Park and Garden grade II*, 5 LBs, 2 SMs
CONDITION:	Generally satisfactory but with significant localised problems
VULNERABILITY:	Medium
TREND:	Declining
NEW ENTRY?:	No
OWNER TYPE:	Private
LIST ENTRY NUMBER:	1001062

Contact: Giles Proctor 01904 601981

PRIORITY CATEGORIES

- Immediate risk of further rapid deterioration or loss of fabric; no
- solution agreed. Immediate risk of further rapid deterioration or loss of fabric; solution agreed but not yet
- implemented.

 C Slow decay; no solution agreed.
- D Slow decay; solution agreed but not yet implemented.

 E Under repair or in fair to good repair, but no user identified; or under threat of vacancy with no obvious new user (applicable only to buildings capable of beneficial use) use).
 - Repair scheme in progress and (where applicable) end use or user identified; or functionally redundant buildings with new use agreed but not yet implemented.

NOTE Last year's priority category is shown in brackets (otherwise, New Entry is noted).

ABBREVIATIONS

	Section.
N.F	

© Historic England

SITE NAME:	Swinton Castle, Swinton with Warthermarske
DESIGNATION:	Registered Park and Garden grade II*, 6 LBs
CONDITION:	Generally satisfactory but with significant localised problems
VULNERABILITY:	Medium
TREND:	Improving
NEW ENTRY?:	No
OWNER TYPE:	Private, multiple owners
LIST ENTRY NUMBER:	1001074

Gardens and extensive pleasure grounds with grottos, rustic bridges and rockwork laid out between 1796 and c 1820 under the direction of Adam Mickle the second and others for Sir William Danby, incorporating lakes and landscaping of c1760. The park probably has C17 or earlier origins. A significant proportion of the tree cover has reached maturity and beyond. Some structures are in poor condition and need maintenance and repair. Some of the water bodies have recently been de-silted.

Contact: Giles Proctor 01904 601981

	4
	1

@ Battlefields Trust

SITE NAME:	Battle of Boroughbridge, Boroughbridge / Langthorpe / Milby
DESIGNATION:	Registered Battlefield, LB grade II, part in CA
CONDITION:	Generally satisfactory but with significant localised problems
VULNERABILITY:	Medium
TREND:	Stable
PRIORITY CATEGORY:	D (D)
OWNER TYPE:	Private
LIST ENTRY NUMBER:	1000003

Thomas Earl of Lancaster's 1322 revolt against Edward II ended with defeat as his army attempted to retreat north and cross the River Ure. Much of the battlefield lies under modern Boroughbridge and there is further pressure for expansion north of the river.

Contact: Keith Emerick 01904 601988

SITE NAME:	Cayton		
DESIGNATION:	Conservation Area, 2 LBs	NEW ENTRY?:	No
CONDITION:	Poor	TREND:	Deteriorating
VULNERABILITY:	High	CONTACT:	North Yorkshire Council Planning Department (LPA) 03001 312131
SITE NAME:	Dean Road / Manor Road Cemetery		
DESIGNATION:	Conservation Area, part in RPG grade II	NEW ENTRY?:	No
CONDITION:	Very bad	TREND:	Improving
VULNERABILITY:	Medium	CONTACT:	North Yorkshire Council Planning Department (LPA) 03001 312131
SITE NAME:	Falsgrave		
SITE NAME: DESIGNATION:	Falsgrave Conservation Area, 22 LBs	NEW ENTRY?:	No
		NEW ENTRY?: TREND:	No Deteriorating
DESIGNATION:	Conservation Area, 22 LBs		
DESIGNATION: CONDITION:	Conservation Area, 22 LBs Fair	TREND:	Deteriorating North Yorkshire Council Planning
DESIGNATION: CONDITION: VULNERABILITY:	Conservation Area, 22 LBs Fair Medium	TREND:	Deteriorating North Yorkshire Council Planning
DESIGNATION: CONDITION: VULNERABILITY: SITE NAME:	Conservation Area, 22 LBs Fair Medium Flixton, Folkton	TREND: CONTACT:	Deteriorating North Yorkshire Council Planning Department (LPA) 03001 312131
DESIGNATION: CONDITION: VULNERABILITY: SITE NAME: DESIGNATION:	Conservation Area, 22 LBs Fair Medium Flixton, Folkton Conservation Area, 5 LBs	TREND: CONTACT: NEW ENTRY?:	Deteriorating North Yorkshire Council Planning Department (LPA) 03001 312131

PRIORITY CATEGORIES

- Immediate risk of further rapid deterioration or loss of fabric; no
- solution agreed. Immediate risk of further rapid deterioration or loss of fabric; solution agreed but not yet implemented.
- C Slow decay; no solution agreed.
- Slow decay; solution agreed but F not yet implemented.
- Under repair or in fair to good repair, but no user identified; or under threat of vacancy with no obvious new user (applicable only to buildings capable of beneficial
- Repair scheme in progress and (where applicable) end use or user identified; or functionally redundant buildings with new use agreed but not yet implemented.

Last year's priority category is shown in brackets (otherwise, New Entry is noted).

ABBREVIATIONS

Conservation Area Listed Building Local Planning Authority National Park LPA ΝP RPG Registered Park and Garden Scheduled Monument UA Unitary Authority
WHS World Heritage Site

SITE NAME:	Newsham		
DESIGNATION:	Conservation Area, 11 LBs	NEW ENTRY?:	No
CONDITION:	Poor	TREND:	Deteriorating
VULNERABILITY:	High	CONTACT:	North Yorkshire Council Planning Department (LPA) 03001 312131
SITE NAME:	Scarborough		
DESIGNATION:	Conservation Area, 273 LBs, 2 RPGs, 2 SMs	NEW ENTRY?:	No
CONDITION:	Poor	TREND:	Deteriorating
VULNERABILITY:	High	CONTACT:	North Yorkshire Council Planning Department (LPA) 03001 312131
SITE NAME:	Selby, Armoury Road and Brook Street, Selby, Sell	ру	
DESIGNATION:	Conservation Area, LB grade II	NEW ENTRY?:	No
CONDITION:	Very bad	TREND:	No significant change
VULNERABILITY:	High	CONTACT:	Anne Sims (LPA) 03001 312131
SITE NAME:	Selby, Millgate, Selby, Selby		
DESIGNATION:	Conservation Area, 11 LBs	NEW ENTRY?:	No
CONDITION:	Poor	TREND:	No significant change
VULNERABILITY:	High	CONTACT:	Anne Sims (LPA) 03001 312131

NORTH YORK MOORS (NP)



SITE NAME: Arden Mill, Nr. Main Lane, Hawnby, North Yorkshire Council (UA) DESIGNATION: Listed Building grade II* CONDITION: Poor OCCUPANCY: Vacant/not in use PRIORITY CATEGORY: D (C) OWNER TYPE: Private

Early C18 water-powered corn mill, containing original mainly timber - machinery, with some C19 cast iron replacements. Damaged in floods in 2007; holding repairs undertaken, timber machinery now in need of stabilisation. A condition survey has been carried out and some repairs are planned.

© Historic England

LIST ENTRY NUMBER: 1391800

Contact: Richard Butterfield 01904 601995



© Historic England

SITE NAME: Rosedale East Mines: South 'Stone' kilns and North 'Iron' kilns, Rosedale East Side, North Yorkshire Council (UA) DESIGNATION: Scheduled Monument CONDITION: Fair OCCUPANCY: N/A PRIORITY CATEGORY: D (F) OWNER TYPE: Private LIST ENTRY NUMBER: 1018981

South 'Stone' kilns; massive rectangular stone structure 90 metres long. Part of the C19 iron mining complex at Rosedale East. Recent major collapse in several places. North 'Iron' kilns; also a rectangular stone structure 90 metres long, partly constructed with wrought iron plates which were removed following abandonment. Recent collapse. Project Development was carried out as part of a project called This Exploited Land, an initiative of the North York Moors National Park. Unfortunately, repairs have not gone ahead, but it is hoped to identify funding.

Contact: Richard Butterfield 01904 601995

PRIORITY CATEGORIES

- Immediate risk of further rapid deterioration or loss of fabric; no
- solution agreed. Immediate risk of further rapid deterioration or loss of fabric; solution agreed but not yet implemented.
- C Slow decay; no solution agreed.
- Under repair or in fair to good repair, but no user identified; or under threat of vacancy with no obvious new user (applicable only to buildings capable of beneficial
- Repair scheme in progress and (where applicable) end use or user identified; or functionally redundant buildings with new use agreed but not yet implemented.

Last year's priority category is shown in brackets (otherwise, New Entry is noted).

ABBREVIATIONS

Conservation Area Listed Building Local Planning Authority National Park I PA ΝP RPG Registered Park and Garden Scheduled Monument Unitary Authority World Heritage Site



© Historic England Archive

SITE NAME: Ruins of Whorlton Castle Undercroft, Castle Bank, Whorlton, North Yorkshire Council (UA)

Scheduled Monument and Listed DESIGNATION: Buildings - 2 grade I; I grade II*, part in CA

CONDITION: Good

PRIORITY CATEGORY: C (D) OWNER TYPE: Private

1007641 and 1151332; LIST ENTRY NUMBER: 1294328; 1189310

N/A

C14 castle. Parts of two vaulted chambers remain. Repairs have been carried out with the support of the Culture Recovery Fund. Management of the site needs to be improved in the hope that this will help to avert further vandalism.

Contact: Giles Proctor 01904 601981



© Historic England Archive

Whorlton Castle Gatehouse, SITE NAME: Castle Bank, Whorlton, North Yorkshire Council (UA) Scheduled Monument and Listed DESIGNATION: Buildings - 2 grade I; I grade II*, part in CA CONDITION: Good

OCCUPANCY: N/A

PRIORITY CATEGORY: C (D) OWNER TYPE: Private

1007641 and 1151332; LIST ENTRY NUMBER: 1294328; 1189310

Shell remains of a late C14 gatehouse, which was altered in the C16. Repairs have been carried out with the support of the Culture Recovery Fund. The management of the site needs to be improved in the hope that this will help to avert further vandalism.

Contact: Giles Proctor 01904 601981

Two round barrows on Low Common, Appleton-le-Moors, North Yorkshire Council (UA)			
DESIGNATION:	Scheduled Monument	LIST ENTRY NUMBER:	1003660
CONDITION:	Generally unsatisfactory with major localised problems	TREND:	Declining
PRINCIPAL VULNERABILITY:	Arable clipping	NEW ENTRY?:	No
OWNER TYPE:	Private	CONTACT:	Richard Butterfield 01904 601995
SITE NAME:	Round barrow 550 metres east of Cam House,	Bilsdale Midcable, Noi	rth Yorkshire Council (UA)
DESIGNATION:	Scheduled Monument	LIST ENTRY NUMBER:	1012488
CONDITION:	Generally unsatisfactory with major localised problems	TREND:	Declining
PRINCIPAL VULNERABILITY:	Other	NEW ENTRY?:	No
OWNER TYPE:	Private	CONTACT:	Richard Butterfield 01904 601995
SITE NAME:	Pit alignment forming part of the Cleave Dyke sy North Yorkshire Council (UA)	ystem 1000 metres no	orth west of Dialstone Farm, Boltby,
DESIGNATION:	Scheduled Monument	LIST ENTRY NUMBER:	1010345
CONDITION:	Extensive significant problems	TREND:	Declining
PRINCIPAL VULNERABILITY:	Arable ploughing	NEW ENTRY?:	No
OWNER TYPE:	Private	CONTACT:	Richard Butterfield 01904 601995

PRIORITY CATEGORIES

- Immediate risk of further rapid deterioration or loss of fabric; no
- solution agreed. Immediate risk of further rapid deterioration or loss of fabric; solution agreed but not yet implemented.
- C Slow decay; no solution agreed.
- Slow decay; solution agreed but F not yet implemented.
- Under repair or in fair to good repair, but no user identified; or under threat of vacancy with no obvious new user (applicable only to buildings capable of beneficial
- Repair scheme in progress and (where applicable) end use or user identified; or functionally redundant buildings with new use agreed but not yet implemented.

Last year's priority category is shown in brackets (otherwise, New Entry is noted).

ABBREVIATIONS

Conservation Area Listed Building Local Planning Authority National Park LPA ΝP RPG Registered Park and Garden Scheduled Monument Unitary Authority World Heritage Site

SITE NAME:	Pit alignment, part of the Cleave Dyke prehistoric of High Paradise, Boltby, North Yorkshire Council	boundary system ar (UA)	nd round barrow 450 metres south e	
DESIGNATION:	Scheduled Monument	LIST ENTRY NUMBER:	1015576	
CONDITION:	Extensive significant problems	TREND:	Declining	
PRINCIPAL VULNERABILITY:	Arable ploughing	NEW ENTRY?:	No	
OWNER TYPE:	Private	CONTACT:	Richard Butterfield 01904 601995	
SITE NAME:	Round barrow 650 metres east of South Woods, I	Boltby, North York	shire Council (UA)	
DESIGNATION:	Scheduled Monument	LIST ENTRY NUMBER:	1010343	
CONDITION:	Extensive significant problems	TREND:	Declining	
PRINCIPAL VULNERABILITY:	Arable ploughing	NEW ENTRY?:	No	
OWNER TYPE:	Private	CONTACT:	Richard Butterfield 01904 601995	
SITE NAME:	Regular aggregate field system on Troutsdale Mooi Troutsdale, North Yorkshire Council (UA)	r, 470 metres north	n west of Rock House Farm, Broxa-cu	
DESIGNATION:	Scheduled Monument	LIST ENTRY NUMBER:	1020839	
CONDITION:	Generally unsatisfactory with major localised problems	TREND:	Declining	
PRINCIPAL VULNERABILITY:	Scrub/tree growth	NEW ENTRY?:	No	
OWNER TYPE:	Private	CONTACT:	Richard Butterfield 01904 601995	
ITE NAME:	Byland Moor round cairns, Byland with Wass, Nor	th Yorkshire Coun	cil (UA)	
DESIGNATION:	Scheduled Monument	LIST ENTRY NUMBER:	1003144	
CONDITION:	Extensive significant problems	TREND:	Declining	
PRINCIPAL VULNERABILITY:	Arable ploughing	NEW ENTRY?:	No	
OWNER TYPE:	Private	CONTACT:	Richard Butterfield 01904 601995	
SITE NAME:	Blackpark medieval farmstead 140 metres south of	Blackpark Lodge, (Cropton, North Yorkshire Council (U	
DESIGNATION:	Scheduled Monument	LIST ENTRY NUMBER:	1018595	
CONDITION:	Generally satisfactory but with significant localised problems	TREND:	Declining	
PRINCIPAL VULNERABILITY:	Bracken	NEW ENTRY?:	No	
OWNER TYPE:	Private, multiple owners	CONTACT:	Richard Butterfield 01904 601995	
SITE NAME:	Cropton Hall Garth: a motte and bailey castle inclua pond, Cropton, North Yorkshire Council (UA)	uding later medieval	manor house, a medieval trackway a	
DESIGNATION:	Scheduled Monument	LIST ENTRY NUMBER:	1011624	
CONDITION:	Generally unsatisfactory with major localised problems	TREND:	Declining	
PRINCIPAL VULNERABILITY:	Animal burrowing - moderate	NEW ENTRY?:	Yes	
OWNER TYPE:	Private	CONTACT:	Nicky Brown 01904 601985	
SITE NAME:	One of four round barrows known as Robin Hood metres north east of Black Beck Swang, Danby, No	One of four round barrows known as Robin Hood's Butts and adjacent enclosed Bronze Age urnfield, 530 metres north east of Black Beck Swang, Danby, North Yorkshire Council (UA)		
DESIGNATION:	Scheduled Monument	LIST ENTRY NUMBER:	1020349	
CONDITION:	Generally unsatisfactory with major localised problems	TREND:	Declining	
PRINCIPAL VULNERABILITY:	Bracken	NEW ENTRY?:	No	
OWNER TYPE:	Private	CONTACT:	Richard Butterfield 01904 601995	

- Immediate risk of further rapid deterioration or loss of fabric; no
- solution agreed. Immediate risk of further rapid deterioration or loss of fabric; solution agreed but not yet
- implemented.

 C Slow decay; no solution agreed.
- D Slow decay; solution agreed but F not yet implemented.

 E Under repair or in fair to good repair, but no user identified; or under threat of vacancy with no obvious new user (applicable only to buildings capable of beneficial use) use).

Repair scheme in progress and (where applicable) end use or user identified; or functionally redundant buildings with new use agreed but not yet implemented.

NOTE Last year's priority category is shown in brackets (otherwise, New Entry is noted).

ABBREVIATIONS

CITE NAME.	Round barrow on Wheeldale Moor, 1150 metres	west of Wheeldale	Lodge, Egton, North Yorkshire Cour
SITE NAME:	(UA)		
DESIGNATION:	Scheduled Monument	LIST ENTRY NUMBER:	1021256
CONDITION:	Generally unsatisfactory with major localised problems	TREND:	Declining
PRINCIPAL VULNERABILITY:	Vandalism	NEW ENTRY?:	Yes
OWNER TYPE:	Crown	CONTACT:	Nicky Brown 01904 601985
SITE NAME:	Round cairn on Skivick Crag, 380 metres south we (UA)	est of Wheeldale Lo	odge, Egton, North Yorkshire Counci
DESIGNATION:	Scheduled Monument	LIST ENTRY NUMBER:	1021258
CONDITION:	Generally unsatisfactory with major localised problems	TREND:	Declining
PRINCIPAL VULNERABILITY:	Bracken	NEW ENTRY?:	No
OWNER TYPE:	Other	CONTACT:	Richard Butterfield 01904 601995
SITE NAME:	Round barrows and entrenchments on Egton High	Moor, Egton / Glai	sdale, North Yorkshire Council (UA
DESIGNATION:	Scheduled Monument	LIST ENTRY NUMBER:	1004167
CONDITION:	Generally unsatisfactory with major localised problems	TREND:	Declining
PRINCIPAL VULNERABILITY:	Bracken	NEW ENTRY?:	Yes
OWNER TYPE:	Private	CONTACT:	Nicky Brown 01904 601985
SITE NAME:	Fyling medieval deer park wall section, Fylingdales,	North Yorkshire C	Council (UA)
DESIGNATION:	Scheduled Monument	LIST ENTRY NUMBER:	1015542
CONDITION:	Generally satisfactory but with significant localised problems	TREND:	Improving
PRINCIPAL VULNERABILITY:	Collapse	NEW ENTRY?:	No
OWNER TYPE:	Private	CONTACT:	Richard Butterfield 01904 601995
SITE NAME:	Great Ayton Moor cairn cemetery and earthworks	s, Great Ayton, No	rth Yorkshire Council (UA)
DESIGNATION:	Scheduled Monument	LIST ENTRY NUMBER:	1004102
CONDITION:	Generally satisfactory but with significant localised problems	TREND:	Unknown
PRINCIPAL VULNERABILITY:	Visitor erosion - moderate	NEW ENTRY?:	No
OWNER TYPE:	Private	CONTACT:	Richard Butterfield 01904 601995
SITE NAME:	Round barrow in Springwood Heights Plantation, 2 North Yorkshire Council (UA)	220 metres north w	rest of Springwood Cottage, Hacknes
DESIGNATION:	Scheduled Monument	LIST ENTRY NUMBER:	1019620
CONDITION:	Generally satisfactory but with significant localised problems	TREND:	Declining
PRINCIPAL VULNERABILITY:	Animal burrowing - moderate	NEW ENTRY?:	No
OWNER TYPE:	Private	CONTACT:	Richard Butterfield 01904 601995
SITE NAME:	Round barrow 150 metres north east of Silver Hill	Farm, Hawnby, No	orth Yorkshire Council (UA)
DESIGNATION:	Scheduled Monument	LIST ENTRY NUMBER:	1016052
CONDITION:	Generally unsatisfactory with major localised problems	TREND:	Declining
PRINCIPAL VULNERABILITY:	Arable clipping	NEW ENTRY?:	No
OWNER TYPE:	Private	CONTACT:	Richard Butterfield 01904 601995

- Immediate risk of further rapid deterioration or loss of fabric; no
- solution agreed.
 Immediate risk of further rapid deterioration or loss of fabric; solution agreed but not yet implemented.
- C Slow decay; no solution agreed.
- D Slow decay; solution agreed but F not yet implemented.

 E Under repair or in fair to good repair, but no user identified; or under threat of vacancy with no obvious new user (applicable only to buildings capable of beneficial use) use).

Repair scheme in progress and (where applicable) end use or user identified; or functionally redundant buildings with new use agreed but not yet implemented.

NOTE Last year's priority category is shown in brackets (otherwise, New Entry is noted).

ABBREVIATIONS

SITE NAME:	Round barrow 500 metres east of Silver Hill Farm, Hawnby, North Yorkshire Council (UA)			
DESIGNATION:	Scheduled Monument	LIST ENTRY NUMBER:	1016066	
CONDITION:	Generally unsatisfactory with major localised problems	TREND:	Declining	
PRINCIPAL VULNERABILITY:	Arable clipping	NEW ENTRY?:	No	
OWNER TYPE:	Private	CONTACT:	Richard Butterfield 01904 601995	
SITE NAME:	Two round barrows east of Wild Middle Gill, Hawnby, North Yorkshire Council (UA)			
DESIGNATION:	Scheduled Monument	LIST ENTRY NUMBER:	1008514	
CONDITION:	Generally satisfactory but with significant localised problems	TREND:	Declining	
PRINCIPAL VULNERABILITY:	Bracken	NEW ENTRY?:	No	
OWNER TYPE:	Private	CONTACT:	Richard Butterfield 01904 601995	
SITE NAME:	Section of the Cleave Dyke system known as Hesketh Dike and Silver Hill round barrow, Hawnby / Old Byland and Scawton / Boltby, North Yorkshire Council (UA)			
DESIGNATION:	Scheduled Monument	LIST ENTRY NUMBER:	1015575	
CONDITION:	Generally satisfactory but with significant localised problems	TREND:	Declining	
PRINCIPAL VULNERABILITY:	Arable clipping	NEW ENTRY?:	No	
OWNER TYPE:	Private	CONTACT:	Richard Butterfield 01904 601995	
SITE NAME:	Moated site at Low Laithes Farm, Whitby Laithes, Hawsker-cum-Stainsacre, North Yorkshire Council (UA			
DESIGNATION:	Scheduled Monument	LIST ENTRY NUMBER:	1020402	
CONDITION:	Generally satisfactory but with minor localised problems	TREND:	Unknown	
PRINCIPAL VULNERABILITY:	Dewatering	NEW ENTRY?:	No	
OWNER TYPE:	Private	CONTACT:	Richard Butterfield 01904 601995	
SITE NAME:	Saltwick Nab alum quarries, Hawsker-cum-Stainsac	cre, North Yorkshir	re Council (UA)	
DESIGNATION:	Scheduled Monument	LIST ENTRY NUMBER:	1017779	
CONDITION:	Generally satisfactory but with significant localised problems	TREND:	Declining	
PRINCIPAL VULNERABILITY:	Coastal erosion	NEW ENTRY?:	No	
OWNER TYPE:	Charity (heritage)	CONTACT:	Richard Butterfield 01904 601995	
SITE NAME:	Roppa South Cross on Carr Cote Ridge 1100 met (UA)	res WSW of Pietho	orn, Helmsley, North Yorkshire Cour	
DESIGNATION:	Scheduled Monument	LIST ENTRY NUMBER:	1011746	
CONDITION:	Generally satisfactory but with significant localised problems	TREND:	Declining	
PRINCIPAL VULNERABILITY:	Collapse	NEW ENTRY?:	Yes	
OWNER TYPE:	Private	CONTACT:	Nicky Brown 01904 601985	
SITE NAME:	Round barrow immediately south of California Bel Yorkshire Council (UA)	t, 190 metres east o	of Fox Head, Hutton Buscel, North	
DESIGNATION:	Scheduled Monument	LIST ENTRY NUMBER:	1017158	
CONDITION:	Generally satisfactory but with significant localised problems	TREND:	Declining	
PRINCIPAL VULNERABILITY:	Arable ploughing	NEW ENTRY?:	No	
OWNER TYPE:	Private	CONTACT:	Richard Butterfield 01904 601995	

- Immediate risk of further rapid deterioration or loss of fabric; no
- solution agreed.
 Immediate risk of further rapid deterioration or loss of fabric; solution agreed but not yet implemented.
- C Slow decay; no solution agreed.
- D Slow decay; solution agreed but not yet implemented.

 E Under repair or in fair to good repair, but no user identified; or under threat of vacancy with no obvious new user (applicable only to buildings capable of beneficial use). use).

Repair scheme in progress and (where applicable) end use or user identified; or functionally redundant buildings with new use agreed but not yet implemented.

NOTE Last year's priority category is shown in brackets (otherwise, New Entry is noted).

ABBREVIATIONS

SITE NAME:	Round barrow 480 metres east of Yorkshire Glidir (UA)	ng Club, Kilburn Hi	gh and Low, North Yorkshire Counci
DESIGNATION:	Scheduled Monument	LIST ENTRY NUMBER:	1014564
CONDITION:	Generally satisfactory but with significant localised problems	TREND:	Unknown
PRINCIPAL VULNERABILITY:	Arable ploughing	NEW ENTRY?:	No
OWNER TYPE:	Private	CONTACT:	Richard Butterfield 01904 601995
SITE NAME:	Cross dyke on Saltergate Brow, 750 metres south east of Barr Farm, Lockton, North Yorkshire Council (UA)		
DESIGNATION:	Scheduled Monument	LIST ENTRY NUMBER:	1021166
CONDITION:	Generally satisfactory but with significant localised problems	TREND:	Declining
PRINCIPAL VULNERABILITY:	Stock erosion - moderate	NEW ENTRY?:	No
OWNER TYPE:	Private	CONTACT:	Richard Butterfield 01904 601995
SITE NAME:	Cross dyke centred 480 metres south of Fox and I Council (UA)	Rabbit Farm, Lockto	on / Thornton-le-Dale, North Yorksh
DESIGNATION:	Scheduled Monument	LIST ENTRY NUMBER:	1021170
CONDITION:	Generally unsatisfactory with major localised problems	TREND:	Declining
PRINCIPAL VULNERABILITY:	Bracken	NEW ENTRY?:	No
OWNER TYPE:	Mixed, multiple owners	CONTACT:	Richard Butterfield 01904 601995
SITE NAME:	Round barrow on Brockrigg, 400 metres east of Br	rockrigg Farm, Lyth	e, North Yorkshire Council (UA)
DESIGNATION:	Scheduled Monument	LIST ENTRY NUMBER:	1016539
CONDITION:	Extensive significant problems	TREND:	Unknown
PRINCIPAL VULNERABILITY:	Arable ploughing	NEW ENTRY?:	No
OWNER TYPE:	Private	CONTACT:	Richard Butterfield 01904 601995
SITE NAME:	Medieval lordly residence immediately west of Chu Council (UA)	ırch Farm, Old Byla	and and Scawton, North Yorkshire
DESIGNATION:	Scheduled Monument	LIST ENTRY NUMBER:	1020313
CONDITION:	Generally satisfactory but with significant localised problems	TREND:	Declining
PRINCIPAL VULNERABILITY:	Other	NEW ENTRY?:	No
OWNER TYPE:	Private	CONTACT:	Richard Butterfield 01904 601995
SITE NAME:	Four round barrows 875 metres north west of Hig	gh Blansby, Pickerin	g, North Yorkshire Council (UA)
DESIGNATION:	Scheduled Monument	LIST ENTRY NUMBER:	1020818
CONDITION:	Generally satisfactory but with significant localised problems	TREND:	Declining
PRINCIPAL VULNERABILITY:	Arable clipping	NEW ENTRY?:	No
OWNER TYPE:	Crown	CONTACT:	Richard Butterfield 01904 601995
SITE NAME:	Linear boundary earthwork 370 metres east of Os	car Park Farm, Riev	vaulx, North Yorkshire Council (UA)
DESIGNATION:	Scheduled Monument	LIST ENTRY NUMBER:	1019340
CONDITION:	Generally satisfactory but with significant localised problems	TREND:	Declining
PRINCIPAL VULNERABILITY:	Plant growth	NEW ENTRY?:	No
OWNER TYPE:	Private	CONTACT:	Richard Butterfield 01904 601995

- Immediate risk of further rapid deterioration or loss of fabric; no
- solution agreed.
 Immediate risk of further rapid deterioration or loss of fabric; solution agreed but not yet implemented.
- C Slow decay; no solution agreed.
- D Slow decay; solution agreed but F not yet implemented.

 E Under repair or in fair to good repair, but no user identified; or under threat of vacancy with no obvious new user (applicable only to buildings capable of beneficial use) use).

Repair scheme in progress and (where applicable) end use or user identified; or functionally redundant buildings with new use agreed but not yet implemented.

NOTE Last year's priority category is shown in brackets (otherwise, New Entry is noted).

ABBREVIATIONS

SITE NAME:	Round barrow 920 metres south west of Silpho Brow Farm, Silpho, North Yorkshire Council (UA)		
DESIGNATION:	Scheduled Monument	LIST ENTRY NUMBER:	1019626
CONDITION:	Generally satisfactory but with significant localised problems	TREND:	Unknown
PRINCIPAL VULNERABILITY:	Arable ploughing	NEW ENTRY?:	No
OWNER TYPE:	Private	CONTACT:	Richard Butterfield 01904 601995
SITE NAME:	Prehistoric linear boundary and associated features including a medieval monastic grange, north, east and south east of Moorsome Farm, Snainton / Brompton, North Yorkshire Council (UA)		
DESIGNATION:	Scheduled Monument	LIST ENTRY NUMBER:	1020836
CONDITION:	Generally satisfactory but with significant localised problems	TREND:	Declining
PRINCIPAL VULNERABILITY:	Animal burrowing - Other - extensive	NEW ENTRY?:	No
OWNER TYPE:	Private	CONTACT:	Richard Butterfield 01904 601995
SITE NAME:	Pry Rigg round barrows, Sproxton, North Yorkshin	re Council (UA)	
DESIGNATION:	Scheduled Monument	LIST ENTRY NUMBER:	1004086
CONDITION:	Extensive significant problems	TREND:	Declining
PRINCIPAL VULNERABILITY:	Arable ploughing	NEW ENTRY?:	No
OWNER TYPE:	Private	CONTACT:	Richard Butterfield 01904 601995
SITE NAME:	Medieval dyke known as War Dike, Staintondale, N	North Yorkshire Co	ouncil (UA)
DESIGNATION:	Scheduled Monument	LIST ENTRY NUMBER:	1020118
CONDITION:	Generally unsatisfactory with major localised problems	TREND:	Declining
PRINCIPAL VULNERABILITY:	Bracken	NEW ENTRY?:	No
OWNER TYPE:	Private	CONTACT:	Richard Butterfield 01904 601995
SITE NAME:	The Thieves' Dikes: prehistoric linear boundaries a North Yorkshire Council (UA)	nd associated featu	res, Suffield-cum-Everley / Silpho,
DESIGNATION:	Scheduled Monument	LIST ENTRY NUMBER:	1019627
CONDITION:	Generally unsatisfactory with major localised problems	TREND:	Improving
PRINCIPAL VULNERABILITY:	Arable clipping	NEW ENTRY?:	No
OWNER TYPE:	Mixed, multiple owners	CONTACT:	Richard Butterfield 01904 601995
SITE NAME:	Northern of two round barrows known as Row H Wykeham, North Yorkshire Council (UA)	owes, 640 metres s	south east of East Moor Farm,
DESIGNATION:	Scheduled Monument	LIST ENTRY NUMBER:	1019369
CONDITION:	Generally unsatisfactory with major localised problems	TREND:	Declining
PRINCIPAL VULNERABILITY:	Arable clipping	NEW ENTRY?:	No
OWNER TYPE:	Private	CONTACT:	Richard Butterfield 01904 601995
SITE NAME:	Southern of two round barrows known as Row Ho Wykeham, North Yorkshire Council (UA)	owes, 680 metres s	outh east of East Moor Farm,
DESIGNATION:	Scheduled Monument	LIST ENTRY NUMBER:	1019370
CONDITION:	Generally unsatisfactory with major localised problems	TREND:	Declining
PRINCIPAL VULNERABILITY:	Arable clipping	NEW ENTRY?:	No
OWNER TYPE:	Private	CONTACT:	Richard Butterfield 01904 601995

- Immediate risk of further rapid deterioration or loss of fabric; no
- solution agreed.
 Immediate risk of further rapid deterioration or loss of fabric; solution agreed but not yet implemented.
- C Slow decay; no solution agreed.
- D Slow decay; solution agreed but F not yet implemented.

 E Under repair or in fair to good repair, but no user identified; or under threat of vacancy with no obvious new user (applicable only to buildings capable of beneficial use) use).

Repair scheme in progress and (where applicable) end use or user identified; or functionally redundant buildings with new use agreed but not yet implemented.

NOTE Last year's priority category is shown in brackets (otherwise, New Entry is noted).

ABBREVIATIONS

OWNER TYPE:

LIST ENTRY NUMBER:

LIST ENTRY NUMBER:

LIST ENTRY NUMBER:

LIST ENTRY NUMBER:

SITE NAME:

YORKSHIRE DALES (NP)



© Historic England

SITE NAME:	Nappa Hall, Askrigg, North Yorkshire Council (UA)	
DESIGNATION:	Listed Building grade I	
CONDITION:	Poor	
OCCUPANCY:	Vacant/not in use	
PRIORITY CATEGORY:	D (D)	

Private

1157398

not been occupied for some years. The roof of the west tower has leaked and the floor is in a rotten and dangerous state. The roof coverings over the great hall and the south east wing are in poor condition, although some repairs have been undertaken and further works are proposed by the owner. Proposals for the repair and reuse of the hall have received Listed Building Consent.

Contact: Giles Proctor 01904 601981

© YDNP

SITE NAME:	Low Whita (Bells) Farm (East), Grinton, North Yorkshire Council (UA)
DESIGNATION:	Listed Building grade II*, CA
CONDITION:	Poor
OCCUPANCY:	Vacant/not in use
PRIORITY CATEGORY:	D (D)
OWNER TYPE:	Private

1463837

Remarkable survival of multiple pre-1700 dwellings formed by the subdivision of an earlier farmstead. Alterations made to the buildings, particularly through the C18 and C19, illustrate changing vernacular construction and architecture over time. Evidence of a mid-C19 butter factory, a rare survival of a vernacular, small-scale commercial dairy. The buildings have been disused for some years and are in poor condition, although a scheme for reoccupation has been approved and details to meet planning conditions have been submitted. The building has recently changed ownership.

A fortified manor house built in 1459 for James Metcalf. A wing was added in C17. Most of the medieval portion has

Contact: Giles Proctor 01904 601981



© YDNPA

SITE NAME:	Low Whita (Bells) Farm (West), Grinton, North Yorkshire Council (UA)
DESIGNATION:	Listed Building grade II*, CA
CONDITION:	Poor
OCCUPANCY:	Vacant/not in use
PRIORITY CATEGORY:	F (D)
OWNER TYPE:	Private

1462332

Remarkable survival of multiple pre-1700 dwellings formed by the subdivision of an earlier farmstead. Alterations made to the buildings through the C17 and C18 illustrate changing vernacular construction and architecture over time. The survival of features such as the 1680 inscribed lintel and daisy-wheel marks, which are likely to be apotropaic symbols from around 1700, are of interest. The buildings have been unoccupied for many years and are in poor condition. A scheme for reoccupation as a dwelling has been approved and work has started on site.

Contact: Giles Proctor 01904 601981



© Historic England

	Selside, Horton in Ribblesdale, North Yorkshire Council (UA)
designation:	Listed Building grade II*
CONDITION:	Poor
OCCUPANCY:	Part occupied/part in use
PRIORITY CATEGORY:	C (C)
OWNER TYPE:	Private

1289489

Lodge Hall, Ingman Lodge Road,

Farmhouse dated 1687. Structural cracks to main (east) front and bulge on north side. Roof leaks, with attendant decay. Integral part of a working farm.

Contact: Giles Proctor 01904 601981

PRIORITY CATEGORIES

- A Immediate risk of further rapid deterioration or loss of fabric; no solution agreed.
- solution agreed.

 B Immediate risk of further rapid deterioration or loss of fabric; solution agreed but not yet implemented.
- C Slow decay; no solution agreed.
- Slow decay; solution agreed but F not yet implemented.

 Full ladar repair on in fair to good.
- Under repair or in fair to good repair, but no user identified; or under threat of vacancy with no obvious new user (applicable only to buildings capable of beneficial use).
- Repair scheme in progress and (where applicable) end use or user identified; or functionally redundant buildings with new use agreed but not yet implemented.

NOTE

Last year's priority category is shown in brackets (otherwise, New Entry is noted).

ABBREVIATIONS

ABBREVIATIONS

CA Conservation Area
Listed Building
LPA Local Planning Authority
NP National Park
RPG Registered Park and Garden
SM Scheduled Monument
UA Unitary Authority
WHS World Heritage Site

PRIORITY CATEGORY:

LIST ENTRY NUMBER:

OWNER TYPE:



SITE NAME:	Smardale Gill Lime Kilns, Smardale, Crosby Garrett, Westmorland and Furness Council (UA)
DESIGNATION:	Scheduled Monument and Liste Building grade II
CONDITION:	Poor
OCCUPANCY:	N/A

F (D)

Remains of a major mid-C19 lime production centre, with two kilns and related engine house and railway structures. The right-hand wall of the furnace is bulging and there are problems with the stability of the retaining walls of the railway embankments. The site is included in the National Lottery Heritage Funded Westmorland Dales Landscape Project and consolidation work has started on site.

Contact: Nicky Brown 01904 601985



© Historic England

SITE NAME: High Hall Farmhouse including cartshed, Dent, Westmorland and Furness Council (UA) DESIGNATION: Listed Building grade II*

Charity (heritage)

1021107 and 1145018

CONDITION: Very bad

OCCUPANCY:

Part occupied/part in use PRIORITY CATEGORY:

A(A)OWNER TYPE: Private

LIST ENTRY NUMBER: 1383893

C17 farmhouse once owned by Richard Trotter, who led the Dent 'statesmen' to purchase the manor of Dent from the crown in 1670. Part occupied, partially derelict and collapsing.





© Historic England

Lammerside Castle, Wharton, SITE NAME: Westmorland and Furness Council (UA) Scheduled Monument and Listed DESIGNATION: Building grade II CONDITION: Very bad OCCUPANCY: N/A

PRIORITY CATEGORY: A(A)OWNER TYPE: Private

LIST ENTRY NUMBER: 1019580 and 1145017

C14 ruined castle of two storeys and with vaulted cellars. Collapse of facing stone and rubble core has been caused by frost action, root action and stock. Mature trees are growing out of the walls. Deterioration has accelerated during the past couple of years. Requires major consolidation works. Historic England are in discussions with the Yorkshire Dales National Park Authority to look into funding opportunities to undertake recording and consolidation.

Contact: Nicky Brown 01904 601985

Contact: Giles Proctor 01904 601981



© Historic England

Church of Holy Trinity, SITE NAME: Melbecks, North Yorkshire Council (UA) DESIGNATION: Listed Place of Worship grade II CONDITION: Fair PRIORITY CATEGORY: D (C) OWNER TYPE: Religious organisation

1318631

A small early C19 church, set in Swaledale. Grant-aided repairs to the windows, under the National Lottery Heritage Fund Grants for Places of Worship scheme, were completed in 2016. The west wall continues to suffer from severe water penetration and a scheme for repair has been approved. Tenders are significantly above estimate and the parish is now considering how it might fund some of the work.

Contact: Giles Proctor 01904 601981

SITE NAME:	Large univallate hillfort on Ingleborough Hill, Claph	am cum Newby / I	ngleton, North Yorkshire Council (UA)
DESIGNATION:	Scheduled Monument	LIST ENTRY NUMBER:	1008876
CONDITION:	Generally unsatisfactory with major localised problems	TREND:	Declining
PRINCIPAL VULNERABILITY:	Visitor erosion - extensive	NEW ENTRY?:	No
OWNER TYPE:	Private	CONTACT:	Nicky Brown 01904 601985

PRIORITY CATEGORIES

- Immediate risk of further rapid deterioration or loss of fabric; no
- solution agreed. Immediate risk of further rapid deterioration or loss of fabric; solution agreed but not yet implemented.
- Slow decay; no solution agreed.
- Slow decay; solution agreed but not yet implemented.
- Under repair or in fair to good repair, but no user identified; or under threat of vacancy with no obvious new user (applicable only to buildings capable of beneficial
- Repair scheme in progress and (where applicable) end use or user identified; or functionally redundant buildings with new use agreed but not yet implemented.

Last year's priority category is shown in brackets (otherwise. New Entry is noted).

ABBREVIATIONS Conservation Area Listed Building Local Planning Authority National Park I PA ΝP RPG

Registered Park and Garden Scheduled Monument Unitary Authority World Heritage Site

112111111111111111111111111111111111111	THE OF THE POWER ME TOTAL BALLS (TT)		
SITE NAME:	Kinsey Cave, Giggleswick Scar, Giggleswick, North Yorkshire Council (UA)		
DESIGNATION:	Scheduled Monument	LIST ENTRY NUMBER:	1010295
CONDITION:	Extensive significant problems	TREND:	Declining
PRINCIPAL VULNERABILITY:	Animal burrowing - Badger - extensive	NEW ENTRY?:	No
OWNER TYPE:	Private	CONTACT:	Nicky Brown 01904 601985
SITE NAME:	Grinton ore hearth lead smelt mill, flue, fuel store and associated earthworks, Grinton, North Yorkshire Council (UA)		
DESIGNATION:	Scheduled Monument, 3 LBs	LIST ENTRY NUMBER:	1016203
CONDITION:	Generally unsatisfactory with major localised problems	TREND:	Declining
PRINCIPAL VULNERABILITY:	Collapse	NEW ENTRY?:	No
OWNER TYPE:	Private	CONTACT:	Richard Butterfield 01904 601995
SITE NAME:	Unenclosed prehistoric hut circle settlement and associated field system and cremation cemetery at Blea Gil Hebden, North Yorkshire Council (UA)		
DESIGNATION:	Scheduled Monument	LIST ENTRY NUMBER:	1018689
CONDITION:	Generally unsatisfactory with major localised problems	TREND:	Declining
PRINCIPAL VULNERABILITY:	Bracken	NEW ENTRY?:	No
OWNER TYPE:	Commercial company, multiple owners	CONTACT:	Nicky Brown 01904 601985
SITE NAME:	Meal Bank Quarry Hoffmann kiln, quarry and lime works, Ingleton, North Yorkshire Council (UA)		
DESIGNATION:	Scheduled Monument	LIST ENTRY NUMBER:	1020889
CONDITION:	Generally unsatisfactory with major localised problems	TREND:	Declining
PRINCIPAL VULNERABILITY:	Collapse	NEW ENTRY?:	No
OWNER TYPE:	Local authority	CONTACT:	Richard Butterfield 01904 601995
SITE NAME:	Marrick ore hearth lead smeltmill, Marske / Marric	k, North Yorkshire	Council (UA)
DESIGNATION:	Scheduled Monument, 2 LBs	LIST ENTRY NUMBER:	1015824
CONDITION:	Generally satisfactory but with significant localised problems	TREND:	Improving
PRINCIPAL VULNERABILITY:	Dumping	NEW ENTRY?:	No
OWNER TYPE:	Private	CONTACT:	Nicky Brown 01904 601985
SITE NAME:	Bowl barrow 20 metres east of Ravens' Gill, Crost	y Ravensworth, W	estmorland and Furness Council (UA)
DESIGNATION:	Scheduled Monument	LIST ENTRY NUMBER:	1007603
CONDITION:	Generally unsatisfactory with major localised problems	TREND:	Declining
PRINCIPAL VULNERABILITY:	Stock erosion - extensive	NEW ENTRY?:	No
OWNER TYPE:	Private	CONTACT:	Nicky Brown 01904 601985
SITE NAME:	Medieval shieling south of Cow Green, Crosby Ra	vensworth, Westm	orland and Furness Council (UA)
DESIGNATION:	Scheduled Monument	LIST ENTRY NUMBER:	1007596
CONDITION:	Generally unsatisfactory with major localised problems	TREND:	Declining
PRINCIPAL VULNERABILITY:	Vehicle damage/erosion - extensive	NEW ENTRY?:	No
OWNER TYPE:	Private	CONTACT:	Nicky Brown 01904 601985

- Immediate risk of further rapid deterioration or loss of fabric; no
- solution agreed. Immediate risk of further rapid deterioration or loss of fabric; solution agreed but not yet
- implemented.

 C Slow decay; no solution agreed.
- D Slow decay; solution agreed but F not yet implemented.

 E Under repair or in fair to good repair, but no user identified; or under threat of vacancy with no obvious new user (applicable only to buildings capable of beneficial use) use).

Repair scheme in progress and (where applicable) end use or user identified; or functionally redundant buildings with new use agreed but not yet implemented.

NOTE Last year's priority category is shown in brackets (otherwise, New Entry is noted).

ABBREVIATIONS

SITE NAME:	Lammerside Castle medieval tower house, Wharton, Westmorland and Furness Council (UA)		
DESIGNATION:	Scheduled Monument and Listed Building grade II	LIST ENTRY NUMBER:	1019580 and 1145017
CONDITION:	Extensive significant problems	TREND:	Declining
PRINCIPAL VULNERABILITY:	Collapse	NEW ENTRY?:	No
OWNER TYPE:	Private	CONTACT:	Nicky Brown 01904 601985
SITE NAME:	Farfield Mill (Sedbergh), Sedbergh, Westmorland and Furness Council (UA)		
DESIGNATION:	Conservation Area, 2 LBs	NEW ENTRY?:	No
CONDITION:	Very bad	TREND:	Deteriorating
VULNERABILITY:	Low	CONTACT:	Miles Johnson (LPA) 01969 652361
SITE NAME:	Littondale barns and walls, Horton in Ribblesdale / Kettlewell with Starbotton / Litton / Arncliffe / Conistone with Kilnsey / Halton Gill / Hawkswick, North Yorkshire Council (UA)		
DESIGNATION:	Conservation Area, 58 LBs, 3 SMs	NEW ENTRY?:	No
CONDITION:	Poor	TREND:	Deteriorating
VULNERABILITY:	Medium	CONTACT:	Miles Johnson (LPA) 01969 652361
SITE NAME:	Swaledale and Arkengarthdale barns and walls, Muker / Reeth, Fremington and Healaugh / Arkengarthdale / Ellerton Abbey / Grinton / Marrick / Melbecks, North Yorkshire Council (UA)		
DESIGNATION:	Conservation Area, 138 LBs, 9 SMs	NEW ENTRY?:	No
CONDITION:	Very bad	TREND:	Deteriorating
VULNERABILITY:	Low	CONTACT:	Miles Johnson (LPA) 01969 652361

SOUTH YORKSHIRE

BARNSLEY



Road DESIGNATION: Listed Building grade II* CONDITION: Very bad OCCUPANCY: Vacant/not in use PRIORITY CATEGORY: A (A) OWNER TYPE: Crown LIST ENTRY NUMBER: 1151202

Grimethorpe Hall, Brierley

House (c1670, altered in C18, C19 and C20), which requires extensive repairs. The setting has been eroded by the construction of housing to the west. Following the dissolution of the company that owned the property, it has become subject to escheat to the Crown. The building has been subject to heritage crime. The majority of openings are blocked up, the roof is now failing with significant water ingress. Discussions are being undertaken with the local community regarding its possible future use.

Contact: Bryan Davies 01904 601867



© Historic England

SITE NAME:	Low Mill furnace, Cawthorne
DESIGNATION:	Scheduled Monument
CONDITION:	Poor
OCCUPANCY:	Vacant/not in use
PRIORITY CATEGORY:	C (C)
OWNER TYPE:	Private
LIST ENTRY NUMBER:	1004793

A small, rural, ironworks. The remains of the conical blast furnace are attached to a single-storey building with arched cart entrances to each side. The blast furnace supports a heavy growth of self-set trees and brambles. The stoneslated roof of the attached building is deteriorating. Plans for reuse have been discussed with the owner.

Contact: Giles Proctor 01904 601981

PRIORITY CATEGORIES

- Immediate risk of further rapid deterioration or loss of fabric; no
- solution agreed. Immediate risk of further rapid deterioration or loss of fabric; solution agreed but not yet implemented.
- C Slow decay; no solution agreed.
- Slow decay; solution agreed but F not yet implemented.
- Under repair or in fair to good repair, but no user identified; or under threat of vacancy with no obvious new user (applicable only to buildings capable of beneficial
- Repair scheme in progress and (where applicable) end use or user identified; or functionally redundant buildings with new use agreed but not yet implemented.

Last year's priority category is shown in brackets (otherwise, New Entry is noted).

ABBREVIATIONS

Conservation Area Listed Building Local Planning Authority National Park I PA ΝP RPG Registered Park and Garden Scheduled Monument Unitary Authority World Heritage Site

OWNER TYPE:



© Historic England

SITE NAME:	Knabbe's Hall, Nabs Lane, Silkstone
DESIGNATION:	Listed Building grade II*
CONDITION:	Poor
OCCUPANCY:	Part occupied/part in use
PRIORITY CATEGORY:	C (C)
OWNER TYPE:	Private
LIST ENTRY NUMBER:	1314749

Large C17 farmhouse which retains many original features. The existing building probably incorporates elements of an earlier house and was rebuilt for William Wood, an ironmaster at nearby Wortley Forge, and his wife Elizabeth. It is now in need of repair and maintenance to address issues of water ingress and structural movement affecting the historic fabric.

Contact: Bryan Davies 01904 601867



© Stephen Elliott, Purcell Miller Tritton

SITE NAME:	Gun Room, Wentworth Castle, Stainborough
DESIGNATION:	Listed Building grade II*, RPG grade I, CA
CONDITION:	Fair
OCCUPANCY:	Vacant/not in use
PRIORITY CATEGORY:	E (E)

Local authority

Probably built as a banqueting house or a bath-house, the interior has exceptionally fine plasterwork. It was used as a gun room in the C19. Répairs to the walls and temporary repairs to the roof were completed in 2007, but a further phase of conservation is required to the interior which is in very poor condition. The management of the site has been taken over by the National Trust and some further repairs to the exterior are proposed.

LIST ENTRY NUMBER: 1151066 Contact: Giles Proctor 01904 601981



© Historic England

SITE NAME:	Low Forge, Wortley / Hunshelf
DESIGNATION:	Scheduled Monument
CONDITION:	Poor
OCCUPANCY:	N/A
PRIORITY CATEGORY:	D (D)
OWNER TYPE:	Private
LIST ENTRY NUMBER:	1020626

Roofless remains of an early C18 water-powered iron forge, including waterwheel and tilt-hammer, associated wheelraces, forge and bloomery building; in need of repair. Tree and scrub clearance undertaken. Solution agreed for repair of masonry.

Contact: Nicky Brown 01904 601985



© Historic England

SITE NAME:	attached wall and gateway to south west, Brinckman Street
DESIGNATION:	Listed Place of Worship grade II*
CONDITION:	Poor
PRIORITY CATEGORY:	C (C)
OWNER TYPE:	Religious organisation
LIST ENTRY NUMBER:	1314984

Church and attached wall and gateway, 1893 to 1910 by Temple Moore. In generally good order; nave appears to have been reslated. Slates to chancel roof appear to be in poor condition and there is salting brickwork to the Lady Chapel. Some recent repairs to the windows.

Contact: Bryan Davies 01904 601867



© Historic England

SITE NAME:	Church of St Helen, High Street, Thurnscoe
DESIGNATION:	Listed Place of Worship grade II
CONDITION:	Poor
PRIORITY CATEGORY:	C (C)
OWNER TYPE:	Religious organisation
LIST ENTRY NUMBER:	1151168

1887. Clay tiled roofs to nave and south east corner are failing and need to be regularly overhauled. Eroded stonework to porch.

Victorian church with Georgian tower, the rest rebuilt in

Contact: Giles Proctor 01904 601981

PRIORITY CATEGORIES

- Immediate risk of further rapid deterioration or loss of fabric; no
- solution agreed. Immediate risk of further rapid deterioration or loss of fabric; solution agreed but not yet implemented.
- Slow decay; no solution agreed.
- Under repair or in fair to good repair, but no user identified; or under threat of vacancy with no obvious new user (applicable only to buildings capable of beneficial
- Repair scheme in progress and (where applicable) end use or user identified; or functionally redundant buildings with new use agreed but not yet implemented.

Last year's priority category is shown in brackets (otherwise, New Entry is noted).

ABBREVIATIONS

Conservation Area Listed Building Local Planning Authority National Park I PA ΝP Registered Park and Garden Scheduled Monument RPG Unitary Authority World Heritage Site

SITE NAME:	East Gawber Hal	l colliery fanhouse, 800 metres nor	th east of Croft F	arm
DESIGNATION:	Scheduled Monur	Scheduled Monument		1017748
CONDITION:	Extensive significa	ant problems	TREND:	Declining
PRINCIPAL VULNERABILITY:	Collapse		NEW ENTRY?:	No
OWNER TYPE:	Private		CONTACT:	Nicky Brown 01904 601985
SITE NAME:	Heavy anti-aircra	ft gunsite 330 metres south east of	f Lowfield Farm	
DESIGNATION:	Scheduled Monur	ment	LIST ENTRY NUMBER:	1019872
CONDITION:	Generally unsatist problems	factory with major localised	TREND:	Declining
PRINCIPAL VULNERABILITY:	Scrub/tree grow	th	NEW ENTRY?:	No
OWNER TYPE:	Private		CONTACT:	Nicky Brown 01904 601985
SITE NAME:	Romano-British s	settlements at Finkle Street, Wortl	еу	
DESIGNATION:	Scheduled Monur	Scheduled Monument		1004801
CONDITION:	Generally unsatist problems	Generally unsatisfactory with major localised problems		Declining
PRINCIPAL VULNERABILITY:	Plant growth	Plant growth		No
OWNER TYPE:	Private	Private		Nicky Brown 01904 601985
SITE NAME:	Water powered	bloomery, iron forge and rolling m	ill at Low Forge, V	Vortley / Hunshelf
DESIGNATION:	Scheduled Monument		LIST ENTRY NUMBER:	1020626
CONDITION:	Extensive significa	Extensive significant problems		Stable
PRINCIPAL VULNERABILITY:	Collapse	Collapse		No
OWNER TYPE:	Private		CONTACT:	Nicky Brown 01904 601985
	SITE NAME:	Cannon Hall, Cawthorne / High Hoyland	The kitchen garden at Cannon Hall has seen substanti- excellent conservation and repair work in recent year. However a large section of the kitchen garden wall is a at risk of imminent collapse preventing enjoyment of t walled garden circular pathway and endangering some the historic pear trees. Preliminary work has been undertaken to develop a proposed repair and rebuild methodology.	
	designation:	Registered Park and Garden grade II, 15 LBs, part in CA		
	CONDITION:	Generally satisfactory but with significant localised problems		
	VULNERABILITY:	Medium	methodology.	
	TREND:	Declining		
D Historic England	NEW ENTRY?:	Yes		
	OWNER TYPE:	Local authority		
	LIST ENTRY NUMBER:	1001159	Contact: Bryan [Davies 01904 601867
SITE NAME:	Worsbrough			
	Conservation Are	ea, 9 LBs	NEW ENTRY?:	No
DESIGNATION:				
DESIGNATION: CONDITION:	Very bad		TREND:	Deteriorating

BARNSLEY /	ROTHERHAM
------------	-----------

SITE NAME:	The Former Elsecar Ironworks, Wentworth		
DESIGNATION:	Scheduled Monument, 3 LBs, part in CA	LIST ENTRY NUMBER:	1465668
CONDITION:	Generally unsatisfactory with major localised problems	TREND:	Declining
PRINCIPAL VULNERABILITY:	Collapse	NEW ENTRY?:	No
OWNER TYPE:	Local authority	CONTACT:	Nicky Brown 01904 601985

- A Immediate risk of further rapid deterioration or loss of fabric; no
- solution agreed. Immediate risk of further rapid deterioration or loss of fabric; solution agreed but not yet
- implemented.

 C Slow decay; no solution agreed.
- D Slow decay; solution agreed but not yet implemented.

 E Under repair or in fair to good repair, but no user identified; or under threat of vacancy with no obvious new user (applicable only to buildings capable of beneficial use)
 - Repair scheme in progress and (where applicable) end use or user identified; or functionally redundant buildings with new use agreed but not yet implemented.

NOTE Last year's priority category is shown in brackets (otherwise, New Entry is noted).

ABBREVIATIONS

DONCASTER



		فاود	66	23
@ I I		. r		_
© H	istori	c Ens	glan	d

SITE NAME:	Moat Hall ruins, Braithwell
DESIGNATION:	Scheduled Monument, LB grade
CONDITION:	Very bad
OCCUPANCY:	N/A
PRIORITY CATEGORY:	B (B)
OWNER TYPE:	Private

LIST ENTRY NUMBER: 1012461

LIST ENTRY NUMBER:

Ruins of medieval monastic grange and post-medieval dwelling, consisting of arched doorway and low walls. In bad repair. Programme of works agreed with the owner.

Contact: Nicky Brown 01904 601985



© Historic England

SITE NAME:	including the Stable Cottage and attached walls and gate piers, Hickleton Hall, Hickleton
DESIGNATION:	Listed Building grade II*, RPG grade II, CA
CONDITION:	Poor
OCCUPANCY:	Vacant/not in use
PRIORITY CATEGORY:	D (D)
OWNER TYPE:	Private

Caabla aa I I:aldaaaa I Iall

walls and gate piers. Possibly by James Paine, who designed Hickleton Hall, between 1745 and 1748, for Godfrey Wentworth. The stable block stands to the north of the Hall. Some repairs have been carried out to the stonework. A planning application for conversion to residential units has been agreed, but the building has recently changed hands.

Mid-C18 stable block, now store and house with attached

© Historic England

SITE NAME:	Church of St Peter, Warmsworth Road
DESIGNATION:	Listed Place of Worship grade II
CONDITION:	Fair
PRIORITY CATEGORY:	C (C)
OWNER TYPE:	Religious organisation
LIST ENTRY NUMBER:	1096038

1151659

Known as 'The White Church'. Consecrated in 1942 and mentioned in a wartime broadcast from Berlin by the notorious 'Lord Haw Haw'. Designed by Brundell & Faran of Doncaster, built by PP Taylor. Painted and rendered brick with brick dressings and blue/green glazed pantile roofs. Broad nave with porch to west and domed chancel to east with flanking Lady Chapel to the north east and vestry to the south east. All windows have metal casements with brick cills. Steel-framed windows in poor condition and some deterioration to the concrete floor structure. Repairs are planned.

Major Victorian church by Sir George Gilbert Scott, replacing the medieval parish church which was destroyed by fire. Several phases of repair undertaken, but further work required to stonework, including to the central

Contact: Giles Proctor 01904 601981

tower.

Contact: Giles Proctor 01904 601981



© Historic England

SITE NAME:	Church of St George, Church Lane, Doncaster
DESIGNATION:	Listed Place of Worship grade I, CA
CONDITION:	Poor
PRIORITY CATEGORY:	C (C)
OWNER TYPE:	Religious organisation
LIST ENTRY NUMBER:	1151447

Contact: Giles Proctor 01904 601981



© Historic England

SITE NAME:	Church of All Saints, Central Avenue, Adwick Le Street
DESIGNATION:	Listed Place of Worship grade II, CA
CONDITION:	Fair
PRIORITY CATEGORY:	C (C)
OWNER TYPE:	Religious organisation
LIST ENTRY NUMBER:	1151514

Early C20 brick church, designed in the Romanesque style by WH Wood for Charles Thellusson of Brodsworth Hall, who gifted the church to the parish upon its consecration in 1913. The church forms a key focal point in the Woodlands Colliery Model Village. Roofs and rainwater goods are in poor condition. Repairs to the south elevation were completed in 2018 with funding from the National Lottery Heritage Fund Grants for Places of Worship scheme and other repairs have recently been undertaken. Further repairs are still required.

Contact: Bryan Davies 01904 601867

PRIORITY CATEGORIES

- A Immediate risk of further rapid deterioration or loss of fabric; no solution agreed.
- solution agreed.

 B Immediate risk of further rapid deterioration or loss of fabric; solution agreed but not yet implemented.
- C Slow decay; no solution agreed.
- D Slow decay; solution agreed but F not yet implemented.
- E Under repair or in fair to good repair, but no user identified; or under threat of vacancy with no obvious new user (applicable only to buildings capable of beneficial use).
- Repair scheme in progress and (where applicable) end use or user identified; or functionally redundant buildings with new use agreed but not yet implemented.

Last year's priority category is shown in brackets (otherwise, New Entry is noted).

ABBREVIATIONS CA Conservation Area LB Listed Building LPA Local Planning Authority NP National Park RPG Registered Park and Garden SM Scheduled Monument UA Unitary Authority WHS World Heritage Site

OWNER TYPE:

LIST ENTRY NUMBER:

LIST ENTRY NUMBER:

LIST ENTRY NUMBER:

LIST ENTRY NUMBER:



© St Lawrence PCC

Church of St Lawrence, Station Road, Hatfield
Listed Place of Worship grade I, CA
Poor
F(C)

1192628

Religious organisation

Contact: Bryan Davies 01904 601867

Church of C12 origin. West tower added and rest remodelled C13 to early C14. South porch, tower parapet and spire added in C15. The church is constructed from rubble limestone with stone slate roofs. Roof coverings, rainwater goods, window tracery and masonry are in poor condition with failing temporary repairs. Some maintenance

carried out to the window tracery.

Norman church of C12 origin with C13 arcades, the rest mostly C15. Altered in 1872 by Thomas Jackson and restoration in 1882 by Edwin Dolby. Repairs are being

SITE NAME:	Church of St Helen, Church Lane, Marr
DESIGNATION:	Listed Place of Worship grade I, CA
CONDITION:	Poor
PRIORITY CATEGORY:	C (C)
OWNER TYPE:	Religious organisation

1192644

Contact: Bryan Davies 01904 601867

Contact: Bryan Davies 01904 601867

has been carried out.

Church of St Mary Magdalene, High Street, Norton

DESIGNATION: Listed Place of Worship grade I, CA

CONDITION: Poor

PRIORITY CATEGORY: C (C)

OWNER TYPE: Religious organisation

1151464

Large Perpendicular church of cruciform plan with embattled west tower and nave parapets. Elements of the structure date to the C12, with C13, C14 and C15 additions. The restored C12 west door has shafts to a four-order round arch, scalloped capitals and zig-zag ornament. Roofs, rainwater goods and masonry are in poor condition, but repairs are planned.

© Historic England

© Historic England

© Historic England

SITE NAME:	Church of All Saints, Stockbridge Lane, Owston
designation:	Listed Place of Worship grade I, CA
CONDITION:	Poor
PRIORITY CATEGORY:	C (C)
OWNER TYPE:	Religious organisation

1192336

Fine medieval village church adjacent to Owston Hall. C12 west tower and north aisle, C14 south aisle and C15 clerestory. C14 chancel, restored by Sir GG Scott, containing important monuments by Chantrey. Medieval rood screen. The nave and aisle roofs are in poor condition and water penetration is damaging internal plasterwork. The stone roof of the south porch is leaking.

Contact: Giles Proctor 01904 601981

SITE NAME:	Castle Hills motte and bailey castle, Langthwaite, Ad	lwick le Street	
DESIGNATION:	Scheduled Monument	LIST ENTRY NUMBER:	1013654
CONDITION:	Generally unsatisfactory with major localised problems	TREND:	Declining
PRINCIPAL VULNERABILITY:	Vehicle damage/erosion - extensive	NEW ENTRY?:	No
OVA/NJED TVDE	Private	CONTACT:	Nicky Brown 01904 601985
OWNER TYPE:	rrivate	CONTACT.	Tricky Brown 01704 001703
SITE NAME:	Moat Hills moated site, Bentley	CONTACT.	Tricky Brown 01704 001703
		LIST ENTRY NUMBER:	1013655
SITE NAME:	Moat Hills moated site, Bentley		,
SITE NAME: DESIGNATION:	Moat Hills moated site, Bentley Scheduled Monument Generally unsatisfactory with major localised	LIST ENTRY NUMBER:	1013655

PRIORITY CATEGORIES

- A Immediate risk of further rapid deterioration or loss of fabric; no solution agreed.
- solution agreed.

 B Immediate risk of further rapid deterioration or loss of fabric; solution agreed but not yet implemented.
- C Slow decay; no solution agreed.
- Slow decay; solution agreed but F not yet implemented.

 Full ladar repair on in fair to good.
- Under repair or in fair to good repair, but no user identified; or under threat of vacancy with no obvious new user (applicable only to buildings capable of beneficial use).
- Repair scheme in progress and (where applicable) end use or user identified; or functionally redundant buildings with new use agreed but not yet implemented.

Last year's priority category is shown in brackets (otherwise, New Entry is noted).

ABBREVIATIONS

CA Conservation Area
LB Listed Building
LPA Local Planning Authority
NP National Park
RPG Registered Park and Garden
SM Scheduled Monument
UA Unitary Authority
WHS World Heritage Site

SITE NAME:	Moat Hall moated site and site of external ancillary	buildings, Braithwe	ell
DESIGNATION:	Scheduled Monument, LB grade II	LIST ENTRY NUMBER:	1012461
CONDITION:	Generally satisfactory but with significant localised problems	TREND:	Improving
PRINCIPAL VULNERABILITY:	Collapse	NEW ENTRY?:	No
OWNER TYPE:	Private	CONTACT:	Nicky Brown 01904 601985
ITE NAME:	Roman potteries 300yds (270 metres) north east o	of Rossington Bridge	e, Cantley / Rossington
DESIGNATION:	Scheduled Monument	LIST ENTRY NUMBER:	1004787
CONDITION:	Generally satisfactory but with significant localised problems	TREND:	Declining
PRINCIPAL VULNERABILITY:	Other	NEW ENTRY?:	No
OWNER TYPE:	Private	CONTACT:	Nicky Brown 01904 601985
SITE NAME:	Lindholme Neolithic Timber Trackway And Platfor	m, Hatfield	
DESIGNATION:	Scheduled Monument	LIST ENTRY NUMBER:	1443481
CONDITION:	Extensive significant problems	TREND:	Declining
PRINCIPAL VULNERABILITY:	Dewatering	NEW ENTRY?:	No
OWNER TYPE:	Government or agency	CONTACT:	Nicky Brown 01904 601985
SITE NAME:	Earthworks on Sutton Common, Norton		
DESIGNATION:	Scheduled Monument	LIST ENTRY NUMBER:	1004816
CONDITION:	Generally satisfactory but with significant localised problems	TREND:	Declining
PRINCIPAL VULNERABILITY:	Drainage/dewatering	NEW ENTRY?:	No
OWNER TYPE:	Private	CONTACT:	Nicky Brown 01904 601985
SITE NAME:	Thorpe in Balne moated site, chapel and fishpond,	Thorpe in Balne	
DESIGNATION:	Scheduled Monument, LB grade II*	LIST ENTRY NUMBER:	1012111
CONDITION:	Generally satisfactory but with significant localised problems	TREND:	Declining
PRINCIPAL VULNERABILITY:	Drainage/dewatering	NEW ENTRY?:	No
OWNER TYPE:	Private	CONTACT:	Nicky Brown 01904 601985
SITE NAME:	Site of the Saxon church of Dadesley, 670 metres s	south west of Dads	ley Wells Farm, Tickhill
designation:	Scheduled Monument	LIST ENTRY NUMBER:	1016947
CONDITION:	Generally satisfactory but with significant localised problems	TREND:	Unknown
PRINCIPAL VULNERABILITY:	Animal burrowing - Badger - extensive	NEW ENTRY?:	No
OWNER TYPE:	Private	CONTACT:	Nicky Brown 01904 601985
SITE NAME:	Tickhill Castle, Tickhill		
DESIGNATION:	Scheduled Monument, CA	LIST ENTRY NUMBER:	1004828
CONDITION:	Extensive significant problems	TREND:	Declining
PRINCIPAL VULNERABILITY:	Collapse	NEW ENTRY?:	No
OWNER TYPE:	Crown	CONTACT:	Nicky Brown 01904 601985

PRIORITY CATEGORIES

- Immediate risk of further rapid deterioration or loss of fabric; no
- B Immediate risk of further rapid deterioration or loss of fabric; solution agreed but not yet implemented.

 C Slow decay; no solution agreed.

- D Slow decay; solution agreed but F not yet implemented.

 E Under repair or in fair to good repair, but no user identified; or under threat of vacancy with no obvious new user (applicable only to buildings capable of beneficial use) use).
 - Repair scheme in progress and (where applicable) end use or user identified; or functionally redundant buildings with new use agreed but not yet implemented.

NOTE Last year's priority category is shown in brackets (otherwise, New Entry is noted).

ABBREVIATIONS

CA Conservation Area Listed Building LPA Local Planning Author NP National Park RPG Registered Park and G SM Scheduled Monumen UA Unitary Authority WHS World Heritage Site Conservation Area Listed Building Local Planning Authority National Park Registered Park and Garden Scheduled Monument

SITE NAME:	Hatfield High Street, Hatfield		
DESIGNATION:	Conservation Area, 12 LBs	NEW ENTRY?:	No
CONDITION:	Very bad	TREND:	No significant change
VULNERABILITY:	Medium	CONTACT:	Malcolm Thomas (LPA) 01302 735199
SITE NAME:	Marr		
DESIGNATION:	Conservation Area, 6 LBs	NEW ENTRY?:	No
CONDITION:	Poor	TREND:	Deteriorating
VULNERABILITY:	Medium	CONTACT:	Malcolm Thomas (LPA) 01302 735199
SITE NAME:	Mexborough, Mexborough		
DESIGNATION:	Conservation Area	NEW ENTRY?:	No
CONDITION:	Poor	TREND:	Deteriorating
VULNERABILITY:	High	CONTACT:	Malcolm Thomas (LPA) 01302 735199
SITE NAME:	St George's, Doncaster		
DESIGNATION:	Conservation Area, 2 LBs, SM	NEW ENTRY?:	No
CONDITION:	Very bad	TREND:	No significant change
VULNERABILITY:	Medium	CONTACT:	Malcolm Thomas (LPA) 01302 735199
SITE NAME:	Thorne Central, Thorne, Thorne		
DESIGNATION:	Conservation Area, 14 LBs, SM	NEW ENTRY?:	No
CONDITION:	Very bad	TREND:	Improving
VULNERABILITY:	Low	CONTACT:	Malcolm Thomas (LPA) 01302 735199
SITE NAME:	Thorne Road, Doncaster		
DESIGNATION:	Conservation Area, LB grade II	NEW ENTRY?:	No
CONDITION:	Poor	TREND:	Deteriorating
VULNERABILITY:	Low	CONTACT:	Malcolm Thomas (LPA) 01302 735199
SITE NAME:	Woodlands		
DESIGNATION:	Conservation Area, 26 LBs	NEW ENTRY?:	No
CONDITION:	Very bad	TREND:	Deteriorating
VULNERABILITY:	Medium	CONTACT:	Malcolm Thomas (LPA) 01302 735199
PEAK DISTRICT (NP)			
SITE NAME:	Bailey Hill motte and bailey castle, High Bradfield, E	Bradfield, Sheffield	
DESIGNATION:	Scheduled Monument, part in CA	LIST ENTRY NUMBER:	1013217
CONDITION:	Generally satisfactory but with significant localised problems	TREND:	Improving
PRINCIPAL VULNERABILITY:	Plant growth	NEW ENTRY?:	No
OWNER TYPE:	Private	CONTACT:	Nicky Brown 01904 601985
SITE NAME:	Castle Hill motte and bailey castle, High Bradfield,	Bradfield, Sheffield	
DESIGNATION:	Scheduled Monument	LIST ENTRY NUMBER:	1017612
CONDITION:	Generally satisfactory but with significant localised problems	TREND:	Declining
PRINCIPAL VULNERABILITY:	Animal burrowing - moderate	NEW ENTRY?:	No

PRIORITY CATEGORIES

- Immediate risk of further rapid deterioration or loss of fabric; no
- solution agreed.
 Immediate risk of further rapid deterioration or loss of fabric; solution agreed but not yet implemented.
- C Slow decay; no solution agreed.
- D Slow decay; solution agreed but F not yet implemented.

 E Under repair or in fair to good repair, but no user identified; or under threat of vacancy with no obvious new user (applicable only to buildings capable of beneficial use) use).
 - Repair scheme in progress and (where applicable) end use or user identified; or functionally redundant buildings with new use agreed but not yet implemented.

NOTE Last year's priority category is shown in brackets (otherwise, New Entry is noted).

ABBREVIATIONS

CA Conservation Area Listed Building LPA Local Planning Author NP National Park RPG Registered Park and G SM Scheduled Monumen UA Unitary Authority WHS World Heritage Site Conservation Area Listed Building Local Planning Authority National Park Registered Park and Garden Scheduled Monument

SITE NAME:	Cowell Flat prehistoric field system, 350 metres south east of Mortimer House, Bradfield, Sheffield		
DESIGNATION:	Scheduled Monument	LIST ENTRY NUMBER:	1017833
CONDITION:	Generally unsatisfactory with major localised problems	TREND:	Declining
PRINCIPAL VULNERABILITY:	Plant growth	NEW ENTRY?:	No
OWNER TYPE:	Local authority	CONTACT:	Nicky Brown 01904 601985

ROTHERHAM

© Historic England



SITE NAME:

Rockingham Kiln (Swinton Pottery)

DESIGNATION:

Listed Building grade II*, SM

CONDITION:

Fair

OCCUPANCY:

N/A

PRIORITY CATEGORY:

D (D)

OWNER TYPE:

Local authority

Bottle kiln built in 1815, named to commemorate the Battle of Waterloo. The kiln is the principal surviving element of the celebrated Rockingham Porcelain Factory, which was financed by the Earl Fitzwilliam and named after his uncle the Marquis of Rockingham. The upper part is open jointed with some woody plant growth. Historic England has supported Project Development with grant and it is intended to go out to tender for the repairs.

LIST ENTRY NUMBER: 1314614 Contact: Giles Proctor 01904 601981



SITE NAME:

Thorpe Salvin Old Hall (ruins of), Ladyfield Road, Thorpe Salvin

DESIGNATION:

Scheduled Monument and Listed Buildings - 2 grade II*, CA

CONDITION:

Poor

OCCUPANCY:

N/A

PRIORITY CATEGORY:

C (C)

Private

1004788 and 1286372; 1314668

OWNER TYPE:

LIST ENTRY NUMBER:

Gatehouse and imposing three-storey south facade of mid-C16 stone-built mansion built by Henry Sanford (died 1582) standing in an open courtyard. The masonry is in need of consolidation and some vegetation growth is present which needs to be managed.



said Il Sirat

© Historic England

© Historic England

SITE NAME: Stable block and riding school, Wentworth Woodhouse, Wentworth Listed Building grade I, RPG DESIGNATION: grade II* CONDITION: Poor OCCUPANCY: Vacant/not in use PRIORITY CATEGORY: F (F) OWNER TYPE: Charity (heritage) LIST ENTRY NUMBER: 1203779

Monumental stable block and riding school, built in 1768 to the design of John Carr of York, to the north west of the house. Now the property of the Wentworth Woodhouse Preservation Trust. The roof coverings are deteriorating and there is erosion to the stonework, particularly inside the courtyard. The Riding School has been reroofed. Project Development work leading to reuse is complete and an initial phase of work is underway, supported by Levelling Up and Historic England grants. The 1960s college buildings to the west of the site have been demolished, revealing the original buildings.

Contact: Nicky Brown 01904 601985

© Historic England

SITE NAME:

Wentworth Woodhouse, Wentworth

DESIGNATION:

Listed Building grade I, RPG grade II*

CONDITION:

Poor

OCCUPANCY:

Part occupied/part in use

PRIORITY CATEGORY:

F (F)

OWNER TYPE:

Charity (heritage)

LIST ENTRY NUMBER:

1132769

One of the largest historic houses in England. Built for the 1st Marquess of Rockingham, the Baroque West Front in 1725 -35 and the 606-foot-wide Palladian East Front in 1734 - 50, the latter designed by Henry Flitcroft. The house was further enlarged by John Carr in 1782 - 84. The house now belongs to the Wentworth Woodhouse Preservation Trust. North Wing in deteriorating condition and West Front in poor repair. Most of the East Front has been reroofed. Further Historic England grant has supported repairs to the end pavilions and the north west wing. Repairs continue across the site.

Contact: Giles Proctor 01904 601981

Contact: Giles Proctor 01904 601981

PRIORITY CATEGORIES

- A Immediate risk of further rapid deterioration or loss of fabric; no solution agreed.
- solution agreed.

 Immediate risk of further rapid deterioration or loss of fabric; solution agreed but not yet implemented.
- C Slow decay; no solution agreed.
- D Slow decay; solution agreed but F not yet implemented.
- Under repair or in fair to good repair, but no user identified; or under threat of vacancy with no obvious new user (applicable only to buildings capable of beneficial use).
- Repair scheme in progress and (where applicable) end use or user identified; or functionally redundant buildings with new use agreed but not yet implemented.

Last year's priority category is shown in brackets (otherwise, New Entry is noted).

SITE NAME:	Kimberworth motte and bailey castle		
DESIGNATION:	Scheduled Monument	LIST ENTRY NUMBER:	1013469
CONDITION:	Generally unsatisfactory with major localised problems	TREND:	Declining
PRINCIPAL VULNERABILITY:	Dumping	NEW ENTRY?:	No
OWNER TYPE:	Private	CONTACT:	Nicky Brown 01904 601985
SITE NAME:	Roman Ridge: section 110yds (100 metres) long, 4.	50yds (410 metres)	NNE of Kimberworth Park Farm
DESIGNATION:	Scheduled Monument	LIST ENTRY NUMBER:	1004835
CONDITION:	Generally satisfactory but with minor localised problems	TREND:	Declining
PRINCIPAL VULNERABILITY:	Scrub/tree growth	NEW ENTRY?:	No
OWNER TYPE:	Private	CONTACT:	Nicky Brown 01904 601985
SITE NAME:	Roman Ridge: section 400yds (370 metres) long fro	om Hill Top Lane to	o Little Common Lane
DESIGNATION:	Scheduled Monument	LIST ENTRY NUMBER:	1004808
CONDITION:	Generally satisfactory but with significant localised problems	TREND:	Declining
PRINCIPAL VULNERABILITY:	Visitor erosion - moderate	NEW ENTRY?:	No
OWNER TYPE:	Local authority	CONTACT:	Nicky Brown 01904 601985
SITE NAME:	Roman Ridge: section 400yds (370 metres) long in Wath Wood		
DESIGNATION:	Scheduled Monument	LIST ENTRY NUMBER:	1004811
CONDITION:	Generally satisfactory but with significant localised problems	TREND:	Declining
PRINCIPAL VULNERABILITY:	Vehicle damage/erosion - moderate	NEW ENTRY?:	No
OWNER TYPE:	Local authority	CONTACT:	Nicky Brown 01904 601985
SITE NAME:	Roman Ridge: south east of Hill Top (section 700y	ds (660 metres) lor	ng, Meadowhall Road to Hill Top)
DESIGNATION:	Scheduled Monument	LIST ENTRY NUMBER:	1004807
CONDITION:	Generally satisfactory but with significant localised problems	TREND:	Declining
PRINCIPAL VULNERABILITY:	Deterioration - in need of management	NEW ENTRY?:	No
OWNER TYPE:	Local authority	CONTACT:	Nicky Brown 01904 601985
SITE NAME:	Roman Ridge: section 400yds (370 metres) long south of Abdy Farm, Wentworth		
DESIGNATION:	Scheduled Monument	LIST ENTRY NUMBER:	1004810
CONDITION:	Generally unsatisfactory with major localised problems	TREND:	Declining
PRINCIPAL VULNERABILITY:	Arable clipping	NEW ENTRY?:	No
OWNER TYPE:	Private	CONTACT:	Nicky Brown 01904 601985
SITE NAME:	Roman Ridge: section 500yds (460 metres) long, no	orth of Dog Kenne	
DESIGNATION:	Scheduled Monument, RPG grade II*	LIST ENTRY NUMBER:	1004832
CONDITION:	Generally unsatisfactory with major localised problems	TREND:	Declining
PRINCIPAL VULNERABILITY:	Stock erosion - extensive	NEW ENTRY?:	No
OWNER TYPE:	Private	CONTACT:	Nicky Brown 01904 601985

PRIORITY CATEGORIES

- Immediate risk of further rapid deterioration or loss of fabric; no
- solution agreed. Immediate risk of further rapid deterioration or loss of fabric; solution agreed but not yet
- implemented.

 C Slow decay; no solution agreed.
- D Slow decay; solution agreed but F not yet implemented.

 E Under repair or in fair to good repair, but no user identified; or under threat of vacancy with no obvious new user (applicable only to buildings capable of beneficial use) use).

Repair scheme in progress and (where applicable) end use or user identified; or functionally redundant buildings with new use agreed but not yet implemented.

NOTE Last year's priority category is shown in brackets (otherwise, New Entry is noted).

ABBREVIATIONS

CA Conservation Area Listed Building LPA Local Planning Author NP National Park RPG Registered Park and G SM Scheduled Monumen UA Unitary Authority WHS World Heritage Site Conservation Area Listed Building Local Planning Authority National Park Registered Park and Garden Scheduled Monument

SITE NAME:	Doncaster Road, Rotherham Town Centre		
DESIGNATION:	Conservation Area, 2 LBs	NEW ENTRY?:	No
CONDITION:	Very bad	TREND:	Deteriorating significantly
VULNERABILITY:	Low	CONTACT:	Jonathan Bell (LPA) 01709 823811
SITE NAME:	Rotherham Town Centre		
DESIGNATION:	Conservation Area, 20 LBs, part in SM	NEW ENTRY?:	No
CONDITION:	Very bad	TREND:	Improving significantly
VULNERABILITY:	Low	CONTACT:	Jonathan Bell (LPA) 01709 823811
SITE NAME:	Wales, Rotherham South, Wales		
DESIGNATION:	Conservation Area, 6 LBs	NEW ENTRY?:	No
CONDITION:	Poor	TREND:	Deteriorating
VULNERABILITY:	Low	CONTACT:	Jonathan Bell (LPA) 01709 823811
			· '

SHEFFIELD



© Historic England

SITE NAME:	Beehive Works, Milton Street
DESIGNATION:	Listed Building grade II*
CONDITION:	Poor
OCCUPANCY:	Part occupied/part in use
PRIORITY CATEGORY:	D (D)
OWNER TYPE:	Commercial company
LIST ENTRY NUMBER:	1271239

Purpose-built cutlery works, constructed in phases between the late 1850s, or early 1860s, and c1890. Much of the site has been repaired and is in use as offices, workshops and other commercial operations. The fourstorey workshop range to the rear of the second courtyard is only partially occupied and its vacant upper floors are in poor condition having suffered structural movement and water ingress over a prolonged period. Project Development, supported by Historic England grant, is complete and the future of the whole site is being considered.

Contact: Giles Proctor 01904 601981



© Historic England

SITE NAME:	Cementation furnace, Hoyle Street
DESIGNATION:	Scheduled Monument, LB grade II, CA
CONDITION:	Poor
OCCUPANCY:	N/A
PRIORITY CATEGORY:	C (D)
OWNER TYPE:	Commercial company
LIST ENTRY NUMBER:	1004791

Late C19 cementation furnace, brick with wrought iron reinforcement. Conical tower topped with a square flue with an iron flap damper. The sole, intact, survivor of an industrial building once widespread in Sheffield, it remained in use until 1952. The furnace is deteriorating and woody vegetation is growing from the brickwork.



© Historic England

SITE NAME:	Globe Works, Penistone Road
DESIGNATION:	Listed Building grade II*, CA
CONDITION:	Fair
OCCUPANCY:	Part occupied/part in use
PRIORITY CATEGORY:	D (F)
OWNER TYPE:	Private
LIST ENTRY NUMBER:	1271128

Dating to 1825, with later C19 workshop ranges, this is Sheffield's earliest known surviving example of a purposebuilt cutlery and edge tool works retaining both its front display range and workshop ranges. It incorporates four hand forges and the only known remaining example of urban back-to-back grinding hulls. The front range of this complex is occupied and in good condition. Some of the rear ranges have been repaired and reoccupied. One range is still derelict and in poor condition, but a scheme of repair and conversion has been approved.

Contact: Giles Proctor 01904 601981

Contact: Giles Proctor 01904 601981

PRIORITY CATEGORIES

- Immediate risk of further rapid deterioration or loss of fabric; no
- solution agreed. Immediate risk of further rapid deterioration or loss of fabric; solution agreed but not yet implemented.
- C Slow decay; no solution agreed.
- Slow decay; solution agreed but F not yet implemented.
- Under repair or in fair to good repair, but no user identified; or under threat of vacancy with no obvious new user (applicable only to buildings capable of beneficial
- Repair scheme in progress and (where applicable) end use or user identified; or functionally redundant buildings with new use agreed but not yet implemented.

Last year's priority category is shown in brackets (otherwise. New Entry is noted).

ABBREVIATIONS

Conservation Area Listed Building Local Planning Authority National Park I PA ΝP RPG Registered Park and Garden Scheduled Monument Unitary Authority World Heritage Site



© Historic England

SITE NAME:	Park Hill, Talbot Street, Park Hill, Duke Street, Park Hill, south Street
designation:	Listed Building grade II*

CONDITION: Poor

OCCUPANCY: Part occupied/part in use

PRIORITY CATEGORY: F (F)

OWNER TYPE: Commercial company

LIST ENTRY NUMBER: 1246881

1957- 60 innovative flats development by the City Architect's Department under JL Womersley, designed by Jack Lynn and Ivor Smith, part of post-war slum clearance. Exposed concrete frame grid to elevations with brick infill panels. Combines one and two storey units with 'streets in the sky' deck access. Laid out in four cranked ranges to take advantage of the sunlight and views. three of five phases completed, Phase four and five have planning consent and are seeking funding.

Remains of two early C19 brick-built cementation furnaces,

Contact: Bryan Davies 01904 601867

producing steel.

with parts of the cone-shaped superstructures incorporated in a boundary wall. Very rare survivals of once common furnaces used for early methods of mass



© Elden Minns and Co. Ltd

SITE NAME:	Bower Spring Cementation Furnace
DESIGNATION:	Scheduled Monument, CA
CONDITION:	Poor
OCCUPANCY:	N/A
PRIORITY CATEGORY:	A (A)
OWNER TYPE:	Charity (heritage)

LIST ENTRY NUMBER: 1004795 Contact: Nicky Brown 01904 601985



© Historic England

SITE NAME:	Old Hall Farmhouse, Brightholmlee Lane, Bradfield
DESIGNATION:	Listed Building grade II*, CA
CONDITION:	Very bad
OCCUPANCY:	Vacant/not in use
PRIORITY CATEGORY:	B (B)
OWNER TYPE:	Private

1132870

C15 yeoman house with cruck frame dating to 1484. The original timber framed dwelling was encased in local gritstone in C17 and a two-storey stone extension was added to the west of the original house. In late-C17 a stone parlour block was added to the east. The farmhouse is in very poor condition but has received Planning Permission and Listed Building Consent for a scheme of repair and conversion.

Contact: Bryan Davies 01904 601867



© Historic England

SITE NAME:	Loxley United Reformed Church, Loxley Road, Bradfield
DESIGNATION:	Listed Building grade II*
CONDITION:	Very bad
OCCUPANCY:	Vacant/not in use
PRIORITY CATEGORY:	A (A)
OWNER TYPE:	Private

1314565

Former United Reformed church of 1787, closed in 1994. The building was gutted by fire in August 2016 and is now a shell. Works have been undertaken to stabilise the walls and to restrict access. Restoration and reuse is under discussion.

Contact: Giles Proctor 01904 601981



© Historic England

SITE NAME:	Seventh Day Adventist Church adjoining school and boundary wall, Andover Street
DESIGNATION:	Listed Place of Worship grade II
CONDITION:	Poor
PRIORITY CATEGORY:	C (C)
OWNER TYPE:	Religious organisation
LIST ENTRY NUMBER:	1246453

Gothic Revival Victorian chapel, now Seventh Day Adventist Church, dating to 1865 by William Hill of Leeds for the Methodist New Connexion and school dated 1862. Rock-faced stone with ashlar dressings and steep pitched gabled and hipped slate roofs with coped gables. Roofs and rainwater goods in poor condition.

Contact: Bryan Davies 01904 601867

PRIORITY CATEGORIES

- Immediate risk of further rapid deterioration or loss of fabric; no
- solution agreed. Immediate risk of further rapid deterioration or loss of fabric; solution agreed but not yet implemented.
- Slow decay; no solution agreed.
- Slow decay; solution agreed but F not yet implemented.

LIST ENTRY NUMBER:

- Under repair or in fair to good repair, but no user identified; or under threat of vacancy with no obvious new user (applicable only to buildings capable of beneficial
- Repair scheme in progress and (where applicable) end use or user identified; or functionally redundant buildings with new use agreed but not yet implemented.

Last year's priority category is shown in brackets (otherwise. New Entry is noted).



SITE NAME:	Church of St Mary, Howard Road, Sheffield
DESIGNATION:	Listed Place of Worship grade II
CONDITION:	Poor
PRIORITY CATEGORY:	C (C)
OWNER TYPE:	Religious organisation
LIST ENTRY NUMBER:	1270449

Parish church in the Gothic Revival style dating to 1869, with vestry added in 1928. High-level roof coverings and rainwater goods were repaired with grant offered under National Lottery Heritage Fund and Historic England's former Repair Grants for Places of Worship scheme. North and south aisle roofs remain in poor condition. An unsuccessful application to National Lottery Heritage Fund's former Grants for Places of Worship scheme was made in 2017.

Contact: Bryan Davies 01904 601867

© Historic England



SITE NAME:	Church of St Catherine, Richmond Road, Sheffield
DESIGNATION:	Listed Place of Worship grade II
CONDITION:	Fair
PRIORITY CATEGORY:	C (C)
OWNER TYPE:	Religious organisation
LIST ENTRY NUMBER:	1375535

Built in 1959, a Basil Spence design concurrent with Coventry Cathedral. Cracks have appeared in the bell tower, allowing water ingress into the structure and rust jacking. The tower's piers are starting to significantly split and pull apart. The copper flat roof design original to the build date has now failed in numerous places leading to water ingress and damage to the interior. The water ingress within the roof structure has damaged what we believe is the strammit board, rendering it non-structural. Consequently, access to this roof has restricted maintenance.

Contact: Bryan Davies 01904 601867

SITE NAME:	Church of St Paul, Wordsworth Avenue, Sheffield
DESIGNATION:	Listed Place of Worship grade II*
CONDITION:	Poor
PRIORITY CATEGORY:	A (A)
OWNER TYPE:	Religious organisation
LIST ENTRY NUMBER:	1376605

1960s church by Sir Basil Spence. Some repairs, grant-aided under the National Lottery Heritage Fund and Historic England's former Repair Grants for Places of Worship scheme, have been completed to the body of the church but further extensive repair is needed to the concrete cloisters which extend from the front.

Contact: Bryan Davies 01904 601867

© Historic England

© Historic England

SITE NAME:	Roman Ridge: section 600yds (550 metres) long bet	ween Jenkin Lane (now Road) and Tylers Street
DESIGNATION:	Scheduled Monument	LIST ENTRY NUMBER:	1004806
CONDITION:	Generally unsatisfactory with major localised problems	TREND:	Declining
PRINCIPAL VULNERABILITY:	Visitor erosion - moderate	NEW ENTRY?:	No
OWNER TYPE:	Local authority	CONTACT:	Nicky Brown 01904 601985
SITE NAME:	Bower Spring cementation furnace		
DESIGNATION:	Scheduled Monument, CA	LIST ENTRY NUMBER:	1004795
CONDITION:	Generally unsatisfactory with major localised problems	TREND:	Declining
PRINCIPAL VULNERABILITY:	Deterioration - in need of management	NEW ENTRY?:	No
OWNER TYPE:	Charity (heritage)	CONTACT:	Nicky Brown 01904 601985
SITE NAME:	Little Matlock rolling mill immediately south and eas	t of Olive Terrace,	Bradfield
DESIGNATION:	Scheduled Monument, LB grade II*	LIST ENTRY NUMBER:	1019857
CONDITION:	Generally unsatisfactory with major localised problems	TREND:	Declining
PRINCIPAL VULNERABILITY:	Other	NEW ENTRY?:	No
OWNER TYPE:	Private	CONTACT:	Nicky Brown 01904 601985

PRIORITY CATEGORIES

- Immediate risk of further rapid deterioration or loss of fabric; no
- solution agreed. Immediate risk of further rapid deterioration or loss of fabric; solution agreed but not yet implemented.
- C Slow decay; no solution agreed.
- Slow decay; solution agreed but F not yet implemented.
- Under repair or in fair to good repair, but no user identified; or under threat of vacancy with no obvious new user (applicable only to buildings capable of beneficial
- Repair scheme in progress and (where applicable) end use or user identified; or functionally redundant buildings with new use agreed but not yet implemented.

Last year's priority category is shown in brackets (otherwise,

New Entry is noted).

ABBREVIATIONS Conservation Area Listed Building Local Planning Authority National Park I PA ΝP Registered Park and Garden Scheduled Monument RPG

UA Unitary Authority
WHS World Heritage Site

HERITAGE AT RISK 2023 / NORTI	h east and yorkshii	RE / SHEFFIELD		
SITE NAME:	Handlands Roma	no-British settlement, 460 metres	south west of Wo	odseats Farm, Ecclesfield
DESIGNATION:	Scheduled Monu	ment	LIST ENTRY NUMBER:	1017835
CONDITION:	Generally satisfac problems	Generally satisfactory but with significant localised problems		Declining
PRINCIPAL VULNERABILITY:	Visitor erosion -	extensive	NEW ENTRY?:	No
OWNER TYPE:	Private		CONTACT:	Nicky Brown 01904 601985
SITE NAME:	Willow Garth m	oated site and fishpond, Ecclesfield	ł	
DESIGNATION:	Scheduled Monu	ment, CA	LIST ENTRY NUMBER:	1012477
CONDITION:	Generally satisfac problems	ctory but with significant localised	TREND:	Improving
PRINCIPAL VULNERABILITY:	Scrub/tree grow	th	NEW ENTRY?:	No
OWNER TYPE:	Private		CONTACT:	Nicky Brown 01904 601985
SITE NAME:	Iron Age and Ro	man quern workings on Wharnclif	ffe Rocks, Stocksbri	idge
DESIGNATION:	Scheduled Monu	ment	LIST ENTRY NUMBER:	1004802
CONDITION:	Generally unsatis problems	Generally unsatisfactory with major localised problems		Declining
PRINCIPAL VULNERABILITY:	Bracken		NEW ENTRY?:	No
OWNER TYPE:	Government or a	agency	CONTACT:	Nicky Brown 01904 601985
	SITE NAME:	Oakes Park, Sheffield	Gardens and pleasure grounds with early to mid-C18 origins, an early C19 terrace and parkland probably of from the early C19. Park and gardens compromised multiple uses, condition of park is poor and listed	
	DESIGNATION:	Registered Park and Garden grade II, 9 LBs		
	CONDITION:	Extensive significant problems	structures in ver	y poor condition.
	VULNERABILITY:	High		
	TREND:	Declining		
	NEW ENTRY?:	No		
© Historic England	OWNER TYPE:	Mixed, multiple owners		
	LIST ENTRY NUMBER:	1001160	Contact: Bryan Davies 01904 601867	
SITE NAME:	Furnace Hill, She	effield		
DESIGNATION:	Conservation Ar		NEW ENTRY?:	No
CONDITION:	Poor	,,	TREND:	Deteriorating
VULNERABILITY:	Medium		CONTACT:	Neall Bower (LPA) 07880 413976
SITE NAME:	Hillsborough Par	k		
DESIGNATION:	Conservation Ar	ea, 9 LBs	NEW ENTRY?:	No
CONDITION:	Poor			Deteriorating
VULNERABILITY:	Low			Neall Bower (LPA) 07880 413976
SITE NAME:	Well Meadow			
DESIGNATION:	Conservation Ar	Conservation Area, 7 LBs		No
CONDITION:	Very bad		TREND:	Improving

PRIORITY CATEGORIES

VULNERABILITY:

- Immediate risk of further rapid deterioration or loss of fabric; no
- solution agreed. Immediate risk of further rapid deterioration or loss of fabric; solution agreed but not yet
- implemented.

 C Slow decay; no solution agreed.

Low

- D Slow decay; solution agreed but not yet implemented.

 E Under repair or in fair to good repair, but no user identified; or under threat of vacancy with no obvious new user (applicable only to buildings capable of beneficial use)
 - Repair scheme in progress and (where applicable) end use or user identified; or functionally redundant buildings with new use agreed but not yet implemented.

CONTACT:

NOTE Last year's priority category is shown in brackets (otherwise, New Entry is noted).

ABBREVIATIONS

Neall Bower (LPA) 07880 413976

CA Conservation Area Listed Building LPA Local Planning Author NP National Park RPG Registered Park and G SM Scheduled Monumen UA Unitary Authority WHS World Heritage Site Conservation Area Listed Building Local Planning Authority National Park Registered Park and Garden Scheduled Monument

WEST YORKSHIRE

BRADFORD



DESIGNATION: CONDITION:

SITE NAME

Listed Building grade II* Poor

OCCUPANCY: Part occupied/part in use

PRIORITY CATEGORY: C (C) OWNER TYPE: Private

Gothic Revival style school of 1873 commissioned by the Bradford School Board in response to the 1870 Elementary Education Act and designed by Lockwood and Mawson. This school later became the first mixed Higher Elementary Board School in England. It closed as a school in 1993 and its condition has subsequently deteriorated. Roofs are in very poor condition.

LIST ENTRY NUMBER: 1133162 Contact: Bryan Davies 01904 601867 © Historic England

Feversham Street First School,

Feversham Street



© Historic England

SITE NAME: Manningham Mill (ancillary buildings and boiler house), Heaton Street, Heaton DESIGNATION: Listed Building grade II*, CA CONDITION: OCCUPANCY: Part occupied/part in use PRIORITY CATEGORY:

OWNER TYPE: Commercial company LIST ENTRY NUMBER 1314426

Silk mill with boiler house, chimney and warehouse. 1870 to 1873 with later additions. Partial scheme of residential and office conversion complete. A Project Development Grant for Heritage at Risk was awarded by Historic England to develop a scheme to retain and repair the imposing perimeter wall. Accepted in 2019. Some repairs to the walls have been undertaken with steel propping. A costed masterplan is complete with new use proposed, structural and architectural treatment to the walls has been drawn up. The perimeter walls are still vunerable.

Contact: Bryan Davies 01904 601867



© Historic England

SITE NAME: Leventhorpe Hall, 1289 and 1291, Thornton Road, Lower Grange DESIGNATION: Listed Building grade II* CONDITION: OCCUPANCY: Vacant/not in use PRIORITY CATEGORY: D (D) OWNER TYPE: Commercial company

Late C17 house with C19 additions. Roof structure intact but at risk of further decay and eventual collapse. Main walls, despite significant areas of movement are capable of repair. All the windows require replacement. The Hall forms part of a group of historic buildings that includes two grade II listed barns. A new owner has secured Planning Permission and Listed Building Consent for alterations to bring the property back into use supported by the construction of 26 new houses as Enabling Development on adjacent land within the Green Belt.

LIST ENTRY NUMBER: 1133692 Contact: Bryan Davies 01904 601867



© Historic England

SITE NAME: Dalton Mills, all attached buildings and yard surface, Dalton Lane, Keighley DESIGNATION: Listed Building grade II* CONDITION: Very bad OCCUPANCY: Part occupied/part in use PRIORITY CATEGORY: A(A)OWNER TYPE: Private

Worsted mill built between 1866 and 1877 for J&J Craven. The site comprises three multi-storey mills: Tower Mill (not at risk), Genappe Mill and New Mill. There are also several ancillary buildings, chimney and intact surviving machinery. Genappe Mill was subject to an extensive fire in March 2022 which resulted in collapse of the internal roof and floor structure with perimeter walls now free-standing.

LIST ENTRY NUMBER: 1134129 Contact: Richard Butterfield 01904 601995



© Historic England

SITE NAME: Mill Building at Low Mills, Low Mill Lane, Keighley DESIGNATION: Listed Building grade II* CONDITION: Very bad OCCUPANCY: Vacant/not in use PRIORITY CATEGORY: A(A)OWNER TYPE: Commercial company

Late C18. Early cotton mill, adjacent to supermarket and car park. Discussions underway with new owner regarding potential reuse and development.

LIST ENTRY NUMBER: 1200162 Contact: Nicky Brown 01904 601985

PRIORITY CATEGORIES

- Immediate risk of further rapid deterioration or loss of fabric; no
- solution agreed. Immediate risk of further rapid deterioration or loss of fabric: solution agreed but not yet implemented.
- Slow decay; no solution agreed.
- Slow decay; solution agreed but not yet implemented.
- Under repair or in fair to good repair, but no user identified; or under threat of vacancy with no obvious new user (applicable only to buildings capable of beneficial
- Repair scheme in progress and (where applicable) end use or user identified; or functionally redundant buildings with new use agreed but not yet implemented.

Last year's priority category is shown in brackets (otherwise.

New Entry is noted).



© Historic England

© Historic England

© Historic England

SITE NAME:	Bradford Synagogue (Reform), Bowland Street
DESIGNATION:	Listed Place of Worship grade II*
CONDITION:	Fair
PRIORITY CATEGORY:	F (F)
OWNER TYPE:	Religious organisation
LIST ENTRY NUMBER:	1227613

Synagogue of 1880 to 1881 in the Moorish revival style by Francis and Thomas Healey. The principal elevation is of gold and red banded ashlar with bracketed eaves and an ornate pierced parapet. It has a central raised panel with a Hebrew inscription beneath the cresting incorporating the Star of David. Repair works to the roofs and rainwater goods were carried out in 2015 with funding from the National Lottery Heritage Fund's former Grants for Places of Worship scheme. An outbreak of dry rot has been treated and the building is being monitored to ensure that it does not recur.

Contact: Bryan Davies 01904 601867



SITE NAME:

Church of St John, Wakefield Road

DESIGNATION:

Listed Place of Worship grade II

CONDITION:

PRIORITY CATEGORY:

D (D)

OWNER TYPE:

Religious organisation

LIST ENTRY NUMBER:

1314137

Dating to 1842, this church was built at the expense of the Bowling Iron Company. The architects, RH and S Sharpe of York, were assisted by Fred Stott, works engineer at the Bowling Foundry, as its construction made extensive use of iron. The chancel and transept roofs have been re-covered, but the remaining roofs need attention. The rainwater goods and cast iron windows are in poor condition. The parish are fundraising for further work.

Contact: Bryan Davies 01904 601867

	4	1
4		

Church of St Saviour, Ings Way, Fairweather Green

DESIGNATION: Listed Place of Worship grade II

CONDITION: Fair

PRIORITY CATEGORY: C (C)

OWNER TYPE: Religious organisation

LIST ENTRY NUMBER: 1392312

Church of 1966 with attached hall of 1971, both designed by architect George Pace. Characterised by asymmetric arrangement of roofs, exposed structure and juxtaposition of materials, this is a complete and largely unaltered example of Pace's work. Repair works to the roof were carried out in 2016 with funding from the National Lottery Heritage Fund's former Grants for Places of Worship scheme. A further phase of work is required to repair the windows.

Contact: Bryan Davies 01904 601867



© Historic England

SITE NAME:	Church of St Paul and St Jude, Church Street
DESIGNATION:	Listed Place of Worship grade II, CA
CONDITION:	Poor
PRIORITY CATEGORY:	C (C)
OWNER TYPE:	Religious organisation

1133216

Large church with prominent spire and crossing tower dating from 1847 to 1848 by architects Mallinson and Healy. Repairs were carried out in 2016 to the tower and spire and the chancel and north transept roofs with funding from the National Lottery Heritage Fund's former Grants for Places of Worship scheme. Further phases of repair are required to put the roofs of the nave, south transept, choir vestry and aisles into good condition. A Faculty has been granted for some repairs to the north porch.

Contact: Bryan Davies 01904 601867



© Historic England

SITE NAME:	Church of St James, Haworth Road Crossroads, Haworth, Cross Roads and Stanbury
DESIGNATION:	Listed Place of Worship grade II
CONDITION:	Poor
PRIORITY CATEGORY:	C (C)
OWNER TYPE:	Religious organisation
LIST ENTRY NUMBER:	1266785

Parish church of 1909 to 1910 designed by JB Bailey & Son of Keighley. The building comprises nave with north and south aisles; chancel with organ chamber, vestry and sacristy and a north west porch which was to have formed the lowest stage of a tower that was never built. Aisle windows incorporate modern stained glass. Aisle roofs, rainwater goods and clerestory windows were repaired in 2016 with funding from the National Lottery Heritage Fund's former Grants for Places of Worship scheme. Highlevel roofs have subsequently deteriorated and require a further phase of repair.

Contact: Bryan Davies 01904 601867

PRIORITY CATEGORIES

- A Immediate risk of further rapid deterioration or loss of fabric; no
- solution agreed.

 Immediate risk of further rapid deterioration or loss of fabric; solution agreed but not yet implemented.
- C Slow decay; no solution agreed.
- D Slow decay; solution agreed but F not yet implemented.

LIST ENTRY NUMBER:

- E Under repair or in fair to good repair, but no user identified; or under threat of vacancy with no obvious new user (applicable only to buildings capable of beneficial use).
- Repair scheme in progress and (where applicable) end use or user identified; or functionally redundant buildings with new use agreed but not yet implemented.

Last year's priority category is shown in brackets (otherwise, New Entry is noted).



SITE NAME:	Church of St Paul, Kirkgate, Shipley
DESIGNATION:	Listed Place of Worship grade II
CONDITION:	Fair
PRIORITY CATEGORY:	C (C)
OWNER TYPE:	Religious organisation
LIST ENTRY NUMBER:	1133546

© Historic England

Commissioners' Church of 1823 to 1825 designed in the Perpendicular style by John Oates of Halifax. Roofs, rainwater goods, high-level masonry and glazing were in poor condition. Repair works to the south slope of the nave were carried out in 2015 with funding from the National Lottery Heritage Fund's former Grants for Places of Worship scheme. A second National Lottery Heritage Fund grant was accepted in 2017 and repairs to the north slope of the nave were completed in 2018. A final phase of work to repair the chancel is planned.

Contact: Giles Proctor 01904 601981



SITE NAME:	Church of St Stephen, Donisthorpe Street, Trident
DESIGNATION:	Listed Place of Worship grade I
CONDITION:	Fair
PRIORITY CATEGORY:	C (C)
OWNER TYPE:	Religious organisation
LIST ENTRY NUMBER:	1133174

Victorian city church by Mallinson and Healey, 1859-60. Grant-aided repair works to the north, east and south elevations have now been completed with funding from both the National Lottery Heritage Fund and Historic England's former Repair Grants for Places of Worship scheme and National Lottery Heritage Fund's former Grants for Places of Worship scheme. Internal repairs including the installation of a new heating system have recently been undertaken. Repairs to the west elevation and tower are still required.

Contact: Bryan Davies 01904 601867

© Historic England

SITE NAME:	Twelve Apostles	stone circle, Burley Moor, Burley		
DESIGNATION:	Scheduled Monu	ment	LIST ENTRY NUMBER:	1011763
CONDITION:	Generally unsatis problems	factory with major localised	TREND:	Declining
PRINCIPAL VULNERABILITY:	Visitor erosion -	extensive	NEW ENTRY?:	No
OWNER TYPE:	Private		CONTACT:	Nicky Brown 01904 601985
SITE NAME:	Late prehistoric	enclosed settlement known as Cat	stones Ring on Ca	tstones Hill, Cullingworth
DESIGNATION:	Scheduled Monu	ment	LIST ENTRY NUMBER:	1018240
CONDITION:	Generally unsatis problems	Generally unsatisfactory with major localised problems		Declining
PRINCIPAL VULNERABILITY:	Bracken		NEW ENTRY?:	No
OWNER TYPE:	Private		CONTACT:	Nicky Brown 01904 601985
77	SITE NAME:	Whinburn, Keighley	Gardens and ple	asure grounds belonging to Whinburn
	DESIGNATION:	Registered Park and Garden grade II, 3 LBs	Lodge partly laid out c 1897 with additional formal landscaping and features dating from 1912 to 1938, with some design work in the latter period by TH Mawson at Son. The gardens are overgrown and its buildings and structures are in need of repair. The house has fine Edwardian interiors. The property is currently for sale.	
	CONDITION:	Generally unsatisfactory with major localised problems		
	VULNERABILITY:	High	Edwar diam meen	ors. The property is currently for sale.
	TREND:	Declining		
	NEW ENTRY?:	No		
© Historic England	OWNER TYPE:	Private		
	LIST ENTRY NUMBER:	1001643	Contact: Giles P	roctor 01904 601981

SITE NAME:	Apsley Crescent, Manningham, Bradford		
DESIGNATION:	Conservation Area, 15 LBs	NEW ENTRY?:	No
CONDITION:	Poor	TREND:	Deteriorating
VULNERABILITY:	Low	CONTACT:	Jon Ackroyd (LPA) 01274 433952

PRIORITY CATEGORIES

- A Immediate risk of further rapid deterioration or loss of fabric; no solution agreed.
- solution agreed.

 B Immediate risk of further rapid deterioration or loss of fabric; solution agreed but not yet implemented.
- C Slow decay; no solution agreed.
- D Slow decay; solution agreed but F not yet implemented.
- E Under repair or in fair to good repair, but no user identified; or under threat of vacancy with no obvious new user (applicable only to buildings capable of beneficial use).
- Repair scheme in progress and (where applicable) end use or user identified; or functionally redundant buildings with new use agreed but not yet implemented.

Last year's priority category is shown in brackets (otherwise, New Entry is noted).

ABBREVIATIONS

HERITAGE AT RISK 2023 /	' NORTH EAST AND YORKSHIRE / BRADFORD		
SITE NAME:	Devonshire Park and Cliffe Castle, Keighley, Keigh	nley	
DESIGNATION:	Conservation Area, 10 LBs	NEW ENTRY?:	No
CONDITION:	Poor	TREND:	Deteriorating
VULNERABILITY:	Low	CONTACT:	Jon Ackroyd (LPA) 01274 433952
SITE NAME:	Great Horton		
DESIGNATION:	Conservation Area, 43 LBs, part in RPG grade II	NEW ENTRY?:	No
CONDITION:	Very bad	TREND:	Deteriorating
vulnerability:	Low	CONTACT:	Jon Ackroyd (LPA) 01274 433952
ITE NAME:	Heaton Estates		
DESIGNATION:	Conservation Area, 8 LBs	NEW ENTRY?:	No
CONDITION:	Poor	TREND:	Deteriorating
vulnerability:	Low	CONTACT:	Jon Ackroyd (LPA) 01274 433952
SITE NAME:	Idle and The Green		
DESIGNATION:	Conservation Area, 36 LBs	NEW ENTRY?:	No
CONDITION:	Very bad	TREND:	Deteriorating
vulnerability:	Low	CONTACT:	Jon Ackroyd (LPA) 01274 433952
SITE NAME:	Little Horton Lane, Bradford, Trident		
DESIGNATION:	Conservation Area, 60 LBs	NEW ENTRY?:	No
CONDITION:	Poor	TREND:	Deteriorating
VULNERABILITY:	Low	CONTACT:	Jon Ackroyd (LPA) 01274 433952
SITE NAME:	North Park Road		
DESIGNATION:	Conservation Area, 13 LBs, part in RPG grade II	NEW ENTRY?:	No
CONDITION:	Very bad	TREND:	Deteriorating
vulnerability:	Low	CONTACT:	Jon Ackroyd (LPA) 01274 433952
SITE NAME:	Southfield Square, Manningham, Bradford		
DESIGNATION:	Conservation Area, 6 LBs	NEW ENTRY?:	No
CONDITION:	Poor	TREND:	Deteriorating
vulnerability:	Low	CONTACT:	Jon Ackroyd (LPA) 01274 433952
SITE NAME:	St Paul		
DESIGNATION:	Conservation Area, 18 LBs, part in RPG grade II	NEW ENTRY?:	No
CONDITION:	Very bad	TREND:	Deteriorating
vulnerability:	Low	CONTACT:	Jon Ackroyd (LPA) 01274 433952
ITE NAME:	The Goitside, Bradford		
DESIGNATION:	Conservation Area, 5 LBs	NEW ENTRY?:	No
CONDITION:	Very bad	TREND:	Deteriorating
vulnerability:	Low	CONTACT:	Jon Ackroyd (LPA) 01274 433952
SITE NAME:	Thornton		
DESIGNATION:	Conservation Area, 52 LBs	NEW ENTRY?:	No
CONDITION:	Very bad	TREND:	Deteriorating
VULNERABILITY:	Low	CONTACT:	Jon Ackroyd (LPA) 01274 433952

PRIORITY CATEGORIES

- implemented.

 C Slow decay; no solution agreed.
- Immediate risk of further rapid deterioration or loss of fabric; no solution agreed. Immediate risk of further rapid deterioration or loss of fabric; solution agreed but not yet implemented.

 Slow decay; solution agreed but for tyet implemented. Under repair or in fair to good repair, but no user identified; or under threat of vacancy with no obvious new user (applicable only to buildings capable of beneficial like) use).
 - Repair scheme in progress and (where applicable) end use or user identified; or functionally redundant buildings with new use agreed but not yet implemented.

NOTE Last year's priority category is shown in brackets (otherwise, New Entry is noted).

ABBREVIATIONS

CA Conservation Area Listed Building LPA Local Planning Author NP National Park RPG Registered Park and G SM Scheduled Monumen UA Unitary Authority WHS World Heritage Site Conservation Area Listed Building Local Planning Authority National Park Registered Park and Garden Scheduled Monument

BRADFORD / KIRKLEES / LEEDS



© Battlefields Trust

SITE NAME: Battle of Adwalton Moor, Drighlington DESIGNATION: Registered Battlefield, LB grade II Generally satisfactory but with CONDITION: significant localised problems VULNERABILITY: High TREND: Stable PRIORITY CATEGORY: D (D) OWNER TYPE: Private LIST ENTRY NUMBER: 1000000

The 1643 battle during the English Civil War on moorland outside Bradford in which some 14,000 men fought, gave control of the north of England to the Royalists. The battlefield faces various development pressures. Historic England is advising Local Planning Authorities on managing these issues through their respective Local Plans.

Contact: Keith Emerick 01904 601988

CALDERDALE



© Historic England

Former boiler house and attached chimney to north of Old Lane Mill, Old Lane

DESIGNATION: Listed Building grade II*

CONDITION: Very bad

OCCUPANCY: Vacant/not in use

PRIORITY CATEGORY: C (C)

OWNER TYPE: Private

OWNER TYPE: Private
LIST ENTRY NUMBER: 1272533

Boiler house and integral chimney of 1827 to 1828, built to serve Old Lane Mill which is the oldest and largest surviving example of a multi-storey, steam-powered, iron-framed textile mill in Halifax. Not in use and in poor repair.

Contact: Nicky Brown 01904 601985



© Historic England

Old Lane Mill, Old Lane, Rawson's Mill, Old Lane, Rawson's Mill, Old Lane

DESIGNATION: Listed Building grade II*

CONDITION: Poor

OCCUPANCY: Vacant/not in use

PRIORITY CATEGORY: C (C)

OWNER TYPE: Private

LIST ENTRY NUMBER: |244|44

Worsted mill of 1825 to 1828, the oldest and largest surviving example of a multi-storey, steam-powered, iron-framed textile mill in Halifax. Unoccupied and in poor repair. This site has been subject to heritage crime. Planning and Listed building consent have been applied for for conversion of the mill to residential apartments.

Contact: Nicky Brown 01904 601985



© Historic England

SITE NAME:	Ovenden Hall, Ovenden Road
DESIGNATION:	Listed Building grade II*
CONDITION:	Poor
OCCUPANCY:	Vacant/not in use
PRIORITY CATEGORY:	C (C)
OWNER TYPE:	Commercial company
LIST ENTRY NUMBER:	1242456

Completed 1662 for Joseph Fourness, a wealthy agent engaged in the buying and selling of cloth in London. It has an imposing south front of higher quality masonry, originally with three gables; the west wing was added in the late C19. A service wing was added in the C18 and has recently been converted to self-contained dwellings. The roof to the hall is in poor condition with attendant decay. The building has been subject to heritage crime. Historic England is working with the owners to cost repairs to the building and explore opportunities for reuse.

Contact: Richard Butterfield 01904 601995

PRIORITY CATEGORIES

- A Immediate risk of further rapid deterioration or loss of fabric; no solution agreed.
- solution agreed.

 Immediate risk of further rapid deterioration or loss of fabric; solution agreed but not yet implemented.
- C Slow decay; no solution agreed.
- Slow decay; solution agreed but F not yet implemented.
- E Under repair or in fair to good repair, but no user identified; or under threat of vacancy with no obvious new user (applicable only to buildings capable of beneficial use).
- Repair scheme in progress and (where applicable) end use or user identified; or functionally redundant buildings with new use agreed but not yet implemented.

NOTE Last year's priority category is shown in brackets (otherwise, New Entry is noted).

ory is LB rwise, LPA NP RPG



© Historic England

SITE NAME:	Scout Hall, Lee Lane, Halifax
DESIGNATION:	Listed Building grade II*
CONDITION:	Fair

OCCUPANCY: Occupied/in use

PRIORITY CATEGORY: F (F)

OWNER TYPE: Private

LIST ENTRY NUMBER 1203783

Late C17 house. The interior has been converted and is occupied as a dwelling. The external stone work repairs are not yet complete.

Contact: Bryan Davies 01904 601867



© Historic England

SITE NAME: Former lock-up, 121, Keighley Road, Illingworth, Halifax DESIGNATION: Listed Building grade II* CONDITION: Very bad OCCUPANCY: Vacant/not in use PRIORITY CATEGORY: B (B) OWNER TYPE: Local authority

LIST ENTRY NUMBER: 1314017

Dating to 1823 the lock-up is a small two-storey building with coursed sandstone walls and stone slate roof. The roof covering and drainage is in very poor condition. North Halifax Historic Buildings Preservation Trust hopes to acquire the building by asset transfer from the Local Authority. A condition survey and options appraisal has been completed with grant from the Architectural Heritage Fund and a schedule of repair has been developed with grant from Historic England. A working party, organised by the Society for the Protection of Ancient Buildings, has carried out some holding repairs.

Contact: Nicky Brown 01904 601985



© Historic England

SITE NAME: Double aisled barn to north west of Kirklees Priory Gatehouse, Kirklees Park, **Brighouse** Listed Building grade I, RPG DESIGNATION: grade II CONDITION: Fair

OCCUPANCY: Part occupied/part in use PRIORITY CATEGORY: C(C)OWNER TYPE: Private

Aisled barn. One of the farm buildings of the former Priory, with a CI5 timber frame, later stone-clad. The north east corner of stables and the north threshing porch are unstable. The roof of the stables is in poor condition, although some maintenance has been carried out. Repair and reuse is under discussion.

LIST ENTRY NUMBER: 1133848

Contact: Giles Proctor 01904 601981



© Historic England

SITE NAME: Home Farm Building No. 6, Kirklees Park, Brighouse Listed Building grade II*, RPG DESIGNATION: grade II CONDITION: Very bad OCCUPANCY: Vacant/not in use PRIORITY CATEGORY: C(C)OWNER TYPE: Private

Early C17 cowhouse and a two cell house, possibly originally a slaughter house. The east gable wall and the roof have partially collapsed. The fallen material has been cleared and the building has been made safe.



© Historic England

LIST ENTRY NUMBER: 1133805 L-shaped aisled barn, Kirklees SITE NAME: Park, Brighouse Listed Building grade II*, RPG DESIGNATION: grade II CONDITION:

Vacant/not in use

C (C)

mid-C17. An area of roof is missing to the north and there is some timber decay to the frame. Some maintenance has been undertaken.

Aisled barn, early C16, encased in stone during the early to

Contact: Giles Proctor 01904 601981

OWNER TYPE: Private LIST ENTRY NUMBER: 1133808

OCCUPANCY:

PRIORITY CATEGORY:

Contact: Giles Proctor 01904 601981

PRIORITY CATEGORIES

- Immediate risk of further rapid deterioration or loss of fabric; no
- solution agreed. Immediate risk of further rapid deterioration or loss of fabric: solution agreed but not yet implemented.
- Slow decay; no solution agreed.
- Slow decay; solution agreed but not yet implemented.
- Under repair or in fair to good repair, but no user identified; or under threat of vacancy with no obvious new user (applicable only to buildings capable of beneficial
- Repair scheme in progress and (where applicable) end use or user identified; or functionally redundant buildings with new use agreed but not yet implemented.

Last year's priority category is shown in brackets (otherwise, New Entry is noted).

I PA ΝP RPG

PRIORITY CATEGORY:

LIST ENTRY NUMBER:

LIST ENTRY NUMBER:

LIST ENTRY NUMBER:

OWNER TYPE:



© Historic England

SITE NAME:	Malthouse, Kirklees Park, Brighouse
DESIGNATION:	Listed Building grade I, RPG grade II
CONDITION:	Fair
OCCUPANCY:	Vacant/not in use

C (C)

Private

1133809

Malthouse, late C17, which forms part of a farm complex. The building is in a stable condition, but disused.

Contact: Giles Proctor 01904 601981

	IIIII
· iii	
大水川 作品 日本 上書 十二	

12,000	SITE NAME:	Broad Bottom Old Hall, Mytholmroyd, Hebden Royd
	DESIGNATION:	Listed Building grade II*
	CONDITION:	Poor
	OCCUPANCY:	Vacant/not in use
	PRIORITY CATEGORY:	D (D)
	OWNER TYPE:	Private
	LIST ENTRY NUMBER:	1279330

A rare and important example of an aisled timber-framed open hall dating to 1464 and encased in stone in late C16. Watertight but vacant for some years and vulnerable to decay without a sustaining use. Óld Hall was probably built for the Draper family, who were cloth merchants. The estate is typical of the post-medieval economy of the Calder valley combining small-scale farming with textile production. Tree ring dating and a historical and architectural survey have been completed. Historic England grant-aided Project Development is complete.

Contact: Nicky Brown 01904 601985

Contact: Nicky Brown 01904 601985



© Historic England

© Historic England

5.7.2.7.0.4.12.	Greenwood Lee, Widdop Road, Heptonstall
DESIGNATION:	Listed Building grade II*
CONDITION:	Very bad
OCCUPANCY:	Vacant/not in use
PRIORITY CATEGORY:	F (C)
OWNER TYPE:	Private

1265719

Rarn to north west of

Late C16 aisled barn. Major failure of roof structure and loss of roof covering. The east end gable wall has Listed Building Consent to rebuild and work is on site to repair and restore the building.



© Historic England

	Wainsgate Lane, Hebden Bridge, Wadsworth
DESIGNATION:	Listed Building grade II*
CONDITION:	Poor
OCCUPANCY:	Part occupied/part in use
PRIORITY CATEGORY:	C (C)
OWNER TYPE:	Charity (heritage)

Wainsgate Bantist Church

Former chapel with attached Sunday school and minister's house dating from 1859. The chapel is now wind and water tight following grant-aided repairs but the interior remains in very poor condition following prolonged and extensive water ingress and this is limiting the use of the building.



© Historic England

SITE NAME:	Church of St Peter, Town Gate, Halifax
DESIGNATION:	Listed Place of Worship grade I
CONDITION:	Poor
PRIORITY CATEGORY:	C (C)
OWNER TYPE:	Religious organisation
LIST ENTRY NUMBER:	1313775

1227399

Church of 1763 to 1766 in the Classical style, based on the design for the Church of the Holy Trinity, Leeds. The building incorporates a nave with massive composite columns and horseshoe gallery, north organ chamber and vestry, apsidal sanctuary and three-stage west tower. The finely decorated interior is particularly noteworthy and includes Royal Arms dated 1766 flanked by four cartouches with coats of arms by Guiseppe Cortese, the Ten

Commandments and relief figures of Moses and Jesus. Water ingress is causing damage to the finishes and decorations.

Contact: Bryan Davies 01904 601867

Contact: Nicky Brown 01904 601985

PRIORITY CATEGORIES

- Immediate risk of further rapid deterioration or loss of fabric; no
- solution agreed. Immediate risk of further rapid deterioration or loss of fabric; solution agreed but not yet implemented.
- Slow decay; no solution agreed.
- Slow decay; solution agreed but F not yet implemented.
- Under repair or in fair to good repair, but no user identified; or under threat of vacancy with no obvious new user (applicable only to buildings capable of beneficial
- Repair scheme in progress and (where applicable) end use or user identified; or functionally redundant buildings with new use agreed but not yet implemented.

Last year's priority category is shown in brackets (otherwise, New Entry is noted).



SITE NAME:	Church of St Paul, Queen's Road, King Cross
DESIGNATION:	Listed Place of Worship grade II*
CONDITION:	Poor
PRIORITY CATEGORY:	D (D)
OWNER TYPE:	Religious organisation
LIST ENTRY NUMBER:	1258113

Large parish church of 1911 to 1912 in the free-Perpendicular style by Sir Charles Nicholson. The church comprises a three-stage west tower; nave with aisles and porches; chancel with chapel, vestries and an organ chamber with a south west bellcote turret. Masonry is in poor condition, particularly to the tower which suffers extensive water ingress. The tower and nave roofs are also defective. A scheme for repair has been approved and fundraising is ongoing.

Contact: Bryan Davies 01904 601867

© Historic England

© Historic England


© Historic England



SITE NAME:	Christ Church, Church Lane, Mount Pellon
DESIGNATION:	Listed Place of Worship grade II
CONDITION:	Fair
PRIORITY CATEGORY:	D (C)
OWNER TYPE:	Religious organisation
LIST ENTRY NUMBER:	1313998

Large Gothic Revival Commissioners' Church built in 1853 to 1854. Some roofs in poor condition. A National Lottery Heritage Fund Grants for Places of Worship Repair grant was accepted in 2018 and repairs have been carried out to the south arcade and the roofs, masonry and rainwater goods of the tower and Lady Chapel. A further phase of roof repair is planned.

Contact: Bryan Davies 01904 601867



SITE NAME:	Church of St James, Church Lane, Hebden Royd
DESIGNATION:	Listed Place of Worship grade II
CONDITION:	Fair
PRIORITY CATEGORY:	C (C)
OWNER TYPE:	Religious organisation
LIST ENTRY NUMBER:	1229139

Early C19 Gothic church, with additions by Richard Norman Shaw. The north slope of the roof was re-covered in 2016 with the support of a National Lottery Heritage Fund Grant for Places of Worship. A further NLHF grant for the re-covering of the south roof slope has been withdrawn, although some urgent repairs have been carried out.

Contact: Giles Proctor 01904 601981

SITE NAME:	Church of St Michael and All Angels, Burnley Road, Todmorden
DESIGNATION:	Listed Place of Worship grade II
CONDITION:	Fair
PRIORITY CATEGORY:	C (C)
OWNER TYPE:	Religious organisation
LIST ENTRY NUMBER:	1133755

A church by Charles Hodgson Fowler, built in 1902, with embattled west tower and octagonal spire. It is constructed from hammer-dressed stone with ashlar dressings. The vestry roof has recently been repaired. Some further work is needed to the south aisle roof and the tower.

© Historic England

PRIORITY CATEGORY:	C (C)	
OWNER TYPE:	Religious organisation	
LIST ENTRY NUMBER:	1133755	Contact: Giles

Proctor 01904 601981

SITE NAME:	Castle Hill univallate defended settlement, Kirklees	Park	
DESIGNATION:	Scheduled Monument, LB grade II, RPG grade II	LIST ENTRY NUMBER:	1005806
CONDITION:	Generally unsatisfactory with major localised problems	TREND:	Declining
PRINCIPAL VULNERABILITY:	Scrub/tree growth	NEW ENTRY?:	No
OWNER TYPE:	Private	CONTACT:	Nicky Brown 01904 601985
SITE NAME:	Mill gas plant, Shaw Lodge Mills		
SITE NAME: DESIGNATION:	Mill gas plant, Shaw Lodge Mills Scheduled Monument	LIST ENTRY NUMBER:	1005783
		LIST ENTRY NUMBER: TREND:	1005783 Declining
DESIGNATION:	Scheduled Monument Generally unsatisfactory with major localised		

PRIORITY CATEGORIES

- Immediate risk of further rapid deterioration or loss of fabric; no
- solution agreed. Immediate risk of further rapid deterioration or loss of fabric; solution agreed but not yet implemented.
- Slow decay; no solution agreed.
- Under repair or in fair to good repair, but no user identified; or under threat of vacancy with no obvious new user (applicable only to buildings capable of beneficial
- Repair scheme in progress and (where applicable) end use or user identified; or functionally redundant buildings with new use agreed but not yet implemented.

Last year's priority category is shown in brackets (otherwise, New Entry is noted).

ABBREVIATIONS

Conservation Area Listed Building Local Planning Authority National Park LPA ΝP RPG Registered Park and Garden Scheduled Monument Unitary Authority World Heritage Site

12.117.1027.1171.01.120237.110	THE STATE OF THE S		
SITE NAME:	Ventilation chimney and furnace house 260 metres	south of Park Farn	n
DESIGNATION:	Scheduled Monument, part in RPG grade II	LIST ENTRY NUMBER:	1017655
CONDITION:	Generally unsatisfactory with major localised problems	TREND:	Declining
PRINCIPAL VULNERABILITY:	Collapse	NEW ENTRY?:	No
OWNER TYPE:	Private	CONTACT:	Nicky Brown 01904 601985
SITE NAME:	Cairnfield on Ringstone Edge Moor, 240 metres so	outh west of Clay H	ouse, Ripponden
DESIGNATION:	Scheduled Monument	LIST ENTRY NUMBER:	1018560
CONDITION:	Generally unsatisfactory with major localised problems	TREND:	Declining
PRINCIPAL VULNERABILITY:	Arable ploughing	NEW ENTRY?:	No
OWNER TYPE:	Private	CONTACT:	Nicky Brown 01904 601985
SITE NAME:	Ring cairn known as the Ring of Stones on Ringston Ripponden	ne Edge Moor, 800	metres south of Upper Gosling Royd
DESIGNATION:	Scheduled Monument	LIST ENTRY NUMBER:	1018559
CONDITION:	Generally satisfactory but with significant localised problems	TREND:	Unknown
PRINCIPAL VULNERABILITY:	Arable clipping	NEW ENTRY?:	No
OWNER TYPE:	Private	CONTACT:	Nicky Brown 01904 601985
SITE NAME:	Akroydon		
DESIGNATION:	Conservation Area, 27 LBs	NEW ENTRY?:	No
CONDITION:	Poor	TREND:	Deteriorating
VULNERABILITY:	Medium	CONTACT:	Kate Peach (LPA) 01422 392265
SITE NAME:	Elland		
DESIGNATION:	Conservation Area, 20 LBs	NEW ENTRY?:	No
COLUDITION		TREND:	Impropries
CONDITION:	Very bad	TREND.	Improving

KIRKLEES



(C)	Histor	ic Fi	ngla	no

SITE NAME:	Former Huddersfield Infirmary
DESIGNATION:	Listed Building grade II*, CA
CONDITION:	Poor
OCCUPANCY:	Vacant/not in use
PRIORITY CATEGORY:	C (C)
OWNER TYPE:	Commercial company
LIST ENTRY NUMBER:	1228645

Huddersfield's first infirmary was opened in 1831 to designs by architect John Oates. It was built in response to concerns about industrial accidents and funded by public donations. Originally set in landscaped gardens, its grand entrance was modelled on a Greek temple. Through later additions, its accommodation grew from 20 beds to 85 by 1885. It was last in use as a college. The roof is leaking significantly causing damage to the roof structure, walls and interior. The building has been subject to heritage crime. Its reuse forms part of a major mixed use development proposal, Trinity West.

Contact: Bryan Davies 01904 601867



SITE NAME:	New House Hall, Newhouse Road
DESIGNATION:	Listed Building grade II*
CONDITION:	Fair
OCCUPANCY:	Vacant/not in use
PRIORITY CATEGORY:	F (F)
OWNER TYPE:	Private
LIST ENTRY NUMBER:	1279156

Built by Thomas Brooke in c1550, the hall range and solar wing were altered in C17 by later generations of the Brooke family and the east wing was rebuilt in 1865 and refronted in 1903. The oldest part of the hall was extensively damaged by a fire in April 2017. A new owner is undertaking repairs to the house, although a temporary roof was still in place in April 2023.

Contact: Giles Proctor 01904 601981

PRIORITY CATEGORIES

Historic England

- A Immediate risk of further rapid deterioration or loss of fabric; no solution agreed.
- solution agreed.

 B Immediate risk of further rapid deterioration or loss of fabric; solution agreed but not yet implemented.
- C Slow decay; no solution agreed.
- D Slow decay; solution agreed but F not yet implemented.
- Under repair or in fair to good repair, but no user identified; or under threat of vacancy with no obvious new user (applicable only to buildings capable of beneficial use).
- Repair scheme in progress and (where applicable) end use or user identified; or functionally redundant buildings with new use agreed but not yet implemented.

NOTE

Last year's priority category is shown in brackets (otherwise, New Entry is noted).

ABBREVIATIONS



© Historic England

SITE NAME: Boiler house, engine house, rope race, water tower and powerhouse at Westwood Mills, Lowestwood Lane, Linthwaite, Huddersfield

DESIGNATION: Listed Building grade II*, CA

Vacant/not in use

CONDITION: Very bad

PRIORITY CATEGORY: B (B)

OWNER TYPE: Commercial company

LIST ENTRY NUMBER: 1271263

Early C19 boiler and engine houses, rope race with water tower and powerhouse to former mill. Other buildings on the site include the former scribbling, carding and fulling mill, office, warehouse and workshops. An application was submitted in 2020 for conversion of the mill to residential

Contact: Richard Butterfield 01904 601995



© Historic England

SITE NAME: Mill Dam at Westwood Mills, Lowestwood Lane, Linthwaite, Huddersfield DESIGNATION: Listed Building grade II*, CA CONDITION: Poor

OCCUPANCY: Vacant/not in use

PRIORITY CATEGORY: B (B)

Commercial company

LIST ENTRY NUMBER: 1271264

LIST ENTRY NUMBER:

OWNER TYPE:

Early C19 dam to mill pond with retaining wall and sluice gates at north to water wheel and at south to overflow. Other buildings on the site include the former scribbling, carding and fulling mill, office, warehouse and workshops. An application was submitted in 2020 for conversion of the mill to residential use with associated landscaping.

Contact: Richard Butterfield 01904 601995



© Historic England

SITE NAME: North Range at Westwood Mills, Lowestwood Lane, Linthwaite, Huddersfield DESIGNATION: Listed Building grade II*, CA CONDITION: Very bad OCCUPANCY: Vacant/not in use PRIORITY CATEGORY: B (B) OWNER TYPE: Commercial company

1216965

Warehouse and workshop range to early C19 mill complex. Buildings at the site include former scribbling, carding and fulling mill, office, warehouse, workshops, boiler and engine house. The roof and internal floor structure to the north range has collapsed. An application was submitted in 2020 for conversion of the mill complex to residential use.

Contact: Richard Butterfield 01904 601995



© Historic England

SITE NAME: Offices and workshop ranges at Westwood Mills, Lowestwood Lane, Linthwaite, Huddersfield DESIGNATION: Listed Building grade II*, CA CONDITION: Very bad OCCUPANCY: Vacant/not in use PRIORITY CATEGORY: B (B)

Early C19 office and workshop range to mill. Other buildings on the site include the former scribbling, carding and fulling mill, warehouse, boiler and engine houses. The roof structure has collapsed, along with sections of external masonry. An application was submitted in 2020 for conversion of the mill to residential use.

Early C19 scribbling, carding and fulling mill. Other buildings

structure of the west block have collapsed, as have sections

of external wall masonry. An application was submitted in 2020 for conversion of the mill to residential use.

on the site include an office, warehouse, workshops, as

well as engine and boiler houses. The roof and internal

Commercial company LIST ENTRY NUMBER: 1217132

Contact: Richard Butterfield 01904 601995



© Historic England

SITE NAME: West Block at Westwood Mills, Lowestwood Lane, Linthwaite, Huddersfield DESIGNATION: Listed Building grade II*, CA CONDITION: Very bad OCCUPANCY: Vacant/not in use PRIORITY CATEGORY: B (B) OWNER TYPE: Commercial company

1216966

Contact: Richard Butterfield 01904 601995

PRIORITY CATEGORIES

- Immediate risk of further rapid deterioration or loss of fabric; no
- solution agreed. Immediate risk of further rapid deterioration or loss of fabric: solution agreed but not yet implemented.
- Slow decay; no solution agreed.
- Slow decay; solution agreed but not yet implemented.

LIST ENTRY NUMBER:

- Under repair or in fair to good repair, but no user identified; or under threat of vacancy with no obvious new user (applicable only to buildings capable of beneficial
- Repair scheme in progress and (where applicable) end use or user identified; or functionally redundant buildings with new use agreed but not yet implemented.

Last year's priority category is shown in brackets (otherwise. New Entry is noted).

ABBREVIATIONS

Conservation Area Listed Building Local Planning Authority National Park I PA ΝP RPG Registered Park and Garden Scheduled Monument Unitary Authority World Heritage Site

LIST ENTRY NUMBER:



© Historic England

© Historic England

© Historic England

SITE NAME:	Hopton Congregational Church, Calder Road, Mirfield
DESIGNATION:	Listed Building grade II*
CONDITION:	Fair
OCCUPANCY:	Part occupied/part in use
PRIORITY CATEGORY:	F (F)
OWNER TYPE:	Private

1134675

Former church with attached school buildings to rear, dated 1829. Largely unaltered and retaining box pews in the body of the church and original windows throughout. Water penetration has resulted in patches of timber decay and a failing roof truss. Planning Permission granted for enabling development subject to a Section 106 agreement over phasing of repair work to the church. Some repairs to roof already carried out. New owners have carried out repairs to windows and pews.

Contact: Bryan Davies 01904 601867

	MA
AL	1 Time

SITE NAME:	Christ Church, Church Lane, Batley and Liversedge
DESIGNATION:	Listed Place of Worship grade II
CONDITION:	Poor
PRIORITY CATEGORY:	C (C)
OWNER TYPE:	Religious organisation

Church of 1812 to 1816 by Thomas Taylor of Leeds. Gothic in style with west tower. Roofs are in poor repair. Repairs to tower completed with funding from National Lottery Heritage Fund and Historic England's former Repair Grant for Places of Worship scheme. A further phase of work to repair the north elevation is required.


LIST ENTRY NUMBER: 1313710 Contact: Bryan Davies 01904 601867



SITE NAME:	Church of St Stephen, Lidget Street, Huddersfield
DESIGNATION:	Listed Place of Worship grade II
CONDITION:	Fair
PRIORITY CATEGORY:	C (C)
OWNER TYPE:	Religious organisation
LIST ENTRY NUMBER:	1134994

Church of 1829 by John Oates of Halifax in Gothic style. Rainwater goods and drainage in poor condition. Repair works to the tower and south porch were carried out in 2015 with funding from the National Lottery Heritage Fund's former Grants for Places of Worship scheme. A further phase of repair is required to return the church to good condition.

Contact: Bryan Davies 01904 601867



SITE NAME:	Church of St Thomas, Manchester Road, Huddersfield
DESIGNATION:	Listed Place of Worship grade II*
CONDITION:	Fair
PRIORITY CATEGORY:	C (C)
OWNER TYPE:	Religious organisation
LIST ENTRY NUMBER:	1134950

Church of 1857 to 1859 by Sir George Gilbert Scott. North and south roof slopes have now been successfully repaired with two phases of funding from the National Lottery Heritage Fund and Historic England. However, a further phase of repair is needed to return the tower to good condition. The congregation is planning to replace the failed heating system.

Contact: Bryan Davies 01904 601867

© Historic England



© Historic England

SITE NAME:	Church of St John, St John's Road, Huddersfield
DESIGNATION:	Listed Place of Worship grade II*, CA
CONDITION:	Fair
PRIORITY CATEGORY:	D (D)
OWNER TYPE:	Religious organisation
LIST ENTRY NUMBER:	1217625

Victorian church by William Butterfield with tower and spire. Works to stabilise and repair the east end of the church and repair the roofs were carried out with grant-aid from the National Lottery Heritage Fund and Historic England. A Heritage Stimulus Fund grant, administered by Historic England, has recently supported repairs to the tower. A further phase of work to repair the west window is required.

Contact: Bryan Davies 01904 601867

PRIORITY CATEGORIES

- A Immediate risk of further rapid deterioration or loss of fabric; no
- solution agreed.

 B Immediate risk of further rapid deterioration or loss of fabric; solution agreed but not yet implemented.
- C Slow decay; no solution agreed.
- D Slow decay; solution agreed but F not yet implemented.
- E Under repair or in fair to good repair, but no user identified; or under threat of vacancy with no obvious new user (applicable only to buildings capable of beneficial use).
- Repair scheme in progress and (where applicable) end use or user identified; or functionally redundant buildings with new use agreed but not yet implemented.

NOTE
Last year's priority category is shown in brackets (otherwise, New Entry is noted).



SITE NAME:	Church of St Mark, St Marks Road, Huddersfield
DESIGNATION:	Listed Place of Worship grade II
CONDITION:	Poor
PRIORITY CATEGORY:	C (C)
OWNER TYPE:	Religious organisation
LIST ENTRY NUMBER:	1217677

Parish church of 1877 to 1882 in the Decorated style with south west tower added in 1914. Roofs, rainwater goods and masonry are generally in poor condition, although repairs were undertaken in 2021 to the roof of the Lady Chapel.

© Historic England



SITE NAME:	Church of the Holy Trinity, Trinity Street, Huddersfield
DESIGNATION:	Listed Place of Worship grade II*, CA
CONDITION:	Fair
PRIORITY CATEGORY:	C (C)
OWNER TYPE:	Religious organisation
LIST ENTRY NUMBER:	1223128

Gothic style parish church of 1816 to 1819 by Leeds architect Thomas Taylor, built to serve the growing population housed in the middle class villas and terraces of the surrounding area. Roof defects are causing localised deterioration of internal finishes and decorations. Repairs to the south nave and south aisle roofs completed in 2017 with a grant from the National Lottery Heritage Fund's former Grants for Places of Worship scheme. A further phase of work is required to repair the remaining roofs. Some repairs have recently been undertaken to the tower.

Contact: Bryan Davies 01904 601867

Contact: Bryan Davies 01904 601867

© Historic England



SITE NAME:	Christ Church, Woodhouse Hill, Huddersfield
DESIGNATION:	Listed Place of Worship grade II
CONDITION:	Poor
PRIORITY CATEGORY:	C (C)
OWNER TYPE:	Religious organisation
LIST ENTRY NUMBER:	1225622

Gothic Revival parish church of 1823 to 1824 by Leeds architect Thomas Taylor, built to accommodate the growing population of industrial Huddersfield. Widespread defects affecting weathering details, rainwater goods, masonry and windows. Structural movement in evidence to organ chamber, tower and spire. Repairs to the tower and spire and general masonry have been completed in 2018 with a National Lottery Heritage Fund Grant for Places of Worship. A further phase of work to repair the organ chamber is required.

Contact: Bryan Davies 01904 601867

© Historic England



SITE NAME:	Church of Emmanuel, Huddersfield Road, Kirkburton
DESIGNATION:	Listed Place of Worship grade II
CONDITION:	Poor
PRIORITY CATEGORY:	C (C)
OWNER TYPE:	Religious organisation
LIST ENTRY NUMBER:	1135365

Gothic Revival church dating to 1868 with arched, braced hammerbeam roof. Repair works to the nave and chancel ridges were carried out in 2016 with funding from the National Lottery Heritage Fund's former Grants for Places of Worship scheme. Issues with the tower masonry have also been identified and a future phase of repair is required to return the tower to good condition.

Contact: Bryan Davies 01904 601867

© Historic England



© Historia	: England

SITE NAME:	Church of St Thomas, Marsh Hall Lane, Kirkburton
DESIGNATION:	Listed Place of Worship grade II, CA
CONDITION:	Poor
PRIORITY CATEGORY:	C (C)
OWNER TYPE:	Religious organisation

1135375

Gothic Revival church by James Mallinson and William Swinden Barber consecrated in 1870. The church comprises five-bay nave and two-bay chancel with organ chamber and vestry on north side and three-stage tower with spire on south side. The east window is in poor condition, held in place with temporary supports; roofs, rainwater goods and masonry also poor.

Contact: Bryan Davies 01904 601867

PRIORITY CATEGORIES

- A Immediate risk of further rapid deterioration or loss of fabric; no solution agreed.
- solution agreed.

 B Immediate risk of further rapid deterioration or loss of fabric; solution agreed but not yet implemented.
- C Slow decay; no solution agreed.
- Slow decay; solution agreed but F not yet implemented.

LIST ENTRY NUMBER:

- E Under repair or in fair to good repair, but no user identified; or under threat of vacancy with no obvious new user (applicable only to buildings capable of beneficial use).
- Repair scheme in progress and (where applicable) end use or user identified; or functionally redundant buildings with new use agreed but not yet implemented.

NOTE Last year's priority category is shown in brackets (otherwise,

New Entry is noted).

SITE NAME:	Frales Devillates 200 materials and of Charachill Far	Darahii Dala		
DESIGNATION:	Emley Day Holes, 200 metres east of Churchill Far	LIST ENTRY NUMBER:	1017/5/	
DESIGNATION.	Scheduled Monument	LIST ENTIAL MODIBER:	1017656	
CONDITION:	Generally unsatisfactory with major localised problems	TREND:	Declining	
PRINCIPAL VULNERABILITY:	Scrub/tree growth	NEW ENTRY?:	No	
OWNER TYPE:	Private	CONTACT:	Nicky Brown 01904 601985	
SITE NAME:	Medieval ironstone pits south of Bentley Grange, Denby Dale			
DESIGNATION:	Scheduled Monument	LIST ENTRY NUMBER:	1005786	
CONDITION:	Generally satisfactory but with significant localised problems	TREND:	Declining	
PRINCIPAL VULNERABILITY:	Scrub/tree growth	NEW ENTRY?:	No	
OWNER TYPE:	Private	CONTACT:	Nicky Brown 01904 601985	
SITE NAME:	Crosland Lower Hall moated site, Meltham			
DESIGNATION:	Scheduled Monument	LIST ENTRY NUMBER:	1013896	
CONDITION:	Generally satisfactory but with significant localised problems	TREND:	Declining	
PRINCIPAL VULNERABILITY:	Development requiring planning permission	NEW ENTRY?:	No	
OWNER TYPE:	Private	CONTACT:	Nicky Brown 01904 601985	
SITE NAME:	Birkby, Huddersfield			
DESIGNATION:	Conservation Area, 33 LBs	NEW ENTRY?:	No	
CONDITION:	Very bad	TREND:	Deteriorating	
VULNERABILITY:	High	CONTACT:	Sue Brooks (LPA) 01484 221000	
SITE NAME:	Dewsbury			
DESIGNATION:	Conservation Area, 42 LBs	NEW ENTRY?:	No	
CONDITION:	Very bad	TREND:	Improving	
VULNERABILITY:	Medium	CONTACT:	Sue Brooks (LPA) 01484 221000	
SITE NAME:	Huddersfield, Huddersfield			
DESIGNATION:	Conservation Area, 214 LBs	NEW ENTRY?:	No	
CONDITION:	Very bad	TREND:	Improving	
VULNERABILITY:	Medium	CONTACT:	Sue Brooks (LPA) 01484 221000	
SITE NAME:	Station Road - Batley, Batley			
DESIGNATION:	Conservation Area, 19 LBs	NEW ENTRY?:	Yes	
CONDITION:	Very bad	TREND:	Deteriorating	
VULNERABILITY:	High	CONTACT:	Sue Brooks (LPA) 01484 221000	

LEEDS



Calverley Old Hall, 14-24, Woodhall Road

DESIGNATION: Listed Building grade I, CA

CONDITION: Poor

OCCUPANCY: Part occupied/part in use

PRIORITY CATEGORY: F (F)

OWNER TYPE: Charity (heritage)

1265966

Medieval manor house with C15 Great Hall, solar wing and chapel, also later extensions and alterations. The unoccupied buildings are generally in poor condition and the timber-framed solar wing was of particular concern. A design team has worked up proposals for repair and conversion as holiday lets for the Landmark Trust. Listed Building Consent has been granted. Culture Recovery Fund and National Lottery Heritage Fund grants have been awarded. Work has started on site with the roof being the first item to be repaired reducing the risk of damage to the building.

Contact: Bryan Davies 01904 601867

PRIORITY CATEGORIES

© Historic England

- A Immediate risk of further rapid deterioration or loss of fabric; no
- solution agreed.

 B Immediate risk of further rapid deterioration or loss of fabric; solution agreed but not yet implemented.
- C Slow decay; no solution agreed.
- D Slow decay; solution agreed but F not yet implemented.

LIST ENTRY NUMBER:

- Under repair or in fair to good repair, but no user identified; or under threat of vacancy with no obvious new user (applicable only to buildings capable of beneficial
- Repair scheme in progress and (where applicable) end use or user identified; or functionally redundant buildings with new use agreed but not yet implemented.

NOTE

Last year's priority category is shown in brackets (otherwise, New Entry is noted).

ABBREVIATIONS

LIST ENTRY NUMBER:

LIST ENTRY NUMBER:

LIST ENTRY NUMBER:

LIST ENTRY NUMBER:



© Historic England

SITE NAME:	Little Temple, Temple Newsam Park
DESIGNATION:	Listed Building grade II*, RPG grade II
CONDITION:	Poor
OCCUPANCY:	N/A
PRIORITY CATEGORY:	C (C)
OWNER TYPE:	Local authority

1255949

A garden eye-catcher and viewpoint built in the 1760s and probably designed by Lancelot 'Capability' Brown. Of sandstone and rendered brick under a stone-slate roof. A hybrid design, mixing classical temple form with gothick detailing. The temple is in poor condition, although a management plan commissioned for the landscape might help to secure the future of the temple. Recent scrub clearance and removal of self-set trees has made it more prominent in the landscape.

Ruined chapel to medieval manor complex. C14. Masonry needs to be consolidated. The site is part of an active Local Heritage Initiative scheme to investigate its surroundings.

Contact: Giles Proctor 01904 601981

h-h-m		P	
FURNIS	Payer.		
			40
			M. Parket

© Historic England

SITE NAME:	Rothwell Castle, Church Street (off)
DESIGNATION:	Scheduled Monument, CA
CONDITION:	Poor
OCCUPANCY:	N/A
PRIORITY CATEGORY:	C (C)
OWNER TYPE:	Private

1005792

Contact: Nicky Brown 01904 601985



SITE NAME:	Stank Hall quasi-manorial site, Dewsbury Road
DESIGNATION:	Scheduled Monument and Listed Building grade II*, part in CA
CONDITION:	Very bad
OCCUPANCY:	Vacant/not in use
PRIORITY CATEGORY:	A (A)

Local authority

1002985 and 1375339

Remains of a major yeoman farm of sub-manorial type, with surviving barn of C15 of eight bays. Southern-most bays rebuilt in stone mid-C17. Roof slates missing. Temporary roof now put in place.



© Historic England

SITE NAME:	Temple Works gate lodge, Marshall Street
DESIGNATION:	Listed Building grade II*, CA
CONDITION:	Poor
OCCUPANCY:	N/A
PRIORITY CATEGORY:	F (D)
OWNER TYPE:	Commercial company

1375166

Small derelict gate lodge to the flax mill of 1836 to 1840. Designed with advice from Joseph Bonomi, in the Egyptian style. The walls are largely stable, but it lacks a roof and the cornice has been damaged by rusting cramps. The lodge has been cleared of fallen material and the cornice stones have been supported as part of a scheme of repair. It is intended that the British Library will occupy the site.

Former farmhouse, 1735. Unitary Development Plan proposes employment land use allocation (offices). Some windows broken and gutters failed. Ceiling collapsed in one

Contact: Giles Proctor 01904 601981

room. Roof holed.

Contact: Nicky Brown 01904 601985



© Historic England

SITE NAME:	Thorpe Hall, Middleton Lane
DESIGNATION:	Listed Building grade II*
CONDITION:	Very bad
OCCUPANCY:	Vacant/not in use
PRIORITY CATEGORY:	A (A)
OWNER TYPE:	Private
LIST ENTRY NUMBER:	1135039

Contact: Nicky Brown 01904 601985

PRIORITY CATEGORIES

- A Immediate risk of further rapid deterioration or loss of fabric; no solution agreed.
- solution agreed.

 B Immediate risk of further rapid deterioration or loss of fabric; solution agreed but not yet implemented.
- C Slow decay; no solution agreed.
- Slow decay; solution agreed but F not yet implemented.

 F. Under repair or in fair to good.
- Under repair or in fair to good repair, but no user identified; or under threat of vacancy with no obvious new user (applicable only to buildings capable of beneficial use).
- Repair scheme in progress and (where applicable) end use or user identified; or functionally redundant buildings with new use agreed but not yet implemented.

NOTE
Last year's priority category is shown in brackets (otherwise, New Entry is noted).

ABBREVIATIONS CA Conservation Area LB Listed Building LPA Local Planning Authority NP National Park RPG Registered Park and Garden SM Scheduled Monument

SM Scheduled Monument
UA Unitary Authority
WHS World Heritage Site

OWNER TYPE:

LIST ENTRY NUMBER:

LIST ENTRY NUMBER:

LIST ENTRY NUMBER:



© Historic England

SITE NAME:	Temple Mill, Marshall Street, Holbeck
DESIGNATION:	Listed Building grade I, CA
CONDITION:	Very bad
OCCUPANCY:	Part occupied/part in use
PRIORITY CATEGORY:	F (F)

1375162

One of the great monuments of the Industrial Revolution, built for James Garth Marshall. Designed by James Coombe and built between 1836 and 40, Joseph Bonomi advised on the design of the Egyptian facade. It fronts a brick-vaulted spinning mill with circular roof lights. Failure of a tie bar has caused the collapse of two front bays. Repairs to the Counting House are being undertaken with Historic England grant. Proposals for the full repair of the buildings are under development. It is intended that the building will be used by the British Library.

Hunting lodge dated 1708 on rainwater heads. Total collapse of the front elevation. Temporary cover on the flanking roofs has failed. Discussions are underway with new owners regarding future use of the buildings.

Contact: Giles Proctor 01904 601981



© Historic England

SITE NAME:	Gazebo north of Clumpcliffe Farmhouse, Methley Lane, Methley
DESIGNATION:	Listed Building grade II*
CONDITION:	Very bad
OCCUPANCY:	Vacant/not in use
PRIORITY CATEGORY:	B (B)
	Б.

OWNER TYPE: Private

LIST ENTRY NUMBER: 1135669

Commercial company

Contact: Nicky Brown 01904 601985

Contact: Nicky Brown 01904 601985



© Historic England Archive

SITE NAME:	St Mary's Convent Church (Mount Saint Mary), Church Road, Richmond Hill
DESIGNATION:	Listed Building grade II*
CONDITION:	Poor
OCCUPANCY:	Vacant/not in use
PRIORITY CATEGORY:	D (D)
OWNER TYPE:	Commercial company

1255558

Former Roman Catholic Church, 1852, by Joseph Hansom. Chancel and transepts by EW Pugin, 1866. Gothic style. Presbytery roof slates are partly missing, the windows are boarded and broken and the interior of the church has been stripped. Surveyed following concern by the Council for public safety. Holding works have been undertaken. Housing development has received consent.

© Historic England Archive

SITE NAME:	Memorial to Queen Victoria, Woodhouse Lane, Woodhouse Moor
DESIGNATION:	Listed Building grade II*, CA
CONDITION:	Poor
OCCUPANCY:	N/A
PRIORITY CATEGORY:	C (C)
OWNER TYPE:	Local authority

1255642

1903 by Sir George Frampton, formerly located in front of the Town Hall. Portland stone base flanked by bronzes of 'Peace' and 'Industry', supporting an enthroned bronze statue of Queen Victoria. The figure of Industry is severely damaged and now in store. The remaining bronzes are corroding. A local group is hoping to support the first phase of repair.

C17 manor house with alterations in 1750-56 by James Paine. Built of magnesian limestone ashlar under a stone slate roof. The house has been vacant for some years and is in poor condition. Potential for reuse has been discussed.

Contact: Nicky Brown 01904 601985



© Historic England

SITE NAME:	Bramham Biggin, Bramham cum Oglethorpe
DESIGNATION:	Listed Building grade II*
CONDITION:	Poor
OCCUPANCY:	Vacant/not in use
PRIORITY CATEGORY:	C (C)
OWNER TYPE:	Private

LIST ENTRY NUMBER: 1135632 Contact: Giles Proctor 01904 601981

PRIORITY CATEGORIES

- A Immediate risk of further rapid deterioration or loss of fabric; no solution agreed.
- solution agreed.

 B Immediate risk of further rapid deterioration or loss of fabric; solution agreed but not yet implemented.
- C Slow decay; no solution agreed.
- D Slow decay; solution agreed but F not yet implemented.
- E Under repair or in fair to good repair, but no user identified; or under threat of vacancy with no obvious new user (applicable only to buildings capable of beneficial use).
- Repair scheme in progress and (where applicable) end use or user identified; or functionally redundant buildings with new use agreed but not yet implemented.

NOTE
Last year's priority category is shown in brackets (otherwise, New Entry is noted).



© Historic England

© Historic England

SITE NAME:	Church of St John the Evangelist, Leeds Road
DESIGNATION:	Listed Place of Worship grade II*, RPG grade II, CA
CONDITION:	Poor
PRIORITY CATEGORY:	C (C)
OWNER TYPE:	Religious organisation
LIST ENTRY NUMBER:	1135676

Landmark church of 1829 with soaring spire in the Early English style designed by Rickman and Hutchinson. Damage to nave and chancel roofs caused extensive internal damage to historic fabric and finishes. Aisle roofs also in poor condition. A first phase of work to repair high-level roofs was completed in 2017 with funding from National Lottery Heritage Fund's former Grants for Places of Worship scheme. Further phases of repair are required to return the church to good condition.

Contact: Bryan Davies 01904 601867



SITE NAME: Church of St Wilfrid, Selby Road DESIGNATION: Listed Place of Worship grade II* CONDITION: PRIORITY CATEGORY: C (C) OWNER TYPE: Religious organisation LIST ENTRY NUMBER: 1256092

Modern 1930s Expressionist church by Randall Wells. The roofs were renewed with funding from National Lottery Heritage Fund and Historic England's former Repair Grants for Places of Worship scheme, but the timber tower and spire are in poor condition and are allowing water to penetrate the fabric of the church. There are further problems with the detailing of some of the rainwater outlets. Historic England has advised on repairs.

Contact: Giles Proctor 01904 601981



SITE NAME:	Church of St Agnes, Stoney Rock Lane
DESIGNATION:	Listed Place of Worship grade II
CONDITION:	Poor
PRIORITY CATEGORY:	C (C)
OWNER TYPE:	Religious organisation
LIST ENTRY NUMBER:	1255970

1886-7 by Kelly & Birchall. Nave and chancel under an unbroken roof, with aisles, of rock-faced sandstone with a Westmorland slate roof. The reredos is of Burmantofts Faience, as is a monument to James Holroyd, the founder of the pottery. Both have sadly been painted over. The church is in poor condition, the slates slipping and with extensive water ingress against the gable walls. As a result, the interior is cold and damp and there are areas of falling plaster. The heating system has failed.

Contact: Giles Proctor 01904 601981



© Historic England

© Diocese of Leeds

SITE NAME:	Church of St Andrew, Haw Lane, Yeadon and Guiseley
DESIGNATION:	Listed Place of Worship grade II, CA
CONDITION:	Poor
PRIORITY CATEGORY:	C (C)
OWNER TYPE:	Religious organisation
LIST ENTRY NUMBER:	1313171

Church by Thomas and Francis Healey dating to 1890 to 1891 in the Arts and Crafts Perpendicular style. Distinctive octagonal bell turret with wooden traceried bellcote and ogival cap. Chancel and vestry roofs, bellcote, rainwater goods and glazing repaired with grant offered under National Lottery Heritage Fund and Historic England's former Repair Grants for Places of Worship scheme. A further phase of work is required to repair the nave, south aisle and transept roofs.

Contact: Bryan Davies 01904 601867

SITE NAME:	Cairn west of Craven Hall Hill		
DESIGNATION:	Scheduled Monument	LIST ENTRY NUMBER:	1010355
CONDITION:	Generally unsatisfactory with major localised problems	TREND:	Declining
PRINCIPAL VULNERABILITY:	Digging	NEW ENTRY?:	No
OWNER TYPE:	Private	CONTACT:	Nicky Brown 01904 601985
SITE NAME:	Medieval farmstead in Ireland Wood, 150 metres no	orth east of Cookr	idge Hospital
SITE NAME: DESIGNATION:	Medieval farmstead in Ireland Wood, 150 metres no Scheduled Monument	orth east of Cookr	idge Hospital
			•
DESIGNATION:	Scheduled Monument Generally unsatisfactory with major localised	LIST ENTRY NUMBER:	1018553

PRIORITY CATEGORIES

- Immediate risk of further rapid deterioration or loss of fabric; no
- solution agreed. Immediate risk of further rapid deterioration or loss of fabric; solution agreed but not yet implemented.
- Slow decay; no solution agreed.
- Slow decay; solution agreed but F not yet implemented.
- Under repair or in fair to good repair, but no user identified; or under threat of vacancy with no obvious new user (applicable only to buildings capable of beneficial
- Repair scheme in progress and (where applicable) end use or user identified; or functionally redundant buildings with new use agreed but not yet implemented.

Last year's priority category is shown in brackets (otherwise. New Entry is noted).

ABBREVIATIONS

Conservation Area Listed Building Local Planning Authority National Park I PA ΝP Registered Park and Garden Scheduled Monument RPG Unitary Authority World Heritage Site

SITE NAME:	Stone hut circle settlement in Clayton Wood on the south west side of Iveson Drive			
DESIGNATION:	Scheduled Mor	nument	LIST ENTRY NUMBER:	1018814
CONDITION:	Generally unsa problems	Generally unsatisfactory with major localised problems		Declining
PRINCIPAL VULNERABILITY:	Visitor erosion	- extensive	NEW ENTRY?:	No
OWNER TYPE:	Local authority	Local authority		Nicky Brown 01904 601985
SITE NAME:	Stone hut circl	e settlement in Iveson Wood		
DESIGNATION:	Scheduled Mor	nument	LIST ENTRY NUMBER:	1018815
CONDITION:	Generally unsa problems	Generally unsatisfactory with major localised problems		Declining
PRINCIPAL VULNERABILITY:	Visitor erosion	Visitor erosion - extensive		No
OWNER TYPE:	Local authority		CONTACT:	Nicky Brown 01904 601985
SITE NAME:	Howley Hall: a	16th century country house and gar	dens, Morley	
DESIGNATION:	Scheduled Mor	nument	LIST ENTRY NUMBER:	1016323
CONDITION:	Generally satist problems	Generally satisfactory but with significant localised problems		Declining
PRINCIPAL VULNERABILITY:	Scrub/tree gro	Scrub/tree growth		No
OWNER TYPE:	Private		CONTACT:	Nicky Brown 01904 601985
	SITE NAME:	Oulton Hall		e grounds laid out in 1809 to 1810 in part
	DESIGNATION:	Registered Park and Garden grade II, 2 LBs, part in CA	WA Nesfield. Cl	Imphry Repton, with mid-C19 additions by hequered C20 history and now split as a Jurse. The De Vere hotel group restored
	CONDITION:	Generally satisfactory but with	the main building	g. The garden layout survives in part but nd new development predominate.



© Historic England

SITE NAME:	Oulton Hall
DESIGNATION:	Registered Park and Garden grade II, 2 LBs, part in CA
CONDITION:	Generally satisfactory but with significant localised problems
VULNERABILITY:	Medium
TREND:	Stable
NEW ENTRY?:	No
OWNER TYPE:	Mixed, multiple owners
LIST ENTRY NUMBER:	1000413

the golf course and new development predominate.



© Historic England

SITE NAME:	High Royds Hospital, Aireborough, Menston
DESIGNATION:	Registered Park and Garden grade II, LB grade II
CONDITION:	Extensive significant problems
VULNERABILITY:	High
TREND:	Declining
NEW ENTRY?:	No
OWNER TYPE:	Mixed, multiple owners
LIST ENTRY NUMBER:	1001469

The grounds of an echelon-style psychiatric hospital, opened in 1888, including airing courts, sports grounds, woodland and parkland. The hospital is under conversion to residential use including extensive new build within the grounds. The historic landscape is now significantly compromised and peripheral areas neglected.

Contact: Giles Proctor 01904 601981

Contact: Bryan Davies 01904 601867

SITE NAME:	Buslingthorpe, Leeds		
DESIGNATION:	Conservation Area, 4 LBs	NEW ENTRY?:	No
CONDITION:	Poor	TREND:	Deteriorating
VULNERABILITY:	High	CONTACT:	Phil Ward (LPA) 0113 37 87625

PRIORITY CATEGORIES

- Immediate risk of further rapid deterioration or loss of fabric; no
- solution agreed. Immediate risk of further rapid deterioration or loss of fabric; solution agreed but not yet implemented.
- C Slow decay; no solution agreed.
- Slow decay; solution agreed but F not yet implemented. D
 - Under repair or in fair to good repair, but no user identified; or under threat of vacancy with no obvious new user (applicable only to buildings capable of beneficial
- Repair scheme in progress and (where applicable) end use or user identified; or functionally redundant buildings with new use agreed but not yet implemented.

NOTE Last year's priority category is shown in brackets (otherwise, New Entry is noted).

ABBREVIATIONS

SITE NAME:	Headingley Hill, Hyde Park and Woodhouse	Moor, Leeds	
DESIGNATION:	Conservation Area, 82 LBs	NEW ENTRY?:	No
CONDITION:	Poor	TREND:	Deteriorating
VULNERABILITY:	Low	CONTACT:	Phil Ward (LPA) 0113 37 87625
SITE NAME:	Holbeck, Leeds		
DESIGNATION:	Conservation Area, 21 LBs	NEW ENTRY?:	No
CONDITION:	Very bad	TREND:	No significant change
VULNERABILITY:	Medium	CONTACT:	Phil Ward (LPA) 0113 37 87625
SITE NAME:	Stank Hall, Leeds		
DESIGNATION:	Conservation Area, 3 LBs, part in SM	NEW ENTRY?:	No
CONDITION:	Very bad	TREND:	Deteriorating
VULNERABILITY:	Low	CONTACT:	Phil Ward (LPA) 0113 37 87625
SITE NAME:	The Grand Quarter		
	0	NEW ENTRY?:	N1
DESIGNATION:	Conservation Area, 7 LBs	INEVV EINTRT:	No
DESIGNATION: CONDITION:	Conservation Area, / LBs Poor	TREND:	No significant change
	·		

LEEDS / NORTH YORKSHIRE COUNCIL (UA)

SITE NAME:	Linear earthwork, part of the Aberford Dyk Cottage, Stutton with Hazlewood / Aberford	e system, extending 770 n d	netres east from Humphrey Dale
DESIGNATION:	Scheduled Monument	LIST ENTRY NUMBER:	1016953
CONDITION:	Extensive significant problems	TREND:	Declining
PRINCIPAL VULNERABILITY:	Arable ploughing	NEW ENTRY?:	No
OWNER TYPE:	Private	CONTACT:	Nicky Brown 01904 601985
SITE NAME:	Settlement site revealed by aerial photograp	hy near Moat House, Wig	hill / Walton
SITE NAME: DESIGNATION:	Settlement site revealed by aerial photograp Scheduled Monument	hy near Moat House, Wig	hill / Walton 1003801
DESIGNATION:	Scheduled Monument	LIST ENTRY NUMBER:	1003801

WAKEFIELD



120				
@ F	listo	ric F	nala	nd

SITE NAME:	Lupset Hall, Horbury Road
DESIGNATION:	Listed Building grade II*
CONDITION:	Very bad
OCCUPANCY:	Vacant/not in use
PRIORITY CATEGORY:	C (C)
OWNER TYPE:	Private
LIST ENTRY NUMBER:	1258152

Small country house, built 1716. Well composed elevations to west, south and east, of brick with stone dressings. Modern extensions to the north. The surrounding parkland became a municipal golf course in the C20, and the hall was the clubhouse until 2013. The condition of the building is very poor, with many of the windows smashed and damage to the roof. The interiors are deteriorating. There are plans to convert the building into flats.

Contact: Giles Proctor 01904 601981

PRIORITY CATEGORIES

- A Immediate risk of further rapid deterioration or loss of fabric; no
- solution agreed.

 Immediate risk of further rapid deterioration or loss of fabric; solution agreed but not yet implemented.
- C Slow decay; no solution agreed.
- D Slow decay; solution agreed but F not yet implemented.
 - Under repair or in fair to good repair, but no user identified; or under threat of vacancy with no obvious new user (applicable only to buildings capable of beneficial
- Repair scheme in progress and (where applicable) end use or user identified; or functionally redundant buildings with new use agreed but not yet implemented.

NOTE

Last year's priority category is shown in brackets (otherwise, New Entry is noted).

ABBREVIATIONS

LIST ENTRY NUMBER:



© Historic England

SITE NAME: Crown Court House, Wood Street DESIGNATION: Listed Building grade II*, CA CONDITION: Fair OCCUPANCY: Vacant/not in use PRIORITY CATEGORY: D (F) OWNER TYPE: Local authority

1258996

Built in 1810 in the neo-Greek style with extensions of 1849 to 1850. Two storeys, sandstone ashlar with banded rustication to all walls. Four columned Doric portico and one-storey side wings. The building has been bought by Wakefield Council and repairs to the shell of the building are complete. The interior remains in poor repair. It is proposed to use the building as a cultural hub, with a mix of leisure, food and drink, workspace and community uses.

This entry refers only to the ruinous portion of the church as the main worship space is in good condition. This C14 and C15 century church was severely damaged under siege during the Civil War. The ruined aisled nave is in very poor condition with signs warning of the danger of falling

Contact: Giles Proctor 01904 601981



© Historic England

SITE NAME:	Church of All Saints, South Baileygate
DESIGNATION:	Listed Place of Worship grade II*, CA
CONDITION:	Very bad
OCCUPANCY:	N/A
PRIORITY CATEGORY:	A (A)
OWNER TYPE:	Religious organisation

LIST ENTRY NUMBER: 1313269 Contact: Nicky Brown 01904 601985

masonry.



© Historic England

SITE NAME:	The Hermitage, Southgate, Pontefract
DESIGNATION:	Listed Building grade I
CONDITION:	Poor
OCCUPANCY:	Vacant/not in use
PRIORITY CATEGORY:	F (F)
OWNER TYPE:	Health authority

1135427

The Hermitage consists of two below ground chambers hewn out of sandstone. The deeper chamber dates from 1386 and consists of a short corridor which leads to a spiral stair which descends to a well. The second chamber, known as the Oratory, is later and consists of a spiral stair which leads to a cell with altar and fireplace. At risk due to flooding. Following completion of a Hydrological Survey a solution to flooding has been identified and negotiations with the owner are progressing.

Contact: Nicky Brown 01904 601985



© Historic England

SITE NAME:	Bridge and medieval gateway at Walton Hall, Walton
DESIGNATION:	Scheduled Monument, 2 LBs
CONDITION:	Poor
OCCUPANCY:	N/A
PRIORITY CATEGORY:	C (New entry)
OWNER TYPE:	Commercial company

LIST ENTRY NUMBER: 1005791 Water gate, said to be medieval. Roughly-dressed wellcoursed masonry largely overgrown by ivy. Central segmental archway with inner recess for doors leads to flight of 7 stone steps. Flanking turrets, from one of which it is said Oliver Cromwell fired the first swivel-cannon gun in England. The whole is surmounted by large carved wooden crucifix. The arch is in poor condition and a heavy growth of ivy conceals much of the structure from view. The bridge, which forms part of the Scheduling, is not at risk.

Contact: Giles Proctor 01904 601981



© Historic England

SITE NAME:	Dame Mary Bolle's water tower including water wheel housing and overflow channel, Heath Common, Warmfield cum Heath
DESIGNATION:	Listed Building grade II*
CONDITION:	Poor
OCCUPANCY:	Vacant/not in use
PRIORITY CATEGORY:	C (C)
OWNER TYPE:	Private
LIST ENTRY NUMBER:	1200499

Dating to C17, this five-stage, square water tower was originally associated with the now demolished Heath Old Hall. Some high-level repairs were carried out in 1980s but low-level masonry and interior are in poor condition.

Contact: Nicky Brown 01904 601985

PRIORITY CATEGORIES

- Immediate risk of further rapid deterioration or loss of fabric; no
- solution agreed. Immediate risk of further rapid deterioration or loss of fabric; solution agreed but not yet implemented.
- Slow decay; no solution agreed.
- Slow decay; solution agreed but F not yet implemented.

- Under repair or in fair to good repair, but no user identified; or under threat of vacancy with no obvious new user (applicable only to buildings capable of beneficial
- Repair scheme in progress and (where applicable) end use or user identified; or functionally redundant buildings with new use agreed but not yet implemented.

Last year's priority category is shown in brackets (otherwise. New Entry is noted).



© Historic England

SITE NAME: Church of St John, Jackson Lane, Darrington

Listed Place of Worship grade II, DESIGNATION:

CONDITION: Poor PRIORITY CATEGORY: C (C)

OWNER TYPE: Religious organisation

LIST ENTRY NUMBER: 1135502 Rock-faced magnesian limestone church dating to 1878 in C12 northern French style to designs of Sir Arthur Blomfield. Roofs, masonry and windows are in poor condition.

Contact: Bryan Davies 01904 601867

SITE NAME:	Earthwork west of Ferrybridge, Knottingley			
DESIGNATION:	Scheduled Monument	LIST ENTRY NUMBER:	1005789	
CONDITION:	Extensive significant problems	TREND:	Declining	
PRINCIPAL VULNERABILITY:	Arable ploughing	NEW ENTRY?:	No	
OWNER TYPE:	Private	CONTACT:	Nicky Brown 01904 601985	
SITE NAME:	Newland Preceptory, Normanton / Newland with	Newland Preceptory, Normanton / Newland with Woodhouse Moor		
DESIGNATION:	Scheduled Monument, 2 LBs	LIST ENTRY NUMBER:	1012153	
CONDITION:	Extensive significant problems	TREND:	Declining	
PRINCIPAL VULNERABILITY:	Scrub/tree growth	NEW ENTRY?:	No	
OWNER TYPE:	Private	CONTACT:	Nicky Brown 01904 601985	
SITE NAME:	Sharlston Common coal and ironstone workings, S	harlston		
DESIGNATION:	Scheduled Monument	LIST ENTRY NUMBER:	1018399	
CONDITION:	Generally satisfactory but with significant localised problems	TREND:	Declining	
PRINCIPAL VULNERABILITY:	Vehicle damage/erosion - moderate	NEW ENTRY?:	No	
OWNER TYPE:	Private	CONTACT:	Nicky Brown 01904 601985	
SITE NAME:	Site of post-medieval tannery, Felkirk, South Hiend	lley		
DESIGNATION:	Scheduled Monument	LIST ENTRY NUMBER:	1005775	
CONDITION:	Generally unsatisfactory with major localised problems	TREND:	Declining	
PRINCIPAL VULNERABILITY:	Vandalism	NEW ENTRY?:	No	
OWNER TYPE:	Private	CONTACT:	Nicky Brown 01904 601985	
SITE NAME:	Prehistoric enclosed settlement known as South K	irkby Camp, South	Kirkby and Moorthorpe	
DESIGNATION:	Scheduled Monument	LIST ENTRY NUMBER:	1018818	
CONDITION:	Generally unsatisfactory with major localised problems	TREND:	Declining	
PRINCIPAL VULNERABILITY:	Plant growth	NEW ENTRY?:	No	
OWNER TYPE:	Local authority	CONTACT:	Nicky Brown 01904 601985	
OWNER TYPE: SITE NAME:	Local authority Whitwood	CONTACT:	Nicky Brown 01904 601985	
	·	CONTACT: NEW ENTRY?:	Nicky Brown 01904 601985	
SITE NAME:	Whitwood		·	
SITE NAME: DESIGNATION:	Whitwood Conservation Area, 3 LBs	NEW ENTRY?:	No	

PRIORITY CATEGORIES

- Immediate risk of further rapid deterioration or loss of fabric; no
- solution agreed. Immediate risk of further rapid deterioration or loss of fabric; solution agreed but not yet implemented.
- C Slow decay; no solution agreed.
- Slow decay; solution agreed but F not yet implemented.
- Under repair or in fair to good repair, but no user identified; or under threat of vacancy with no obvious new user (applicable only to buildings capable of beneficial
- Repair scheme in progress and (where applicable) end use or user identified; or functionally redundant buildings with new use agreed but not yet implemented.

Last year's priority category is shown in brackets (otherwise, New Entry is noted).

ABBREVIATIONS

YORK (UA)



SITE NAME:	Street, Catton / Kexby
DESIGNATION:	Listed Building grade II*, SM
CONDITION:	Poor
OCCUPANCY:	N/A
PRIORITY CATEGORY:	D (F)
OWNER TYPE:	Local authority, multiple owners

Bridge, built in 1650 for Sir Roger Tresuer, with later additions and alterations. Ashlar and red brick. Three rounded triple-chamfered arches, with pointed cutwaters with sloped tops between. The bridge was damaged by flooding in December 2015 and requires extensive structural repairs. Steel bracing has been introduced to support the damaged arch and a scheme for full repair is planned.

© Historic England

LIST ENTRY NUMBER: 1316288

Contact: Giles Proctor 01904 601981

Contact: Giles Proctor 01904 601981



SITE NAME:	Church of St Thomas, Lowther Street, York
DESIGNATION:	Listed Place of Worship grade II
CONDITION:	Fair
PRIORITY CATEGORY:	F (D)
OWNER TYPE:	Religious organisation
LIST ENTRY NUMBER:	1257401

Victorian church with severe erosion to the stonework of the transept gables and also at low level. Recent repairs have been carried out to the west gable and nave walls. Further repairs are planned.

© Historic England

- PRIORITY CATEGORIES

 A Immediate risk of further rapid deterioration or loss of fabric; no
- solution agreed.

 B Immediate risk of further rapid deterioration or loss of fabric; solution agreed but not yet implemented.
- C Slow decay; no solution agreed.
- Slow decay; solution agreed but F not yet implemented.

 F. Under repair or in fair to good.
- E Under repair or in fair to good repair, but no user identified; or under threat of vacancy with no obvious new user (applicable only to buildings capable of beneficial use).
- Repair scheme in progress and (where applicable) end use or user identified; or functionally redundant buildings with new use agreed but not yet implemented.

NOTE Last year's priority category is shown in brackets (otherwise, New Entry is noted).

ABBREVIATIONS

This document is one in a series of regional registers produced as part of Historic England's national Heritage at Risk programme.

The registers for other regions and previous Heritage at Risk publications can be found at historicengland.org.uk/advice/heritage-at-risk/registers-and-publications/

More information about Historic England's Heritage at Risk programme can be found at historicengland.org.uk/advice/heritage-at-risk/

Heritage at Risk
Published November 2023
4th Floor, Cannon Bridge House
25 Dowgate Hill
London EC4R 2YA
© Copyright Historic England 2023
Product code: HE0083

