4

DUNSTON STAITHS

Dunston, Gateshead, Tyne and Wear Built by the North Eastern Railway Company and opened in 1893. At peak working, in the 1920s, the staiths shipped an average of 140,000 tons of coal per week. However, volumes gradually declined thereafter, eventually leading to the last working staiths on the River Tyne closing in 1980. Serious fire damage in November 2003 resulted in 8% of the monument being lost. A conservation plan and feasibility study to identify a future for the structure were completed in 2006. Work is underway to develop a repair scheme and provide public access to the staiths, which is now a scheduled monument and also listed at Grade II.

mitti



HERITAGE AT RISK North East

Of the entries on the North East 1999 buildings at risk register, 46% have since been removed. There are now 123 Grade I and II* listed buildings and structural monuments at risk on the regional register.

"Dynamic" describes activity on the North East register over the past year. Encouragingly, 7 sites were removed from the register but 11 sites were added. This is the highest number of new entries since 2002, meaning the Region suffered a net gain in sites on the register for the first time in five years.

Comfort can be taken in the fact that significant progress has been made on numerous sites. Some, such as Darlington North Road Station, progressed to a successful conclusion, whilst others, such as the long-ruinous Church of the Holy Trinity, Stockton

have been the target of concerted, positive action. Whilst grant aid remains important, money is not always the most vital ingredient in the conservation mix. Brokering solutions in partnership with owners, local authorities and other interested parties remains a key part of the recipe for success.

The new entries are a disparate group, including a wall used for a ball-game, similar to "fives", played by trainee priests (Bounds Wall, Ushaw College). Another addition is 1-17 Bolam Coyne, Newcastle. Listed Grade II*, this is a structure that was erected as recently as 1976, yet is already at risk, proving that conservation is an ongoing process encompassing Stone-age, Saxon and the Seventies.

Tynemouth Station, Tynemouth, North Tyneside, Tyne and Wear. Enter Tynemouth Station on any weekend and you will discover a buzz of activity, with a bustling market on either side of two busy rail lines. Flanking this active section lie empty spaces, partly covered by rusting ornate canopies. The station was designed for an age when Tynemouth was a seaside resort and had the infrastructure to support it. Nowadays, the trains need less space and the branch line areas lie unused and in disrepair. Securing a sustainable future for such a building is a challenge. While the operational parts of the station are in good condition following repairs in the 1990s, much work needs to be done to the empty flanking spaces. The publication of an options appraisal study in late 2007 has, however, provided a renewed sense of vigour among a range of interested parties to find a solution and to breathe new life into this important site.



Blenkinsopp Castle, Greenhead, Tynedale, Northumberland. Over decades, Blenkinsopp Castle had become increasingly unstable. Following discussions with the owner, an innovative scheme was devised whereby he and some of his building team were taught traditional stonework and lime mortar skills, funded via a Management Agreement grant from English Heritage. Then, under the supervision of conservationaccredited professionals, the staff carried out the first stage of a phased consolidation programme. There remains more to do but, for a limited financial outlay, the project has seen the castle improve significantly, whilst increasing the pool of people possessing traditional skills.





Carol Pyrah, Planning and Development Regional Director, North East

Contact: Stephen Allott, Business Manger, English Heritage, North East Region, Bessie Surtees House, 41-44 Sandhill, Newcastle upon Tyne NE1 3JF Telephone: 0191 269 1235 Fax: 0191 261 1130 E-mail: **stephen.allott@english-heritage.org.uk**

DURHAM			
CHESTER-LE-STREET			
	SITE NAME:	Medieval Chapel at Harbour House Farm, Plawsworth, Kimblesworth and Plawsworth	A rare survival of a private manorial chapel dating to the CI3 – CI4. The leaning southern wall requires support in order to avoid collapse.
	PRIORITY:	D (New entry)	Contact: Jenny Lee 0191 269 1250
	DESIGNATION	: Listed Grade II, SM	
	CONDITION:	Poor	
		Not applicable	
	OWNERSHIP:	Private	
	SITE NAME:	Iron gates and railings, Lambton Castle, Lambton Park, Little Lumley	Posts, gates and railings at north west drive to Lambton Castle. Circa 1820, possibly designed by Ignatius Bonomi. Large and elaborate wrought iron gateway. Certain details missing.
	PRIORITY:	C (C)	Contact: Hilary Roome 01904 601984
	DESIGNATION	Listed Grade II*, RPG Grade II	
	CONDITION:	Poor	
	OCCUPANCY:	Not applicable	
	OWNERSHIP:	Private	
	SITE NAME:	Lambton Castle, Lambton Park,	Castellated country house. Circa 1820-28 by Ignatius Bonomi for John George Lambton; incorporating core of
And		Little Lumley	the C18 Harraton Hall. 1862-5 additions by Sidney Smirke were largely demolished in 1932. Following English Heritage
The Hore Here	PRIORITY:	E (E)	advice, a condition survey was undertaken with an Options
	DESIGNATION	Listed Grade II*, RPG Grade II	Appraisal for future use. The building is to be repaired during 2008 and converted in a future phase.
	CONDITION:		2000 and converted in a lottere phase.
		Part occupied	Contact: Hilary Roome 01904 601984
	OWNERSHIP:	Private	
DERWENTSIDE			
	SITE NAME:	Langley Old Hall, Burnhope	C15 ruin and moated earthwork in mature deciduous woodland. At risk from vandalism. Mature trees grow close by (saplings growing on walls). There is general deterioration so
	PRIORITY:	A (A)	removal of undergrowth and recording are needed urgently.
	DESIGNATION	Ch 4	Contact: Rob Young 0191 269 1239
The second second	CONDITION:	Very bad	
	OCCUPANCY:	Not applicable	
	OWNERSHIP:	Private	
	SITE NAME:	Bounds Wall, Ushaw College, Ushaw, Esh	Playing field boundary wall, incorporating racquet and handball courts and houses. Designed c1850 by Joseph Hansom for the Catholic seminary at Ushaw College. A section of one
	PRIORITY:	B (New entry)	court is progressively collapsing and is a dangerous structure. The remainder is at high risk due to the difficulty of
		Listed Grade II*	maintenance and repair. English Heritage is grant-aiding
		Very bad	a series of surveys and preparation of repair proposals.
		Not applicable	Contact: Hilary Roome 01904 601984
		Religious organisation	
		Chapel of St Michael	Memorial mortuary chapel, of 1858/9, designed by EW
15.53 V	SITE NAME:	at College of St Cuthbert, Ushaw, Esh	Pugin. The chapel is part of the Ushaw College complex; a seminary for the training of Catholic priests that has
10000	SITE NAME: PRIORITY:		Pugin. The chapel is part of the Ushaw College complex; a seminary for the training of Catholic priests that has occupied the Ushaw site since I 808. The memorial chapel
	PRIORITY:	Ushaw, Esh	Pugin. The chapel is part of the Ushaw College complex; a seminary for the training of Catholic priests that has occupied the Ushaw site since I 808. The memorial chapel is sunk below ground level and moisture is causing damage to the high relief carving on the altar and the reredos and
	PRIORITY:	Ushaw, Ēsh B (A) : Listed Grade I	Pugin. The chapel is part of the Ushaw College complex; a seminary for the training of Catholic priests that has occupied the Ushaw site since I 808. The memorial chapel is sunk below ground level and moisture is causing damage to the high relief carving on the altar and the reredos and to adjoining masonry. EH offered a grant towards repair
	PRIORITY: DESIGNATION	Ushaw, Esh B (A) : Listed Grade I Poor	Pugin. The chapel is part of the Ushaw College complex; a seminary for the training of Catholic priests that has occupied the Ushaw site since I 808. The memorial chapel is sunk below ground level and moisture is causing damage to the high relief carving on the altar and the reredos and
	PRIORITY: DESIGNATION CONDITION: OCCUPANCY:	Ushaw, Esh B (A) : Listed Grade I Poor	Pugin. The chapel is part of the Ushaw College complex; a seminary for the training of Catholic priests that has occupied the Ushaw site since I 808. The memorial chapel is sunk below ground level and moisture is causing damage to the high relief carving on the altar and the reredos and to adjoining masonry. EH offered a grant towards repair

	SITE NAME:	Monastic Grange at Priory Farm (formerly Hunting Lodge), Muggleswick	C13 hunting lodge ruin, with the rubble core eroding from the north and south walls. Part of the site is included within the "Living North Pennines" landscape project being funded
	PRIORITY:	B (B)	by the HLF, to run between 2007-2010 and which aims to record, consolidate and repair buildings in the North Pennines
n Data	DESIGNATION	: Listed Grade I, SM	AONB. English Heritage provided a project development gran
	CONDITION:	Poor	in 2006 to help towards submission of the HLF application.
	OCCUPANCY:	Not applicable	Contact: Jenny Lee 0191 269 1250
	OWNERSHIP:	Private	Conduct Jenny Lee 0171 207 1230
DURHAM			
	SITE NAME:	West Range, Kepier Hospital, Providence Row, Belmont	Farm buildings, I 522. Former service range of medieval Kepier Hospital. Rare timber framed first floor, encased in later brick and stone. Gradual deterioration and partial
ACC AND	PRIORITY:	D (B)	collapse in 2001, so temporary supports installed with English Heritage grant aid. EH offered a grant towards
THE CARD	DESIGNATION	:: Listed Grade II*, CA	full repairs in November 2007, with the works expected
	CONDITION:	Very bad	to be completed during 2008/09.
	OCCUPANCY:	Part occupied	Contact: Hilary Roome 01904 601984
	OWNERSHIP:	Private	
En Com	SITE NAME:	Hedleyhill Colliery Coke Works, 500m south west of Hazlet House, Brandon and Byshottles	C18-C19 lines of brick-built coke ovens. Many bricks have been dislodged by livestock sheltering within them. Livestock have also eroded the grassy banks between each structure.
Makka Sta	PRIORITY:	A (A)	
	DESIGNATION	l: SM	Contact: Rob Young 0191 269 1239
	CONDITION:	Very bad	
	OCCUPANCY	Not applicable	
		Private	



K	SITE NAME:	Church, 50m north-east of Croxdale Hall, Croxdale Hall, Croxdale and Hett	Disused medieval church with nave dating back to late CII and chancel to late CI2. Altered in later centuries but Norman south doorway contains the original door with iron hinges. On the Croxdale Estate and rarely
	PRIORITY:	C (New entry)	opened up. There is severe damp in the building, both
	DESIGNATION:	Listed Grade I, SM, RPG Grade II*	rising damp in the floors and walls and penetrating
	CONDITION:	Poor	damp over the chancel arch.
	OCCUPANCY:	Vacant	Contact: John Edwards 0191 269 1231
	OWNERSHIP:	Private	

	SITE NAME:	Durham Prison Officers' Club, "The Tithe Barn", Hallgarth Street, Durham	This CI5 granary building, erroneously known as the Tithe Barn, forms part of an important group of medieval farm buildings. The building lies outside the secure perimeter of the adjoining prison and is used as part of the Prison
	PRIORITY:	D (D)	Officers' Ćlub. The roof, stonework and close-studded
	DESIGNATION	l: Listed Grade II*, CA	upper floor are in poor condition. Repointing of the barn
Contraction of the second	CONDITION:	Poor	has begun but no scheme of repair has been agreed for the granary.
The second se	OCCUPANCY:	Occupied	
	OWNERSHIP:	Government	Contact: Martin Roberts 0191 269 1233
	SITE NAME:	Terrace Wall, south of Bow Lane and east of Kingsgate, Durham & Framwellgate, Durham	Retaining wall, possibly part of Kingsgate postern of Durham Castle defences dating back to C12. A decorative parapet was added in the C17 and this is a rare survival. The SE corner of the structure has buckled and slipped
	PRIORITY:	A (New entry)	and there are vertical structural cracks on the SE side of
	DESIGNATION	l: Listed Grade I, CA	the wall. The structure needs urgent stabilisation works.
	CONDITION:	Very bad	Contact: Martin Roberts 0191 269 1233
	OCCUPANCY:	Not applicable	
	OWNERSHIP:	Unknown	

B Immediate risk of further rapid deterioration or loss of fabric; solution agreed but not yet implemented.

C Slow decay; no solution agreed.

D Slow decay; solution agreed but not yet implemented.

E Under repair or in fair to good repair, but no user identified; or under threat of vacancy with no obvious new user (applies only to buildings capable of beneficial use).

F



SITE NAME Castle Wall, behind No.3, North Bailey, Durham & Framwellgate, Durham PRIORITY: A (New entry) DESIGNATION: Listed Grade I, CA CONDITION: Very bad OCCUPANCY: Not applicable

C12 castle wall with base of angle tower. Consists of coursed squared sandstone. Suffering from progressive collapse of wall face and the core requires urgent attention to avoid further substantial failure.

Contact: Martin Roberts 0191 269 1233

	SITE NAME:
	PRIORITY:
THE REAL	DESIGNATIO
	CONDITION
	OCCUPANO
	OWNERSHIP

SITE NAME:	Sherburn House Bridge, Sherburn
PRIORITY:	A (A)
designation:	SM
CONDITION:	Very bad
OCCUPANCY:	Not applicable
OWNERSHIP:	Private

Charity

OWNERSHIP:

Mid-medieval stone bridge, dating from 1335 but upper part rebuilt at unknown later date. It is being damaged by tree roots and needs urgent attention. There are several wide cracks in the coursed ashlar sandstone blocks. Two drains from the main road lead out to the abutments, causing water to run down the stonework. Scrub and long grass has been removed by the local authority.

Contact: Rob Young 0191 269 1239

SEDGEFIELD



SITE NAME:	Clock Tower, Windlestone Hall, Windlestone
PRIORITY:	E (E)
DESIGNATION:	Listed Grade II*, CA, RPG Grade II
CONDITION:	Poor
OCCUPANCY:	Not applicable
OWNERSHIP:	Local authority

Early C19 clock tower and stables gateway by Ignatius Bonomi. Cupola repaired with an English Heritage grant in 1989, but stonework repairs now needed. The Hall was used as a school but was put on the market in 2006. The clock face was recently stolen.

Contact: David Farrington 0191 269 1230



SITE NAME: Windlestone Hall, Windlestone Park, Windlestone Park, Windlestone Park, Windlestone Park, Surrc of Es as a t show intern occupancy: Vacant Contor ownership: Local authority

Large house, c.1835, by Ignatius Bonomi for Sir Robert Johnson Eden. Incorporates an earlier C16 house. Surrounded by gardens and parkland and a cluster of Estate buildings, including stables. Last occupied as a residential school but now vacant. The Hall is showing signs of a lack of maintenance, with some internal water ingress.

Contact: David Farrington 0191 269 1230

STEE NAME: Ruins of St Lawrence's Chapel, Barforth Medieval chapel of the deserted village of Barforth. C12, remodelled C13. In very bad condition, with severe deterioration and recent loss of historic fabric. Futher collapse is imminent. Discussions have taken place with the owner to carry out a limited programme of works. CONDITION: Very bad OCCUPANCY: Not applicable OWNERSHIP: Private SITE NAME: Barforth Bridge (Chapel Bridge over Black Beck), Barforth Hall, Barforth PRIORITY: C (C) DESIGNATION:: Listed Grade II*, SM CONDITION: Very bad OCCUPANCY: Not applicable OWNERSHIP: Private	TEESDALE			
PRIORITY: A (A) DESIGNATION: Listed Grade II*, SM CONDITION: Very bad OCCUPANCY: Not applicable OWNERSHIP: Private SITE NAME: Barforth Bridge (Chapel Bridge over Black Beck), Barforth Hall, Barforth Barforth Hall, Barforth Private CI14 single span bridge. Ivy loosening stones in parapets. Situated on isolated farm track and still in use. Requires pointing, masonry repairs and removal of vegetation. PRIORITY: C (C) DESIGNATION: Listed Grade II*, SM CONDITION: Very bad OCCUPANCY: Not applicable		SITE NAME:		C12, remodelled C13. In very bad condition, with severe deterioration and recent loss of historic fabric.
DESIGNATION: Listed Grade II*, SM of works. CONDITION: Very bad OCCUPANCY: Not applicable OWNERSHIP: Private SITE NAME Barforth Bridge (Chapel Bridge over Black Beck), Barforth Hall, Barforth C14 single span bridge. Ivy loosening stones in parapets. Situated on isolated farm track and still in use. Requires pointing, masonry repairs and removal of vegetation. PRIORITY: C (C) DESIGNATION: Listed Grade II*, SM CONDITION: Very bad OCCUPANCY: Not applicable		PRIORITY:	A (A)	
OCCUPANCY: Not applicable OWNERSHIP: Private SITE NAME: Barforth Bridge (Chapel Bridge over Black Beck), Barforth Hall, Barforth PRIORITY: C (C) DESIGNATION: Listed Grade II*, SM CONDITION: Very bad OCCUPANCY: Not applicable		DESIGNATION	: Listed Grade II*, SM	
OCCUPANCY: INOt applicable OWNERSHIP: Private Image: Strend of the st		CONDITION:	Very bad	
SITE NAME Barforth Bridge (Chapel Bridge over Black Beck), Barforth Hall, Barforth C14 single span bridge. Ivy loosening stones in parapets. Situated on isolated farm track and still in use. Requires pointing, masonry repairs and removal of vegetation. PRIORITY: C (C) DESIGNATION: Listed Grade II*, SM CONDITION: Very bad OCCUPANCY: Not applicable		OCCUPANCY:	Not applicable	Contact: Rob Young 0191 269 1239
(Chapel Bridge over Black Beck), Barforth Hall, Barforth parapets. Situated on isolated farm track and still in use. Requires pointing, masonry repairs and removal of vegetation. PRIORITY: C (C) DESIGNATION: Listed Grade II*, SM CONDITION: Very bad OCCUPANCY: Not applicable		OWNERSHIP:	Private	
(Chapel Bridge over Black Beck), Barforth Hall, Barforth parapets. Situated on isolated farm track and still in use. Requires pointing, masonry repairs and removal of vegetation. PRIORITY: C (C) DESIGNATION: Listed Grade II*, SM CONDITION: Very bad OCCUPANCY: Not applicable				
PRIORITY: C (C) DESIGNATION: Listed Grade II*, SM CONDITION: Very bad OCCUPANCY: Not applicable		SITE NAME:	(Chapel Bridge over Black Beck),	parapets. Situated on isolated farm track and still in use. Requires pointing, masonry repairs and
CONDITION: Very bad OCCUPANCY: Not applicable		PRIORITY:	C (C)	Terrioval of vegetation.
OCCUPANCY: Not applicable		DESIGNATION	Listed Grade II*, SM	Contact: Rob Young 0191 269 1239
		CONDITION:	Very bad	
OWNERSHIP: Private		OCCUPANCY:	Not applicable	
		OWNERSHIP:	Private	

Note: If the priority category has altered since the 2007 Buildings at Risk register, the previous category is given in brackets.

- CA Conservation Area
- RPG Registered Park & Garden SM Scheduled Monument
- UA Unitary Authority WHS World Heritage Site

HERITAGE AT RISK 2008 / NORTH EAST / DURHAM

	SITE NAME:	Dovecote north of St Lawrence's Chapel, Barforth Hall, Barforth	Late medieval dovecote. Discussions have taken place with the owner about a programme of repair to prevent furthe loss of the fabric.
	PRIORITY:	A (A)	Contact: Rob Young 0191 269 1239
	DESIGNATION	Listed Grade II*, SM	Condice Nob Toding 0171 207 1237
A CONTRACTOR	CONDITION:	Very bad	
The second second	OCCUPANCY:	Not applicable	
	OWNERSHIP:	Private	
usher a Art	SITE NAME:	Dovecote	Dovecote, C17, within the grounds of Gainford Hall.
	SITE INAME:	45m south of Gainford Hall, Gainford	Stone repairs, roof renewal and repointing required. English Heritage development grant offered to quantify repairs.
Research	PRIORITY:	D (D)	
AA		: Listed Grade II*, CA	Contact: Martin Roberts 0191 269 1233
	CONDITION:		
		Not applicable	
	OWNERSHIP:	Private	
	SITE NAME:	Gainford Hall, Low Road, Gainford	Impressive manor house c1600-1603. Occupied but part of upper floor never completed. Defective roof valley and localised structural deformation of walling.
	PRIORITY:	D (D)	Contact: Martin Roberts 0191 269 1233
	DESIGNATION	: Listed Grade I, CA	
i i i i i i i i i i i i i i i i i i i	CONDITION:	Poor	
	OCCUPANCY:	Occupied	
	OWNERSHIP:	Private	

were - Aust	SITE NAME:	The Folly in Raby Park, Burnt Houses Road (off south side), Raby with Keverstone	Eyecatcher folly by John Carr, 1780, incorporating fragments from Raby Castle. Lies within a later tree planting belt, so its original function as an eyecatcher has been lost. The masonry required urgent stabilisation but a repair programme to
	PRIORITY:	F (C)	consolidate the structure is in progress and is due to be completed in 2008.
1.2. 化合理器系统 建物系统的公司 一些原则系统的公式发展	CONDITION:		Contact: Martin Roberts 0191 269 1233
	OCCUPANCY:	Not applicable	
	OWNERSHIP:	Private	

Mortham Tower, Rokeby Rokeby Mortham Tower, Rokeby Manor house, set within landscaped Rokeby Park (Grade II* registered). An inspection has revealed structural movement in the gateway.	
PRIORITY: C (C)	
DESIGNATION: Listed Grade I, RPG Grade II* Contact: Martin Roberts 0191 269 1233	
CONDITION: Poor	
OCCUPANCY: Not applicable	
OWNERSHIP: Private	

WEAR VALLEY



West Mural Tower at Auckland Castle, Auckland Castle Park, Bishop Auckland A (A) DESIGNATION: Listed Grade I, CA CONDITION: Very bad OCCUPANCY: Vacant OWNERSHIP: Charity

Two-storey viewing tower in grounds of Auckland Castle. C13, with later alterations. The building requires urgent consolidation works as there is immediate risk of loss of historic fabric.

Contact: Martin Roberts 0191 269 1233

PRIORITY

A Immediate risk of further rapid deterioration or loss of fabric; no solution agreed.

В

C Slow decay; no solution agreed.

D Slow decay; solution agreed but not yet implemented.

E Under repair or in fair to good repair, but no user identified; or under threat of vacancy with no obvious new user (applies only to buildings capable of beneficial use).

Ε

			HERITAGE AT RISK 2008 / NORTH EAST / DURHAM
	SITE NAME:	Hunwick Hall (north west and north east ranges), Hunwick, Crook	Medieval manor house. Emergency repairs carried out in 1991. There was a partial collapse of the east gable in 2004. Listed Building Consent given in 2004/05 for conversion of the vegest three duallians the
	PRIORITY:	F (F)	of the vacant ranges into three dwellings. Work on the conversion scheme started in 2005. One range has been
A Alar	DESIGNATION	: Listed Grade II*, CA	substantially repaired and work is now in progress to
	CONDITION:	Poor	create a second dwelling.
	OCCUPANCY:	Part occupied	Contact: Martin Roberts 0191 269 1233
-	OWNERSHIP:		Contact Marun Roberts 0191 209 1255
	SITE NAME:	Remains of the Stockton and Darlington Railway, Etherley	Comprises embankments, cuttings, revetments and abutments. Some sections in very good condition, such as Brusselton Bridge and incline, others are slowly deteriorating, such as Gaunless Bridge abutments, or overgrown, such as the
	PRIORITY:	C (C)	cutting with a stone revetment between North Leazes
	DESIGNATION	: SM	and St Helen Auckland.
	CONDITION:	Very bad	Contact: Jenny Lee 0191 269 1250
	OCCUPANCY:	Not applicable	Contact Jenny Lee 0191 209 1230
	OWNERSHIP:	Local authority	
	SITE NAME:	Brandon Walls Lead Mine, Stanhope	Recently scheduled mid C19 lead mining complex with some elements in need of conservation action. Discussions are to take place with the owner on a limited programme of works in conjunction with
	PRIORITY:	C (C)	potential funding partners.
And the state	DESIGNATION	: SM	
	CONDITION:	Poor	Contact: Rob Young 0191 269 1239
	OCCUPANCY:	Vacant	
	OWNERSHIP:	Private	
	SITE NAME:	Middle Level Lead Mine, Greenlaws, Daddry Shield, Stanhope	C18 and C19 lead mine suffering from extensive flood damage and erosion problems. Discussions have been held with the owners and potential funding partners over a suitable conservation programme.
a start and a	PRIORITY:	A (A)	
20	DESIGNATION	: Listed Grade II, SM	Contact: Jenny Lee 0191 269 1250
A	CONDITION:	Very bad	
	OCCUPANCY:	Not applicable	
	OWNERSHIP:	Private	
CORNEL DOPART AND A			
	SITE NAME:	Low Slit Leadmine and Ore Works, Westgate, Stanhope	One of two C19 lead mines that were major producers from the early to late C19. They represent a very well preserved concentration of features (5 buildings) within a wider lead and iron mining landscape. Of particular
	PRIORITY:	B (A)	interest is the range of water-powered features.
	DESIGNATION	: SM	
- TAR	CONDITION:	Poor	Contact: Rob Young 0191 269 1239
	OCCUPANCY:	Vacant	
	OWNERSHIP:	Private	
	SITE NAME:	Coke ovens at Inkerman Farm, Tow Law	Post-medieval beehive coke ovens. The management of the site was reviewed in 1998 with the involvement of Tow Law Town Council, which had a local heritage initiative. English Heritage grant-aided the consolidation
	PRIORITY:	C (C)	works, excavation and recording of finds. The initial repair
	DESIGNATION		programme is complete and half of the site is now open to the public. However, consolidation of the rest of the
	CONDITION:	Poor	site is still required.
	OCCUPANCY:	Not applicable	
	OWNERSHIP:	Private	Contact: Rob Young 0191 269 1239

- ABBREVIATIONS CA Conservation Area RPG Registered Park & Garden SM Scheduled Monument UA Unitary Authority WHS World Heritage Site

	SITE NAME:	Harperley Working Camp, WWII POW Camp at Craigside, Wolsingham	Very rare surviving example of a WWII POW Camp. 85% of original buildings in roofed condition. Survival of wall paintings and internal fittings. Used by both German
		A (C)	and İtalian Prisoners of War. English Heritage offered grant-aid for a condition survey in 2002 and measured
	DESIGNATION	l: SM	survey in 2003 – both now complete. A further English
	CONDITION:	Very bad	Heritage grant offered in 2007 towards developing a repair methodology.
	OCCUPANCY:	occupancy: Part occupied	
	OWNERSHIP:	Private	Contact: Rob Young 0191 269 1239
NORTHUMBERLAND			
ALNWICK			

ALINVVICK			
	SITE NAME: PRIORITY: DESIGNATION CONDITION: OCCUPANCY OWNERSHIP:	Vacant	The east gate of the former town wall, built c.1450 by the 2nd Earl of Northumberland. Consists of a recessed central portal between two projecting semi-octagonal towers. The building is in a poor condition although structurally sound. The main defects relate to damage from high-sided vehicles passing through the central portal. Further impact of a similar nature could cause a serious collapse. <i>Contact: John Edwards 0191 269 1231</i>
	SITE NAME: PRIORITY: DESIGNATION CONDITION: OCCUPANCY OWNERSHIP:	Vacant	Early C19 townhouse in plain ashlar, with three storeys and a basement. Most of the original interior detailing is still present. The building is vacant and for sale but is deteriorating due to a lack of maintenance. Dry rot is now present in the main body of the building. <i>Contact: Martin Roberts 0191 269 1233</i>
	CONDITION:	Hydraulic Silo, 70m east of Cragend Farmhouse, Cartington C (C) Listed Grade II* Very bad Part occupied Private	Experimental hydraulic silo (c.1895) by Lord Armstrong. Linear plan: rectangular silage bay on each side of a taller cross-gabled centre. Interior contains a twin-cylinder hydraulic engine in the basement and turbine on the entrance level. The process proved to be inefficient in terms of manpower and was soon abandoned. The roof and rainwater goods are in a poor condition, leaving the building vulnerable. <i>Contact: John Edwards 0191 269 1231</i>
	CONDITION:	Ruins of Cartington Castle, Cartington Farm, Cartington B (B) E Listed Grade I, SM Very bad Not applicable Private	Fine fortified manor house. C14 in origin, extensively altered C16 and C17. The ruins were modified in 1887-9 with a partial reconstruction of the south wall of the north tower. The site is in a ruinous condition and in severe risk of collapse, with tree roots a major problem. Needs urgent repairs, although some vegetation was cleared in 2003 and some emergency stabilisation works have been completed recently. <i>Contact: Kate Wilson 0191 269 1221</i>
	CONDITION:	Not applicable	Elegant footbridge spanning the valley between the house and the formal gardens. Manufactured in 1870s at Lord Armstrong's Elswick Works. Steel superstructure on rock-faced piers and abutments. A major repair scheme is due to be completed during 2008/09. <i>Contact: David Farrington 0191 269 1230</i>

B Immediate risk of further rapid deterioration or loss of fabric; solution agreed but not yet implemented.

C Slow decay; no solution agreed.

D Slow decay; solution agreed but not yet implemented.

E Under repair or in fair to good repair, but no user identified; or under threat of vacancy with no obvious new user (applies only to buildings capable of beneficial use).

F

HERITAGE AT RISK 2008 / NORTH EAST / NORTHUMBERLAND



If the priority category has altered since the 2007 Buildings at Risk register, the previous category is given in brackets.

- Conservation Area CA RPG
- Registered Park & Garden Scheduled Monument SM
 - UA Unitary Authority WHS World Heritage Site

BERWICK-UPON-TWEED


ACT AND	SITE NAME:	Twizel Medieval Tower House and Folly,Twizel, Duddo	Present building incorporates the remains of a medieval tower house that was later developed into an C18 folly by Sir Francis Blake. Originally five storeys high, it now stands to three storeys. The site is unmanaged and shows
	PRIORITY:	C (C)	signs of structural instability, including substantial vertical cracks around many of the arches and window openings.
	DESIGNATION	:: Listed Grade II*, SM	cracks around many of the arches and window opening Some vegetation removed from site in 2004.
	CONDITION:	Very bad	Some vegetation removed from site in 2004.
	OCCUPANCY	Not applicable	Contact: John Edwards 0191 269 1231
	OWNERSHIP:	Trust	

	SITE NAME:	Ford Colliery, Ford	Monument including above and below ground remains of Ford Colliery. Situated on moorland partly on and adjacent to Ford Moss. Colliery worked from at least middle of C17 through to 1914. Site includes the engine house chimney,
	PRIORITY:	C (C)	which requires repairs to its stone base and to loose masonry,
	DESIGNATION	: SM	and the engine house itself, which has suffered a roof collapse. The walls of the engine house are also starting to collapse.
	CONDITION:	Poor	The waits of the engine house are also starting to collapse.
	OCCUPANCY:	Vacant	Contact: Kate Wilson 0191 269 1221
	OWNERSHIP:	Private	

	SITE NAME:	The Palace, medieval house and Tudor supply base, Holy Island	Courtyard arrangement with entire ground floor surviving beneath internal ground surface. Exterior north wall is suffering from localised area of collapse; limited action could secure long term future. In an AONB and on the Heritage
	PRIORITY:	C (C)	Coast. Site is used as a paddock and dumping site. There is
	DESIGNATION	J: SM, CA	much archaeological information. English Heritage grant-aided recording of site but proposed repair programme has stalled.
	CONDITION:	Very bad	recording of site but proposed repair programme has stalled.
	OCCUPANCY	Vacant	Contact: Kate Wilson 0191 269 1221
	OWNERSHIP:	Private	



	SITE NAME:	Barmoor Castle, Barmoor, Lowick	Country House, 1801. The building received grant aid in 1986 towards repairs but has deteriorated since these works were completed. Discussions are underway to complete the restoration of the building and bring it	
	PRIORITY:	A (A)	back into use.	
	DESIGNATION	: Listed Grade II*		
í.	CONDITION:	Very bad	Contact: John Edwards 0191 269 1231	
	OCCUPANCY:	Vacant		
	OWNERSHIP:	Private		



PRIORITY: C (C) DESIGNATION: Listed Grade II*, RPG Grade II* CONDITION: Fair CONDITION: Fair	the south. Idscaping
DESIGNATION: Listed Grade II*, RPG Grade II* is roofless but stable following works grant-aid	soleum
CONDITION: Fair English Heritage in 1994. Part of the Seaton Del	ed by
	val Estate.
OCCUPANCY: Not applicable Contact: John Edwards 0191 269 1231	
ownership. Private	

North West Pillbox, Pillbox or defensible latrine. c1917. Rare survival as part SITE NAME: of World War I fort. Suffering from structural problems and lack of maintenance. Fort House, A193 (east side off), Hartley, Seaton Sluice C (C) PRIORITY: Contact: Catherine Dewar 0191 269 1232 DESIGNATION: Listed Grade II* CONDITION: Poor OCCUPANCY: Not applicable OWNERSHIP: Private

PRIORITY

A Immediate risk of further rapid deterioration or loss of fabric; no solution agreed.

В D Immediate risk of further rapid deterioration or loss of fabric; solution agreed but not yet implemented.

C Slow decay; no solution agreed.

D Slow decay; solution agreed but not yet implemented.

Ε L Under repair or in fair to good repair, but no user identified; or under threat of vacancy with no obvious new user (applies only to buildings capable of beneficial use).



Water Tank, SITE NAME: Fort House, A193 (east side), Hartley, Seaton Sluice C (C) PRIORITY: DESIGNATION: Listed Grade II* CONDITION Poor

occupancy: Part occupied ownership: Private

Water tank incorporating former ablutions building a rare survival of part of a World War I fort. Circa 1917. Suffering from structural problems and lack of maintenance.

Contact: Catherine Dewar 0191 269 1232

CASTLE MORPETH

2 2 1 1	SITE NAME:	Cockle Park Tower, Cockle Park, Hebron	Tower house built early C16, altered C17 and re-fenestrated c1790.Vacant and in very bad condition. Suffering from structural problems and lack of maintenance. However, a condition
		B (B) Listed Grade I	and lack of maintenance. However, a condition survey and architectural report were produced in 2006, with a view to the building being repaired
	CONDITION:		and reoccupied.
JVI	OCCUPANCY:		Contact: Martin Roberts 0191 269 1233
A COLORADO AND A COLO	OWNERSHIP:	Educational Body	

Pithead baths in Modern Movement style. 1938 by FG Frizzell. Vacant for 19 years and subject to vandalism. Future of the overall site continues to be in doubt, particularly since closure of associated Ellington Colliery in January 2005.

Contact: John Edwards 0191 269 1231



Mitford Castle, SITE NAME: Mitford F (F) PRIORITY:

Pithead Baths at

Lynemouth

C (C)

DESIGNATION: Listed Grade II*

Lynemouth Colliery,

SITE NAME:

SITE NAME:

PRIORITY:

CONDITION: Poor occupancy: Vacant OWNERSHIP: Company

DESIGNATION: Listed Grade I, SM CONDITION: Poor occupancy: Not applicable OWNERSHIP: Company

Newminster Abbey,

Mitford Road,

Morpeth

DESIGNATION: Listed Grade II, SM

A(A)

occupancy: Not applicable OWNERSHIP: Private

CONDITION: Very bad

Late C11 motte and bailey castle converted to shell keep in C12. Five-sided keep of C13 includes C12 curtain wall, curtain wall structures and mid C12 chapel. It is now a roofless ruin but capable of consolidation. Grant offered for photographic recording (now complete). English Heritage offered grants in 2003, 2005 and 2007 towards three phases of the repair programme, the first two of which are now complete.

Contact: John Edwards 0191 269 1231

Cistercian abbey founded c1137. Ruined condition with some C19 reconstruction. Parts of structure suffering badly from vegetation growth and unconsolidated masonry. Rest of structure steadily decaying. Some vandalism. Site is a focus of the local authority's "Castles, Woods and Water" initiative.

Contact: Kate Wilson 0191 269 1221

ORTHUMBERLAND



Hadrian's Wall from Caw Burn SITE NAME: to Cockmount Hill Farm, Greenhead, Tynedale PRIORITY: D (D) designation: SM, WHS CONDITION: Fair occupancy: Not applicable ownership: Private

Remains of Hadrian's Wall (between the Caw Burn and the track to Cockmount Hill Farm in wall miles 42 and 43) and parts of Great Chesters Fort. Partially consolidated and turf capped. In need of further consolidation.

Contact: Mike Collins 0191 269 1212

If the priority category has altered since the 2007 Buildings at Risk register, the previous category is given in brackets.

- Conservation Area CA RPG
- Registered Park & Garden Scheduled Monument SM
- UA Unitary Authority WHS World Heritage Site

	SITE NAME: PRIORITY:	Hadrian's Wall from Cockmount Hill to Walltown, Greenhead, Tynedale B (B)	Sections of unconsolidated original Hadrian's Wall (betwee the track to Cockmount Hill and Walltown Quarry East ir wall miles 43, 44 and 45) including Turret 44b. The main Wall structure is in a poor state, with continuing loss of historic fabric. Turret 44b consolidated through a partnership
- 1 - 1 - D	DESIGNATION	SM, WHS	between EH and Northumberland National Park Authorithe however, other sections still require consolidation work.
A Star		Not applicable	Contact: Mike Collins 0191 269 1212
AN ACCEST	OWNERSHIP:		Contact: Mike Collins 0191 269 1212
	SITE NAME:	Evistones Deserted Village, Rochester, Tynedale	Remains of deserted settlement mostly comprised of bastles. One survives to first floor level with vaulted basement. Small scale consolidation work would stabilise the building. Included in the National Parks Survey of Bastles
	PRIORITY: DESIGNATION	C (C)	Programme of repair and recording being prepared.
	CONDITION:		Contact: Kate Wilson 0191 269 1221
		Not applicable	
	OWNERSHIP:		
ΓYNEDALE			
	SITE NAME:	Allenheads Lead Ore Works, Allendale	The Allenheads mine was the largest single lead mine in the North Pennines. Built in C19. Much of the complex is well cared for, but some buildings are not weathertight and are becoming increasingly endangered. A report on
	PRIORITY:	C (C)	the required scope of works has been prepared by
	DESIGNATION	: SM	English Heritage.
	CONDITION:	Fair	Contact: Kate Wilson 0191 269 1221
	OCCUPANCY:	Vacant	Contact. Nate Wilson 0191 209 1221
	OWNERSHIP:	Private	
	SITE NAME:	Holmslinn Lead Mine, 200m south east of Holmes, Sinderhope, Allendale	A series of standing and buried remains of one of four shafts in the East Allen valley. The shaft, 70m deep, was dug in 1855. The tower base enclosing the shaft, the engine bed and wheel pit (Grade II listed) are being
	PRIORITY:	D (D)	damaged by tree roots. Parts of the wheel pit are in danger of imminent collapse.
ALC: NOT ALL AND	DESIGNATION		danger of infinitient collapse.
Cal>		Very bad	Contact: Jenny Lee 0191 269 1250
		Not applicable	
	OWNERSHIP:	Private	
	SITE NAME: PRIORITY:	Willimontswick Gatehouse and adjacent ranges, Willimontswick, Bardon Mill B (A)	Gatehouse C16 or C17. The gatehouse is vacant and in poor condition with visibly open joints and vegetation taking an increasing hold. The north wall incorporates an earlier courtyard wall. Other buildings on the site are opened in fair condition
		: Listed Grade I, SM	occupied and in fair condition.
T C		Very bad	Contact: Martin Roberts 0191 269 1233
IFINAN THE I	OCCUPANCY:	,	
	OWNERSHIP:		
	SITE NAME:	Dovecote,	Ruined eyecatcher, possibly late C18 dovecote, of random
		Homilton Farm, Bavington	rubble in Gothic style with two storeys and three bays. Around 20ft square with higher square central tower. Roofless, with rear and part of front walls collapsed.
	PRIORITY:	A (A) : Listed Grade II*	Contact: John Edwards 0191 269 1231
		Very bad	
	OCCUPANCY:	,	
	OCCUPANCY:		
	OVVINERSHIP:	Invale	

B Immediate risk of further rapid deterioration or loss of fabric; solution agreed but not yet implemented.

C Slow decay; no solution agreed.

D Slow decay; solution agreed but not yet implemented.

E Under repair or in fair to good repair, but no user identified; or under threat of vacancy with no obvious new user (applies only to buildings capable of beneficial use).

HERITAGE AT RISK 2008 / NORTH EAST / NORTHUMBERLAND



- Conservation Area CA RPG
- Registered Park & Garden Scheduled Monument SM
 - UA Unitary Authority WHS World Heritage Site

		Stublick Colliery Beam Engine House, Langley on Tyne, Haydon	The beam engine house is part of the Stublick Colliery site – the finest early C19 group of colliery buildings in the region. Although other Grade II* buildings on the site are ir fair condition, the engine house is in urgent need of repair.
	PRIORITY:		The ground around the colliery buildings was scheduled in
		Listed Grade II*, SM	November 2003. English Heritage offered a development grant in March 2006.
	CONDITION:		
ACTIVE AND IN THE IS		Not applicable	Contact: John Edwards 0191 269 1231
	OWNERSHIP:	Private	
CAN D	SITE NAME:	Barn north west of Burncliffe, Tow House, Bardon Mill, Henshaw	An extremely rare example in the county of a heather- thatched cruck barn. Probably C18 and restored in 1989 with English Heritage funding. Rear pitch of barn roof now heavily decayed and this is affecting structural timbers.
	PRIORITY:	B (B)	English Heritage offered a grant towards repairs to the
	DESIGNATION:	Listed Grade II*	building in May 2007.
	CONDITION:	Very bad	Contact: John Edwards 0191 269 1231
	OCCUPANCY:	Part occupied	Contact John Edwards 0171 207 1251
	OWNERSHIP:	Private	
Res 1	SITE NAME:	Linnels Mill, Linnels, Hexhamshire Low Quarter	Watermill and outbuilding c1700, enlarged and remodelled c1800. Interior has complete set of machinery and early C20 water turbine. Structural repairs, re-roofing and reinstatement of missing windows is needed. Owner working
	PRIORITY:	C (C)	with local authorities and conservation agencies to agree a
	DESIGNATION:	Listed Grade II*	strategy for repair and access.
	CONDITION:	Poor	Contact: Martin Roberts 0191 269 1233
	OCCUPANCY:	Vacant	
	OWNERSHIP:	Private	
	SITE NAME: PRIORITY: DESIGNATION: CONDITION:		Ruined C16/17 defended farmhouse, situated in the gardens of Ray Castle, with 1.4 m thick stone walls standing to a maximum height of 2.2m. Very little mortar remains in the joints between the squared stonework. English Heritage offered a Management Agreement grant in 2005 and this has led to the clearance of mature vegetation that was dislodging masonry.
	OCCUPANCY:	Not applicable	Contact: Kate Wilson 0191 269 1221
	OWNERSHIP:		
	SITE NAME:	Capheaton Tilery, Mirlaw House, Kirkwhelpington	Tilery built for Kirkharle Estate in c1800. Masonry and brick vaults are in a poor condition due to invasive vegetation and loss of fabric. Vegetation control would help secure long-term future.
	PRIORITY:	C (C)	
and in	DESIGNATION:		Contact: Kate Wilson 0191 269 1221
A A A A A A A A A A A A A A A A A A A	CONDITION:		
A CARGE		Not applicable	
	OWNERSHIP:	Private	
A AL	SITE NAME:	Kirkhaugh Bridge Abutment, Knaresdale with Kirkhaugh	Roman bridge abutment, probably associated with Whitley Castle Roman fort, 600 metres to the north east. Years of neglect has seen the fabric of the abutment undermined by tree growth. In urgent need of recording, repointing
		C (C)	and consolidation.
	PRIORITY:	- (-)	
	PRIORITY: DESIGNATION:		
		SM	Contact: Jenny Lee 0191 269 1250
	DESIGNATION:	SM	

C Slow decay; no solution agreed.

D Slow decay; solution agreed but not yet implemented.

E Under repair or in fair to good repair, but no user identified; or under threat of vacancy with no obvious new user (applies only to buildings capable of beneficial use).



If the priority category has altered since the 2007 Buildings at Risk register, the previous category is given in brackets.

- Conservation Area CA RPG
- Registered Park & Garden Scheduled Monument SM
 - UA Unitary Authority WHS World Heritage Site

		Very bad Not applicable	The remains of two lead mines and an ore works on the base and lower slopes of the West Allen valley at Carrshield.The site was used over three centuries, leaving a complex assortment of remains. The Grade II lodging shop is the largest of its kind in the North Pennines but has severe structural damage and parts of the stone wall revetment have collapsed into the river. <i>Contact: Jenny Lee 0191 269 1250</i>
	SITE NAME: PRIORITY: DESIGNATION CONDITION: OCCUPANCY: OWNERSHIP:	Vacant	Recently scheduled lead mine of C18/C19. The mineshop is in a very dangerous condition, with the roof and rear wall collapsing recently. The bouse team is slowly deteriorating and trees are encroaching. Site included within North Pennines AONB management plan and lead mining strategy. <i>Contact: Kate Wilson 0191 269 1221</i>
	SITE NAME: PRIORITY: DESIGNATION CONDITION: OCCUPANCY: OWNERSHIP:	Vacant	Early C16 tower built onto the gable-end of an earlier house. The shell of the tower remains more or less intact, although in a very bad condition. English Heritage offered a project development grant in 2006 and the building is now part of the "Living North Pennines" landscape scheme being funded by the Heritage Lottery Fund in conjunction with the North Pennines AONB. <i>Contact: Kate Wilson 0191 269 1221</i>
WANSBECK	CONDITION: OCCUPANCY:	Entrance gates to Hartford Hall, Hartford Bridge, Hartford, F (F) Listed Grade II* Fair Not applicable Company	Gates made by the Coalbrookdale Company and exhibited at the Vienna Exhibition of 1873. The whole Hartford Hall estate has recently undergone a major restoration project. English Heritage has offered grant-aid towards repair of the gates. <i>Contact: John Edwards 0191 269 1231</i>

Heighington towards a first phase of repairs to the roof and general structural work to make the building stable and weathertigh These works were successfully completed in 2006. A secon grant has been offered towards internal repairs, which	-		liddridge Grange Farmhouse.	Formahawaa al (00 with CI7 CI9 and CI9 alterations
Image: Description of the second s			nildon Road,	and extensions. English Heritage offered a significant grant towards a first phase of repairs to the roof and general
DESIGNATION: Listed Grade II* grant has been offered towards internal repairs, which		PRIORITY: F ((F)	These works were successfully completed in 2006. A seco
should lead to the building being secured during 2009.		designation: Lis	sted Grade II*	grant has been offered towards internal repairs, which
		CONDITION: Fai	air	should lead to the building being secured during 2009.
occupancy: Vacant Contact: Hilary Roome 01904 601984		occupancy: Va	acant	Contact: Hilary Roome 01904 601984
OWNERSHIP: Private		OWNERSHIP: Pri	rivate	
SITE NAME: Dovecote 45m east of Manor House, Houghton Bank Lane, Houghton le Side		Ho	oughton Bank Lane,	
Contact: Martin Roberts 0191 269 1233			5	Contact: Martin Roberts 0191 269 1233
PRIORITY: C (C)				
DESIGNATION: Listed Grade II*				
CONDITION: Poor				
occupancy: Not applicable			11	
OWNERSHIP: Private		ownership: Pri	rivate	

B Immediate risk of further rapid deterioration or loss of fabric; solution agreed but not yet implemented.

C Slow decay; no solution agreed.

D Slow decay; solution agreed but not yet implemented.

E Under repair or in fair to good repair, but no user identified; or under threat of vacancy with no obvious new user (applies only to buildings capable of beneficial use).



Contact: Catherine Dewar 0191 269 1232

SITE NAME: PRIORITY: DESIGNATION: Listed Grade II*, CA CONDITION: Very bad occupancy: Not applicable OWNERSHIP: Local authority

DESIGNATION: Listed Grade II*, CA CONDITION: Very bad occupancy: Not applicable OWNERSHIP: Local authority

A (A)

Bastion north west

Kirkleatham, Redcar

of Kirkleatham Hall Stables.

Mid C18 bastion. In very bad condition. Badly vandalised and robbed of much stonework. Lack of a viable re-use package prevents funding of repairs and preservation. Feasibility study completed in 2002. The local authority commissioned a Conservation Plan and Options Appraisal for structures on the Kirkleatham Hall estate which is due for completion in April 2008.

Contact: Catherine Dewar 0191 269 1232

If the priority category has altered since the 2007 Buildings at Risk register, the previous category is given in brackets.

- Conservation Area CA RPG
- Registered Park & Garden Scheduled Monument SM
- UA Unitary Authority WHS World Heritage Site

	SITE NAME:	Gate piers at entrance of Kirkleatham Hall School, Kirkleatham, Redcar	C18 gate piers. In poor condition, with rusting of iron cramps and general decay. A feasibility study was completed in 2002. Vegetation was cut away from both piers during 2003. The local authority commissioned a Conservation Plan
	PRIORITY:	A (A)	and Options Appraisal for structures on the Kirkleatham
るが、酸素		I: Listed Grade I, CA	Hall estate which is due for completion in April 2008.
CARLE BERNELL	CONDITION:		Contact: Catherine Dewar 0191 269 1232
		Not applicable	
	OWNERSHIP:	Local authority	
	SITE NAME:	Gatehouse, north east of Kirkleatham Hall Stables, Kirkleatham, Redcar	Gatehouse c1780. No longer used and in very bad condition. Neglected and damaged by vandals over a period of years. Now roofless and upper levels of stonework robbed. Lack of a viable re-use package inhibits funding of repairs and conversion.
	PRIORITY:	A (A)	Feasibility study completed in 2002. A Conservation Plan and
	DESIGNATION	Listed Grade II*, CA	Options Appraisal for structures on the Kirkleatham Hall
	CONDITION:	Very bad	estate are due for completion in April 2008.
	OCCUPANCY		Contact: Catherine Dewar 0191 269 1232
	OWNERSHIP:	Local authority	
	SITE NAME:	Kirkleatham Hall Stables, Kirkleatham, Redcar	Early C18 stable block. Lack of a viable re-use package inhibits funding of further repairs and conversion. EU grants used to repair fabric and restore structural integrity in 1985. Feasibility study completed in 2002 and a Conservation Plan
and the second s	PRIORITY:	A (A)	and Options Appraisal was commissioned by the local authorit
	DESIGNATION	: Listed Grade II*, CA	in 2005 and is due for completion in April 2008. The condition
	CONDITION:	Poor	of the stables continues to deteriorate.
	OCCUPANCY	Vacant	Contact: Catherine Dewar 0191 269 1232
	OWNERSHIP:	Local authority	
	SITE NAME:	Turner Mausoleum, Church of St Cuthbert, Kirkleatham Lane, Kirkleatham, Redcar	Mausoleum, in memory of Marwood William Turner, attached to Church of St Cuthbert. 1739/40 by James Gibbs. Octagonal plan, single-storey with a basement burial chamber which is entered via the church. The interior contains a numbe
	PRIORITY:	С (С)	of monuments. The building is suffering from water penetration
ANNE MAY NO	DESIGNATION	: Listed Grade I, CA	via the roof, causing damage to the internal plasterwork, and
C. C	CONDITION:	Fair	rising damp, which is affecting the monuments.
TITI	OCCUPANCY:	Part occupied	Contact: Catherine Dewar 0191 269 1232
	OWNERSHIP:	Religious organisation	
CRAD	SITE NAME:	War Memorial, Saltburn by Sea, Glenside, Saltburn, Marske and New Marske	Arts & Crafts style memorial to the dead of the Great War 1914-18 with bronze sculpture by Sir William Reynolds-Stephens. Unveiled on 14 November 1920. The cross has open joints and cracking in its west arm.
	PRIORITY:	A (A)	The surrounding paved area and retaining walls have
	DESIGNATION	: Listed Grade II*, CA, RPG Grade II	suffered from subsidence and corrosion is affecting
	CONDITION:	Poor	the heavily patinated bronze sculpture.
THE PARTY	OCCUPANCY	Not applicable	Contact: Catherine Dewar 0191 269 1232
	OWNERSHIP:	Local authority	
STOCKTON-ON-TEE	S (U <u>A)</u>		
	SITE NAME:	Phosphate Rock Silo (No. 15), Haverton Hill,	Phosphate Rock silo. 1928/29. Reinforced concrete, parabolic cross-section with reinforced concrete arches,



Former ICI, Billingham C (C) PRIORITY: DESIGNATION: Listed Grade II* CONDITION: Poor OCCUPANCY: Vacant OWNERSHIP: Company

with ribs at the ends. Designed by Monnoyer British Construction Ltd, for the storage of phosphate rock imported for the production of fertilizer. This is the earliest surviving example of this type of silo in England. The owner is considering options for repair and re-use.

Contact: Hilary Roome 01904 601984

PRIORITY

A Immediate risk of further rapid deterioration or loss of fabric; no solution agreed.

В D Immediate risk of further rapid deterioration or loss of fabric; solution agreed but not yet implemented.

C Slow decay; no solution agreed.

D Slow decay; solution agreed but not yet implemented.

E Under repair or in fair to good repair, but no user identified; or under threat of vacancy with no obvious new user (applies only to buildings capable of beneficial use). Ε

HERITAGE AT RISK 2008 / NORTH EAST / TEES VALLE / TYNE AND WEAR



Ruins of Church of SITE NAME: St Thomas a Becket, Durham Road, Grindon A (A) PRIORITY: designation: Listed Grade I, SM CONDITION: Very bad occupancy: Vacant OWNERSHIP: Private

Late C12 church ruin. Much altered in 1789. Now a roofless, part-collapsed ruin. Detailed survey drawings now available. Owner and English Heritage developing a scheme for the consolidation of the remains.

Contact: Martin Roberts 0191 269 1233

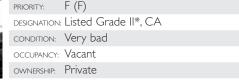
Brunswick Methodist Chapel, Former Methodist chapel built in 1823 by W. Sherwood. SITE NAME: Used from the late 1980s as a carpet showroom. A Feasibility Study in 1987 identified conditions of decay. 45 Dovecot Street, Stockton on Tees Continuing water ingress has resulted in the collapse of B (A) PRIORITY: all roof trusses, structural movement and fabric decay. The building was closed-off to the public in 2007. It is DESIGNATION: Listed Grade II*, CA to be propped and a new use and owner is sought. CONDITION: Very bad OCCUPANCY: Vacant Contact: Hilary Roome 01904 601984 OWNERSHIP: Private



	SITE NAME:	Church of the Holy Trinity, Yarm Lane, Stockton on Tees	Church built 1837-38. Redundant and gutted by fire in 1991. Grant-aided by English Heritage between 1993-5 to stabilise the roofless ruin. The local authority has secured funding (including an English Heritage grant) to repair the building
	PRIORITY:	F (B)	and improve the surrounding landscape; stabilising the ruin
	DESIGNATION	Listed Grade II*	in its current context and creating a park (Trinity Green)
	CONDITION:	Very bad	around it with improved access and interpretation.
113년 116 (OCCUPANCY:	Vacant	Contact: Hilary Roome 01904 601984
	OWNERSHIP:	Local authority	

TYNE AND WEAR ATESHEAD

	SITE NAME:	Bowes Railway Incline, Birtley	Part of 1826 Stephenson rope-hauled colliery railway. Suffering from severe erosion and loss of track bed. The Black Fell Hauler House is vacant and is suffering from extensive vandalism, both externally and internally.
	PRIORITY:	C (C)	The Wardley Locomotive Shed suffered storm-damage
	DESIGNATION	: SM	in 2005 and emergency repairs were completed in 2006
	CONDITION:	Poor	but it remains particularly vulnerable. Much of the site is
	OCCUPANCY:	Not applicable	leased by Bowes Railway Co. Ltd.
	OWNERSHIP:	Local authority	Contact: Kate Wilson 0191 269 1221
	SITE NAME:	Axwell Park, steps and balustrades to south, Axwell Park Road, Blaydon	Country house by James Paine, 1758, altered 1817-18. Early C19 terrace with ruinous stone balustrade & central steps to south of house. Situated in centre of C18/early C19 landscaped park in poor condition. Building acquired
	PRIORITY:	F (F)	by a developer and consent has been granted to convert
	DESIGNATION	Listed Grade II*, CA	the house into apartments. Initial works commenced in



Contact: David Farrington 0191 269 1230



C(C)PRIORITY: DESIGNATION: Listed Grade II, SM CONDITION: Poor OCCUPANCY: Not applicable OWNERSHIP: Trust

Dunston Staiths,

Dunston

Built by the North Eastern Railway Company and opened in 1893. Closed in the 1970s after being the last working staiths on the River Tyne. Serious fire damage in November 2003 resulted in 8% of the monument being lost. A conservation plan and feasibility study to identify a future for the structure were completed in 2006. Work is now underway to develop a repair scheme and provide public access to the staiths.

Contact: Kate Wilson 0191 269 1221

Spring 2006 and are ongoing.

Note: If the priority category has altered since the 2007 Buildings at Risk register, the previous category is given in brackets.

SITE NAME:

- Conservation Area CA
- RPG
 Registered Park & Garden

 SM
 Scheduled Monument
 - UA Unitary Authority WHS World Heritage Site

HERITAGE AT RISK 2008 / NORTH EAST / TYNE AND WEAR

CONDITIONNER	Atton: Listed Grade II* ION: Poor INICY: Not applicable ISHIP: Local authority IE: Ravensworth Castle (Nash House), Lamesley IA: A (A) INICY: Not applicable INICY: Isted Grade II*, CA ION: Very bad INICY: Not applicable SHIP: Private IE: Ravensworth Castle, Cross Lane, Lamesley IE: A (A) INICY: Not applicable INICY: Not applicable INICY: Not applicable INICY: Very bad INICY: Not applicable INICY: Not appl	 record the deaths of William (aged 11), a daughter and George (died 1717). The tomb has settled unevenly and the iron cramping of the masonry is causing instability of the stone canopy. <i>Contact: David Farrington 0191 269 1230</i> Nash house of 1808 for Sir Thomas Liddell. House completed in 1846 but now a ruin with only one remaining upstanding tower at the north end. Immediately adjacent to Ravensworth Castle (scheduled monument). <i>Contact: David Farrington 0191 269 1230</i> Medieval castle of which two C14 corner towers and part of curtain wall survive. Later modifications include major C19 house by Nash and stable block. House largely demolished in the 1950s; remaining fragments in poor condition. Stables more complete, but roofless and in very bad condition. Feasibility study for re-use of stables, consolidation of castle and house prepared by North of England Civic Trust. <i>Contact: David Farrington 0191 269 1230</i> Fortified manor house of the first-floor-hall type, first
CONDIT OCCUPA OWNER STE NAT DESIGNA CONDIT OCCUPA OWNER STE NAT STE NAT STE NAT OCCUPA OWNER STE NAT OCCUPA OWNER STE NAT	ION: Poor INICY: Not applicable INICY: Local authority III: Ravensworth Castle (Nash House), Lamesley III: Ravensworth Castle (Nash House), Lamesley III: A (A) III: Listed Grade II*, CA III: Very bad III: Private III: Ravensworth Castle, Cross Lane, Lamesley III: Ravensworth Castle, Cross Lane, Lamesley III: A (A) III: Very bad III: Very bad </td <td> and the iron cramping of the masonry is causing instability of the stone canopy. <i>Contact: David Farrington 0191 269 1230</i> Nash house of 1808 for Sir Thomas Liddell. House completed in 1846 but now a ruin with only one remaining upstanding tower at the north end. Immediately adjacent to Ravenswortl Castle (scheduled monument). <i>Contact: David Farrington 0191 269 1230</i> Medieval castle of which two C14 corner towers and part of curtain wall survive. Later modifications include major C19 house by Nash and stable block. House largely demolished in the 1950s; remaining fragments in poor condition. Stables more complete, but roofless and in very bad condition. Feasibility study for re-use of stables, consolidation of castle and house prepared by North of England Civic Trust. <i>Contact: David Farrington 0191 269 1230</i> </td>	 and the iron cramping of the masonry is causing instability of the stone canopy. <i>Contact: David Farrington 0191 269 1230</i> Nash house of 1808 for Sir Thomas Liddell. House completed in 1846 but now a ruin with only one remaining upstanding tower at the north end. Immediately adjacent to Ravenswortl Castle (scheduled monument). <i>Contact: David Farrington 0191 269 1230</i> Medieval castle of which two C14 corner towers and part of curtain wall survive. Later modifications include major C19 house by Nash and stable block. House largely demolished in the 1950s; remaining fragments in poor condition. Stables more complete, but roofless and in very bad condition. Feasibility study for re-use of stables, consolidation of castle and house prepared by North of England Civic Trust. <i>Contact: David Farrington 0191 269 1230</i>
OCCUPA OVNER OVNER STE NAT PRIORITY DESIGNATION OVNER STE NAT PRIORITY OVNER STE NAT PRIORITY DESIGNATION OVNER STE NAT OVNER OVNER OVNER STE NAT OVNER OVNER STE NAT OVNER STE NAT OVNER OVNER STE NAT OVNER OVNER STE NAT OVNER OVNER OVNER OVNER OVNER STE NAT OVNER	NOCY: Not applicable SHIP: Local authority IE: Ravensworth Castle (Nash House), Lamesley IE: A (A) MION: Listed Grade II*, CA ION: Very bad INCY: Not applicable INICY: Not applicable INICY: Not applicable INICY: Not applicable INICY: Ravensworth Castle, Cross Lane, Lamesley II: A (A) INICN: Listed Grade II*, SM, CA ION: Very bad INICY: Not applicable INICY: Not applicable INICY: Very bad INICY: Not applicable INICY: <td>of the stone canopy. Contact: David Farrington 0191 269 1230 Nash house of 1808 for Sir Thomas Liddell. House completed in 1846 but now a ruin with only one remaining upstanding tower at the north end. Immediately adjacent to Ravensworth Castle (scheduled monument). Contact: David Farrington 0191 269 1230 Medieval castle of which two C14 corner towers and part of curtain wall survive. Later modifications include major C19 house by Nash and stable block. House largely demolished in the 1950s; remaining fragments in poor condition. Stables more complete, but roofless and in very bad condition. Feasibility study for re-use of stables, consolidation of castle and house prepared by North of England Civic Trust. Contact: David Farrington 0191 269 1230</td>	of the stone canopy. Contact: David Farrington 0191 269 1230 Nash house of 1808 for Sir Thomas Liddell. House completed in 1846 but now a ruin with only one remaining upstanding tower at the north end. Immediately adjacent to Ravensworth Castle (scheduled monument). Contact: David Farrington 0191 269 1230 Medieval castle of which two C14 corner towers and part of curtain wall survive. Later modifications include major C19 house by Nash and stable block. House largely demolished in the 1950s; remaining fragments in poor condition. Stables more complete, but roofless and in very bad condition. Feasibility study for re-use of stables, consolidation of castle and house prepared by North of England Civic Trust. Contact: David Farrington 0191 269 1230
SITE NAT PRIORITY CONDITI COUPAR OWNER SITE NAT PRIORITY CONDITI COUPAR PRIORITY	SHIP: Local authority Image: A (A) Listed Grade II*, CA ION: Listed Grade II*, CA ION: Very bad INCY: Not applicable SHIP: Private Image: A (A) Constant Image: A (A)	Nash house of 1808 for Sir Thomas Liddell. House completed in 1846 but now a ruin with only one remaining upstanding tower at the north end. Immediately adjacent to Ravensworth Castle (scheduled monument). <i>Contact: David Farrington 0191 269 1230</i> Medieval castle of which two C14 corner towers and part of curtain wall survive. Later modifications include major C19 house by Nash and stable block. House largely demolished in the 1950s; remaining fragments in poor condition. Stables more complete, but roofless and in very bad condition. Feasibility study for re-use of stables, consolidation of castle and house prepared by North of England Civic Trust. <i>Contact: David Farrington 0191 269 1230</i>
SITE NAT PRIORITY CONDITI COUPAR OWNER SITE NAT PRIORITY CONDITI COUPAR PRIORITY	SHIP: Local authority Image: A (A) Listed Grade II*, CA ION: Listed Grade II*, CA ION: Very bad INCY: Not applicable SHIP: Private Image: A (A) Constant Image: A (A)	Nash house of 1808 for Sir Thomas Liddell. House completed in 1846 but now a ruin with only one remaining upstanding tower at the north end. Immediately adjacent to Ravensworth Castle (scheduled monument). <i>Contact: David Farrington 0191 269 1230</i> Medieval castle of which two C14 corner towers and part of curtain wall survive. Later modifications include major C19 house by Nash and stable block. House largely demolished in the 1950s; remaining fragments in poor condition. Stables more complete, but roofless and in very bad condition. Feasibility study for re-use of stables, consolidation of castle and house prepared by North of England Civic Trust. <i>Contact: David Farrington 0191 269 1230</i>
SITE NAM PRIORITY DESIGNA CONDIT OCCUPA OVIVER SITE NAM SITE NAM PRIORITY DESIGNA CONDIT OCCUPA OVIVER	TE: Ravensworth Castle (Nash House), Lamesley A: A) MION: Listed Grade II*, CA ION: Very bad INCY: Not applicable SHIP: Private TE: Ravensworth Castle, Cross Lane, Lamesley IC: A (A) INTON: Listed Grade II*, SM, CA ION: Very bad INTON: Listed Grade II*, SM, CA ION: Very bad INTON: Isted Grade II*, SM, CA ION: Very bad INTON: Isted Grade II*, SM, CA ION: Very bad INTON: Old Hollinside Fortified Hall House,	 in 1846 but now a ruin with only one remaining upstanding tower at the north end. Immediately adjacent to Ravensworth Castle (scheduled monument). <i>Contact: David Farrington 0191 269 1230</i> Medieval castle of which two C14 corner towers and part of curtain wall survive. Later modifications include major C19 house by Nash and stable block. House largely demolished in the 1950s; remaining fragments in poor condition. Stables more complete, but roofless and in very bad condition. Feasibility study for re-use of stables, consolidation of castle and house prepared by North of England Civic Trust. <i>Contact: David Farrington 0191 269 1230</i>
Image: Stress of the stress	Lamesley A (A) MION: Listed Grade II*, CA ION: Very bad ION: Not applicable SHIP: Private TE: Ravensworth Castle, Cross Lane, Lamesley r: A (A) MION: Listed Grade II*, SM, CA ION: Very bad ION: Very bad ION: Disted Grade II*, SM, CA ION: Very bad ION: Very bad INCY: Not applicable SHIP: Private ION: Very bad ION: Ot applicable SHIP: Private IMION: Listed Grade II*, SM, CA ION: Very bad INCY: Not applicable SHIP: Private IMION: Listed Grade II*, SM, CA	 in 1846 but now a ruin with only one remaining upstanding tower at the north end. Immediately adjacent to Ravensworth Castle (scheduled monument). <i>Contact: David Farrington 0191 269 1230</i> Medieval castle of which two C14 corner towers and part of curtain wall survive. Later modifications include major C19 house by Nash and stable block. House largely demolished in the 1950s; remaining fragments in poor condition. Stables more complete, but roofless and in very bad condition. Feasibility study for re-use of stables, consolidation of castle and house prepared by North of England Civic Trust. <i>Contact: David Farrington 0191 269 1230</i>
	KTION: Listed Grade II*, CA ION: Very bad ION: Not applicable SHIP: Private HE: Ravensworth Castle, Cross Lane, Lamesley K: A (A) INTION: Listed Grade II*, SM, CA ION: Very bad ION: Very bad INCY: Not applicable SHIP: Private ME: Old Hollinside Fortified Hall House,	Contact: David Farrington 0191 269 1230 Medieval castle of which two C14 corner towers and part of curtain wall survive. Later modifications include major C19 house by Nash and stable block. House largely demolished in the 1950s; remaining fragments in poor condition. Stables more complete, but roofless and in very bad condition. Feasibility study for re-use of stables, consolidation of castle and house prepared by North of England Civic Trust. Contact: David Farrington 0191 269 1230
CONDIT OCCUPA OWNER SITE NAT DESIGNA CONDIT OCCUPA OWNER SITE NAT DESIGNA CONDIT OCCUPA OWNER	KTION: Listed Grade II*, CA ION: Very bad ION: Not applicable SHIP: Private HE: Ravensworth Castle, Cross Lane, Lamesley K: A (A) INTION: Listed Grade II*, SM, CA ION: Very bad ION: Very bad INCY: Not applicable SHIP: Private ME: Old Hollinside Fortified Hall House,	Medieval castle of which two C14 corner towers and part of curtain wall survive. Later modifications include major C19 house by Nash and stable block. House largely demolished in the 1950s; remaining fragments in poor condition. Stables more complete, but roofless and in very bad condition. Feasibility study for re-use of stables, consolidation of castle and house prepared by North of England Civic Trust. <i>Contact: David Farrington 0191 269 1230</i>
CONDIT OCCUPA OWNER SITE NAT DESIGNA CONDIT OCCUPA OWNER SITE NAT DESIGNA CONDIT OCCUPA OWNER	ION: Very bad INCY: Not applicable INCY: Private III: Ravensworth Castle, Cross Lane, Lamesley III: A (A) INTON: Listed Grade II*, SM, CA ION: Very bad INCY: Not applicable SHIP: Private	part of curtain wall survive. Later modifications include major C19 house by Nash and stable block. House largely demolished in the 1950s; remaining fragments in poor condition. Stables more complete, but roofless and in very bad condition. Feasibility study for re-use of stables, consolidation of castle and house prepared by North of England Civic Trust. <i>Contact: David Farrington 0191 269 1230</i>
CCCUPA OWNER PRIORITY DESIGNA CONDIT OCCUPA OWNER SITE NAT	 Not applicable Private Ravensworth Castle, Cross Lane, Lamesley A (A) Listed Grade II*, SM, CA Listed Grade II*, SM, CA Very bad Very bad Not applicable Private Old Hollinside Fortified Hall House, 	part of curtain wall survive. Later modifications include major C19 house by Nash and stable block. House largely demolished in the 1950s; remaining fragments in poor condition. Stables more complete, but roofless and in very bad condition. Feasibility study for re-use of stables, consolidation of castle and house prepared by North of England Civic Trust. <i>Contact: David Farrington 0191 269 1230</i>
OWNER	SHIP: Private ME: Ravensworth Castle, Cross Lane, Lamesley r: A (A) NTION: Listed Grade II*, SM, CA ION: Very bad INCY: Not applicable SHIP: Private ME: Old Hollinside Fortified Hall House,	part of curtain wall survive. Later modifications include major C19 house by Nash and stable block. House largely demolished in the 1950s; remaining fragments in poor condition. Stables more complete, but roofless and in very bad condition. Feasibility study for re-use of stables, consolidation of castle and house prepared by North of England Civic Trust. <i>Contact: David Farrington 0191 269 1230</i>
	Cross Lane, Lamesley A (A) MION: Listed Grade II*, SM, CA ION: Very bad NCY: Not applicable SHIP: Private Old Hollinside Fortified Hall House,	part of curtain wall survive. Later modifications include major C19 house by Nash and stable block. House largely demolished in the 1950s; remaining fragments in poor condition. Stables more complete, but roofless and in very bad condition. Feasibility study for re-use of stables, consolidation of castle and house prepared by North of England Civic Trust. <i>Contact: David Farrington 0191 269 1230</i>
	Cross Lane, Lamesley A (A) MION: Listed Grade II*, SM, CA ION: Very bad NCY: Not applicable SHIP: Private Old Hollinside Fortified Hall House,	part of curtain wall survive. Later modifications include major C19 house by Nash and stable block. House largely demolished in the 1950s; remaining fragments in poor condition. Stables more complete, but roofless and in very bad condition. Feasibility study for re-use of stables, consolidation of castle and house prepared by North of England Civic Trust. <i>Contact: David Farrington 0191 269 1230</i>
PESIGNA CONDIT OCCUPA OWNERS STE NAT STE NAT PRIORITY DESIGNA CONDIT OCCUPA	ATTON: Listed Grade II*, SM, CA ION: Very bad NCY: Not applicable SHIP: Private ME: Old Hollinside Fortified Hall House,	condition. Stables more complete, but roofless and in very bad condition. Feasibility study for re-use of stables, consolidation of castle and house prepared by North of England Civic Trust. <i>Contact: David Farrington 0191 269 1230</i>
CONDIT OCCUPA OWNER SITE NAM SITE NAM DESIGNA CONDIT OCCUPA	ATTON: Listed Grade II*, SM, CA ION: Very bad NCY: Not applicable SHIP: Private ME: Old Hollinside Fortified Hall House,	very bad condition. Feasibility study for re-use of stables, consolidation of castle and house prepared by North of England Civic Trust. <i>Contact: David Farrington 0191 269 1230</i>
CONDIT OCCUPA OWNER SITE NAT SITE NAT DESIGNA CONDIT OCCUPA	ION: Very bad INCY: Not applicable SHIP: Private ME: Old Hollinside Fortified Hall House,	consolidation of castle and house prepared by North of England Civic Trust. Contact: David Farrington 0191 269 1230
OCCUPA OWNER SITE NAM SITE NAM PRIORITY DESIGNA CONDIT OCCUPA	NCY: Not applicable SHIP: Private ME: Old Hollinside Fortified Hall House,	Contact: David Farrington 0191 269 1230
OWNER	HIP: Private II: Old Hollinside Fortified Hall House,	-
SITE NAM SITE NAM PRIORITM DESIGNA CONDIT OCCUPA	 Old Hollinside Fortified Hall House, 	-
PRIORITI DESIGNA CONDITI OCCUPA		Eartified manor house of the first fleer hall type first
Designa Conditi Occupa	Whickham	recorded in 1317. Originally occupied by Thomas de Holinside but in c1700 it became part of the Gibside estate owned by the Bowes family. Abandoned in early
CONDIT OCCUPA	c. D (D)	C19 and fell into ruin. Isolated situation has made it
OCCUPA	ATION: Listed Grade I, SM	vulnerable to vandalism. EH has offered a grant towards
	ION: Poor	repair and consolidation works, which will commence in
	NCY: Vacant	Spring 2008.
	ship: Local authority	Contact: John Edwards 0191 269 1231
	 Gibside Hall, B6314, Gibside Estate, Rowlands Gill, Whickham 	Large house/hall, 1603-20, enlarged C18 and altered early C19. Fell into disrepair in early C20 and now a roofless shell in poor condition. Set in early/mid C18 park. Building requires major stabilisation and consolidation works.
PRIORITY PRIORITY	r: B (B)	The National Trust has undertaken works to improve publi
DESIGNA	ATION: Listed Grade II*, SM, CA, RPG Grade I	access to the immediate setting of the building but there
	ION: Very bad	remains a huge amount of remedial work to do on the actual building.
	NCY: Vacant	
OWNER	SHIP: Trust	Contact: David Farrington 0191 269 1230
SITE NAM	Whinfield Coking Ovens, south east of Low Spen Farm, Whickham	Remains of what was originally a bank of 193 bee hive coke ovens dating back to the mid-C19. Part of an extensive former mining landscape that is now largely cleared and landscaped. The remaining ovens represent a rare example
PRIORIT	r: A (A)	of intact bee hive coke ovens. Currently under severe
DESIGN/	ation: SM	attack by vandals. Initial repairs carried out in 2003
the first of the second s	ion: Poor	but further works are required.
Participant - State - The state of the state	NCY: Vacant	Contact: Kate Wilson 0191 269 1221
OWNER		

PRIORITY A Immediate risk of further rapid deterioration or loss of fabric; no solution agreed.

C Slow decay; no solution agreed.

D Slow decay; solution agreed but not yet implemented.


E Under repair or in fair to good repair, but no user identified; or under threat of vacancy with no obvious new user (applies only to buildings capable of beneficial use).

NEWCASTLE UPON			
	SITE NAME:	West Front of Grainger Market, 43 Clayton Street, Newcastle upon Tyne	Shops and houses forming west front of covered market built in 1835 by John Dobson for Richard Grainger. Number 43, Clayton Street is on a corner site adjoining Number 1, Nun
	PRIORITY:	C (C)	Street, and appears structurally sound but is in a poor state of repair, with evidence of stone damage and decay on the
		Listed Grade I, CA	main facade. Ground floor in use but upper floors used for
	CONDITION:	,	storage or vacant.
		Part occupied	Contact: Catherine Dewar 0191 269 1232
Milligare The Balant		Unknown	
THE THE	SITE NAME:	28-30 Close, Newcastle upon Tyne	Late CI6 merchant's house, altered over the centuries. Plan of building is 'U'-shaped. Some timber framing survives in both external and internal walls. Contains good stone fireplaces and fine plaster decoration. Structure and shell
	PRIORITY:	C (C)	stabilised and repaired by current owners in late 1990s.
	DESIGNATION	: Listed Grade I, CA	However, building has been vacant for several years so is prone to vandalism and deterioration through lack of use.
	CONDITION:		prohe to varidalism and detenoration through lack of use.
	OCCUPANCY:		Contact: David Farrington 0191 269 1230
	OWNERSHIP:	Irust	
-	SITE NAME:	South lodge, gateway and walls, Jesmond Cemetery, Jesmond Road, Newcastle upon Tyne	Lodge, gateway and walls (1836) in severe Greek style by John Dobson, forming the south entrance (no longer used) to the early C19 cemetery. The building has been
CARL FRAM	PRIORITY:	С (С)	stabilised and secured. The landscape and north entrance are in good condition.
A TANK AND A DESCRIPTION	DESIGNATION	: Listed Grade II*, CA, RPG Grade II	
	CONDITION:	Poor	Contact: John Edwards 0191 269 1231
	OCCUPANCY:	Vacant	
	OWNERSHIP:	Local authority	
	SITE NAME:	The Journal Tyne Theatre, Westgate Road, Newcastle upon Tyne	A very important mid-Victorian Theatre dating from 1867. Well-preserved interior, with exceptionally complete early stage machinery. Well-used, but essential roof repairs and other remedial work is needed.
A DESCRIPTION OF A DESC	PRIORITY:	C (C)	
A THE BALL		: Listed Grade I, CA	Contact: David Farrington 0191 269 1230
	CONDITION:		
		Occupied	
	OWNERSHIP:	Local authority	
	SITE NAME:	55 and 57 Westgate Road, Newcastle upon Tyne	House of c1750 now converted into a house and shops. The building is vacant and in poor condition. The interior, which contains high-quality plasterwork, is in need of
			restoration and repair after some vandalism and neglect.
and the second s	PRIORITY:	U (U)	English Heritage has offered a grant towards a package of
TTELL		D (D) Listed Grade II*, CA	English Heritage has offered a grant towards a package of urgent repair works that will commence in summer 2008.
Ronardo Sar		Listed Grade II*, CA	urgent repair works that will commence in summer 2008.
	DESIGNATION	Listed Grade II*, CA Poor	English Heritage has offered a grant towards a package of urgent repair works that will commence in summer 2008. <i>Contact: John Edwards 0191 269 1231</i>
	DESIGNATION CONDITION:	Listed Grade II*, CA Poor Vacant	urgent repair works that will commence in summer 2008.
	DESIGNATION CONDITION: OCCUPANCY:	Listed Grade II*, CA Poor Vacant Private	urgent repair works that will commence in summer 2008. Contact: John Edwards 0191 269 1231
	DESIGNATION CONDITION: OCCUPANCY: OWNERSHIP:	Listed Grade II*, CA Poor Vacant Private I-17 Bolam Coyne, Byker, Newcastle upon Tyne	Urgent repair works that will commence in summer 2008. <i>Contact: John Edwards 0191 269 1231</i> Block of flats and houses built 1976-78 to design by Ralph Erskine and widely regarded as one of the most imaginative and remarkable single developments within the Byker Estate. The complex has been vacant for many years and is a consisten
	DESIGNATION CONDITION: OCCUPANCY: OWNERSHIP: SITE NAME: PRIORITY:	Listed Grade II*, CA Poor Vacant Private I-17 Bolam Coyne, Byker, Newcastle upon Tyne A (New entry)	Urgent repair works that will commence in summer 2008. <i>Contact: John Edwards 0191 269 1231</i> Block of flats and houses built 1976-78 to design by Ralph Erskine and widely regarded as one of the most imaginative and remarkable single developments within the Byker Estate.
	DESIGNATION CONDITION: OCCUPANCY: OWNERSHIP SITE NAME: PRIORITY: DESIGNATION	Listed Grade II*, CA Poor Vacant Private I-17 Bolam Coyne, Byker, Newcastle upon Tyne A (New entry) Listed Grade II*	Urgent repair works that will commence in summer 2008. <i>Contact: John Edwards 0191 269 1231</i> Block of flats and houses built 1976-78 to design by Ralph Erskine and widely regarded as one of the most imaginative and remarkable single developments within the Byker Estate. The complex has been vacant for many years and is a consistent target for vandalism. There are areas of water ingress.
	DESIGNATION CONDITION: OCCUPANCY: OWNERSHIP: SITE NAME: PRIORITY: DESIGNATION CONDITION:	Listed Grade II*, CA Poor Vacant Private I-17 Bolam Coyne, Byker, Newcastle upon Tyne A (New entry) Listed Grade II* Poor	Urgent repair works that will commence in summer 2008. <i>Contact: John Edwards 0191 269 1231</i> Block of flats and houses built 1976-78 to design by Ralph Erskine and widely regarded as one of the most imaginative and remarkable single developments within the Byker Estate. The complex has been vacant for many years and is a consisten
	DESIGNATION CONDITION: OCCUPANCY: OWNERSHIP: SITE NAME: PRIORITY: DESIGNATION CONDITION: OCCUPANCY:	Listed Grade II*, CA Poor Vacant Private I-17 Bolam Coyne, Byker, Newcastle upon Tyne A (New entry) Listed Grade II* Poor	Urgent repair works that will commence in summer 2008. Contact: John Edwards 0191 269 1231 Block of flats and houses built 1976-78 to design by Ralph Erskine and widely regarded as one of the most imaginative and remarkable single developments within the Byker Estate. The complex has been vacant for many years and is a consisten target for vandalism. There are areas of water ingress.

- ABBREVIATIONS CA Conservation Area RPG Registered Park & Garden SM Scheduled Monument UA Unitary Authority WHS World Heritage Site

<u>. 10 - 10 - 1</u>	SITE NAME:	Woolsington Hall, Woolsington	A compact late C17 country house, with later additions. Has service buildings, all set in fine gardens and parkland. House is vacant and showing signs of roof failure. In need
		A (A)	of urgent repair.
	DESIGNATION	:: Listed Grade II*, RPG Grade II	Contact: Martin Roberts 0191 269 1233
	CONDITION:	Very bad	
	OCCUPANCY	Vacant	
	OWNERSHIP:	Company	

	SITE NAME:	Tynemouth Station, Tynemouth	Railway station of 1882 by William Bell. Central section used operationally as a Metro station and central area below canopies used for a weekend market. These areas are in
	PRIORITY:	A (A)	a sound condition. However, the flanking areas are unused and in disrepair. Canopies are of ironwork with ornamental
NAN PRIVACION	DESIGNATION	u: Listed Grade II*, CA	spandrels and apex on neo-classical columns. Covering part
	CONDITION:	Very bad	glass, part asbestos-cement sheet and part missing.
- All Contractions	OCCUPANCY	Part occupied	Contact: David Farrington 0191 269 1230
ALL THE ALL AND A	OWNERSHIP:	Company	
	SITE NAME:	Clifford's Fort, Union Road, North Shields, Tynemouth	Fort of 1672, altered in C18 and C20. Curtain wall survives but masked by later buildings and in poor condition. Suffers from vandalism and threatened by unauthorised works. Environmental work has taken
	SITE NAME: PRIORITY:	North Shields,	survives but masked by later buildings and in poor
	PRIORITY:	North Shields, Tynemouth	survives but masked by later buildings and in poor condition. Suffers from vandalism and threatened by unauthorised works. Environmental work has taken place between the fort wall and the units on the seaward side to allow archaeological access. Conservation plan
	PRIORITY:	North Shields, Tynemouth F (F) & Listed Grade II*, SM, CA	survives but masked by later buildings and in poor condition. Suffers from vandalism and threatened by unauthorised works. Environmental work has taken place between the fort wall and the units on the seaward side to allow archaeological access. Conservation plan completed in early 2003. Consolidation of the fort walls
	PRIORITY: DESIGNATION CONDITION:	North Shields, Tynemouth F (F) & Listed Grade II*, SM, CA	survives but masked by later buildings and in poor condition. Suffers from vandalism and threatened by unauthorised works. Environmental work has taken place between the fort wall and the units on the seaward side to allow archaeological access. Conservation plan
	PRIORITY: DESIGNATION CONDITION: OCCUPANCY	North Shields, Tynemouth F (F) t Listed Grade II*, SM, CA Poor	survives but masked by later buildings and in poor condition. Suffers from vandalism and threatened by unauthorised works. Environmental work has taken place between the fort wall and the units on the seaward side to allow archaeological access. Conservation plan completed in early 2003. Consolidation of the fort walls



SITE NAME:	Cleadon Chimney, Cleadon Mill, Sunniside Lane, Cleadon, Boldon
PRIORITY:	С (С)
DESIGNATION:	Listed Grade II*, CA
CONDITION:	Poor
OCCUPANCY:	Not applicable
OWNERSHIP:	Company

Marsden Lime Kilns,

South Shields

C (C)

occupancy: Not applicable OWNERSHIP: Company

Large square chimney, detached from boiler house. 1860-62 by Thomas Hawksley. Italianate style. A prominent local landmark. One of a series of pumping stations along the North-East coast.

Contact: John Edwards 0191 269 1231

Massive C19 industrial kilns of two types. In poor condition and in urgent need of repair. A recording programme has been completed and a programme of conservation works drawn up, with English Heritage grant-aid.

Contact: Kate Wilson 0191 269 1221



SITE NAME:

PRIORITY:

designation: SM CONDITION: Poor

Screen Wall at Monkwearmouth Museum of Land Transport, C (New entry)

OCCUPANCY: Not applicable OWNERSHIP: Local authority Sandstone ashlar high screen wall flanking the former Monkwearmouth Railway Station (North Bridge Street) on a north/south axis. Built in 1848 as a branch terminus for the York, Newcastle & Berwick Railway Co. The station closed in 1981 and is now a museum. The central museum building was recently repaired as part of a major programme of works but the screen wall was not included and remains in a poor condition.

Contact: John Edwards 0191 269 1231

PRIORITY

Immediate risk of further rapid deterioration or loss of fabric; no solution agreed.

Immediate risk of further rapid deterioration or loss of fabric; solution agreed but not yet implemented.

Slow decay; no solution agreed.

D Slow decay; solution agreed but not yet implemented. L Under repair or in fair to good repair, but no user identified; or under threat of vacancy with no obvious new user (applies only to buildings capable of beneficial use).

HERITAGE AT RISK 2008 / NORTH EAST / TYNE AND WEAR



SITE NAME: Doxford House, Warden Law Lane, Silksworth, Sunderland C (New entry)

DESIGNATION: Listed Grade II*, CA CONDITION: Poor OCCUPANCY: Vacant OWNERSHIP: Private

Large house (previously known as Silksworth House), formerly used as a students' hall of residence. Mostly of the early CI9 but with some earlier features. The property is vacant and is a target for vandalism despite on-site security systems. The roof over the main house is in a poor state and the resulting leaks are causing internal damage.

Contact: David Farrington 0191 269 1230

	SITE NAME:	'F' Pit Museum – Colliery Engine House, Albany Way (East side), Washington	The Engine House was built in 1926, although the pit opened in 1777. The pit closed in 1968 and the engine house was presented as a monument. It opened as a museum in 1976, being leased to Tyne & Wear Museums Service. Costs of
	PRIORITY:	C (C)	maintenance and operation, coupled with low visitor figures,
	DESIGNATION	: Listed Grade II, SM	caused TWMS to cease its operations and the lease has now been surrendered to the City Council.
	CONDITION:	Poor	now been surrendered to the City Council.
	OCCUPANCY:	Part occupied	Contact: Kate Wilson 0191 269 1221
	OWNERSHIP:	Local authority	
	SITE NAME:	Track, Wagon Shop and associated sheds and structures, Bowes Railway, Washington	Mid C19 wagon shed and locomotive shed. Defective roof requires recovering. Track bed requires general restoration. The Blacksmiths, Engineering and Fitting workshops were repaired in 2003/04 with grant aid from English Heritage,
	PRIORITY:	B (A)	the local authority and a Trust. An arson attack in early 2008



SITE NAME:	Track, Wagon Shop and associated sheds and structures, Bowes Railway, Washington	Mid C19 wagon shed and locomotive shed. Defective roof requires recovering. Track bed requires general restoration. The Blacksmiths, Engineering and Fitting workshops were repaired in 2003/04 with grant aid from English Heritage,
PRIORITY:	B (A)	the local authority and a Trust. An arson attack in early 2008
designation: SM		destroyed historic rolling stock. EH offered a development
CONDITION:	Poor	grant towards repairs to the wagon shop in December 2007.
OCCUPANCY	Not applicable	Contact: Kate Wilson 0191 269 1221
OWNERSHIP:	Local authority	

ABBREVIATIONS

CA Conservation Area RPG Registered Park & Garden SM Scheduled Monument

- UA Unitary Authority WHS World Heritage Site